United States Department of Agriculture National Agricultural Statistics Service



Iowa Ag News - Crop Progress & Condition



Iowa Field Office · 210 Walnut Street Ste 833 · Des Moines IA 50309 · (515) 776-3400 · (800) 772-0825 fax (855) 271-9802 · www.nass.usda.gov/ia Cooperating with the Iowa Department of Agriculture and Land Stewardship

April 22, 2024 - For Immediate Release

Media Contact: Greg Thessen

Although the week began with above normal temperatures, multiple storm systems brought cooler temperatures and much-needed rain which only allowed Iowa farmers 3.0 **days suitable for fieldwork** during the week ending April 21, 2024, according to the USDA, National Agricultural Statistics Service. Corn, soybean, and oat planting continued this week when field conditions allowed.

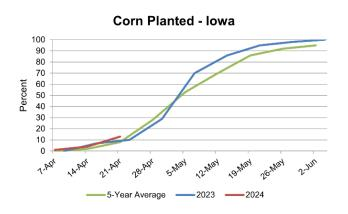
Topsoil moisture condition rated 10 percent very short, 27 percent short, 60 percent adequate and 3 percent surplus. **Subsoil moisture** condition rated 19 percent very short, 36 percent short, 43 percent adequate and 2 percent surplus.

Corn planted reached 13 percent complete, 3 days ahead of last year and the 5-year average. Eight percent of the expected **soybean** crop has been planted, 4 days ahead of last year and 6 days ahead of the average. Seventy-eight percent of the expected **oat** crop has been planted, 1 week ahead of last year and 8 days ahead of the 5-year average. Thirty-four percent of the **oat** crop has emerged, 10 days ahead of last year.

Pastures and hay ground continue to green up due to much-needed rain. No reports of cattle turned out onto pasture yet.

Crop Condition as of April 21, 2024

Item	Very Poor	Poor	Fair	Good	Excellent	
	(percent)	(percent)	(percent)	(percent)	(percent)	
Pasture and range .	7	13	45	31	4	



Crop Progress as of April 21, 2024

	Districts									State			
Item	NW	NC	NE	WC	С	EC	SW	SC	SE	This week	Last week	Last year	5-year avg
	(percent)	(percent)	(percent)	(percent)									
Corn planted	19	10	3	15	17	10	18	11	15	13	4	9	8
Oats planted	96	90	68	68	82	93	74	64	73	78	66	62	56
Oats emerged	58	39	28	23	36	56	13	25	19	34	20	8	10
Soybeans planted	9	3	2	7	14	8	12	8	10	8	2	4	2

Days Suitable for Fieldwork and Soil Moisture Condition as of April 21, 2024

	Districts										State			
Item	NW	NC	NE	WC	С	EC	SW	SC	SE	This week	Last week	Last year		
	(days)	(days)	(days)											
Days suitable	2.7	2.2	2.5	3.4	3.2	3.2	3.6	4.1	2.5	3.0	4.9	2.5		
	(percent)	(percent)	(percent)											
Topsoil moisture														
Very short	1	2	15	16	13	19	13	3	8	10	15	4		
Short	18	26	26	32	42	16	31	30	19	27	37	18		
Adequate	74	70	59	52	43	60	53	63	66	60	46	74		
Surplus	7	2	0	0	2	5	3	4	7	3	2	4		
Subsoil moisture														
Very short		18	25	27	23	26	20	4	16	19	24	7		
Short	29	48	34	40	41	18	49	40	25	36	39	28		
Adequate	62	31	41	33	35	56	30	53	56	43	36	61		
Surplus	4	3	0	0	1	0	1	3	3	2	1	4		

The complete report can be found on the USDA NASS website at www.nass.usda.gov/Publications.

IOWA PRELIMINARY WEATHER SUMMARY

Provided by Justin Glisan, Ph.D., State Climatologist Iowa Department of Agriculture and Land Stewardship

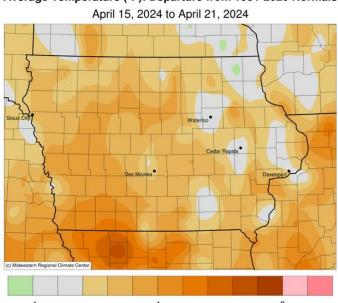
Reports from the Iowa Department of Agriculture and Land Stewardship and maps from the Midwestern Regional Climate Center reflect data collected from 7:00 A.M. Central Time April 15, 2024, through 7:00 A.M. Central Time on April 21, 2024.

The first widespread severe weather event of the season occurred early in the reporting period with all modes of hazards occurring through multiple waves of thunderstorms. At least 15 tornadoes were observed across Iowa along with large hail and straight-line winds. These thunderstorms also brought widespread, above-average rainfall. Conditions were slightly warmer than average, especially over southern Iowa; the statewide average temperature was 51.6 degrees, 2.2 degrees above normal.

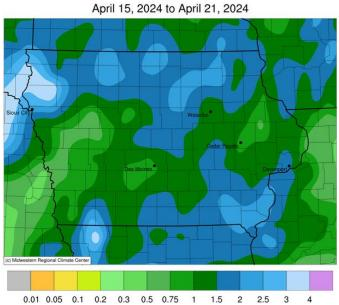
Sunday (14th) afternoon was sunny and unseasonably warm as daytime temperatures rose into the mid to upper 80s across southern Iowa; stations farther north reported upper 70s and low 80s while the statewide average high was 82 degrees, 22 degrees above normal. Monday (15th) morning started with lows ranging from the mid 40s northeast to mid 50s southeast under clear skies and winds in a generally easterly direction. Afternoon highs returned to the upper 70s and low 80s with wind speeds rising as a strong low pressure center approached Iowa. Thundershowers pushed into southwestern Iowa towards midnight, expanding into northern Iowa before daybreak on Tuesday (16th). A second, stronger line formed during the later morning hours with embedded strong to severe thunderstorms. The first tornado of the day formed near Minburn (Dallas County) and traveled nearly seven miles, producing some structural damage. As the initial line strengthened and moved northeast, a more narrow but equally strong line formed behind, producing several severe and tornado-warned storms in eastern Iowa. Enough wind shear and instability over northwestern Iowa fired off shallow-topped supercells that spun up a few weak tornadoes; Rockwell City (Calhoun County) experienced an EF-1-rated tornado with wind speeds estimated at 100 mph. A longer track EF-2 was observed near Salem (Henry County), producing winds near 130 mph and lasting for 42 miles. There were numerous other hail and high wind events across the state as well. Beneficial rain totals were observed across broad south-to-north swaths, particularly in northern and southeastern Iowa, with more than 110 stations collecting at least an inch; a station in Burlington (Des Moines County) reported 1.92 inches while Postville (Allamakee County) observed 2.62 inches with a statewide average of 0.74 inches.

Blustery westerly winds built in as the system exited with overcast skies lingering into Wednesday (17th). Daytime temperatures rose into the upper 60s over southwest Iowa where skies were clearing. Another weather disturbance brought additional rainfall to Iowa just before midnight and through much of Thursday (18th) with most stations observing at least 0.30 inches. The wettest conditions were found in the northwest and along the Iowa-Missouri border with numerous one-inch or greater totals; Le Mars (Plymouth County) measured an inch on the dot while two stations in Bloomfield (Davis County) recorded 1.93 to 1.97 inches. Skies began to clear late in the evening as morning lows on Friday (19th) dropped below freezing in northwest Iowa. Westerly winds increased through the day as spotty clouds drifted across the state with upper 40s north to upper 50s south. Starry skies into Saturday (20th) allowed temperatures to settle in the low 30s statewide with persisting westerly winds. Overcast conditions developed through the day with chilly temperatures in the mid 40s to low 50s; the statewide average high was 48 degrees, 15 degrees below normal. Skies cleared overnight with low to mid 20s registering in eastern Iowa on Sunday (21st) morning.

Weekly precipitation totals ranged from 0.51 inches in Sac City (Sac County) to 4.00 inches in Remsen (Plymouth County). The statewide weekly average precipitation was 1.58 inches, while the normal is 0.91 inches. Winterset (Madison County) reported the week's high temperature of 89 degrees on the 14th, 29 degrees above average. Elkader (Clayton County) reported the week's low temperature of 23 degrees on the 21st, 13 degrees below normal. Four-inch soil temperatures were in the mid to upper 40s statewide with low 50s reported in far western Iowa as of Sunday.



Average Temperature (°F): Departure from 1991-2020 Normals April 15, 2024 to April 21, 2024



Accumulated Precipitation (in)