

Prepared by



Made possible by a grant from



The opinions, findings, and conclusions expressed in this publication are those of the author and not necessarily those of the Iowa Department of Transportation.

Table of Contents

Coordinator Letter	6
Abbreviations	7
Honorary Chairs	8
Acknowledgements	9
Introduction and History of the Lincoln Highway	13
Chapter 1. Overview of the Corridor Management Plan	
Section 1. Corridor Management Plan- What is a CMP?	17
Section 2. Lincoln Highway Heritage Byway's Unique Needs	
Section 3. Intrinsic Qualities Defined	
Chapter 2. Developing a Corridor Management Plan	
Section 1. Stakeholders	21
Section 2. One-on-one or Small Group Meetings	
Section 3. Community Meetings	
Section 4. Plans consulted	
Section 5. LH Corridor defined	25
Corridor Map	26
Chapter 3. Visitor Experience	
Section 1. Finding and Following the Byway	28
Subsection 1. Lincoln Highway Heritage Byway Signage	
Subsection 2. Other Signage on the Lincoln Highway Heritage Byway	
Section 2. Existing Visitor Attractions and Amenities	
Subsection 1. Intrinsic Qualities Overview	
Subsection 2. Archaeological Intrinsic Quality Details for the Lincoln Highway Heritage Byway	
Subsection 3. Clinton County	
Clinton County Intrinsic Qualities Maps and Amenities Map	
Subsection 4. Cedar County	
Cedar County Intrinsic Qualities Maps and Amenities Map	
Subsection 5. Linn County	
Subsection 6. Benton County	
Benton County Intrinsic Qualities Maps and Amenities Map.	
Subsection 7. Tama County	
Tama County Intrinsic Qualities Maps and Amenities Map.	
Subsection 8. Marshall County	
Marshall County Intrinsic Qualities Maps and Amenities Map.	
Subsection 9. Story County	107
Story County Intrinsic Qualities Maps and Amenities Map	
Subsection 10. Boone County	
Boone County Intrinsic Qualities Maps and Amenities Map	
Subsection 11. Greene County	
Greene County Intrinsic Qualities Maps and Amenities Map	
Subsection 12. Carroll County	
Carroll County Intrinsic Qualities Maps and Amenities Map	
Subsection 13. Crawford County	
Crawford County Intrinsic Qualities Maps and Amenities Map	
Harrison County Intrinsic Qualities Maps and Amenities Map	
Subsection 15. Pottawattamie County	
Pottawattamie County Intrinsic Qualities Maps and Amenities Map.	
. occarractanine country mainiste quarties maps and minimites map.	

Subsection 16. Amenities	184
Chapter 4. Weaving Strategies into Action	
Section 1. Preserving and Maintaining Intrinsic Qualities	194
Subsection 1. Threatened and Endangered Species	
Subsection 2. County and City Comprehensive Plans and ordinances	
Subsection 3. The Iowa Department of Transportation and Intrinsic Qualities	
Section 2. Interpretation, Heritage Tourism, Visitor management	
Subsection 1. Interpretation	
Subsection 2. Heritage Tourism	
Subsection 3. Visitor Management	
Section 3. Roadway safety	
Subsection 1. Top 200 Iowa Crash Sites	
Subsection 2. Railroad crossings and the Lincoln Highway	206
Subsection 3. Bridges	206
Subsection 4. Complete Streets	
Subsection 5. Other Safety Issues	208
Charter E Stewardship	
Chapter 5. Stewardship Section 1. DOT support	210
Section 2. LHA support.	
Section 3. Byway Coordinator	
Section 4. Advisory Committee	
Section 5. Partners	
Section 6. Economic Opportunity	
Subsection 1. Background	
Subsection 2. Collecting Data for Economic Impact Study	
Subsection 3. Resident Survey Findings	
Subsection 4. Visitor Survey Findings	
Subsection 5. Analysis of Findings	227
Subsection 6. State Fair Survey Findings	228
Subsection 7. Analysis of State Fair Findings vs. Visitors Along the Byway Findings	236
Subsection 8. Resident Survey	
Subsection 9. Visitor Questionnaire	
Section 7. Priority projects and Programs	
Subsection 1. Background	
Subsection 2. Project list for State and by County	
Subsection 3. Sample of Projects	
Section 8. Marketing	
Subsection 1. Why Market the Byway?	
Subsection 2. Marketing Thus Far	
Subsection 3. Future marketing Plans	
Subsection 4. Lincoln Highway Heritage Byway Social Media Policy/Technology Policy	
Section 9. Funding Opportunities	
Appendix	
Appendix A. List of Planners, Administrators, and Engineers	289
Appendix B. List of Plans Consulted	
Appendix C. Signage Documentation	
Appendix D. DOT Lincoln Highway Heritage Byway Policy and Procedures Manual	
Appendix E. Spreadsheet of Inventory Listings and Signage Maps	
Appendix F. Contact List	
Appendix G. Landform Map	
Appendix H. CSR Ratings	
Appendix I. Maps of Changes	
Appendix J. Public Land Use Chart	403

	Appendix K. Pages from Programmatic Use Agreement	409
	Appendix L. Railroad Crossings	
	Appendix M. Resident Questionnaire	
	Appendix N. Visitor Questionnaire	
	Appendix O. Social Media and Technology Policy	
Re	eferences	472

Coordinator Letter



LINCOLN

HIGHWAY

HERITAGE

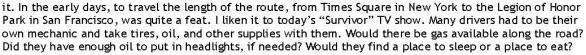
BYWAY

December 2016

To the Readers of the Corridor Management Plan:

The unique experience of researching, writing, and assembling a document of this size and one that is so important to the future the Lincoln Highway and the state of lowa has been very interesting, rewarding, and inspiring.

The Lincoln Highway has such a unique story to tell. It was the first improved transcontinental road in the United States. It has seen changes in how roads are built, how bridges are designed, and even changes in the design of automobiles that drive on



Many of these early coast-to-coast trips have been re-created 100 years later. In the summer of 2016, a group of women motorcyclists paid honor to the Van Buren sisters who rode their motorcycles from New York to California in 1916. Anita King (a Hollywood actress) drove solo in her car from California to New York on a challenge from her director Cecil B. de Mille. In honor of Anita (their great-great aunt), three sisters drove the same route 100 years later. Tribute rides like this occur quite often on the Lincoln Highway. Today, people from Europe will even ship their cars over just to drive the route and proclaim, "I drove the entire Lincoln Highway!"

As I traveled across the state visiting attractions, parks, and historical/cultural sites I met very interesting people and was rewarded with their stories about the Lincoln Highway, what early travel was like, and how the Lincoln Highway brought visitors to their communities and helped spur economic growth.

During the community input meetings that were held in 2015 and 2016, it was inspiring to hear what residents saw as a future for the Lincoln Highway and for their communities. It was through these meetings that we saw an invisible thread connecting each city along the route, yet saw the importance of each community's uniqueness.

My hope is that, as a reader, you find a section of this Corridor Management Plan that interests you. As you think about the intrinsic qualities that make a road a byway (archaeological, cultural, historical, natural, recreational, or scenic) you will incorporate portions of the spirit of the Lincoln Highway into your life. If you serve on a board, commission, council, public office, or just as a citizen, I will hope that you consider the Lincoln Highway in your conversations as you make decisions and carry out projects.

I hope you find this document informational, interesting, and inspiring. It was truly a labor of love.

Janice K. Gammon, MPA

Coordinator, Iowa Lincoln Highway Heritage Byway

Manager, Corridor Management Plan

nice K. Bannon

2402 South Duff Avenue 🍫 Ames, IA 50010 💠 515.232.0048 🍫 www.prrcd.org

Abbreviations

A.D.= Anno domini (in the year of the Lord)

B.C.= Before Christ

CIG= Conservation Innovation Grant

CMP= Corridor Management Plan

CSR= Corn Suitability Rating

DNR= Department of Natural Resources

DOT= Department of Transportation

E= Endangered (Species)

FHWA= Federal Highway Administration

FTY= Failure to Yield

IDOT= Iowa Department of Transportation

ILHA= Iowa Lincoln Highway Association

LHA= Lincoln Highway Association

LHHB= Lincoln Highway Heritage Byway

T= Threatened (Species)

NRHP= National Register of Historic Places

RC & D= Resource Conservation and Development

REAP=Resource Enhancement and Preservation

ROW= Right of Way

TEIM= Travel Association's Economic Impact Model

TODS= Tourist-oriented directional signage

UP = Union Pacific

Honorary Chairs



Bob and Joyce Ausberger

Bob and Joyce Ausberger were chosen to serve as Honorary Advisors for the Corridor Management Plan. The Ausbergers have been a driving force for the Lincoln Highway Association at the local, state, and national level. They, and a few other individuals, formed the Greene County Lincoln Highway Association in 1991 as a result of working to save the Eureka Bridge, just west of Jefferson, Iowa.

A year later in 1992, the Ausbergers and others gathered in Ogden, Iowa to form the national Lincoln Highway Association. Bob served as the 2nd President of the national group and Joyce served as an early secretary. They both have held offices in the Iowa Lincoln Highway Association, with Joyce being the current treasurer and Greene County Consul.

Marshall County Consul and State Center Mayor, Harlan Quick, says, "Bob and Joyce Ausberger have been unwavering in their support of the Lincoln Highway Association and the Iowa Lincoln Highway Association since its inception. They have worked tirelessly to build the organizations and to promote the Lincoln Highway. Bob and Joyce have been instrumental to the success of both organizations."

From LHA State Director for Iowa and Linn County Consul, Dean Parr, "Over the last ten years of working with the Lincoln Highway Association, I have found Bob and Joyce to be a great source of encouragement. No matter what the issue is they have constructive ideas for how to solve or minimize the impact of a problem or build on an opportunity. Their leadership has made their community aware of the importance of the Lincoln Highway, not only in Greene County, but all across the United States. They have shared the message about the impact the Lincoln Highway made on local economics and the growth of towns along its pathway. Their dedication to preserve, protect, and promote is the basic mission of the Lincoln Highway Association. Bob and Joyce continue to raise the bar for all of us."

Kay Shelton, President of the Lincoln Highway Association, says, "In 2017, the Lincoln Highway Association (LHA) will celebrate the 25th Anniversary of its re-founding in Ogden, Iowa. Without Bob and Joyce Ausberger, that quarter century of work reviving interest in the Lincoln Highway may not exist. They and a group of over forty historians and road enthusiasts, including the late researcher, author, and publisher Gregory Franzwa, came together for a meeting in Ogden on October 31, 1992 on the 79th anniversary of the dedication of the Lincoln Highway to plan how to organize the re-founding of the LHA. After that initial meeting, the Ausbergers did not stop working hard to preserve the history of the Lincoln Highway throughout Iowa and at the national level. Among many other leadership positions, Bob served as the National President of the Lincoln Highway Association from 1994 to 1996 and Joyce is the long-time treasurer of the Iowa Chapter. Their contributions to the Lincoln Highway over the decades became exemplary models for how other states organized their chapters, car tours, preservation efforts, local museums, and many other activities."

Bob and Joyce Ausberger have been valued volunteers, sharing their vast knowledge of the history of the Lincoln Highway, with the Lincoln Highway Heritage Byway. Prairie Rivers of Iowa and the Lincoln Highway Heritage Byway are fortunate to have their support in this CMP project.

Honorary Chairs of the Lincoln Highway Heritage Byway Corridor Management Plan

Bob and Joyce Ausberger, Lincoln Highway Members, holding many offices in the LHA, founders of the modern day Lincoln Highway Association

In Memoriam

Jeff Benson, City of Ames Planner, LHA member, Lincoln Highway Heritage Byway Advisory Board, held a wealth of road-related knowledge.

Funding

Iowa Department of Transportation

Direction and Management

Penny Brown Huber, Executive Director, Prairie Rivers of Iowa

Editing

Kayla Hasper, Program Assistant, Prairie Rivers of Iowa

Layout and Design

Aimee Burch, Marketing Director for Prairie Rivers of Iowa Jessica Johnson, Marketing Director for Prairie Rivers of Iowa Meredith Ponder, Marketing Intern, Prairie Rivers of Iowa

Mapping

Laurelin Haas, Lincoln Highway Heritage Intern

Public Meeting Assistance

Mike Brandrup, Log Products Coordinator, Prairie Rivers of Iowa Penny Brown Huber, Executive Director, Prairie Rivers of Iowa Kayla Hasper, Program Assistant, Prairie Rivers of Iowa Carman Rosburg, Office Manager, Prairie Rivers of Iowa

Research

Jan Gammon, Lincoln Highway Heritage Byway Coordinator and CMP Manager

Abby Lundquist, Administrative Assistant, Prairie Rivers of Iowa John Mazzello, CMP manager

Anupama Venbar, Volunteer

Writers

Mike Brandrup, Log Products Coordinator, Prairie Rivers of Iowa Jan Gammon, Lincoln Highway Heritage Byway Coordinator, Corridor Management Plan Manager

Laurelin Haas, Lincoln Highway Heritage Byway Intern Abby Lundquist, Administrative Assistant, Prairie Rivers of Iowa John Mazello, Lincoln Highway Heritage Byway Corridor Management Plan Project Manager

Kelsi Wolever, Lincoln Highway Heritage Byway Intern

Example CMPs:

Gold Belt Byway (CO) Harriet Tubman Byway (MD) Lakes to Locks Scenic Byway (NY) Lincoln Heritage Scenic Byway (KY) Lincoln Highway Historic Byway (OH)

Groups/Associations

Iowa Lincoln Highway Association

Lincoln Highway Heritage Byway Advisory Board: Kathy Dirks, Alan Robinson, Matt Parbs, Mitch Malcom, Bob Ausberger, Tonia McCarley

National Scenic Byways Foundation: Sally Pearce and Sharon Strouse

Prairie Rivers of Iowa Board

DOT Staff

Mike Clayton, Iowa Department of Transportation, District 1

Catherine Cutler, Iowa Department of Transportation, District 6 Planner

Scott Dockstader, Iowa Department of Transportation, District 1 PF

Kimball Olson, Iowa Department of Transportation, Aesthetic Bridge Designer

Dakin Schultz, District 3,4,12 Planner

Mary Stahlhut, Iowa Department of Transportation, Scenic Byways Program Manager

Scott Suhr, District 13,14,18 Planner

Locations for Surveys

Sawmill Museum, Clinton, Iowa

Belle Plaine Area Museum, Belle Plaine, Iowa

Lincoln Wine Bar, Mount Vernon, Iowa

John Ernest Winery, Tama, Iowa

King Tower, Tama, Iowa

Reed-Niland Café, Colo, Iowa

Mahanay Bell Tower, Jefferson, Iowa

Greene County Lincoln Highway Museum, Grand Junction, Iowa Cronk's, Denison, Iowa

Harrison County Historical Village and Welcome Center, Missouri Valley, Iowa

Union Pacific Railroad Museum, Council Bluffs, Iowa

Initial Public Input Meeting Participants

Benton County: Jeff Horne (City of Belle Plaine), Mary Peck, Marcus and Kristine Pope (Herring Hotel Building Alliance), Michael Kelly (Benton County Consul for the Iowa LHA), Jeff Morrison, Judy Schlesselman (Belle Plaine City Council), Vicki Schwab (Belle Plaine Partners for Beautification/Main Street), Dennis Schwab (Business Owner/Main Street), Dan Foley, Dick Wells (Belle Plaine Partners for Beautification), Mitch Malcom (Belle Plaine Museum, Lincoln Highway Heritage Byway Advisory Board), Dan Drahos (Belle Plaine Partners for Beautification), Dora Bopp (Iowa River Valley RC &D, Iowa Valley Scenic Byway), Allan Richards (Tama County Consul for the Iowa LHA)

Boone County: Whitney Sager (News Republican), Janet Tait (Boone Historical Society), Loren E. (Ed) Mondt, Jr. (LHA member), John Fitzsimmons (Boone County Consul for the Iowa LHA, founder of LHA), Larry Adams (Museum Curator in Okoboji), Kevin Griggs (Prairie Rivers of Iowa Board Member), Penny Brown Huber (Prairie Rivers of Iowa), Merrill Tam, Kurt Phillips (Executive Director Boone Chamber of Commerce)

Carroll County: Shirley Schirck, Sharon Halder, Barbara Hackfort (Boone Museum Director), Mark Beardmore (Carroll County Board of Supervisors), Ian Granstra, Rick Hunsaker (Region XII/RPA 12/CADC), Dennis Schirck, Cindi Van Horn, Pat Granstra, Jerry Fleshner (Carroll City Council)

Cedar County: Joe Goodlove (Cedar County Consul for the Iowa LHA), Barry Hoffmeier (Mayor of Lowden), Larry St. John (Legion Commander), Shirley Geadelmann (Vice-President Cedar County Museum), Lisa Decker (Cedar County Economic Development), Keith Whitlatch (Cedar County Historical Society, LHA member)

Clinton County: Norm Nichols, Cathie Nichols (LHA member), Jenelle Kreiling (Clinton Regional Development Corp), Carrie Donaire (Clinton Convention and Visitors Bureau), Edith Reiss Pfeffer (MRPC Commissioner, Hwy 30 Coalition), Margo Hansen (Executive Director Bickelhaupt Museum), Jill Bachus (Wheatland Public Library Director), Wayne Schoel, Lucy Schoel, Don Dethmann (Clinton County Historical Society), Gary Herrity (Catholic Historical Center at St. Boniface)

Crawford County: Deb Rothmeyer (Iowa LHA President, Crawford County Consul for the Iowa LHA), Michele Ertz (Chamber and Development Council of Crawford County), Eric J. Skoog (Cronk's Café, Crawford County Board of Supervisor), Paul Assman (Crawford County Engineer), Gordon Wolf (Editor of Bulletin Review), Terrence E. Crawford (City of Denison City Manager/City Engineer)

Greene County: Don Van Gilder (Greene County Assistant Engineer), Pat Richards (Mahanay Bell Tower Supervisor), Kevin Richards (art teacher), Ethel Subbert (Scranton City Council), Orvie Umbaugh (Scranton City Council), Terry Eslick, Sheila Yoand, Chris Henning (Jefferson Chamber), Guy Richardson (Greene County Board of Supervisors), Erwin Klaas (Prairie Rivers of Iowa Board), Joe McCullough, Bob Owens (Greene County Consul for the Iowa LHA, founder of LHA), Marge Robson (LHA member), Bob Ausberger (LHA member, founder of the LHA, and Honorary Co-Chair of the Corridor Management Plan), Joyce Ausberger (Iowa LHA treasurer, founder of the LHA, and Honorary Co-Chair of the Corridor Management Plan), Melinda Hinners (City of Scranton), Randy Winkelman (City of Scranton Mayor), Alan Robinson (Jefferson Matters, Lincoln Highway Heritage Byway Advisory Board), Margaret Hamilton, John Muir (Greene County Board of Supervisors),

Tori Riley (Greene County News On-line)

Harrison County: Mary Darling (Logan Chamber, Logan Kiwanis), Troy Jerman (Iowa DOT District 4 Engineer), Sue Cogdill (Harrison County Development Corporation, Denison Chamber and Development Council, Dick Isom (Missouri Valley City Council), Dave Schorff (Hwy 30 and 29 Truck Stop Manager), Jeremy Butrick (Harrison County GIS), Steven Strumble (Harrison County Engineer), Ron Bell (Harrison County Road Dept), Rick Ingwersen, Melanie McAndrews (ISU Extension), Kathy Dirks (Director of Harrison County Welcome Center and Historical Village, Harrison County Consul for the Iowa LHA, Lincoln Highway Heritage Byway Advisory Board), Deb Sprecker (Main Street Director), Elaine Ehlert (Harrison County Consul for the Iowa LHA), Norma Coret, Dick Ison (Missouri Valley City Council), Harriet Breest, Zell Millard, Renea Anderson (Executive Director Harrison County Development Corporation), Joan Martens (American National Bank, Harrison County Leadership)

Linn County (Marion): Joe Lynott, Allan Vicktor, Greg Johnston, Vic Klofenstein, Pat Klofenstein, Judy Hull (Marion Historic Preservation Commission), Steve Gannon (Linn County Engineer), Chris Maakestad, Mary Campbell (retired art teacher), Jeanne Parr (LHA member), Dean Parr (Iowa LHA State Director), Jeanne Allgood (office manager of Cedar Rapids Area Convention and Visitor Bureau), Jay Kacena (Marion Historical Society, Marion Heritage Center and Museum), Liz Mathis (Iowa State Senator), Alicia Dee Jackson, Lorraine Van Fleet

Linn County (Mt. Vernon/Lisbon): Margaret Stevens (Mt. Vernon/Lisbon Community Development Group), Joe Jennison (Director Mt. Vernon/Lisbon Community Development Group), Beryl O'Connor (Mayor of Lisbon, Mt. Vernon/Lisbon Commu-

nity Development Group), Francesa Thompson (Mt. Vernon City Council), Leah Rogers (Mt. Vernon Historic Preservation Commission), Hugh Lifson (Mt. Vernon Historic Preservation Commission)

Marshall County: Lance Renaud, Leslie Renaud, Judy Jurgensen, Mary C. Gift (Shady Oaks), John Dresser, Venita Connley, Chuck Shockly (KFJB/KXIA radio station), Jack Gethmann, Justin Nickel (Marshalltown Director of Public Works/City Engineer), Wayne Faas, Penny Brown Huber (Iowa Choice Harvest), Harley Hagen, Mike Tupper (Marshalltown Chief of Police), Bettie Bolar (Marshall County Community Foundation)

Marshall County/Story County (Colo/State Center): Scott Berka (Marshall County Consul for the Iowa LHA), Mike Riemenschneider (State Center City Council), Steven Hyde, Marion Hyde, Briana Dunn (Nevada Journal), Marcia Quick (LHA member, State Center Development Association), Harlan Quick (State Center Mayor, Marshall County Consul for the Iowa LHA), Michael Kelly (Reed-Niland Corner, Benton County Consul for the Iowa LHA), Reed Riskedahl (Prairie Rivers of

Iowa Board, Marshall County Extension, Marshalltown Chamber of Commerce)

Story County (Ames): Bob Ausberger (LHA member, founder of LHA, Honorary Co-Chair of the Corridor Management Plan), Penny Brown Huber (Prairie Rivers of Iowa Executive Director), Joyce Ausberger (Iowa LHA treasurer, founder of LHA, Honorary Co-Chair of the Corridor Management Plan), Seldon Spencer (Story County Soil/Water Conservation), Alex Fejfar (Ames Historical Society Projects Coordinator), Herman Quirmbach (Iowa State Senator), Jeff Benson (City of Ames Planning Department, Story County Consul for the Iowa LHA, Lincoln Highway Heritage Byway Advisory Board), Harold Ault, Tracy Warner (City of Ames Municipal Engineer), Lisa Magner

Story County (Nevada): Maxine Harms (Nevada Historical Society), Dwight Kramer, Zoeann Kramer, Lynn Scarlett (Nevada Chamber Director), Ralph Ball (Past Lincoln Highway Days Committee), Howard B. McPhail

Tama County: Donald Wanatee, Sr (Meskwaki Settlement), Donald Wanatee, Jr. (Meskwaki Settlement), Frances Ford, Gib Chantland, Colleen Davis (Lincoln Highway Bridge Park), Mary Fasse-Shaw (Tama County Community Foundation), Jessica Rilling (Iowa Valley RC&D), Dora Bopp (Iowa Valley RC&D and Iowa Valley Scenic Byway), Richard Dunsmoor, Jeff Filloon (City of Tama Chief of Police, Tama City Council), Dana Davis Hanson (Lincoln Highway Bridge Park), Marcella Nekola

Pottawattamie County (7/15/15): Thomas Coenen (LHA member), Nancy Needham (Pottawattamie County Consul for the Iowa LHA), Matt Wyant (Zoning and Land Use Officer Pottawattamie County Planning Department), Kate Simmons (Pottawattamie County Conservation), Cindy Thompson (Pottawattamie County Conservation), Rose Brown (City of Council Bluffs Planning and Zoning), Greg Reeder(Public Works Director City of Council Bluffs)

Pottawattamie County (9/29/15): Jerry Mathiasen (Pottawattamie County Community Foundation), Donna Schoeppner (Bluffs Downtown/100 Block), Mark Eckman (Executive Director Council Bluffs Convention and Visitors Bureau)

Second Public Meeting Participants

Benton County: Dawn Pettingill (State of Iowa- State Representative), Kristine Pope (Herring Hotel), Judy Schlesselman (Belle Plaine City Council), May Pech (Belle Plaine City Council), Karen Phelps (Benton County Conservation), Aaron Askelson (Benton County Conservation), Hank Wehrmon, Tim Kapucian (Iowa State Senator), Roger and Rosie Marquardt, Mary Helen Preston (Preston's Corner and Preston's Station), Garry Hevalow, Jacki McDermott (Belle Plaine City Clerk)

Boone County: Janet Tait (LHA member and BCHS Volunteer), John Fitzsimmons (Boone Co. Consul for the Iowa LHA, found-

er of LHA), Mara Mackay (Director of Boone History Museums), James Tait, Pamela Tait

Carroll County: Evan Sinott (Region XII Planner), Mark Beardmore (Carroll County Board of Supervisors), Jill Schweers (Carroll Chamber), Adam Schweers (Hwy 30 Coalition), Bob Kelly, Barbara Hackfort (Carroll County Historical Society/ Carroll Historical Preservation Commission/Carroll Co Consul for the Iowa LHA)

Cedar County: Joe Goodlove (Cedar Co Consul for the Iowa LHA), Rod Ness (Cedar County Economic Development Commission), Larry St. John (LHA member), Levi Van Ort (Clarence City Council), Bob Dvorsky (Iowa State Senator)

Clinton County: Rita Hart (Iowa State Senator), Jill Bachus (Wheatland Public Library), Margo Hansen (Bickelhaupt Arboretum), Savanna Bachus, Chad Jensen (Clinton Historical Preservation), Edith Pfeffer (Hwy 30 Coalition and Great River Road Commission)

Crawford County: Rachel Desy (Chamber and Development Council/Denison City Council), Evan Blakely (Chamber and Development Council), Pat Fleshner (Donna Reed Foundation), Brad Bonner (Denison City Council), Terry Crawford (City Manager/Engineer), Gordon Wolf (Bulletin Review News Editor)

Greene County: Joyce Ausberger (Iowa LHA Treasurer, founder of LHA, Honorary Co-Chair of Corridor Management Plan), Bob Owens, (Greene County Consul for Iowa LHA, founder of LHA), Nick Sorensen (City of Jefferson), Bob Ausberger (Iowa LHA member, founder of LHA, Honorary Co-Chair of the Corridor Management Plan)

Harrison County: Linda Dickman (LHA member), Elaine Ehlert (Harrison Co Consul for the Iowa LHA), Renea Anderson (Harrison County Development Corporation), Harriett Brust, Scott Schram (DOT District 4 Engineer), Jesusa Christians (Missouri Valley Times News), Diane Walker, Kathy Dirks (Harrison County Welcome Center and Historical Village Director, Harrison County Consul for the Iowa LHA, Lincoln Highway Heritage Byway Advisory Board), Sue Cogdill, Madylan Perley, and James Perley

Linn County (Marion): Frank Reynolds, Jeff Quell, Adam Lindenlaub (City of Cedar Rapids), Dean Parr (LHA State Director), Chris Maakestad, Sam Berges (Shive-Hattery), Les Beck (Linn County Planning and Zoning), Kesha Billings (City of Marion), Ryan Schlader (Linn County Conservation), Ashley Zierath (Uptown Marion), Dan Biechler (Linn County Conservation), Dennis Goemaat (Linn County Conservation)

Linn County (Mt. Vernon/Lisbon): Leah Rogers (Mt. Vernon Historic Preservation Commission), Joe Jennison (Director Mt. Vernon/Lisbon Community Development Group), Nick Nissen (City of Mt. Vernon), Matt Siders (City of Mt. Vernon)

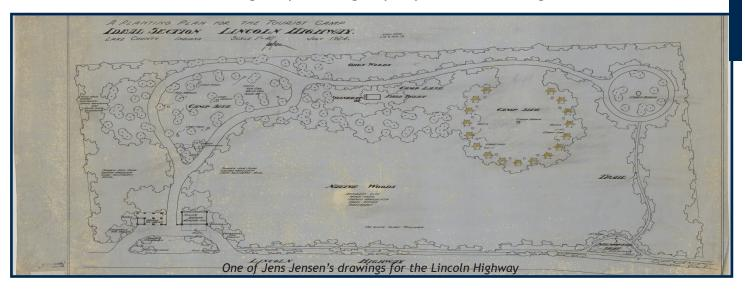
Marshall County (Marshalltown): John Hand, John Dresser, Sheila Kielly, Sheila Gaugher

Marshall County/Story County (State Center/Colo): Wayne E. Clinton (Story County Board of Supervisors), Jerry Moore (Story County Planning and Zoning), Scott Berka (Story County Consul for the Iowa LHA), Paul Fitzgerald (Story County Sheriff), Marty Chitty (Story County Board of Supervisors), Harlan Quick (Marshall County Consul for the Iowa LHA), Mike Kelly (Reed-Niland Corner, LHA member, Benton County Consul for the Iowa LHA)

Pottawattamie County: Bob Anderson (Crescent City Council), R.J Adams (Crescent City Council), Terry Hoffman (City of Council Bluffs Park and Rec), Mark Eckman (Exec Dir Council Bluffs Convention and Visitors Bureau), Matt Walsh (City of Council Bluffs Mayor), Matt Cox (City of Council Bluffs Public Works)

Story County (Ames): Rick Sanders (Story County Board of Supervisors), Ray Anderson (City of Ames Planning Dept), Herman Quirmbach (Iowa State Senator), Marty Chitty (Story County Board of Supervisors)

Tama County: Colleen Davis (Lincoln Highway Bridge Park), Richard Dunsmoor, Judy Dunsmoor, John Speer (Tama/Toledo News Editor), Mary Fasse-Shaw (Tama County Community Foundation), Dan Zimmerman (Mayor of Tama), Chris Spencer, John Lloyd (Public Works Director, City of Tama), Jarrett Pfrimmer (Director, Meskwaki Department of Natural Resources), Dan Anderson (Tama Board of Supervisors), Marcella Nekola, Dennis P. Kucera (Tama County Sheriff), Larry Vest (Tama County Board of Supervisors), Bill Vesely, Don Forester, Gilbert Chantland, Kendall Jordon (Tama County Board of Supervisors, Toledo Public Works Director), Verlyn Streller



Introduction and History of the Lincoln Highway

The Lincoln Highway plays an integral role in the history of transportation in the United States. This is especially true of the impact it had in Iowa

History

In the late 1800s and early 1900s, bicycles were still the preferred mode of transportation and the automobile was just coming onto the scene. Carl Fisher had raced and sold bicycles and he was just developing his Prest-O-Lite auto headlight business when the idea for a coast-to-coast road came to him. If people, average people, could get out and drive this new invention called the automobile, he and other auto businesses would re-




Carl Fisher

ally thrive. Fisher, always the "idea man," created the Indianapolis 500 and would later develop Miami Beach. He died penniless in 1939 after losing his fortune in the 1929 Stock Market Crash. Fisher received his fortune as a result of connections with the owner of a U.S. Patent for acetylene headlights, which led his firm to be the supplier of almost every headlight put on early automobiles. This also led him to friendships with notable auto magnates which he would call upon to create this road he initially wanted to call the "Coast-to-Coast Rock Highway,"

One of the auto industry leaders that was on-board with Fisher's idea was Henry Bourne Joy, President of the Packard Motor Car Company. With the help of Henry B. Joy, Fisher started looking at existing roads, wagon trails, and dirt roads to make this dream a reality. The road would begin in Times Square in New York City and end in San Francisco at the Palace of the Legion of Honor in

Lincoln Park. The route would connect main streets of communities across the nation and it was an honor to be named as a town on the route. When the Lincoln Highway was established in 1913, it was decided to name it for Abraham Lincoln, the sixteenth president, as a memorial to him. Both Fisher and Joy were admirers of President Lincoln. And by attaching Lincoln's name to the route, it could be used as a marketing tool.



Henry B. Joy

But it was not exactly easy to come up with the route. Mr. Joy, Mr. Fisher, and others in the auto industry joined together to create the Lincoln Highway Association (LHA). Joy served as the first president of the national Lincoln Highway Association. Each community across the nation had a representative to help encourage the building and improvements to the roadways.

In Iowa, the LHA had to find good bridges to cross the Mississippi River and the Missouri River and determine how to navigate through Iowa's very wet and swampy land, often called "gumbo." The Union Pacific railroad had come through first and found what looked to be the most direct, most level, and driest route. Therefore, in most of Iowa, the Lincoln Highway mirrors the UP railroad tracks.

The 2005 Lincoln Highway Corridor Managment Plan done by Iowa State University states,

"The Lincoln Highway in Iowa is an integral segment of the first coast-to-coast highway in the United State. Initiated at the dawn of the nation's automotive age, the approxi-

mately 3,000-mile-long Lincoln Highway was developed as both a transportation corridor and an important economic development opportunity for the communities adjacent to the transcontinental route. Existing Communities began to extend beyond their traditional boundaries to take advantage of the newly designed roadway. In Iowa, the highway provided new markets for existing businesses that were already located on the route, but also provided the impetus for the development of new businesses, particularly gas filling station, tourist courts and motels, and diners and cafes that could take advantage of the growing number of motorists traveling in and through Iowa.

Extending from Times Square in New York to Lincoln Park in San Francisco, the highway was named for Abraham Lincoln, the sixteenth President of the United States. The highway, which was established in 1913, ushered in a new era that would change forever the way that Americans traveled for both work and leisure. The Lincoln brought urban travelers from both coasts through lowa, but also made travel between lowa's communities more efficient and convenient. The concept of the Lincoln Highway was important in national transportation and an important first step in long-distance transportation that eventually led to the designation of national and state roads as well as to the creation of a national interstate system."

Iowa was known for its "gumbo" (mud) and early travelers often complained about getting stuck in the lowa mud. Horses were used to pull autos out of the mire and used for grading roads, also later used for incorporating gravel into the roadbed as a road improvement. The lowa Department of Transportation (IDOT) library has an extensive collection (available on-line) containing early photos of road construction, road maintenance, and the building of road infrastructure on their website at http://www.historicalphotos.iowadot.gov/.



Henry Joy navigating the lowa

The national office of the LHA decided each rural state should pave a one-mile stretch of road, called a "seedling mile", to show how concrete could be used to create an ideal, drivable road and to encourage communities to pool their money and build their own roads. In 1918, Iowa was the last state to build a "seedling mile," which is just outside of Cedar Rapids. They used train cars full of donated cement and piles of sand to make the concrete on a very muddy stretch of land in Linn County and brought residents out to witness what driving on a good road was like. The only other section of paved road for quite some time was in Greene County, where they paved a 6.5 mile section equidistant from the center of Jefferson (so as to not favor one side of the community over the other). By late 1924, Greene County had completed paving all of its 30 Lincoln Highway miles and by 1929, all of Iowa's Lincoln Highway was paved.

Professionals and the Lincoln Highway

Jens Jensen was an early landscape architect invited by the national LHA to help develop the Lincoln Highway. He had done work for many auto magnates at their homes and factories. His plans for the Lincoln Highway included walking and bike paths, lighting along the route, parking areas, and camping and picnicking areas with special attention to native prairie plantings to create a pleasant route for the traveler. Indiana's "seedling mile" used some of Jensen's ideas to create their "ideal section" - a 1.5 mile paved road between Schererville and Dyer in Indiana.



Jens Jensen

The Anderson Law was passed in 1902 and allowed for highway commissions to be formed. Iowa's State Highway Commission was at first a research entity at Iowa State College and did data collection, planning, and public education, then broke away to become its own entity. With the Anderson Law, the tradition of local control of roads was reversed. Instead of local farmers having the responsibility of roadways, counties started taking control. County engineers were hired to oversee improvements. Over time, the route in Iowa did improve. New bridges were built and the alignment of the Lincoln Highway shifted slightly to these new bridges and roads. Iowa State University Engineering Department helped develop best methods for building and maintaining roads. In the beginning, horses were used to drag the roads to level out the "gumbo" and add in coarser gravel. Eventually trucks with blades, snowplows, mowers, and other machinery were developed.

In the early 1900's, Thomas MacDonald was a graduate student studying engineering under Anson Marston at Iowa State College. MacDonald's thesis investigated the subject of road building in detail and compared different types of

road surfaces. He also looked at use of road taxes. When

the State Highway Commission was officially formed in 1904, MacDonald was placed in charge of field operations. As Iowa's Chief Highway Engineer until 1919, he campaigned for good roads, organized a professional staff, and began to set standards for highway construction. In 1919, MacDonald was appointed director of the U.S. Bureau of Public Roads. Much of his work was evident in the Lincoln Highway improvements as well as other roads across Iowa.



Thomas MacDonald

The Lincoln Highway Today

The Lincoln Highway was eventually improved in each of the 13 states it travels through across the United States. They are:

- New York
- New Jersey
- Pennsylvania
- Ohio
- Indiana
- Illinois
- lowa
- Nebraska
- Colorado
- Wyoming
- Utah
- Nevada
- California

In Iowa, the Lincoln Highway travels across 13 counties. From east to west they are:

- Clinton
- Cedar
- Linn
- Benton
- Tama
- Marshall
- Story
- Boone
- Greene
- Carroll
- Crawford
- Harrison
- Pottawattamie

Each of these counties will be explored in depth within the intrinsic quality context for a Scenic Byway in Chapter 3.

As the route was developed, along with it came economic development for each of the counties and communities it touched. When the LHA named the towns the Lincoln Highway would travel through, the announcement came with great celebrations, orations, and festivities on Halloween night in 1913. Communities knew they had it made. Travel-

ers would come and they would thrive.

The Lincoln Highway Association felt their job was done once the road was paved, signage was in place and the #30 assigned to the route, so they dissolved. Years passed and in 1992, the LHA was resurrected in a meeting in Ogden, lowa. In the 2000s, the LHA submitted an application to the lowa Department of Transportation Byway program.

Today, the Lincoln Highway route is designated as an Iowa Byway by the Iowa Department of Transportation scenic byways program with the official name of Lincoln Highway Heritage Byway. It is one of Iowa's current 11 sate byways and although it is an old road, it is the most recently designated and also is the longest in the Iowa Byways collection. The Byway route is a mix of the original route and subsequent realignments, determined to provide the byway traveler with the best combination of the historical character of the road and a pleasant driving experience. Some of the other alignments over time are marked as "loops" off the main route, and these loops always return the traveler back to the main route.

The route travels through 13 counties with a population of 640,243 lowans, or 21% percent of the entire population of lowa. The Byway program is a Department of Transportation program and the Lincoln Highway Heritage Byway is managed by Prairie Rivers of Iowa, a Resource, Conservation, and Development (RC&D) non-profit in Ames, Iowa.

From the 2005 Lincoln Highway CMP created by Iowa State University,

"The Lincoln Highway from its conception was more than just a roadway; driving it was planned to be a motoring experience. The route was marked with highway markers bearing the image of Lincoln, state-of-the-art bridges and culverts were installed along the route, and travel guidebooks published by the Lincoln Highway Association informed motorists about the route they were traveling and roadside services available in communities along the route. The Lincoln Highway Association was not only the forerunner of latter day travel clubs, but actively promoted the highway and advocated improvement of roads throughout the nation. By 1925, there were so many roadways in the United States that a national numbering system was instituted to eliminate confusion among routes bearing similar names and numbers, and the Lincoln Highway between Philadelphia and Salt Lake City became U.S. 30. With these innovations and the growing availability of roadside services, maps, and changes in commercial advertising, there was less need for the early services and promotions offered by the Lincoln Highway Association. As a result, it ceased operations in 1927, but the name Lincoln Highway has persisted in informal usage over the years and much of the original route remains in use throughout Iowa and in much of the Nation. The Lincoln Highway Association reformed in Ogden, Iowa in 1992 as part of a nationwide interest in preserving historic highways and roadside architecture."



Chapter 1: Overview of the Corridor Management Plan





Section 1: The Corridor Management Plan

What is a Corridor Management Plan?

A Corridor Management Plan (CMP) is a written plan for a byway that both defines the important assets of the byway and sets out a guide for preserving and enhancing those assets. It focuses not only on the historical aspects of the byway, but also its scenic, archeological, cultural, natural, and recreational qualities. A CMP includes plans for interpreting key sites along the byway, increasing tourism, and contributing to local economies. These plans are for the short (0-3 years), medium (3-5 years), and longer (5-10+ years) terms.

Why is a CMP important?

A CMP is important for several reasons. First, it gives everyone connected to the Lincoln Highway-community members, business leaders, attractions, and residents of Lincoln Highway towns-a chance to contribute to the guide that helps us reach our goals for the Lincoln Highway Heritage Byway in Iowa. Second, the statewide Iowa Byways program, of which the Lincoln Highway is a member, requires up-to-date CMPs for each byway in the state. Finally, the Federal Highway Administration (FHWA) requires a CMP for all byways applying to become a National Scenic Byway (right now, the Lincoln Highway is designated at the state level).

The Iowa Byways Program requirement for a Corridor Management Plan (CMP) is based on guidance from the Federal Highway Administration (FHWA). FHWA describes the scope of a CMP in detail in its interim policy for the National Scenic Byways program, published in the Federal Register on May 18, 1995.

This CMP project is being conducted to build upon and update the March 2005 CMP that was completed by the Department of Landscape Architecture, Institute for De-

sign Research and Outreach within the College of Design at Iowa State University in Ames, Iowa.

The 2005 CMP was an introduction to the road and a listing of locations that are important to the history of the road and the communities it travels through. The plans outlined in it relate more to infrastructure and history of the roadway, rather than a focus on all of the intrinsic qualities.

One of the outcomes for this 2016 CMP is to identify projects that could be undertaken all along the route to make it a more cohesive unit, while still allowing each community or location along the road keep its own identity and uniqueness. Prior to this planning process, disparate projects along the byway (related to all intrinsic qualities) were undertaken without regard for byway themes and priorities.

Another outcome is to create a more comprehensive CMP that could be used if there is another call for National Scenic Byway nominations. There are 14 points used by both the FHWA for national designation and the lowa Department of Transportation (DOT) for the state byway program. These points will be addressed throughout this document. The FHWA also lists the requirements for a national designation on their website.





From the FHWA website, the requirements for a national designation are:

"To be considered for national designation, your byway must have completed and adopted a Corridor Management Plan in accordance with Section 9 of the Interim Policy. In the nomination application, you will be asked to:

- Plan Adopted. Provide the date your CMP was adopted. Draft CMPs that have not been adopted will not be considered.
- **Plan Update**. Indicate whether your State/Indian tribe/Federal land management agency requires that CMPs be regularly updated to reflect current priorities and if so, how often.
- Priorities for the Next Five (5) Years. If your State/Indian tribe/Federal land management agency does not require that CMPs be regularly updated to reflect current priorities, you will be asked to describe in ten concise bullet points or less your priorities for the byway for the next five (5) years.

Your byway's Corridor Management Plan must address each of the following points. In the nomination application, you will be asked to identify the principal pages in your document(s) that discuss this point and summarize the key findings or objectives from your plan.

- 1. A map identifying the corridor boundaries, location, intrinsic qualities, and land uses in the corridor.
- An assessment of the intrinsic qualities and their "context" (the areas surrounding them).

- 3. A strategy for maintaining and enhancing each of those intrinsic qualities.
- 4. The agencies, groups, and individuals who are part of the team that will carry out the plan, including a list of their specific, individual responsibilities. Also, a schedule of when and how you will review the dgree to which those responsibilities are being met.
- 5. A strategy for how existing development might be enhanced and new development accommodated to preserve the intrinsic qualities of your byway.
- 6. A plan for on-going public participation
- 7. A general review of the road's safety record to locate hazards and poor design, and identify possible corrections.
- 8. A plan to accomodate commercial traffic while ensuring the safety of sightseers in smaller vehicles, as well as bicyclists, joggers, and pedestrians.
- A listing and discussion of efforts to minimize anomalous intrusions on the visitor's experience of the byway.
- 10. Documentation of compliance with all existing local, state, and federal laws about the control of outdoor advertising.
- 11. A plan to make sure that the number and placement of highway signs will not get in the way of scenery, but still be sufficient to help tourists find their way. This includes, where appropriate, signs for international tourists who may not speak English fluently.
- Plans of how the byway will be marked and publicized.
- 13. Any proposals for modifying the roadway, including an evaluation about design standards and how proposed changes may affect the byway's intrinsic qualities.
- 14. A description of what you plan to do to explain and interpret your byway's significant resources to visitors."

Section 2: The Lincoln Highway Heritage Byway's Unique Needs

There are also several elements to be included in the Lincoln Highway Heritage Byway CMP based on the unique needs of this historic roadway in lowa:

- An emphasis on community priorities for the Lincoln Highway Heritage Byway developed as a result of community input and meetings across the state.
- Creation of multiple projects across the state based on these community priorities to spur community action after the CMP is adopted. The CMP process will help position communities to seek the necessary support to complete the projects.
- An Economic Impact Assessment based on byway best practices to document the role of the Lincoln Highway Heritage Byway to the state and local economies and to help increase economic development through the byway.
- A strong focus on interpretation of Lincoln Highway resources to complement the interpretive strategies of related groups, especially the Iowa Lincoln Highway Association and the Iowa Byways statewide interpretive plan.
- An emphasis on the Lincoln Highway Heritage Byway in Iowa in the context of the larger coast-to-coast Lincoln Highway, especially for building connections with other Lincoln Highway byways and building a strong heritage corridor nationwide.
- Integration with existing major information-collecting

projects including work done by Iowa State University and its affiliates prior to the Lincoln Highway being designated a state byway, the Iowa Byways statewide points of interest database, and the Iowa Byways statewide photography project.

The Lincoln Highway Heritage Byway looked at several existing CMP's to draw from for style, content, and organization. The best practices found for CMPs were Harriet Tubman, Journey through Hallowed Ground, and Loess Hills. Each had its unique strengths and our intent was to capture those in the Lincoln Highway Heritage Byway Corridor Management Plan.

<u>Section 3: Intrinsic Qualities Defined</u>

According to guidance form the Federal Highway Administration and the National Scenic Byway Program, intrinsic qualities are outstanding qualities that make a road worthy to be considered a Byway. Both the Iowa DOT and the National Scenic Byway adhere to these qualities when determining Byway designation.

"To be designated a National Scenic Byway, a road must possess characteristics of regional significance within at least one of the intrinsic qualities.

Archaeological

Archaeological Quality involves those characteristics of the scenic byways corridor that are physical evidence of historic or prehistoric human life or activity that are visible and capable of being inventoried and interpreted. The scenic byway corridor's archeological interest, as identified through ruins, artifacts, structural remains, and other physical evidence have scientific significance that educate the viewer and stir an appreciation for the past.

<u>Cultural</u>

Cultural Quality is evidence and expressions of the customs or traditions of a distinct group of people. Cultural features including, but not limited to, crafts, music, dance, rituals, festivals, speech, food, special events, vernacular architecture, etc., are currently practiced. The cultural qualities of the corridor could highlight one or more significant communities and/or ethnic traditions.

Historic

Historic Quality encompasses legacies of the past that are distinctly associated with physical elements of the landscape, whether natural or manmade, that are of such historic significance that they educate the viewer and stir an appreciation for the past. The historic elements reflect the actions of people and may include buildings, settlement patterns, and other examples of human activity. Historic features can be inventoried, mapped, and interpreted. They possess integrity of location, design, setting, material, workmanship, feeling, and association.

<u>Natural</u>

Natural Quality applies to those features in the visual environment that are in a relatively undisturbed state. These features predate the arrival of human populations and may include geological formations, fossils, landform, water bodies, vegetation, and wildlife. There may be evidence of human activity, but the natural features reveal minimal disturbances.

Recreational

Recreational Quality involves outdoor recreational activities directly association with and dependent upon the natural and cultural elements of the corridor's landscape. The recreational activities provide opportunities for active and passive recreational experiences. They include, but are not limited to: downhill skiing, rafting, boating, fishing, and hiking. Driving the road itself may qualify as a pleasurable recreational experience. The recreational activities may be seasonal, but the quality and importance of the recreational activities as seasonal operations must be well recognized."

Scenic

Scenic Quality is the heightened visual experience derived from the view of natural and manmade elements of the visual environment of the scenic byway corridor. The characteristics of the landscape are strikingly distinct and offer a pleasing and most memorable visual experience. All elements of the landscape--landform, water, vegetation, and manmade development--contribute to the quality of the corridor's visual environment. Everything present is in harmony and shares in the intrinsic qualities.

Because the Historical and Cultural Qualities have the highest significance for the Lincoln Highway, it has been deemed a "Heritage Byway."




Bridges over the Des Moines River Valley, Boone County



Chapter 2: Developing a Corridor Management Plan





Section 1: Stakeholders

Lincoln Highway Association (LHA)

The Lincoln Highway Association, today, holds a national conference each June and has almost 870 members. The original papers, documents, and photographs for the Lincoln Highway Association, as well as the development of the road itself, are housed in the University of Michigan's Bentley Historical Museum and Hatcher Library. Also in the archives at the Bentley are Jens Jensen's plans. The lowa LHA chapter is the largest and holds quarterly meetings. Each of the 13 counties the Lincoln Highway travels through is represented by a county consul, harkening back to the original structure of the LHA in the early days of the Lincoln Highway. A state director, from each of the 13 states the route travels through, reports to the national board. Each state also has a Membership Director.

Art Groups

The Lincoln Highway Heritage Byway is interested in developing art projects in the communities along the Byway. We have contacted the following groups and expressed an interest in working together:

- · Ames Community Arts Council
- (Ames) City of Ames Public Art Commission
- Bluffs Art Council
- Carroll Arts Council
- (Cedar Rapids) Murals and More Cedar Rapids Mural Trail Society
- Cedar Rapids (City of) Visual Arts Commission
- (Council Bluffs area) Iowa West Public Art
- · Crawford County Arts Council
- Iowa State University Art on Campus
- Linn County Public Art Commission
- Marion Arts Council
- Marshall County Arts and Culture Alliance
- Marshall Public Arts Committee
- Mount Vernon Area Arts Council

Planners/Administrators/Engineers

Various city, county, and state officials are keenly interested in the work being done on the Lincoln Highway Heritage Byway. The Byway has, and will continue, to build relationships with the planners, engineers, and metropolitan groups that oversee the road building and design of the Lincoln Highway Heritage Byway. Please see Appendix A of this document for a series of tables listing these partners.

Section 2: One-on-One and Small-Group Meetings

In the spring and summer of 2014, Lincoln Highway Heritage Byway representatives held a series of one-on-one and small group meetings with key stakeholders from communities across the byway. The purpose of these meetings was to establish the Lincoln Highway Heritage Byway as a valuable partner for communities, introduce the Corridor Management Planning (CMP) process, and provide stakeholders with an opportunity to document their priorities and aspirations for the Lincoln Highway in their locations.

Target meetings were held prior to public community meetings in byway towns, in order to inform those subsequent meetings and to provide byway allies in each location with resources to support the CMP project among local residents. Byway and introductory CMP materials were prepared and distributed at this time. Byway representatives met with stakeholders from communities in Clinton, Benton, Tama, Marshall, Story, Greene, Carroll, Crawford, Harrison, and Pottawattamie Counties. Stakeholders included tourism and economic development professionals, city managers, mayors, small business owners, community volunteers and advocates, historical preservationists, and others.

In the course of meetings, local stakeholders provided

their perspectives on opportunities for enhancing the Lincoln Highway in their areas and for engaging with the Lincoln Highway and its resources to enhance local communities. Example of ideas discussed at these meetings include:

- Elevating Clinton as a gateway community along the Lincoln Highway, specifically from travelers from Illinois;
- Opportunities to provide an enhanced image for travelers arriving in Denison by enhancing streetscaping along the byway;
- Reconciling needs for road safety enhancements and local economic concerns in Missouri Valley; and
- Supporting local businesses, attractions, and resources along the byway in Carroll.

Throughout, stakeholders demonstrated an appreciation for the historical resources of the byway and other intrinsic qualities that were identified as the unique characteristics of the Lincoln Highway. These meetings were also valuable as they allowed stakeholders to share planned and prospective local initiatives affecting the byway corridor, including road construction, development, and preservation projects.

After these initial small group and one-on-one meetings, byway staff and volunteers developed a series of county fact sheets to guide subsequent data collection and CMP analysis for each location. Locations and resources of note based on these meetings were included, helping to inform the larger, public meetings that began shortly after these initial meetings. Targeted stakeholder meetings continued throughout the rest of the project, allowing local leaders direct input into the development of the Lincoln Highway Heritage Byway CMP and ensuring that byway planning complemented local efforts across lowa.

Section 3: Community Meetings

Prairie Rivers of Iowa and the Lincoln Highway Byway staff held community meetings from February - September of 2015 in 15 communities along the Byway. These were:

- Clinton
- Lowden
- Mt Vernon /Lisbon (held in Lisbon)
- Marion/Cedar Rapids (held in Marion)
- Tama
- Marshalltown
- State Center/Colo (held in State Center)
- Nevada
- Ames
- Boone/Ogden (held in Boone)
- Jefferson/Scranton/Grand Junction (held in Jefferson)
- Carroll
 - Denison



Meeting held Feb. 17, 2015 in Greene County

- Harrison County (held in Missouri Valley)
- Council Bluffs (two meetings)

The purpose of the meetings was to gather residents' perspectives on what the Lincoln Highway means to them, identify similar threads of themes between communities and along the Byway, and understand what each community envisions for the future of the Lincoln Highway and the Byway. Notes were taken at the meetings and shared with everyone attending. Notes were also shared publicly on Prairie Rivers of Iowa's Lincoln Highway Heritage Byway web page and the Byway's Facebook page.

Feedback from these meetings will be shared later in this document under each county's intrinsic quality pages.

Another round of meetings was held in in August and September of 2016 in the same communities once the Corridor Management Plan was in draft form. Residents were once again asked for their input with additions, corrections, comments to be incorporated before the final document was created and dispersed to interested parties.

Section 4: Plans Consulted

The Review of Plans

For the Lincoln Highway Heritage Byway Corridor Management Plan, many county and city plans, economic development and chamber websites, and smaller communities' website and Facebook pages were reviewed to gain insight into the plans and projects already in effect. The larger metropolitan areas had several plans such as Council Bluffs with its West Broadway Corridor Plan, Mid-City Neighborhood Plan, Playland Park Plan, Bluff Tomorrow: Pottawattamie Multi-Jurisdictional Pre-Disaster Mitigation Plan. A smaller community, like Wheatland, might have a wish for a sidewalk to the nursing home, a walk-

way around the city park, and new hanging baskets/street lights listed as their future plans.

A "Parks to People" plan is being developed in Boone County as part of the Iowa Great Places program under the Department of Cultural Affairs. The Lincoln Highway Heritage Byway will work in concert with this program. Some early ideas are to interpret the Dragoon Trail and history along the Des Moines River.

Another project in Boone County is to develop a welcome center featuring the story of Kate Shelley, who as a teen-

A Background of Comprehensive Plans

If a city or county has zoning, by lowa law it must have a comprehensive plan. The March 2011 Legislative Guide from the Rebuild Iowa Office gives a background into Iowa law and the development of comprehensive plans.

"The Iowa Smart Planning Act was signed into law on April 26, 2010. The legislation, found in Iowa State Code Chapter 18B: Land Use -Smart Planning, has three components:

- Articulates ten Iowa Smart PLanning Principles for application in local comprehensive plan development and public investment decision-making
- 2. Provides comprehensive planning guidance for cities and counties, and
- Established the Iowa Smart Planning Task Force with various responsibilities.

The Iowa Smart Planning Act does not mandate how communities should grow, rather it requires that communities and state agencies consider Smart Planning Principles when planning for the future and provides guidance concerning important elements local plans should include.

The first major section of the Iowa Smart Planning Act outlines ten Iowa Smart Planning Principles.

These principles must be considered and may be applied when local governments and state agencies deliberate all appropriate planning, zoning, development, and resource management decisions. The principles are: 1) Collaboration; 2) Efficiency, Transparency, and Consistency; 3) Clean, Renewable and Efficient Energy; 4) Occupational Diversity; 5) Revitalization; 6) Housing Diversity; 7) Community Character; 8) Natural Resources and Agricultural Protection; 9) Sustainable Design; 10) Transportation Diversity.

The second section outlines the 13 elements that may be included in a city or county's comprehensive plan. 1) Public Participation Element; 2) Issues and Opportunities Element; 3) Land Use Element; 4) Housing; 5) Public Infrastructure and Utilities Element; 6) Transportation Element; 7) Economic Development Element; 8) Agricultural and Natural Resources; 9) Community Facilities Element; 10) Community Character Element; 11) Hazards Element; 12) Intergovernmental Collaboration Element; and 13)Implementation Element.

The Act stipulates that local comprehensive plans developed using the guidelines listed above shall address prevention and mitigation of, response to, and recovery from catastrophic flooding. The Act also stipulates that cities and counties shall consider and may apply Smart Planning Principles when developing or amending a comprehensive plan or developing other local land development regulations.

Iowa Code Chapters 335, County Zoning, and 414, City Zoning, already state that zoning regulations shall be made in accordance with a comprehensive plan. These two chapters, along with Chapter 329, Airport Zoning, were amended to state that zoning regulations shall be made with consideration of the Iowa Smart Planning Principles. County boards of supervisors and city councils are also directed to publish notice of meetings in which a comprehensive plan will be considered for adoption. Following adoption, copies of county comprehensive plans are to be sent or made available to neighboring counties, cities within the county, the council of governments or regional planning commission where the county is located, and public libraries within the county. Cities are to send or make available copies of comprehensive plans to the county where the city is located, neighboring counties and cities, the council of governments or local planning commission where the city located, and public libraries within the city.

Iowa Code Chapter 28I, Metropolitan or Regional Planning Commissions, was also amended to state that comprehensive plans completed under this chapter shall be made with consideration of the Iowa Smart Planning Principles.

Nothing in this bill should be read to negate local comprehensive plans already in effect prior to the Act's passage and should not hinder cities, counties, and regions from producing innovative plans that go above and beyond the guidelines listed above.

The third section of the Act created a 33-member lowa Smart Planning Task Force to develop recommendations to the Governor and General Assembly regarding effective implementation of the Smart Planning Act. The Iowa Department of Management (IDOM) or its designee will provide administrative support for the Task Forces' activities and may request assistance from the Iowa Association of Regional Councils.


ager crawled across a high trestle train bridge during a night time thunderstorm in July 1881 to warn another train of a washout. Serving as a transportation information center, it would include not only railroad history, but the Lincoln Highway history as it passes through the area and over the Des Moines River. This center could also be used for hands-on art, history, and nature classes for both residents and visitors.

In Story County, a new initiative created through the County is the C2C (Cornerstone to Capstone) Plan. This plan takes into consideration city plans within the county, MPO (Metropolitan Planning Organizations) plans, neighboring counties, and the elements within the Iowa Smart Plan.

An example of a County and a City working together is the Ames Mobility 2040 Plan, a long-range transportation plan recently adopted by the Ames Transportation Policy Committee, of which Story County is a voting member. The plan outlines the city's vision for transportation over the next 25 years. The plan includes in-depth analysis, goals, and a project list for transportation related improvements. Proposed projects in the MPO planning area include intersection improvements, traffic signal adjustments, trail connections, pedestrian improvements, and mass transit infrastructure improvements. The majority of the LRTP proposed projects, if completed, will be done within municipal boundaries but could have unforeseen impacts on Secondary Roads in Story County.

Not all plans use all 13 elements suggested in the Iowa Smart Planning Act. Larger communities generally do, smaller communities do not. Due to the many rivers and streams in Iowa, several plans address flooding- how to mitigate floods and how to respond once they have occurred, have been made. Improving wetlands and habitats are addressed in a number of plans, with the Boone County comprehensive plan citing which plants, birds, mammals, reptiles, and amphibians are endangered or threatened on either a federal or state level. The Lincoln Highway Heritage Byway Corridor Management Plan addresses this topic in Chapter 3, Section 2.

The Pottawattamie County Comprehensive Plan specifically addresses the Lincoln Highway and Scenic Byways in part of the plan.



Kate Shelley (inset) and the bridge she crawled across

"Several sections of the scenic highways have experienced development of large concentrations of individual dwellings to the point where views of the Loess Hills' valleys and views have been blocked from the 'Scenic Byways" or Highways (Old Lincoln Highway). A few multiple lot subdivisions exist within the Loess Hills region; however the vast majority of these dwellings were developed as separate parcels. In order to protect these valleys and vistas, the following policies have been developed:

LOESS HILLS DEVELOPMENT POLICIES

A variety of policies have been considered that could be utilized to limit continued development in the Loess Hills.

Policies to be considered when developing in the Loess Hills are as follows:

- Promote preservation methods that preserve the Loess Hills region, and at the same time allow appropriate levels of development
- Limit the concentrations of single family dwellings along hard surfaced county roads, and State and Federal Highways. Examples currently exist where rows of dwellings along these hard surfaced roads block scenic views to the valleys and canyons beyond.
- Establish provisions within the Zoning and Subdivision Regulations that prevent erosion of sensitive Loess Hills soils. Changing the natural topography for dwelling sites and entire subdivisions can, and has, severely damaged the ecosystems of the hills below the development sites.
- Devise methods that promote the least amount of site leveling and re-grading by "incentive zoning" techniques that allow smaller lot sizes if the dwelling footprint "steps" with the natural topography to limit the need for excess excavation.





Loess Hills Nature Center

- Clustered subdivisions should utilize the natural topography to "step" the dwellings into the hillside to retain natural grades as much as possible.
- The majority of development in the Loess Hills has been by individual dwellings, as opposed to multiple lot subdivisions. Establish a stringent subdivision review and compliance process that "clusters" dwellings together in regions of the Hills that are environmentally suited.
- Limit development along the designated roadways of the Loess Hills National Scenic Byway.
- Implement protective measures to limit excavation within sensitive soil areas, such as the Loess Hills region, by developing a Slope Protection Overlay District.
- Implement grading permits with varied standards based on the quantity of soil disturbed and establish local criteria for development and enforcement of storm water pollution prevention plans (SWPPP) and erosion control plans.
- Promote Loess Hills related tourism, as appropriate."

Another section of the Pottawattamie County Comprehensive Plan states,

"The Loess Hills Commercial Overlay District allows for limited commercial land use that would enhance the socio-economic aspects of the Loess Hills. The district would be in close proximity to the Lincoln Highway Heritage Byway with the intent of this use to encourage limited commercial development associated with locally made or grown products that would include such types as arts, craftsmanship, foods, wine, and produce".

Incorporating ideas from the plans/websites listed in Appendix B of this document and those submitted during the Lincoln Highway Heritage Byway public engagement process, a Corridor Management project plan with timeline and possible partners/lead agencies was developed (see Chapter 5, Section 7 for that listing).

Section 5: Corridor Defined

The corridor for a Byway may be more than just what a person might see on either side of the road. The road itself, locations to either side of the road, and those located within a reasonable traveling distance from the road may be included in the corridor. As amenities, attractions, and sites change from county to county, the actual boundary of the Byway may vary. Since the Lincoln Highway travels as an east/west road, the boundaries of the Byway will be to the north and south of the road.

Originally, a five-mile band was considered for the Byway corridor. It was felt that a traveler might deviate five miles to visit an awesome park, significant historical feature, or other important site. An exception to this rule is Herbert Hoover's Presidential Library and Museum in West Branch. A history buff, as one might be when traveling the Lincoln Highway, might be willing to drive 21.5 miles or 25 minutes by car to see a Presidential Library. Other sections along the Byway, like in Benton County, may only have one attraction right along the roadside (Youngville restaurant) and the corridor boundary could narrow significantly.

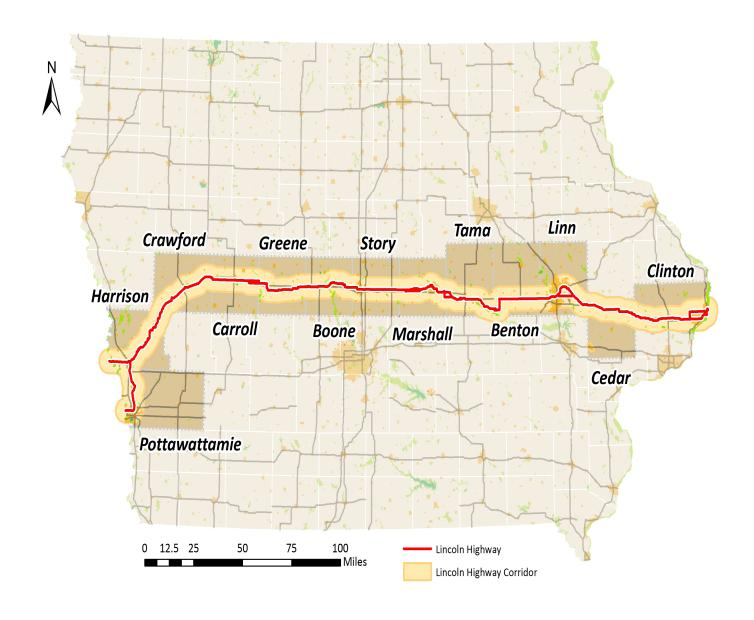
Following is the corridor as defined by the Byway Committee, based on input from the community input meetings held in 2015 and the open forum meetings held in 2016 which roughly a five-mile band on either side of the Lincoln Highway.



Herbert Hoover Presidential Library and Museum and the Youngville Cafe (inset)




Map of Corridor Boundaries





Chapter 3: Visitor Experience





Section 1: Finding & Following the Byway

<u>Subsection 1</u>: Lincoln Highway Heritage Byway Signage

History

When the Lincoln Highway was developed in 1913, the Lincoln Highway Association led the way to improve the road and encourage paving the route. They developed the red, white, and blue logo with a large "L" and painted the design on rocks, fence posts, telephone poles, and anything they could to show directional change within communities or in the open land.



Original LHA sign

From Drake Hokanson's book, The Lincoln Highway: Main Street across America.

"In 1928, Gael Hoag, the last paid representative of the LHA made notes of where directional markers should be placed. With old friends in the cement industry, some three thousand markers were cast, each with a small directional arrow and a small bronze bust of Lincoln. Around his profile were the words 'This Highway dedicated to Abraham Lincoln.' It was a last flourish for the Lincoln Highway Association, the last of many efforts that was to keep this highway in the minds of Americans across the nation, and it was planned accordingly. Gael Hoag arranged for the Boy Scouts to place these markers along the highway, and better yet, arranged with troops all across the country to have the signs all placed on the same day.

The markers were all shipped to towns and cities along the line, and the holes dug in preparation. Then on September 1, 1928, eight months after the active association had ceased to exist, Boy Scout troops across the country fanned out with their loads of markers. At an average of about 1 per mile, they lowered the concrete markers into the holes, leveled them, tamped the solid tight around them, and went home."

Signage Today

Over time, some of these markers have gone missing due to road improvements, theft, or vandalism. One of the first projects of the 1992 re-formed lowa Lincoln Highway Association was to identify where original markers are located and to make sure that there is at least one in every county along the route in lowa.



Current signage

When the Iowa Department of

Transportation developed the Lincoln Highway into the Scenic Byway program, permission was given by the LHA to use the red, white, and blue logo with the large "L." Using as much of the original route as possible, the lowa Department of Transportation Wayfinding signage plan was developed (sign map by jurisdiction) and a mapping system of Byway signage locations given to each Byway manager. The initial installation of signs was outsourced by the IDOT and the Lincoln Highway Heritage Byway conducted a sign inventory along the Byway in 2014. Over 120 signs of the nearly 1,150 signs were missing or needed replacing. In 2015, the Byway started to contact city or county staff to have those signs installed. Subsequent inventories will be done by driving the entire route using new DOT software. Inventories are to be done every three

to four years.

Auto tours and motorcycle groups often travel the Lincoln Highway just by following the Byway signs. Groups may travel just a portion in Iowa, across the state, through multiple states, or the entire length from Times Square to San Francisco. Europeans have also been known to ship their cars to the United States, traveling from New York to California and then shipping their cars back home. Iowa has been reported to be the best signed state by several travel groups.

The Lincoln Highway Heritage Byway submitted the first change in the signage program in October, 2016. Harlan Quick, the State Center Mayor and Marshall County LHA Consul, requested that the first route on 4th St SE be designated as a loop section of the Lincoln Highway Heritage Byway. A DOT grant helped restore a cottage-style Home Oil gas station on this stretch of city streets. The station is now used as the State Center Police Department. State Center would like visitors to the city to drive by and stop to visit this historic building. It would also be a great location for interpretation about gas stations, repair shops, and early traveling by auto. The Lincoln Highway Heritage Byway submitted this route change to the DOT for the addition of 14 city blocks as a loop in State Center.

More information on DOT signage can be found at http://www.iowadot.gov/iowabyways/signage.html. This site includes the byway signage manual and other resources.

Documentation

Lincoln Highway Heritage Byway signage documentation can be found in a series of different documents. All of these documents can be found in Appendix C.

Included in this series of documents is the Registration of Mark with the Iowa Secretary of State. This is for both approval of the Lincoln Highway Heritage Byway logo for transporation usage as a sign along the road way and approval to be used in advertising and business purposes.

The DOT's Lincoln Highway Heritage Byway Policy and Procedures Manual follows the Registration of Mark in Appendix D. This covers procedures regarding size, color, and logos used for Lincoln Highway Heritage Byway signs.

Finally, a spreadsheet of inventory listings taken in 2013 by the Lincoln Highway Heritage Byway Coordinator can be found in Appendix E. Maps by county follow this spreadsheet that show the location of each sign.

<u>Subsection 2:</u> Other Signage along the Lincoln Highway Heritage Byway

Primary Highways under DOT Control

The Office of Traffic and Safety in the Iowa Department of Transportation has an Advertising Management Section to oversee signage along the state's primary highways. The general prohibitions and signs controls through this department apply to all primary highways including signs located in:

- Cities, if they are visible from the primary highway and located within 660 feet of the highway right of way (ROW).
- Rural areas, if they are visible from the highway, regardless of their distance from the highway right of way.

The sign controls do not apply to signs on:

- City and country roads not visible from the Primary Highway System
- Interstate and freeway highways, with the exception of private directional signing. Information regarding controls on interstate highways is in the publication Guide to Iowa Outdoor Advertising Regulations for Interstate Highways.

General prohibitions for signage on the primary highways, except for tourist-oriented directional signs are:

- 1. No sign may encroach on or hang over the highway right of way.
- 2. No sign may be lighted so it impairs the vision of any motor vehicle driver.
- 3. No sign may obstruct the view of any highway or railroad to the extent it makes it dangerous to use the highway.
- 4. No sign may imitate or resemble an official traffic control sign, signal, or device.
- 5. No sign may obscure or physically interfere with an official traffic control sign, signal, or device.

The Iowa Department of Transportation also has regulations for political campaign signs; real estate signs; special event signs; official city and county signs; and church service club and cemetery signs.

Space on blue Logo Signs may be purchased and will include specific information for gas, food, lodging, camping, and tourist attractions. More information about this program is in a publication called *Logo Business Signs* through the Advertising Management Section of the Office of Traffic and Safety.

Private directional signs (located on private property along interstate, freeway primary and primary highways) are intended to inform motorists of public and privately owned sites of natural phenomena, historic, cultural, sci-



entific, educational, religious sites, and areas of natural scenic beauty or naturally suited for outdoor recreation that are nationally or regionally known.

Along the primary highway, as the Lincoln Highway Heritage is in some locations, a private directional sign visible from the primary highway, an individual activity, area, or attraction must meet one of the following conditions:

- a. Have an annual visitor count of 10,000 or more.
- **b.** Be on the National Register of Historic Places and have an annual visitor count of 5,000 or more.
- **c.** Have an annual visitor count of 2,500 or more, of which at least 25 percent of the visitors must reside outside the county in which the activity, attraction, or area is located.

It is imperative for attractions, activities, and areas along the Lincoln Highway Heritage Byway to have guest books available and encourage visitors to sign-in with their residence information. As tourism grows along the Byway, more locations will qualify for these types of signs.

In addition to these above conditions,

- 1. A permit must be obtained prior to erecting the sign.
- 2. Signs along primary highways must be located within 50 air miles of the activity, attraction, or area.
 - a. No sign may be located in any publicly owned rest area, parkland, or scenic area.
 - b. No sign may be located within the adjacent area on either side of the highway within 2,000 feet of such facilities.
 - c. No sign may be located adjacent to the highway on either side within 2,000 feet of an interchange along any interstate or freeway primary highway.
- 3. The sign should not exceed 150 square feet, including border and trim, nor be more than 20 feet in height or length.
- 4. No more than three signs pertaining to the same activity, area, or attraction and facing the same direction can be erected along any one primary highway.
- 5. Signs facing the same direction must be a minimum of one mile apart.
- 6. Messages shall be limited to the identification of the activity, area, or attraction and directional information useful to the traveler in locating it. This may include mileage, route numbers, or exit numbers. The message may include current and sufficient information to inform the motorist of the hours, days, and months of operation.
- 7. In general, flashing, intermittent, or moving lights are prohibited.
- 8. Provided with the permit application, the following information must be provided:
 - a. Proof of required visitor cound and visitor addresses, if neccesary.



Example of a TODS sign

- b. Information concerning when the activity, area, or attraction is open to the public.
- c. Written assurance the attractions, activity, or area complies with all applicable laws concering public accommodations, without regard to race, religion, color, sex, or national origin.

Tourist-oriented directional signage (TODS) are blue signs intended to provide the motorist with specific information about activities or sites of significant interest to the traveling public, and businesses providing motorist services. An example of this blue sign would be for an orchard with its name, a directional arrow, and the number of miles to the orchard from the sign.

The activity or area must be open reasonable hours to the public, not in a residence (unless a separate entrance is convenient and well-marked), located in a rural area or inside a city with 5,000 or less, if the location is not adjacent to the highway or visible from the highway, it must be placed on a higher classified highway to direct motorists to a lower classified highway or a lesser traveled road.

Seasonal activity or sites must have a "closed" panel or masking attached to the TODS when they are closed for a period of time or if hours of operation decrease below the minimum requirements.

There are other special requirements for motorist services, tourist attractions, agricultural activity, and other commercial activities.

County and City (Municipality) Jurisdiction

If a county or city has zoning, which most do along the Lincoln Highway Heritage Byway, there may be ordinances that vary between county to county or by city to city. Each jurisdiction could have varying size requirements, LED restrictions, or other restrictions and fees. If an attraction, activity, or area wishes to install a sign, they should consult the appropriate jurisdiction. If unsure who to contact, a good beginning point will be the Advertising Management Section at the Iowa Department of Transportation (515-239-1296) or the contacts listed for counties and cities in Appendix F.

Section 2: Existing Visitor Attractions and Amenities

<u>Subsection 1</u>: Intrinsic Qualities Overview NATURAL INTRINSIC QUALITY

The Beginning

The Earth's history is divided into three eons. The first two, the Achaean (until 2.5 billion years ago) and the Proterozoic (until .5 billion years ago) are buried under 3,500-4,000 feet of the youngest eon, the Phanerozoic. Rocks from the first two eons are only known from scattered drillings and gravity and magnetic surveys around the state. The better known Phanerozoic Eon is divided into three eras. The longest era, the Paleozoic (until 225 million years ago), is divided into seven periods. During the Paleozoic time, lowa had alternating shallow seas that deposited sediments and uplifts that caused erosion. Gypsum deposits and coal deposits were formed.

Fossils are found in Iowa from the many Paleozoic Era periods.

- Cambrian (burrows, barachiopods)
- Ordovician (orthids, brachiopods, corals, graptolites)
- Iowa Silurian (corals, pentamerids, nautiloids)
- Devonian (spiriferid, brachiopods, corals, echinoderms, stromatoporoids)
- Mississippi (brachiopods, corals, bryozoans, pelecypods, fish teeth, gastropods)
- Pennsylvania (flora and fauna, marine fossils, brachiopods, gastropods, corals, bryozoans, fusulinids)
- Permian (large reptiles and further advancements of marine and plant life, but extinct by the next era)

During the latter half of the Paleozoic Era, parts of North America, Europe, Africa, and South America were joined in one continental mass. Seas frequently invaded the inner regions on the continent and lowa was flooded many times. The rising and falling of water levels formed cyclic deposits of alternating shales and limestones.

One of the earliest finds from these prehistoric times was crinoids in a quarry in LeGrand, Iowa. Iowa, at that time, was located near the equator and submerged under a warm sea. Crinoids (often called "sea lilies" or "feather stars") are echinoderms (spiny-skinned animals) with skeletal parts made of calcareous (limy) plates and are related to starfish and sea urchins. Crinoids have been around since the Ordovican Period until the Mid-Cambrian and almost became extinct in the Permian period. In 1931, while blasting rock at the LeGrand Quarry, a huge rock was discovered that unveiled the remains of 183 starfish and other specimens. Many of these fossils found

in the LeGrand Quarry died on the sea floor about 350 million years ago.

After the Mesozoic Era (Triassic, Jurassic, and Cretaceous periods) came the Cenozoic Era. Deep valleys formed and mammals developed. Starting about 2.5 million years ago, the climate began a series of alternating cold and warm periods. During the cold periods, a number of glaciers advanced across Iowa from the north. Numerous layers of volcanic ash were blown in from the Yellowstone area. The last glacier to deposit till over the entire state occurred before 500,000 years ago. As the glacier retreated and the climate grew warm again, streams developed in the till.

During 300,000 to 130,000 years ago, the climate grew cold again and glaciers of the Illioian Glacial Stage advanced to only parts of Iowa. During the ice advances, the Missouri River Valley was a large drainage way for huge columns of meltwater and sediments from the glaciers. In the winter, the melting was reduced and water volume diminished, exposing the sediments to the wind. The fine sand, silt, and clay picked up by the wind, drifted eastward across the state for thousands of years. This "loess" can be found in in parts of Iowa, but is the deepest in Western Iowa, near the Missouri River thus creating the "Loess Hills" as we know it now.

Iowa, today, is a land between two rivers- the Mississippi on the east edge and the Missouri on the west. Visitors to the Iowa Lincoln Highway Heritage Byway will notice the change in landforms and topography as they travel across the state. Glaciers contributed to the land forms and rivers.

Land Forms Created by Nature

Along the Mississippi River in Clinton County, the river front is generally a level area of stream terraces, paleochannels, backwater sloughs, and oxbow lakes within the broad Mississippi River valley.

Heading west, the Iowan Surface covers parts of Clinton County, Cedar, Linn, Benton, and parts of Tama County. This form is eroded Illinoian till with moderate loess formation, frequently in the form of *paha* ridges, muted relief except for steep rolling hills near river valleys, and deeper valleys. The town of Mount Vernon is situated on a *paha*. The hills east of Tama on Highway 30 and to the north are called the "Bohemian Alps" by the locals. When the Lincoln Highway route was formed, it was decided to detour around the hills and travel through the lowa River Valley instead.

The Des Moines Lobe is often called the Prairie Pothole Region. It was glaciated up until 12,000 years ago during the Wisconsin Glaciation. The area is marked with rolling





Loess Hills

terrain and ridges. Historically, this area was peppered with small interconnected swamps, most of which has been drained for farmland. The lobe is "tongue" shaped and covers parts of Marshall, Story, Boone, Greene, and part of Carroll County.

The Southern Iowa Drift Plain surrounds the southeast and southwest part of the Lobe and covers parts of Tama, Marshall, Carroll, Crawford, Harrison and Pottawattamie counties. In Iowa, it covers almost the whole southern half of the state and consists of rolling hills of Wisconsin-age loess on Illinoian (or earlier) till.

The western edge of the Lincoln Highway Byway, in Harrison and Pottawattamie County, has the most unique landform with the Loess Hills. It is very thick deposits of loess (wind swept soil) which was deposited during the Wisconsin and Illinoian period.

Along the very end of the Byway is the Missouri River Alluvial Plain which may be the only true flat region of Iowa. It has terraces, sloughs, and oxbows. Its valley trench is not as deep as the Mississippi River system and the Missouri River is a much narrower channel. The Missouri River is a very fast moving river.

There are many other rivers and streams throughout Iowa. They, and the landforms mentioned above, contributed to the way Eastern Europeans and others settled the land, as well as how they made a living and added to the story of the Lincoln Highway.

Vegetation and Habitats

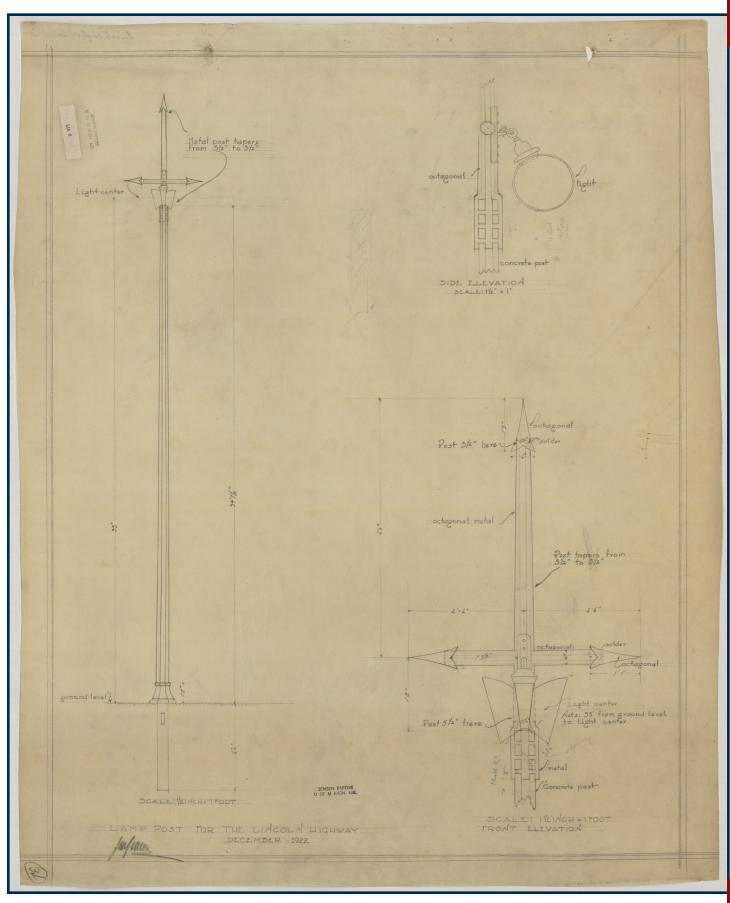
Vegetation along the Lincoln Highway Heritage Byway includes habitat for many animals and the vegetation helps protect the streams and rivers, aiding the fish habitats. Native prairies contained very tall grasses and wildflowers. In Pottawattamie County, it is reported that grapes, gooseberries, raspberries, and crab apples grew wild. Honey Creek, also in Pottawattamie County, was named

for the many wild bees that were found in the area. Calamus in Clinton County was named for the nearby creek, which was named for the plant *Acorus calamus* or "Sweet Flag" plant that grew nearby.

Even the Lincoln Highway Association (LHA) understood the importance of vegetation along the road. They wanted to enhance natural resources while developing a road system through hills, farmland, and river valleys. The LHA hired a pioneering landscape architect, Jens Jensen, who had done work in Chicago parks and over the years collaborated with architects Louis Sullivan, Frank Lloyd Wright, George Maher, and Albert Kahn. Kahn had built several homes for the Ford family in Michigan and Maine and Jensen was called upon to create the landscape designs for them. Jensen also worked on other projects for Henry Ford including the Dearborn Inn, Henry Ford Hospital, and Henry Ford Museum. Jensen, a Danish immigrant, embraced the prairie style of landscape architecture and led the movement to conserve natural areas. He used indigenous plants, natural-looking waterways, layered stonework, meadows, and sun-openings. Jensen was not only known among the auto industry and Detroit, but in the nation as he was named "dean of American Landscape architecture" by the New York Times. Jensen said, "Every plant has fitness and must be placed in its proper surroundings as to bring out its full beauty. Therein lies the art of landscaping."

For the LHA, Jensen designed an "ideal" section complete with a seating area to view the traffic on the Lincoln Highway, campgrounds, and picnic areas. A sample "ideal" mile was built in Indiana, but no others have been built to date. In another drawing of what to plant in a prairie area, he includes specific directions not to plant in formations, but to disperse them so they grow in a natural manner. He also designed a lamppost for the Lincoln Highway as the original plan was to light the entire length and include a lane for bicycles. Bicycles were important to Carl Fisher, who originally devised the plan for the Lincoln Highway. He had been a bicycle enthusiast, having raced and sold bicycles prior to the invention of the automobile.

Today the vegetation is under county, state, or municipality jurisdiction. County engineers or cities may apply for Living Roadway Trust Fund assistance for equipment, seeds, or to create plans and take plant inventories. The 13 counties along the Byway handle vegetation differently. Linn County has applied every year for some type of funding and is the number-one funded county in lowa. Next-door, Cedar County has not applied at all and would like assistance doing so. Carroll County has found random plantings to not be successful and does not do burns, but is spot spraying. Farmers, themselves, are burning the ditches. Greene County farmers are not excited about native plantings as it can create havoc with their tile systems. Crawford County residents dislike native plantings



Lamppost sketch by Jens Jensen

in the rural areas, as the right-of-way (ROW) is too narrow and tall plantings create obstructions when trying to view animals (deer) crossing the road. Native plantings create sod and water does not drain off the roadway effectively.

According to Iowa Code 314.17, mowing of roadside ditches is restricted until July 15th to protect young pheasants and other ground-nesting birds until they are ready to fledge. The law, which applies to county secondary roads as well as state primary and interstate highways, also protects habitat for pollinators and other beneficial insects, including crop-pest predators. The exception to this law is:

- Within 200 yards of an uninhabited dwelling
- On a right-of-way within one mile of the corporate limits of a city
- To promote native species of vegetation or other longlived and adaptable vegetation
- To establish control of damaging insect populations, noxious weeds, and invasive plant species
- For visibility and safety reasons
- Within rest areas, weigh stations, and wayside parks
- Within 50 feet of a drainage tile or tile intake
- For access to mailbox or for other accessibility purposes
- On right-of-way adjacent to agricultural demonstration or research plots.

In addition to the land adjacent to the roadway, there are other sections of native areas that need protection and they are classified as the following:

State Preserve

Highest level of protection

- Protection, management, and use governed by Chapter 451C.1 of Code of Iowa
- Seven-person Preserves Board, appointed by the Governor and director of DNR advises DNR on acquisition, dedication, and management of State Preserves

Five Categories of Preserves

- Natural Preserve based on biological features
- Geological Preserve
- · Archaeological Preserve
- Historical Preserve
- Scenic Preserve

Only 95 dedicated State Preserves in Iowa Little or no development on areas May be privately owned versus publically owned

Parks

Generally selected because of unique area, but not the uniqueness of preserve

Generally intensively managed for recreation

• Usually managed for non-consumptive reasons

Generally publically owned, managed, and operated by national, state, county, or municipality entities. They can be also be privately owned.

Wildlife Management Areas, State Forests, Marshes/ Prairies/Wetlands

- Publically owned and managed- perpetually owned and managed
- Public use areas

Under each of these types of protection, there are different hunting and fishing regulations, including no hunting or fishing. Websites and posted signs will indicate what is allowed and what it not. In many areas along the Byway waterfowl, pheasant, quail, deer, turkey, rabbit, and squirrels may be hunted. Fish populations can include channel catfish, crappie, bluegill, largemouth bass, walleye, or tiger musky depending on the river, stream, lake, pond, or manmade lake.

Endangered Species

Over time, either through natural causes or manmade causes, certain species have become endangered or threatened. Species may either be on a Federal or a State Endangered (E) and Threatened (T) List. Usually the habitats near rivers or streams have been disturbed or are not connected to allow for species to travel for hunting, nesting, and reproduction. On the next page is the Federal List for the 13 counties the Lincoln Highway Heritage Byway travels through.



Threatened and Endangered Species

Туре	Species	Clinton	Cedar	Linn	Benton	Tama	Mar- shall	Story	Boone	Greene	Carroll	Craw- ford	Harri- son	Pott.
Bird	Piping Plover												Т	Т
	Lessor Tern												Е	
Mam- mal	N. Long Eared Bat		Т	Т		Т	Т	Т	Т					Т
	Indiana Bat					E		E						
Fish	Palid Stur- geon												Е	E
	Topeka Shinner						E		Е	E	E	E		
	Higgins Eye Peraly Mussel	E		E										
Insect	NONE													
Rep- tiles	NONE													
Snails	Iowa Pleis- tocene Snail	E												
Plants	W. Prairie Fringed Orchid			Т	Т	Т		Т				Т		
	E. Prairie Fringed Orchid			Т										
	Prairie Bush Clover			Т				Т						
	Meads Milk- weed	Т												

T = Federally Threatened Species E = Federally Endangered Species



ARCHAEOLOGICAL INTRINSIC QUALITY

According to the Office of the State Archaeologist housed at the University of Iowa in Iowa City, there are approximately 27,000 recorded archaeological sites in Iowa. Most people are unaware of and would pay little attention to the vast majority. Many sites are completely gone or badly disturbed by plowing, by erosion, or by roads and other development. Large rivers appear to have been the highways of prehistoric people, and similar site types often cluster along specific river systems. Archeologic sites are documented but often exact locations are not shared with the public in order to aid preservation. As river banks erode and more soil is disturbed, additional artifacts may surface. If a new, unreported site or artifact is found, please contact:

Site Records Coordinator Office of the State Archaeologist The University of Iowa

700 Clinton Street Building Iowa City, IA 52242-1030 (319) 384-0732

Email: collen-eck@uiiowa.edu

The term "prehistoric" is often used to describe the time prior to any contact established with European settlers (approximately 1676 AD). The time after European contact is known as "historic." Twelve-thousand years ago, people and cultures moved about the state finding plants and animals to eat and sometimes growing their own food. They did not live within state, county, or city boundaries. Therefore, the archeologic intrinsic quality is difficult to explain by county, so the following detailed explanation is given for the state of lowa, as a whole, but emphasizes what occurred along the Lincoln Highway. The other intrinsic qualities will be shared county-by-county.

CULTURAL INTRINSIC QUALITY

After the Blackhawk Wars, the land west of the Missis-sippi River opened up for settlement. Eastern Europeans and others settled in Iowa. Not only were there pockets of German and Czech towns, but a variety of religions with Quaker, Amish, and Mormons leaving their influences and creating communities along what would become the Lincoln Highway. The Meskwaki Indian tribe also came to settle near the Iowa River in Tama County. Each group brought their own celebrations, arts, foods, and way of life. Much of this is still apparent today.

HISTORICAL INTRINSIC QUALITY

The Lincoln Highway Byway is best known for its historical feature. When Henry B. Joy, President of the Packard



The Lincoln Highway mirrors the railroad tracks

Company, and Carl Fisher first set out to create the first coast-to-coast highway, they looked for the most direct route. In lowa, they needed to cross two major riversthe Mississippi and the Missouri. It is no coincidence that the Lincoln Highway in lowa runs beside the Union Pacific Railroad. The railroad came through first and found the flattest, less swampy areas to lay their track. The Lincoln Highway mirrors the train track and in many parts of the state, runs just within feet of the railroad.

Now that is not to say that automobiles had an easy time traveling through Iowa. The Des Moines Lobe area, known for its swampland, proved to be a challenge to travelers. As road improvements were made and technology developed on how to build roads, bridges, culverts, etc., travel became more common.

To accommodate these travelers, gas stations, restaurants, repair shops, and tourist cabins opened up. Some of these are still open for business, others are now museums, some are unoccupied, and some have met the wrecking ball.

There are other historical features, museums, and places of interest along the Lincoln Highway Heritage Byway related to the railroad, the settling of the land west of the Mississippi River, and the residents. This Byway story is more than the evolution of transportation, but that is a large share of the story.

RECREATIONAL INTRINSIC QUALITY

Along the many rivers and natural areas, the land offers diverse recreational activities. In the warmer monthscamping, swimming, hiking, biking, fishing, and birding are some of the activities. In the colder months, hunting, ice fishing, skiing, snowshoeing are offered. Other recreational activities include: golfing, bowling, basketball, and many others. Often these are privately owned as compared to the natural environments that are managed by the State of Iowa, County Conservation Commissions, or the Department of Natural Resources (DNR).

SCENIC INTRINSIC QUALITY

Travelers will find several scenic places along the Lincoln Highway Heritage Byway. From high bluffs overlooking the Mississippi River, to the Loess Hills overlooking the Missouri River; from the hills near Tama to the many river valleys, there are diverse locations along the way to stop and enjoy the sights.

<u>Subsection 2</u>: Details of Archaeological Intrinsic Quality for the Lincoln Highway Heritage Byway

The story of Iowa, her land, and her people stretches back into some of the farthest reaches of human history. The story of this state can be said to start during what is referred to as the Paleo-Indian time period which dates back to 20,000 years ago. Current archaeological theories promote the idea that colonization first occurred during the last Ice Age (known as the Pleistocene epoch) when glaciers covered much of North America, Europe, and Asia. Water levels would have dropped and land may have been exposed in which people, plants, and animals may have used to migrate between continents. Evidence of these early people and their descendants is scarce in Iowa, but what archaeologists do know stems predominantly from Clovis and Folsom sites that are typically found close to running water and have abundant flint in nearby areas. The earliest remaining evidence of the Paleo-Indian period is dated to approximately thirteen thousand years ago.

This evidence is in the form of projectile points, called Clovis or Folsom points respectively, which are representative of the unique construction for this particular time period. A Clovis point may be identified as such if it three to six inches long, thin, laurel-leaf shaped and shows evidence of fine chipping. Furthermore, these points also have fluting that runs from the base of the point up towards the center and may have made it easier to attach the point to the wooden shaft that comprises the entire weapon. Although these points may be found all across the state of Iowa, one of the largest caches was found at the Rummels-Maske site in Cedar County near Hare Run. In 1965, Wayne Rummels and Richard Maske contacted the Office of the State Archaeologist concerning a few stone spear points they had discovered in a cornfield. At this particular archaeological site, more than 20 complete and fragmented points were discovered in a plow zone that was being worked over in a farming operation. The points were all made of a rock called Burlington chert, which was a considered a quality material by the Paleo-Indian people. The chert is a stone that is found embedded in limestone deposits throughout southeastern lowa and evidence suggests that early inhabitants placed high value on the stone and would travel or trade to procure it.

Unfortunately, many historical artifacts do not withstand the test of time particularly well and as such, we know very little or nothing at all about how these early lowa people arranged their societies, what they wore, or how they made their homes. It is assumed that these were a nomadic people that moved with herds of



Rummels-Maske site

wild game such as mammoths, horses, bison, and even camels. As such, it is likely that these earliest inhabitants traveled and lived in groups large enough to effectively hunt and kill the big game that seems to have formed a significant part of their diet. Additionally, working on the supposition that tribes were nomadic, archaeologists have proposed that homes were presumably created with ease of traveling in mind. A frame may have been created from flexible braches or bones and then been covered with animals skins or woven mats. Clothing is likewise thought to have been made of animal skins that were tanned, stretched, and possibly decorated with items such as feathers. These suppositions along with the physical evidence that has lasted thousands of years form the foundation for all that archaeology knows about the people who first called Iowa home.

The Archaic period follows the Paleo-Indian prehistoric time period and is generally demarcated between 10,000 and 3,000 years ago. Archaeological remains from the Archaic period are scattered throughout the state of lowa and the most commonly found remnant is a characteristic type of stone point that would have been attached to a wooden shaft for hunting purposes. However, additional stone artifacts are found more often than in the earliest era of lowa's history and the remains discovered include items such as drills, scraping stones, and blades made from stone. First emerging during this Archaic period were stone tools constructed by pecking and abrading rather than the former traditional method of chipping away at the stone. This new technique was an important advancement that allowed native people to begin to work with harder stones, such as granite and quartzite. Consequently, tools were increasingly durable and could be used to grind, crush, and chop more efficiently. Stone tools regularly found that date to the Iowa Archaic period are abraders, axes, manos, and metates. According to the Office of the State Archaeologist of Iowa, manos were stones that were used by early natives to grind seeds and nuts by a crushing or rubbing them against a stone base that is known as a metate.

The Iowa Archaic period ushered in additional technological advances, including new hunting techniques. One such advancement was the use of the bannerstone as a weight on the atlatl or spear thrower. The atlatl is a multi-component tool that typically consists of a wooden shaft, roughly two feet in length, which was fitted with hook, typically made of antler bone, and finally a handle at the opposite end. A bannerstone is heavy, polished stone that was perforated and created to resemble boats, birds, and other animals. The bannerstone weights were fitted onto the wooden shaft of the atlatl and are responsible for changing the way natives hunted. The ramifications of this advancement were enormous as it would have allowed Archaic hunters to hurl their spears further and with greater force. This meant safer hunting for the men because the distance between hunter and hunted increased as well as the increased number of successful kills. The kill provided families with fresh meat for cooking, bones for tools and decoration, and skins for clothing and housing.

In addition to new stone artifacts, archaic people in lowa also created a range of bone and copper products. Bone awls have been discovered across the state and were most likely used in the creation of baskets to work the necessary fibers as well as to pierce the tough hides of animals. Another tool used to work animal skins during the Archaic period are bone scrapers that were utilized in the preparation and dressing of hides. In Cherokee County, a unique archaeological find was discovered: a hollow bird bone that had been carved into a whistle. It is believed to be the earliest artifact of its kind ever discovered in North America. Furthermore, it is during this archaic period that native people began to work with raw copper that was primarily mined in the Great Lakes region and then transported throughout eastern North America.

Hunting was of crucial importance to the people of this time period. Bison were hunted and killed in large numbers at sites such as Pisgah, in Harrison County (13HR2). In addition to these large animals, people hunted smaller prey such as deer and elk, caught turtles, fish, and birds, and collected wild plants for nuts, berries, and seeds. Approximately 1,000 years ago, natives began to specifically cultivate certain plants; this was a crucial innovation that paved the way for current agriculture. We know about the diets of Archaic lowans because of the middens (garbage heaps) that have been excavated across the state. Also found in the middens are a variety of stone artifacts, flint shards, and bone tools. It appears that the majority of the tools found were used for butchering animals like bison, and dressing the hides of those animals to be used for clothing, shelter, and possibly cooking.

There is no archaeological evidence of pottery during the Archaic Era, which has led many archaeologists to speculate that cooking was done by lining dug-out pits with animal hides that were filled with water and surrounded

by hot stones. Meat and possibly edible roots were placed in the pit with hot water and then cooked. Another possibility involves using hot stones in bags made from animal hides and then placing them along with meat and tubers into a tightly woven basket, which allowed the meat to cook. There is evidence, however, of roasting pits and earth ovens that indicate a variety of cooking practices were used by the Archaic people of lowa.

These early people lived in small groups consisting of a few families that were highly mobile and likely moved in accordance with the different seasons and followed their primary food sources such as bison. As such, temporary housing was an imperative. It seems likely that these migratory people would erect a type of tent with wooden or bone poles and cover it with animal skins or thick, tightly woven mats. Similarly to the tent coverings, clothing was also most likely created by sewing together hides or textiles created by plant material into wearable items. Sewing was done using copper or bone needles.

Death is an inevitable part of life and the native lowans had rituals and burial practices to celebrate the life and death of their people. During this time period, communal graves were common and one such example is the Lewis Central School site located in Pottawattamie County. Human remains are often found covered in red ochre. but archaeologists have no idea what this could be indicating. Bodies were buried with care, typically lying on their side with knees raised to the chest. Personal and oftentimes valuable artifacts such as shell necklaces or projectile points have been found to be buried with these long deceased humans. It is interesting to note that many of these burials mirror what has been found by archaeologists working in Europe or the Near East during the same time period. This suggests that perhaps there was a global connection between peoples living in different areas of the world.

Three thousand years ago, native lowans underwent a change and lifestyle and cultural practices transitioned from the Archaic period into what is known as the Woodland period. The lowa Woodland period is primarily characterized by the appearance of pottery, the presence of burial mounds, and the cultivation of formerly wild plants. Archaeologists traditionally split the Woodland period into three distinct phases aptly named the early, middle, and late Woodland periods. The advent of pottery is of utmost importance to archaeologists; although the ceramics are highly susceptible to breaking, the pottery shards are practically indelible. The nature of these pottery shards gives scientists an unprecedented glimpse into what life may have been like for lowans living during both the Woodland period and thereafter.

Pottery tells archaeologists about the tangible, practical aspects of native life, but it also provides insight into the

artistic traditions and preferences of these early people. There is great variety in the patterns that have been found on pottery shards across the state of lowa; these artistic differences have allowed archaeologists to trace their origins, de-




Illustration of Woodland pottery

termine the popularity of the design, and then witness it morph into newer designs and styles. It appears that the earliest pots were designed based on the woven baskets or leather pouches that had been used by earlier people. Early ceramics were created using a coiling method to build the pot and then padded to create smooth, straight walls with flat bottoms. Archaeologists have found significant amounts of grit (pulverized stone and shells, sand, or plant material) in early ceramic ware. It is likely that this grit was intentionally added to the wet clay in order to prevent cracks in the pottery as it was dried and fired. A notable example of pottery during this early time period comes from the Spring Hollow site in Linn County, in which people began to use wooden or bone tools to incise designs on the clay. Pottery designs continued to morph and become more elaborate as geometric patterns were etched into the clay pots.

The year 200 B.C.E. typically serves as the delineating time in which the Early Woodland period ends and the Middle Woodland period begins. This middle era is differentiated by the presence of what is known as Havana style pottery and large burial mounds that represent the prominently recognized Hopewellian complex. The term "hopewell" is used to describe one of several burial customs that was present, predominantly in eastern portions of America, from approximately 3,000 B.C.E. and the time at which the first European explorers arrived on the shores of the New World. Hopewellian sites are typically funerary grounds that contain a multitude of burial mounds. Archaeologists have discovered that native people practiced cremation, as well as inhumation to mark the passing of their loved ones. The tombs frequently contain unexpectedly rare artifacts and materials, such as: conch shells from the Gulf region, volcanic glass from the Rocky Mountains, and copper from the Great Lakes region. The presence of these goods indicates two significant archaeological revelations. First, it seems probable that the items reveal the respective social standing of the individual with whom they are buried. Second, it also demonstrates that a widespread network for trade existed across the United States with people moving and exchanging goods across broad stretches of land.

The demarcation between the Middle Woodland period and the Late Woodland period is the year 500 A.D. There are several noticeable changes in culture and lifestyle

that differentiate the two eras of time. The larger, more permanent villages that characterized the middle period gave way to smaller, temporary camps that allowed the people to migrate with the seasons. Mound building continued in honor of the dead, but the size and shape shifted dramatically. Tall, conical mounds are the hallmark of Middle Woodland burial mounds, but the Late Woodland people preferred mounds that that were linearly oblong. In Northeastern Iowa, natives created burial mounds in the shape of animals, such as birds and bears. Furthermore, these burial mounds typically lack the "luxury" items, such as copper and obsidian, which were prominent during the Middle Woodland period. Pottery styles also shifted during this time period. Pots became more rounded in shape, openings at the top narrowed, and the decorations were relatively simple.

Social groups during the Woodland period were likely small and consisted primarily of immediate family members. It is, however, thought that larger groups may have formed at certain times during the year to cooperate in hunting ventures or the gathering of bountiful fruits and plants. Burial mounds may have served a number of purposes for the Woodland people including marking tribal boundaries and serving as a gathering place for larger numbers of people to celebrate or mourn. The Woodland period is when archaeologists begin to note the first, true and purposeful cultivation of plants such as squash, sunflowers, and tobacco. The earliest evidence of cultivated tobacco in Iowa comes from the M.A.D. site in Crawford County. In the Late Woodland period, corn became a solid staple in the diet of many native lowans. Hunters continued to utilize spears or darts up until the Late Woodland period, when the bow and arrow were becoming increasingly prevalent, as the projectile points discovered suggested.

Great Oasis is a sub-culture in the Late Woodland period and is thought to have developed from the Woodland culture around 900 A.D.. Archaeological excavations indicate that Great Oasis people chose to construct their homes on low ground, typically on terraces above river floodplains. Some of the best examples of these building sites were found in Boone County, Iowa at the Hubby, Meehan-Schell, and Old Moser Villages. These excavations have provided insight into the construction of houses as well as the towns as a whole. Houses were "wattle and daub" construction, in which wooden posts were erected and then flexible sticks were woven between the main posts and then coated with a mud mixture. The homes were fairly long and rectangular and likely had an entryway that was covered and extended outwards from the main section of the home in which families resided. Inside the home, archaeologists have found a central fireplace and numerous cache hollows in which perishable food items were stored. If the food rotted or was unearthed by rodents, the hollow was filled dirt and debris. The cache pits provide valuable insight into the diets of lowans during this

time. Archaeologists have unearthed large quantities of both deer and elk bones, which speaks to the importance of these two animals in the hunting and gathering lifestyle of native people. It is possible that deer and elk eclipsed even bison as a food source during the Great Oasis time period. The findings in cache pits suggest that Great Oasis people occupied a single site throughout the fall, winter, and spring months and only migrated during the summer months.

Archaeological excavations in the city of Des Moines, Iowa have shown that Great Oasis people cared deeply about their dead. In this single cemetery, nearly one hundred individual remains were discovered and all were positioned similarly with their knees drawn up and tucked close to the chest. The graves also included a multitude of intact pots and numerous small beads that were created from the shells of a freshwater snail that inhabits the Eastern portion of the United States. At the Des Moines burial site, archaeologists also discovered cross shaped relics that were created using a specific variety of clam shells. It is not clear what purpose these artifacts served either in life or after death.

The next segment in the archaeological story of lowa is the Mill Creek culture that primarily developed along the western edge of Iowa on lands near the Missouri River and its tributaries. Houses were constructed in a similar manner to those of the Great Oasis people, being "wattle and daub" and containing several cache pits for perishable food items. When individuals have conducted archaeological excavations, a plethora of gardening tools and plant remnants have been uncovered at Mill Creek sites. This indicates the importance of horticulture to these native people. They grew maize, a variety of squashes and beans, as well as sunflowers and tobacco. The prairie sod grasses would have been nearly impossible to farm and as such, river bottomlands were farmed instead. These dark, rich soils would have been far easier to plow using the handmade tools that were available to these early farmers. Hoes were made from the shoulder blades or skulls of large animals such as bison. Knives, fishhooks, and awls were also manufactured from the bones of various animals.

The presence of so many bone tools, implements, and artifacts tells archaeologists that hunting was another crucial activity in the lives of the Mill Creek people. It is posited that men hunted and fished throughout the year to provide meat for their families, but during certain seasons, larger groups of hunters would gather and work together to bring down bison. A large portion of this meat would be dried and used during the scarcer winter months. Native Americans let little to nothing of their hunts go to waste. The bones were utilized to make tools, but the skins and feathers of animals were also important. Skins were used to make clothing, provide shelter, and keep warm. Feath-



Illustration of a Great Oasis house

ers were used decoratively on ceremonial implements.

Further findings at Mill Creek sites indicate that these people may not have been peaceful hunter gatherers or were surrounded by tribes that wanted to expand. Many of the sites have deep ditches dug around them on three sides which suggest a defensive purpose. It is entirely possible that the disappearance of Mill Creek culture was due to outside pressures that were exerted by neighboring nations that rivaled Mill Creek people. Another possibility is that the changing climate along with depleted resources, such as timber, played a role in the decline. Climatologists have posited that there was an approximately 50 year span (1200-1250 A.D.) in which weather patterns changed and the lands became increasingly dry, which made horticultural efforts difficult.

In the same era that Mill Creek culture flourished in the northwestern portions of Iowa, the Glenwood culture was established in southwestern lowa along the famous loess hills. Of particular interest to many archaeologists are the earth lodges that were constructed during this time period. Glenwood people built houses that were rectangular in shape, but had rounded edges and an opening that faced to the south. What is unique about the construction is that these homes were built within a partial subterranean pit, hence the name "earth lodges." The inside of these dwellings is similar to what has been found in earlier homes with a central firepit and a number of cache pits to store food items. Unlike their neighbors in the north, archaeologists have found no evidence of any fortifications or defenses surrounding the homes or villages. This suggests that the Glenwood people lived peacefully with each other and with surrounding tribes of people.

There is little doubt that agriculture was of great importance to the Glenwood people. Homes were built on land that was relatively easy to till and there are charred remnants of foods like corn and beans. Furthermore, a great many of the tools found at Glenwood sites would have been used in farming, including bone hoes made from the scapula of large mammals (i.e. bison and elk.) Mussel shells were also used for hoes and possibly to shell corn.

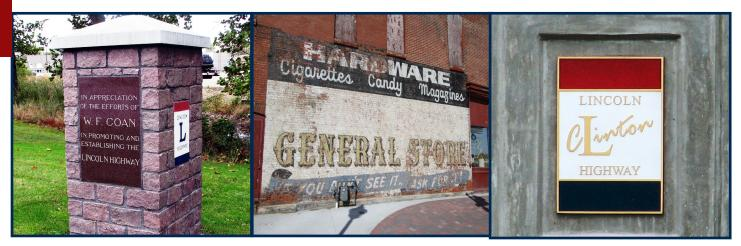
Hunting was as important as always, but the hunting habits and rituals changed with the people and their environment. Archaeologists find little evidence of bison being used as a food source and instead have found significant quantities of deer and elk which could be found in the forests or grasslands. These animals were hunted using the bow and arrow with small projectile points that were notched to fit snugly on the shaft of the arrow.

The final portion of Iowa's archaeological past, (after this point when contact was established with European settlers, it is deemed "historical") chronicles the culture of the Oneota who inhabited the vast majority of lowa between 1200 and 1700 A.D.. Oneota sites are large (typically around one hundred acres) and are predominantly located along the many great waterways that flow through Iowa. Unfortunately, archaeologists know very little about the housing structure of the Oneota people as very few have ever been excavated. But, it is thought that the homes were likely long, rectangular dwellings with the quintessential central fire pit and a number of cache pits. Archaeologists know far more about the death and burials of the Oneota people than they do the housing arrangements as a large number of Oneota burial sites have been excavated. The deceased are laid out in an extended position, rather than curled up as was common earlier. Bodies were accompanied to the grave by a plethora of objects that must have had personal, cultural, or religious significance. Items include whistles crafted from bone, ceramic pottery, and jewelry created using copper, brass, shells, and beads. One of the most noticeable and remarkable features of the Oneota culture is their widespread use of red pipestone which was obtained from a mine source in southwestern Minnesota. Artisans used the pipestone to craft items such as pipes that were used in ceremonies where tobacco was smoked. Various plagues were also crafted and depicted animal and nature scenes as well as geometric patterns.

The Oneota people appeared to have spent relatively equal amounts of time in agricultural efforts and hunting. It is likely that these people were semi-sedentary and lived in more permanent residences during certain seasons, but at other times traveled to follow the bison. The hunting tools and an abundance of bison bones indicate that the bison had become increasingly important to the Oneota as time passed. Some of the latest Oneota sites have shown evidence of the earliest interactions with European settlers which includes the presence of glass beads and various cooking utensils that had never been seen before. The very first recorded contact occurred in 1676 at an Oneota site between French fur trappers/traders and the native loway people.



An earth lodge built by the Glenwood people



Subsection 3: Clinton County

In Clinton County, the Lincoln Highway travels through five communities: Clinton, DeWitt, Grand Mound, Calamus, and Wheatland.

Archaeological, Natural, Recreational, and Scenic Intrinsic Qualities

Background

The Mississippi River, on the east side of the county, forms the border between Iowa and Illinois and gives Clinton County its irregular shape on the east and is known today as Ol' Man River, The Big Muddy, Old Blue, The Gathering of Waters, and other nicknames. The name "Mississippi" comes from either the Ojibwe or Algonquin word "misi-ziibi," meaning "great river." The Mississippi River, beginning in Lake Itasca MN, runs 2,341 miles to the Gulf of Mexico.

The Wapsipinicon River flows to the south on the western side of the county and then in a zig-zagged, almost directly east direction. This river gives the county its non-uniform southern border. Most counties in Iowa are rectangular in shape and only have irregular shapes due to either the Mississippi or Missouri River. Clinton County has both an east and southern non-uniform shape.

According to archeologists, the Oneota culture inhabited vast portions of Eastern, Central, and Northwestern Iowa from 1200-1700 A.D. It is possible to find their human remains in Clinton County buried with whistles crafted from bone, ceramic pottery, and jewelry made from copper, brass, shells, and beads. In September 2015, while preparing a site for a parking lot and retaining wall near the Clinton County Administration building, a human skeleton was unearthed and sent to the State Archaeology Office for analysis. Tradition indicates that this could possibly be a Native American burial ground. In the 1960's, two boys found two or more skeletons in the same location.

Clinton County had some of the earliest settlers in Iowa after the land west of the Mississippi opened up for settlement. There are 23 pioneer cemeteries in the county, which can attest to that fact.

The original Clinton county seat was the town of Camanche. In 1841, it moved to the city of Vandenburg. By 1841-42, that town petitioned to change its name to De-Witt to further honor DeWitt Clinton, Governor of New York, the driving force behind the Erie Canal. As the population grew more rapidly along the river, the towns of Lyons and Clinton fought for the right to become the new county seat. Clinton won out and the citizens of DeWitt, not wanting to lose the distinction of being the county seat, hid the bell from their courthouse by burying it in the Elmwood Cemetery. Later, when a bell was needed for the Christian Chapel (now Grace Evangelical Lutheran Church), the same people retrieved the bell from the graveyard. The town of Lyons is now part of Clinton, which

is now known as the Lyons District, and is on the north edge of Clinton.


In 1878 and again in 1897, new courthouses were built in Clinton. The location for the 1897 building had some construction problems due to quicksand. After some delays and additional costs, the new Romanesque-style courthouse was built of granite and Red Indian Pipestone from Minnesota, and its large central tower of copper has weath-



Clinton County Courthouse

ered to a bright green color. It still stands today.

Traveling to the western part of the county and away from the Mississippi River, the landscape changes to agricultur-



The Lyons-Fulton Bridge

al with fields of row crops, mostly corn and soybeans.

Clinton County, Nature, and the Lincoln Highway

As the railroad came through lowa first and laid its rails, it formed towns, caused towns to move, or even to fail. Often towns were named by railroad officials or after these officials. Two communities in Clinton County did not follow that rule. Calamus is named for the nearby creek that received its name for the *Acorus calamus* or Sweet Flag plant that grew nearby. German settlers from Wunderthausen named Wheatland after President Buchanan's estate.

The railroad became successful in lowa over a few years and the Chicago Northwestern Roundhouse was once the largest of its kind in the nation. The railroad built bridges and found the flattest and driest path to lay their rail lines. Years later, the Lincoln Highway faced some of the same challenges as it navigated alongside the rail line in lowa. How and where was the best place to cross the Mississippi River? The Lyons (Iowa)-Fulton (Illinois) Bridge was determined to be the best place to enter lowa from the east. The Lyons-Fulton Bridge, built in 1891, has now been removed and a newer one built to the south. Prior to bridges all trains, horses, wagons, and people crossed by ferry. Bridges simplified crossing a large river such as the Big Muddy (Mississispipi River).

The Lincoln Highway was developed in 1913, with the route created by existing roads, dirt roads, and wagon trails. In 1919, an Army truck convoy tested out the Lincoln Highway from Gettysburg to San Francisco. Eighty vehicles loaded with 300 men made the trip. In several

locations, it was found bridges were not sturdy enough to carry this load. Many bridges collapsed, but the Lyon-Fulton Bridge survived.

In the early days of the Lincoln Highway, one newspaper counted 400 cars passing the Clinton Courthouse in one hour one evening. Traveling the Lincoln Highway was a popular thing to do. By 1923, there were 38 miles of paved Lincoln Highway from the city of Clinton to Lowden.

At the intersection of US 30 and 67, there stands an original Lincoln Highway marker and a brick pillar with a limestone capstone with the red, white, and blue Lincoln Highway Association logo, and a plaque to honor W. F. Coan, the initial consul of the Lincoln Highway Association for the State of Iowa.

The town of DeWitt is at the intersection of the Blues Highway (#61) and the Lincoln Highway (#30) at 10th St and 6th Ave.

Just outside of Wheatland are three historic bridges. One is completely blocked off from traffic and the other two are need of attention. Clinton County may sell these bridges to neighbors and discontinue their public use. The area is abundant with wildlife and the remains of an earlier Lincoln Highway alignment is seen deep in the woods that has grown around it.

Wildlife/Natural Areas

The largest natural area in part of Clinton County and managed federally is the Upper Mississippi Wildlife Refuge and includes parts of four states: Wisconsin, Illinois, Iowa,

and Minnesota. It was established in 1924 with 240,000 acres as a refuge for fish, wildlife, and plants. It serves as a breeding place for migrating birds, with wooded islands, waters and marshes. The Mississippi River bottom is two to five miles wide. Primitive camping is allowed but for no longer than 14 days. Equipment left unattended over 24 hours is subject to impoundment. Campfires are permitted, but no tree cutting, littering, collecting, controlled substances, private structures, and no firearms or fireworks (except for arms used by a licensed hunter or trapper during the season) are allowed. Alcoholic beverages are permitted except while hunting. Public assemblies permitted with special permission from Refuge Manager. The refuge is for the benefit of migratory birds, fish, plants and animals. Visitors should avoid disturbing Heron and Egret rookeries, eagle nests, ducks, young wildlife, turtle nests, snakes and other animals that share the refuge with humans as it is their home. (42.8488956,-91.895438)

Two other federally managed areas are Bulger's Hollow Recreational Area in the northeast section of the county (41.9364756,-90.1846048) and Lock and Dam #13 in Clinton on the Mississippi River (41.5353,-90.0921).

Syracuse Wildlife Area (41.8297139,-90.7958897) is 538 acres managed by the DNR for hunting in lowland and timber for waterfowl, deer, and turkey. It has primitive camping, hiking, fishing, horseback riding, cross-country skiing, snowmobiling. Three other state managed areas are Barber Creek Wildlife Area (41.7714297,-90.6202366), Goose Lake Wildlife Area (41.9611224,-90.3982162), and Wapsi Wildlife Area (41.7679715,-90.5669804).

Clinton County Conservation manages 2,030 acres of parks, wildlife areas, preserves, and marinas. A few along or near the Lincoln Highway are:

- Killdeer Recreation Area is 16 acres (including a 12-acre lake) with picnicking, fishing, ice fishing, boating and pit toilets (41.8126942,-90.4655089).
- Syracuse Access is one acre and has access to the Wapsipinicon River for fishing, boating, and has a boat ramp. This area is subject to flooding and may be closed periodically (41.831624,-90.794641).
- Grand Mound Conservation Area is 16 acres of undeveloped habitat area, just south of the Lincoln Highway, near the town of Grand Mound (41.825243, 90.6252546).
- Malone Park is a 30 acre park with a nine-acre fishing and swimming pond. It has picnicking areas, beach area, boating, shelter, prairie restoration, disc golf, and pit toilets (41.813185,-90.5669804).

Fishing Access, Marinas, and Boat Ramps

A new fishing access between 5th and 6th Ave., north



Upper Mississippi Wildlife Refuge

on Riverview Dr., just south of the Showboat Theater is handicapped accessible. There is also fishing accessibility along the Discovery Trail which begins at Riverview Dr and 9th Ave. North. The indigenous fish found in the Mississippi River are Bluegill, Sunfish, Crappie, Largemouth Bass, Channel Cat, Walleye, Sauger, Bullhead, Smallmouth Bass, Northern Pike, Flathead Catfish, and Yellow Bass.

The riverfront area where the Lincoln Highway crosses the Mississippi and enters Iowa has been renovated and the marina at 511 Riverview Dr. contains 150 slips from 20-50 feet. They welcome transients, but reservations are recommended. The marina has full service amenities including shower rooms, laundry, gas and diesel, pumpout station, 4-lane boat launch and boater's store. The Candlelight Inn on the second floor of marina offers dining inside or on the deck. There are courtesy slips for dining, but it is suggested to call ahead.

Another marina is in Camanche, called the Rock Creek Marina at 3942 291st St. and is located on the backwaters of the Mississippi River. It offers camping, paddle boat, canoe, boat and cabin rentals, marina, and camp store (41.7583137,-92.8395849).

Public boat ramps are located at:

- 30th Ave. North and McKinley
- 25th Ave. North and Harding St.
- 9th Ave. North on Riverview Dr.
- 19th Ave. South and 5th Ave.

Other Locations of Note

- Discovery Trail is a 14 mile trail starting at Eagle Point Park, through downtown Clinton and ending in the town of Camanche. It is dedicated to three Clinton County Astronauts: Commander Dale A. Gardner (US Navy), Dr. George D. (Pinky) Nelson, Col David C. Hilmers (US Marine Corp). It has tennis courts, swimming, a minor league baseball park, and camping along the trail (41.8976584,-90.1752079).
- The Bickelhaupt Arboretum, 340 S 14th St., Clinton, is a nationally recognized 14-acre outdoor museum of shrubs, ground covers, perennials, and annuals. There is also a Monarch butterfly watch station, bird haven, and herb garden.
- The Soaring Eagle Nature Center, privately-owned at 4201 N. 3rd St., Clinton, offers hiking trails, natural prairie, one-room schoolhouse, nature center, and a butterfly garden (41.8921122, -90.1821292).
- Blue Heron Eco Cruises are given by the Clinton County Conservation Board at Rock Creek Marina and
 - Campground, south of Camanche on Thursday evenings and led by a naturalist (41.7684321,-90.329636).
- The Mississippi River Eco Tourism Center, 3942 291st St., Camanche, houses a 9,000 gallon aquarium with species from



Blue Heron Eco-Cruise

- the Mississippi River along with wetland displays, highlighting reptiles, amphibians, water fowl, and other species that call the backwaters and sloughs of the area home. It also has a large collection of replicas of State of Iowa record fish species (41.7503285, 90.3302446).
- Lyons Four Square Park, at Main Ave. and Roosevelt St. in the Historic Lyons District, has a gazebo and bandshell.

Other Recreational Opportunities

- Canyon Creek Golf, 1871 420th Ave., Clinton
- DeWitt Aquatic Center, 1000 14th St., is on the north side of town and has a zero depth entry and waterslides.
- Emma Young Park, 11th Ave. N and N. 14th St., in Clinton has ball fields, tennis courts, cross-country skiing, hiking and biking trails, playground equipment, concessions, picnic tables, restrooms and shelters, lake area, and a golf hitting area.
- Felix Adler Children's Discovery Center, 332 8th Ave. S, is named for world-famous clown and Clinton native, Felix Adler. It has 20 permanent and traveling interactive exhibits.
- Imperial Lanes, 823 S. Washington Blvd., Camanche.

- Legends Sports Bar and Grill (for billiards), 2118 Harrison Dr., Clinton.
- There are many smaller neighborhood parks managed by the City of Clinton and offer playgrounds and other opportunities for recreation.
- The Oaks Golf and Dining, 3330 Harts Mill Rd., Clinton.
- Plaza Bowl of Clinton, 1119 North 2nd St., Clinton.
- Prairie Pastures Dog Park on N. 3rd St. in Clinton is on a site of a former zoo, so it offers 8 acres of offleash adventures for dogs of all ages, including unusual structures, varied terrain, and a swimming pond (41.7503285,-90.1821292).
- Riverview Swimming Pool, 101 S. 1st Ave., in Clinton offers lap swimming and a water slide.
- Wild Rose Casino, 777 Wild Rose Dr., Clinton

Scenic Views

The Eagle Point Park, 3900 N. 3rd St., was established in 1937 on 200 acres and has a rustic lodge with large glass windows. The park offers panoramic views of the Mississippi River and the birds, plants, and animals that call the area home. The area is home to migrating bald eagles, wild geese, ducks, turtles, and cranes. Nearby lily pads, when in bloom, are spectacular. Watching barges and other water craft travel through the Lock and Dam #13 is a favorite activity for both residents and visitors.

Historical and Cultural Intrinsic Qualities

Buildings and Objects of Note

Perhaps because of the proximity to the Mississippi River and the east/west railroad line, the cities of Clinton, DeWitt, and Low Moor were considered three of the strongest points along the Underground Railroad system, which in the 1850s spirited slaves out of the south.



View from Eagle Point Park

Between 1850 and 1900, the towns of Lyons and Clinton became the center of the lumber industry and the area was known as the "Lumber Capitol of the World." Huge log rafts floated down from Wisconsin and Minnesota bringing logs to be cut into lumber to Clinton and then shipped by rail



Curtis Mansion

or by river. Between 1850 and 1890, Clinton boasted 13 resident millionaires - more millionaires per capita than any other town or city in the nation. A typical saw mill employed 300 men and boys who worked 10 hour days, six days a week. Clinton and Lyons hosted three steamboats per day, or 1200 per year. By 1900, the northern forests were depleted and mills closed.

Large homes or mansions were built in Lyons and Clinton for the many lumber barons, like the Curtis Mansion at 420 5th Ave. S, home now to the Clinton's Women's Club. The Randall House was a plush 300-room hotel which never opened its doors for business. Completed in the depth of financial panic in 1857, no one could be found to lease or operate it. A group of Lyons investors traded the building for land in South Dakota. In 1880, the Randall House was dismantled and shipped by rail to South Dakota.

The Sawmill Museum, 2231 Grant St in the Lyons District, pays tribute to this history and has a recreated 1888 lumberjack camp for kids to explore, a Struve mill where a piece of lumber can be followed from rough cut slab to a smooth chair leg, and a restored 1920s sawmill in action. The newest exhibit is an animated "Meet the Lumber Barons" display.

The Clinton County Historical Society and Museum, 601 S. 1st St., is housed in a building built in 1858 as the Commission House for Steamboat. It was sold to the Oakes family for their lumberyard, which operated until 1983.

In 1995, the Society bought it and made it into a museum.

The town of Clinton offers a walking tour which starts at Clinton County Museum and goes to the Lafayette Hotel, the Moeszinger-Marwes Building, and Carnegie Library.



German Hausbarn in DeWitt

The town of DeWitt, a former Clinton County seat, has

an 1878 Opera House, Central Community Historical Museum at 628 6th Ave., and a 1727 German Hausbarn from Schleswig-Holstein brought over from central Germany and re-assembled in 2008. The Hausbarn is located at 1010 6th St. and is used as a museum and as the Chamber of Commerce office.

The post office in DeWitt has a mural painted in 1938 called *Shucking Corn* by John Bloom.



The Shucking Corn mural in the DeWitt Post Office

Wineries and Breweries

Wide River Winery, 1776 E. Deer Creek Rd., is along the bluffs of the Mississippi River at its widest point. Visitors can visit the tasting room, picnic on the deck, or hike the bluff trail for striking views of the Mississippi River and the six acres of vineyards (41.91892,-90.18454177).

Tycoga Vineyard and Winery, 2585 195th St. in DeWitt, opened in 2014 and has an event center, tasting room, and production room (41.8933344,-90.5925965).

Events

- The Lumberjack Festival is held every June at the Sawmill Museum with world class competitors showing their lumberjack skills.
- The Clinton Area Showboat Theater is a professional reparatory theater that performs musical and comedies on a restored old river paddle boat. It is located in the Riverview Park area.
- Clinton Symphony Orchestra concerts are held at the Riverview band shell as well as Juneteenth and the Clinton 4th of July celebrations.
- The Gateway Contemporary Ballet is a pre-professional ballet group that performs at open air concerts and festivals, as well as introducing ballet into schools.
- Felix Adler Days is held every June, complete with a circus.
- Lyons Farmer's Market is held May-November on Wednesday afternoons and Saturday mornings.
- DeWitt holds "Tunes in Town" every Tuesday from June to August in Lincoln Park, between two alignments of the Lincoln Highway.
- Grand Mound's Steam Thresher Show and Car Show are held every July.

Sports Teams

- Clinton is home to the Clinton LumberKings, a Class 1A Baseball team. They are an affiliate of the Seattle Mariners. Games are held April to September at the Ashford University Field.
- The Muddy River Rugby Football Team plays August to November at the George O'Morris Park as part of the USA Rugby Division III Men's Competition.

Colleges and Universities

- The Lyons Female College was the state's first educa
 - tional institution for young ladies, opening in 1858. In 1872, it metamorphosed into Our Lady of Angels Seminary and operated until 1965. The aging buildings were razed in 1969.
- In 1875, the Riverside Institute opened in the empty Randall



The LumberKings were 2016 Western Division Champions

- House and was affiliated with the Protestant Episcopal Church, though not under its control. It went down in the 1880s as other institutions sprung up.
- Wartburg, a Lutheran college, was founded in 1868 in Galena, Illinois, moving to Mendoata, Illinois in 1874; then again to Waverly, Iowa in 1885; and to Clinton, Iowa in 1894. Instruction was given half in English and half in German. In 1935, the college moved back to Waverly where it found its permanent home.
- Clinton Community College was founded in 1946 as World War II veterans returned from the service. It is now a 2-year college offering Associate in Arts (AA) and Associate in Science (AS) degrees and is part of the Eastern Iowa Community Colleges along with Muscatine and Scott County Community Colleges.



Van Allen Building, Clinton

Famous People Along the Lincoln Highway

- Duke Slater, All-American football player who played at University of Iowa and professionally for 10 years. He is enshrined in the College Football Hall of Fame.
- Marcus Childs, a Pulitzer winning author.
- Lillian Russell, Comic Opera and Vaudeville singer and actress. Born Helen Louise Leonard in 1861 in Clinton, moved to Chicago at age 5 and eventually to New York City.
- Felix Adler, famous circus clown.
- Ruby Bell Rickoff, "Madame Coretta," a world famous little person, who at age 13 was 30 inches tall and weighed 19 lbs.
- First triplets born in Iowa (names not found).



Duke Slater



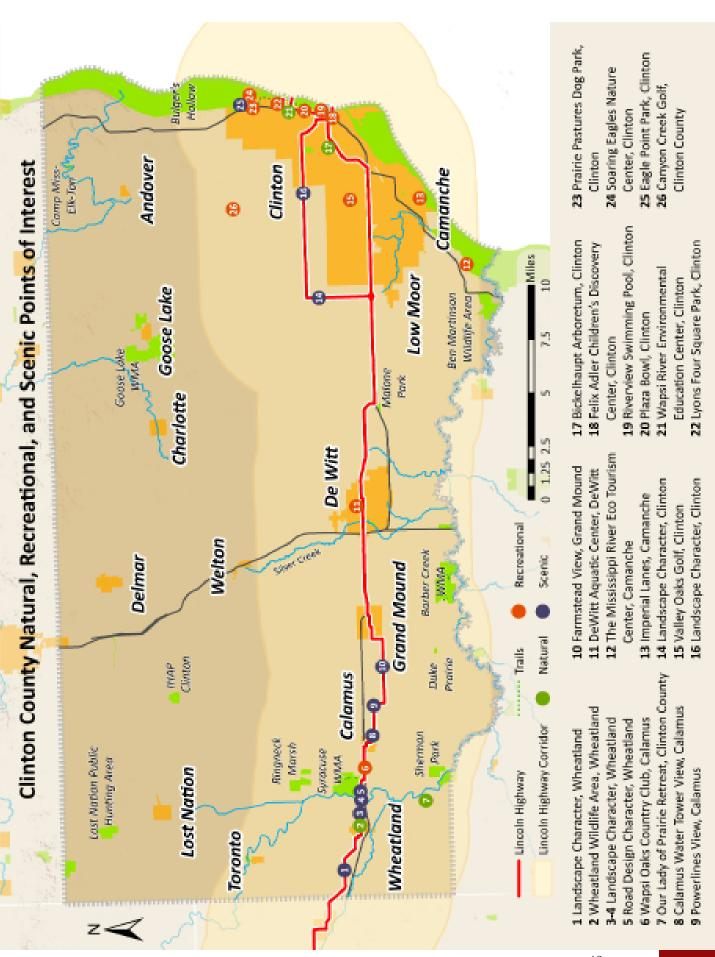
Lillian Russell

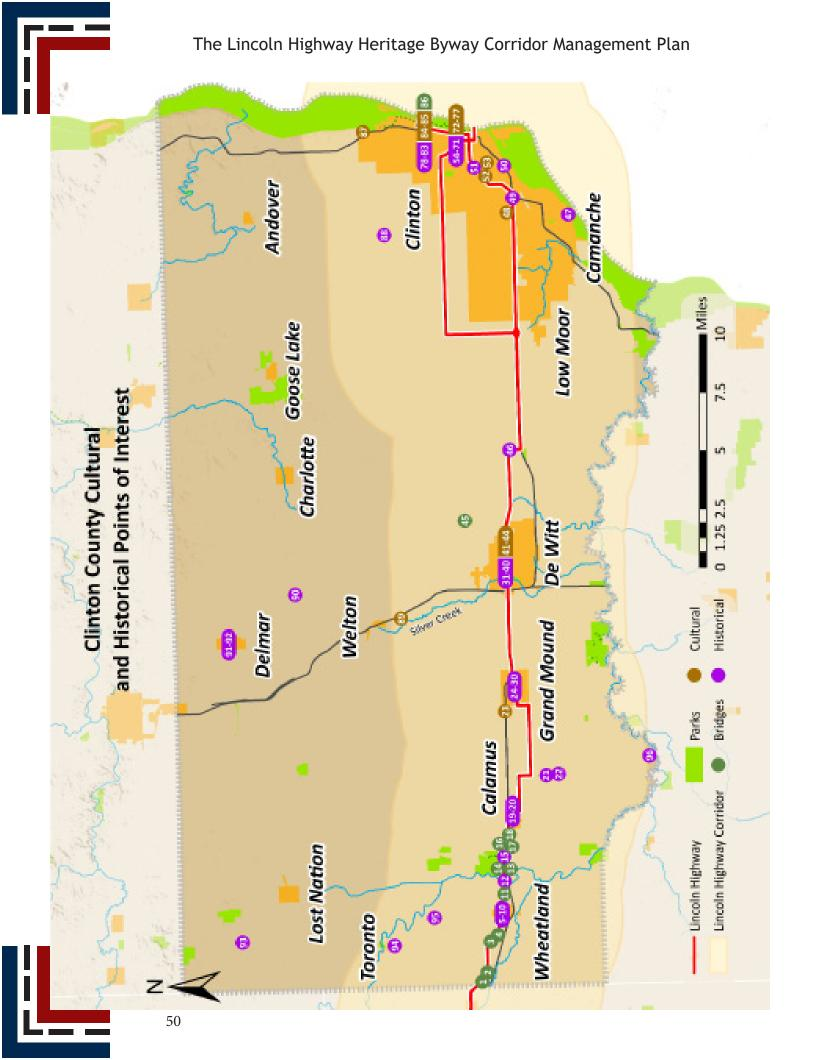




National Register of Historic Places (NRHP)

County	City	Name	Location
Clinton	DeWitt	Ames Creek Bridge	300th St. over Ames Cr.
Clinton	Clinton	Ankeny Building	201 5th Ave. South
Clinton	Camanche	Horace Anthony House	1206 Anthony Pl.
Clinton	Clinton	Castle Terrace Historic District	Roughly along jct. of Terrace Dr. and Caroline Ave.
Clinton	Clinton	Cherry Bank Chicago, Milwaukee, St. Paul & Pacific Depot	1458 Main Ave. West of Main St., between Railroad St. & Clinton Ave.
Clinton	Wheatland	City Hotel	214 South Main St.
Clinton	Clinton	Clinton County Courthouse	Between 6th & 7th Aves.
Clinton	Clinton	Clinton High School & Public Library	600 South 4th St.
Clinton	Clinton	Clinton Public Library	306 8th Ave. South
Clinton	Clinton	George M. Curtis House	420 South 5th Ave.
Clinton	Delmar	Delmar Calaboose	Vane St.
Clinton	Clinton	Peter Dierks House	IA 136, 5 mi. west of Clinton
Clinton	Grand Mound	Dugan's Saloon	516 Smith St.
Clinton	Grand Mound	Farmers and Merchants Savings Bank	601 Smith St.
Clinton	Clinton	First National Bank	226 5th Ave. South
Clinton	Grand Mound	Grand Mound Town Hall and Water- works Historic District	613-615 Clinton St.
Clinton	Grand Mound	Helvig-Olson Farm Historic District	2008 260th St.
Clinton	Clinton	Howes Building	419-425 2nd St. South
Clinton	Calamus	George Johnson House	2566 190th Ave.
Clinton	Calamus	Kvindherred Lutheran Church, School, and Cemetary	2589 190th Ave.
Clinton	Clinton	Lamb-Lafayette House	317 7th Ave. South
Clinton	Clinton	Moeszinger-Marquis Hardware Co.	721 2nd St. South
Clinton	Clinton	Saint Boniface Church	2500 North Pershing Blvd.
Clinton	Clinton	Saint Irenaeus Church	2811 North 2nd St.
Clinton	Lost Nation	Sharon Methodist Episcopal Church	1223 125th St.
Clinton	Clinton	Van Allen Store	5th Ave. & South 2nd St.
Clinton	Clinton	Wilson Buildings	211-219 5th Ave. South
Clinton	Delmar	Wilson District #7 School	1507 270th Ave.



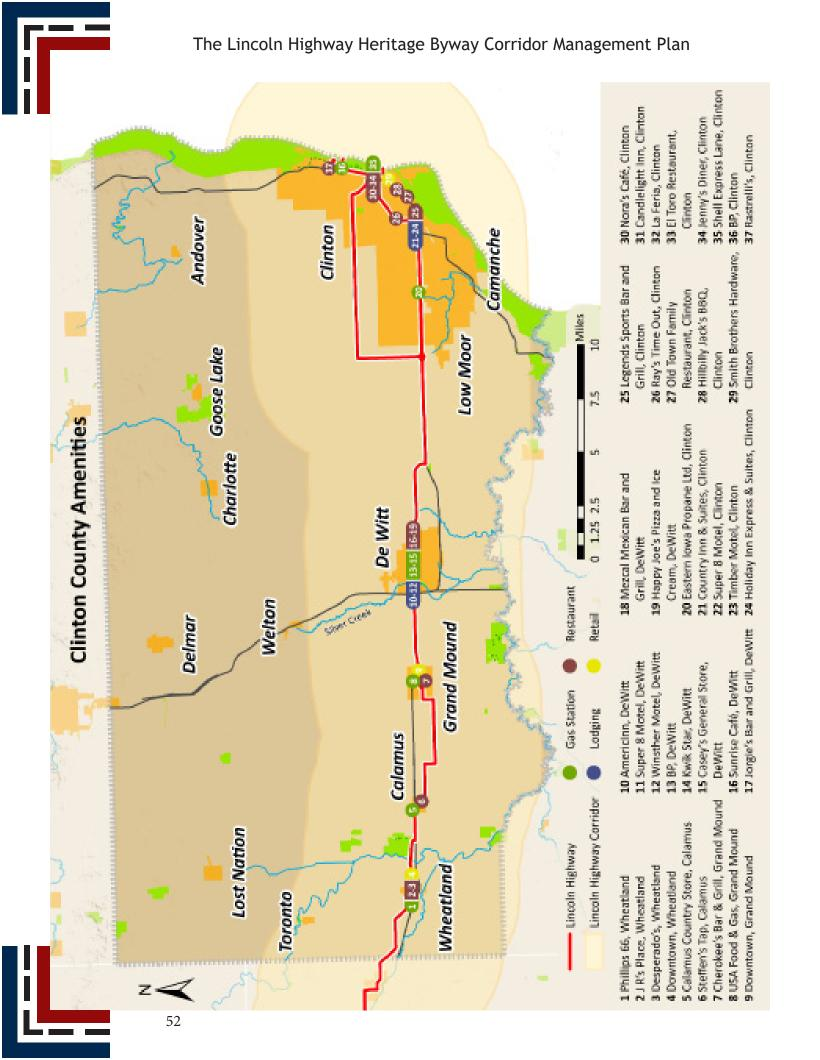


Clinton County Cultural and Historical Points of Interest

- 1 Concrete Culvert, Clinton County
- 2-4 Concrete Culvert and Headwalls. Clinton County
- 5 Roadway Grade, Wheatland
- 6 Road Design, Wheatland
- 7 City Hotel, Wheatland
- 8 Curtis Memorial Library, Wheatland
- 9 Old Cemetery, Wheatland
- 10 Downtown, Wheatland
- 11 Lake Bridge, Wheatland
- 12 Original Guard Rail Detail, Wheatland
- 13 I-Beam Bridge, Wheatland
- 14 Third Wapsipinicon Bridge, Wheatland
- 15 Original Guard Rail Detail, Calamus
- 16 Old Wapsi Overflow Bridge, Calamus
- 17 Second Wapsipinicon Bridge, Calamus
- 18 Syracuse Pony Truss Bridge, Calamus
- 19 Lincoln Highway Marker, Calamus
- 20 Canopy Gas Station, Calamus
- 21 George Johnson House, Clinton County
- 22 Kvindherred Lutheran Church, School, and Cemetery, Clinton County
- 23 Steam Thresher Show & Car Show (July Event), Grand Mound
- 24 Railroad Crossing, Grand Mound
- 25 Evergreen Cemetery, Grand Mound
- 26 Grand Mound Town Hall and Waterworks Historic District, Grand Mound
- 27 Dugan's Saloon, Grand Mound
- 28 Farmers and Merchants Savings Bank, Grand Mound
- 29 Grand Mound Fire & Rescue (Fire Station Restored), Grand Mound
- 30 Downtown, Grand Mound
- 31 Cottage Style Gas Station, DeWitt
- 32 Lincoln Park, DeWitt
- 33 Carnegie Library, DeWitt

- 34 City Hall (Old Post Office), DeWitt
- 35 German Hausbarn Museum, DeWitt
- 36 Lincoln Highway Plague, DeWitt
- 37 DeWitt Chamber of Commerce, DeWitt
- 38 1878 Opera House, DeWitt.
- 39 Central Community Historical Museum, **DeWitt**
- 40 Winsther Motel, DeWitt
- 41 Shucking Corn Mural by John Bloom in DeWitt City Hall, DeWitt
- 42 Tunes in Town, DeWitt
- 43 John Bloom Mural in City Hall, DeWitt
- 44 John Bloom Statues in Downtown, DeWitt
- 45 Lincoln Highway Bridge Site, Clinton County
- 46 Detoured Corner, Clinton County
- 47 Horace Anthony House, Camanche
- 48 Wild Rose Casino & Resort, Clinton
- 49 Coan Marker, Clinton
- 50 Lincoln Highway Sign, Clinton
- 51 Castle Terrace Historic District, Clinton
- Football Team), Clinton
- 53 Clinton Community College, Clinton
- 54 Lincoln Highway Marker, Clinton
- 55 Van Allen Store, Clinton
- 56 First National Bank, Clinton
- 57 George M. Curtis House, Clinton
- 58 Union Pacific Depot, Clinton
- 59 Smit Brothers Hardware, Clinton
- 60 Lafayette Hotel, Clinton
- 61 Concrete Lincoln Highway Marker, Clinton
- 62 Clinton County Courthouse, Clinton
- 63 Clinton County Historical Society Museum and Library, Clinton
- 64 Ankeny Building, Clinton
- 65 Clinton Public Library, Clinton

- 66 Howes Building, Clinton
- 67 Lafayette Lamb House, Clinton
- 68 Moeszinger-Marquis Hardware Co. (Clinton) Convention and Visitors Bureau), Clinton
- 69 Clinton High School and Public Library, Clinton
- 70 Washington Junior High School and Jefferson Grade School, Clinton
- 71 Wilson Buildings, Clinton
- 72 Clinton Lumber Kings, Clinton
- 73 River Arts Center, Clinton
- 74 Clinton Area Showboat Theater, Clinton
- 75 Clinton Symphony Orchestra Concerts, Clinton
- 76 Ashford University Field (Clinton LumberKings),
- 77 Ashford University Clinton Campus (CLOSED), Clinton
- 78 Cherry Bank, Clinton
- 79 Site of the Fulton and Lyons Bridge Ramp, Clinton
- 80 McEleney Motors, Clinton
- 81 Saint Boniface Church, Clinton
- 82 Saint Irenaeus Church, Clinton
- 83 The Sawmill Museum, Clinton
- 52 George O'Morris Park (Muddy River Rugby 84 The Lumberjack Festival (Held at the Sawmill Museum), Clinton
 - 85 Lyons Farmers Market, Clinton
 - 86 Lincoln Highway Bridge Site, Clinton
 - 87 Wide River Winery, Clinton
 - 88 Peter Dierks House, Clinton County
 - 89 Tycoga Vineyard & Winery, DeWitt
 - 90 Wilson District No. 7 School, Clinton County
 - 91 Chicago, Milwaukee, St. Paul & Pacific Depot, Delmar
 - 92 Delmar Calaboose (One-Room Jail), Delmar
 - 93 Sharon Methodist Episcopal Church, Lost Nation
 - 94 St. James Cemetery ('Farmer Brown' Burial Grounds). Toronto
 - 95 Indian Mound (Mary Stephenson's Farm), Clinton
 - 96 Helvig-Olson Farm Historic District, Clinton County





Subsection 4: Cedar County

The Lincoln Highway in Cedar County travels through four communities: Lowden, Clarence, Stanwood, and Mechanicsville.

Archaeological, Natural, Recreational, and Scenic Intrinsic Qualities

Background

The largest cache of Clovis points, from the PaleoIndian time was found in Cedar County at the Rummells-Maske site near Hare Run. Twenty complete points and many fragments were discovered as well as some Gainey points, which are an intermediary between Clovis and Folsum points. This is the earliest verification of life in Cedar County.

In 1884, The Bealer Quarries operated in Cedar County, finding limestone, sandstone, and magnesia stone some 90 feet below the surface of the Cedar River. The two quarries owned by the Bealer family are now popular fishing spots in Cedar Valley Park.

The city of Clarence was once called "Onion Grove" because of wild onions growing nearby. When the railroad laid its line, the city moved closer to the rail and changed its name to Clarence.

Cedar County, Nature, and the Lincoln Highway

The Lincoln Highway runs along the very upper northern part of the county with the county seat, Tipton, to the south, near the center of the county.

Cedar County was the last county in Iowa to be paved and a sign proclaiming "where MUD begins and ends" once greeted the traveler.

The Lincoln Highway route travels in a "stair steps" fashion on the east side of Lowden, just after the Clinton/

Cedar County line.

An abandoned section of the Lincoln Highway to the west of Lowden would need a bridge, but would make an excellent walking trail.

Presidents Hoover and Truman both rode the train and got off the train in Lowden.

Wildlife/Natural Areas

The Cedar County Conservation manages several parks. Because the Lincoln Highway travels across the northern part of the county, many residents cross into Jones County to enjoy their wildlife and natural areas. Those nearest the Lincoln Highway in Cedar County are:

- Massillon Park is 20 acres of bottomland and upland timber. It offers camping, drinking water, picnicking, stream fishing, boating, winter sports, log cabins, and pit toilets. The lower campground and boat ramp are subject to flooding (Hoover Hwy, 41.8880371, -90.9591696).
- Red Oak Park, a 7-acre Oak and Hickory forest has drinking water available, a picnic area, and pit toilets (41.8337698,-91.646956).
- Rock Creek Timber is open for hunting, in season (41.8392427,-91.1904904).
- Townsend Wildlife Area is 178 acres open for hunting, in season (41.8151126,-90.9591696).
- Mink Run Wildlife Area is 75 acres of upland timber and native grasses, managed by the DNR (41.881956, -91.3487777).

Lakes/Ponds

The Cedar and Rock Rivers are the main fishing areas in the county. The Wapsipicon River briefly runs through the northeast corner of the county. Fish species that can be caught are: Bream, Bluegill, Catfish, Largemouth Bass, Crappie, Smallmouth Bass, Flathead Catfish, Carp, Blue



Catfish, Bullhead, Sunfish, Pumpkinseed Sunfish, and Sun-

Other Locations of Note

On the northwest corner of Tipton (the county seat) and not on the Lincoln Highway, is the Hardacre Community Garden located on the former Jacob Hardacre farm. Produce grown here by the community and county residents is distributed all across Cedar County.

Other Recreational Opportunities

3/30 Golf and Country Club, 101 Country Club Lane, a nine-hole privately owned course with clubhouse and swimming pool is located on the east side of Lowden (41.8576761,-90.9185868).

Scenic Views

Scenic views identified in community meetings were at Tipton's Hardacre Community Garden, and the "stair step" section of the Lincoln Highway outside of Lowden.

Historical and Cultural Intrinsic Qualities

Buildings and Objects of Note

Herbert Hoover was the 31st President of the United States and was born in West Branch, Iowa in 1874 in a two-room cottage. West Branch is not on the Lincoln Highway, but is in the southwest corner of Cedar County. Hoover was orphaned at age nine and left the area, never to return again. However, his Presidential Library and Museum is located in West Branch at the Herbert Hoover National Historic Site, 201 Parkside Dr. Included are his birthplace cottage, Friend's Meetinghouses, Presidential Museum and Library, blacksmith shop, schoolhouse, and his gravesite.

The Herbert Hoover Highway travels from West Branch westward into Iowa City, just to the north of Interstate 80 in the southern tier of Cedar County.

As the Lincoln highway developed, many businesses sprang up to accommodate the traveler. Cedar County was no exception to this. In Lowden, the



The Lincoln Hotel in Lowden

Lincoln Hotel is still in operation as a bed and breakfast (but the owners are retiring and wishing to sell). There are old gas stations in Lowden and Stanwood. The one in Stanwood is the last canopy station in Iowa. The Cor-



The historic Stanwood gas station In Clarence, the Wendt Realty building was once a gas

building over the other.

ner Café in Lowden, truly is located on a corner, with the entrance facing the in-

tersection. Buildings were often designed that way at

to not favor one side of the

station. Today, the Mill Creek Café operates along the Lincoln Highway. Clarence also has several murals on buildings downtown including a Grant Wood mural.

Tipton's Carnegie Library, 206 Cedar St., was built in 1903 has displays of original Grant Wood art, including 17 lithographs, and oil by Marvin Cone, and an original oil naif and two prints by Polly Kemp. The Cedar County Historical So-



Old Cedar Jail

ciety Museum and Prairie Village, 1094 IA38, is located in Tipton as is the 1898 Queen Anne home of Alex and Harriet Fulwider Spear, now known as the Spear Bed and Breakfast at 120 E. 9th St. The Old Cedar County Jail, 711 E. South St., Tipton is the last standing "mom and pop" jail in the country (41.761805, -91.1263454).

Cultural Groups

Early settlers had many battles to overcome- harsh winters, floods, droughts, and disease. One such incident happened in Cedar County when Elliott Parr returned from the war 1848 to help build houses. In 1867, he succumbed to the smallpox epidemic and the residents did not want him buried in the Van Horn cemetery (the only one in the area). His father, Old Billy, said he had enough land and his son had been a good soldier. So he deeded a guarter acre to Cedar County and buried his son. Today, just off the Hoover Highway (3 miles south of Lowden) is a lone grave surrounded by a high wire fence and a flag. The government placed a marker at his grave years ago (41.8446017, -90.9544769).

Many Quakers settled in Cedar County. In 1890, the Iowa Wilburite Quakers founded the Scattergood's Friends School. Today, at 1951 Delta Ave., it is still in operation as a grade 9-12 college prep school. It has an organic farm and raises 200 animals per year and 140 varieties of produce (41.66493083,-91.3092479).

During the depression, farmers in eastern and southeast-

ern lowa rose up in a violent protest against a state policy they felt interfered in their farming operation. This protest became known as the Cedar County Cow War of 1931.

Colleges and Universities

Kirkwood Community College, in Cedar Rapids, operates a Cedar County Center in Tipton. There are no other colleges or universities in Cedar County.

Famous People Along the Lincoln Highway

- Herbert Hoover (1874-1964), 31st President of the United States, was born in West Branch, (southwestern Cedar County).
- John Brown (1800-1859), abolitionist who maintained his headquarters at Springdale, just east of West Branch, while planning his Harpers Ferry raid.
- Lawrie (1822-1900), an Indian Agent to the Kiowa and Camanche tribes, and beginning in 1884, became the guardian to the future President Herbert Hoover.



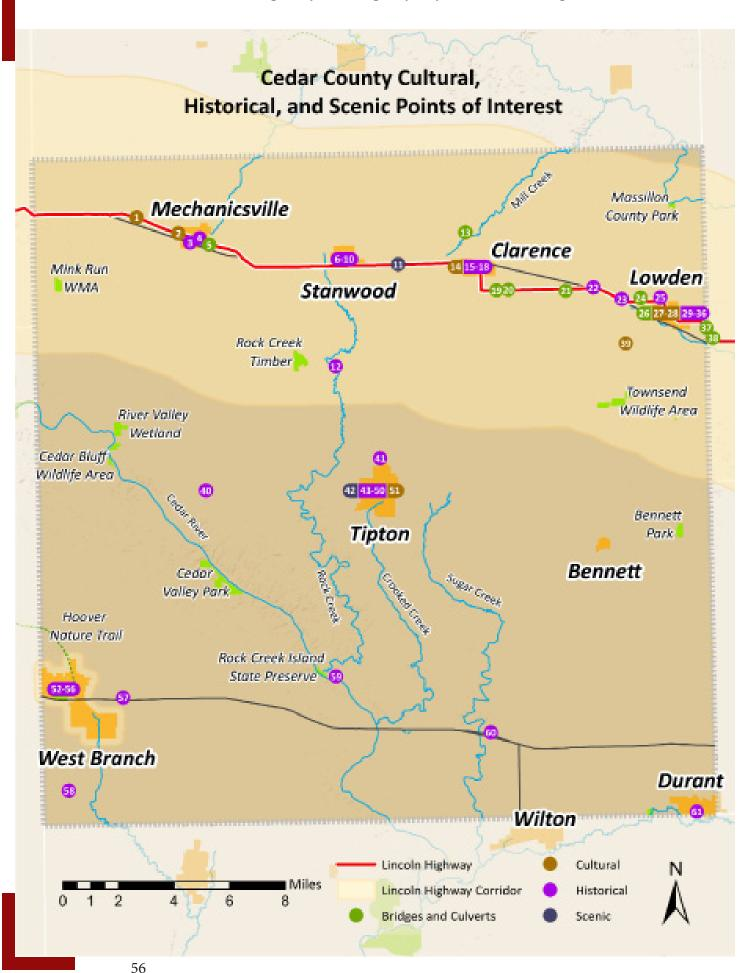
Herbert Hoover



West Branch Commercial Historic District

National Register of Historic Places

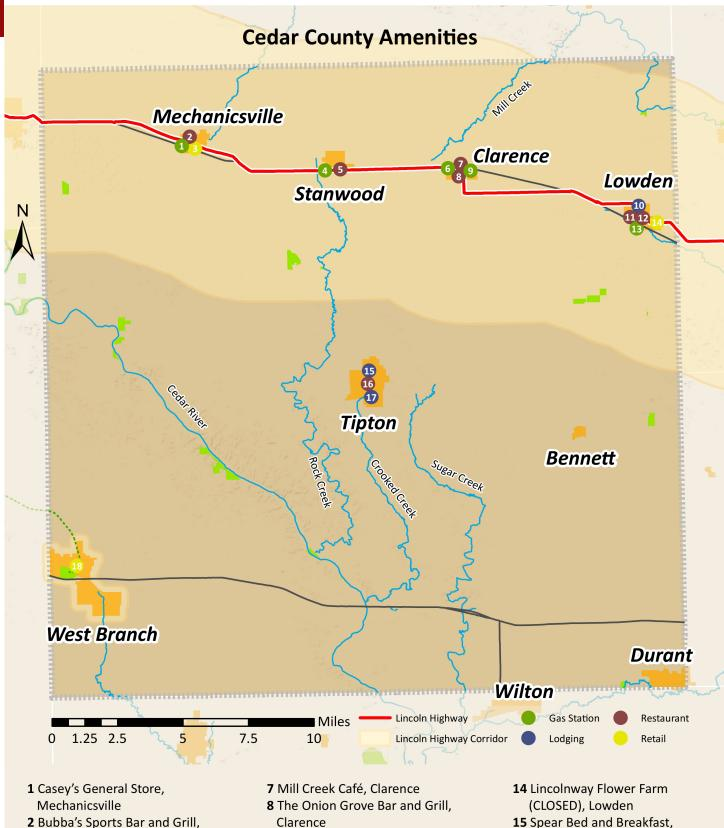
1			
County	City	Name	Location
Cedar	Downey	Downey Savings Bank	Front St.
Cedar	Tipton	Floral Hall	W of Tipton on Cedar County Fair Grounds
Cedar	Rochester	Green, William, House	1709 Madison St.
Cedar	West Branch	Gruwell and Crew General Store	109 W. Main St.
Cedar	Buchanan	Hall, Hannah Morse Fowler, House	1285 Garfield Ave.
Cedar	West Branch	Herbert Hoover National Histor- ic Site	Off I-80
Cedar	West Branch	Herbert Hoover National Histor- ic Site (Bound- ary Increase)	110 Parkside Dr.
Cedar	Tipton	Hotel Tipton	524-527 Cedar St.
Cedar	Lowden	Kreinbring Phillips 66 Gas Station	200 Main St.
Cedar	Lowden	Lincoln Hotel	408 Main St.
Cedar	Clarence	Mill Creek Bridge	Plum St. over Mill Cr.
Cedar	Tipton	Red Oak Grove Presbyterian Church and Cemetery	751 King Ave.
Cedar	Tipton	Reichert, John Christian and Bertha Landrock, House	508 E. Fourth St.
Cedar	Durant	St. Paul's Epis- copal Church and Parish Hall	206 6th Ave.
Cedar	Tipton	Tipton State Bank	501 Cedar St.
Cedar	West Branch	West Branch Commercial Historic District	W. Main and N. Downey Sts
Cedar	West Branch	West Branch Commercial Historic District (Boundary Incr ease)	N. Downey and E. and W. Main Sts.
Cedar	West Branch	West Branch Commercial Historic District (Boundary Incr ease)	124 W. Main St.



Cedar County Cultural, Historical, and Scenic Points of Interest

- 1 Architectural Character, Mechanicsville
- 2 Architectural Character, Mechanicsville
- 3 Downtown, Mechanicsville
- 4 Lowden Hotel, Mechanicsville
- 5 Concrete Culvert, Mechanicsville
- 6 Former Location of Highway Gardens, Stanwood
- 7 Frontage Road, Stanwood
- 8 Industrial Entry, Stanwood
- 9 Motel, Stanwood
- 10 Single Post Canopy Gas Station, Stanwood
- 11 Landscape Character, Stanwood
- 12 Red Oak Grove Presbyterian Church and Cemetery, Stanwood
- 13 Mill Creek Bridge, Clarence
- 14 Modern Lincoln Highway Mural, Clarence
- 15 Clarence Motor Co., Clarence
- 16 Wendt Realty, Clarence
- Lincoln Highway Marker and Veterans Park, Clarence
- 18 Mill Creek Café, Clarence
- 19 Concrete Bridge, Clarence
- 20 Concrete Bridge, Clarence
- 21 Concrete Bridge, Lowden
- 22 Abandoned Section of Lincoln Highway (West), Lowden
- 23 Abandoned Section of Lincoln Highway, Lowden
- 24 Wooden Rail Culvert, Lowden
- 25 Lowden Cemetery, Lowden
- 26 Concrete Bridge, Lowden
- 27 3/30 Golf and Country Club, Lowden
- 28 American Legion Mural, Lowden
- 29 Lincoln Hotel, Lowden
- 30 Kreinbring Phillips 66 Gas Station, Lowden
- 31 Kemmann Chevrolet (CLOSED), Lowden
- 32 Herbert Hoover Highway Marker, Lowden

- 33 Lowden Historical Society Museum (Lowden Depot), Lowden
- 34 Corner Café (CLOSED), Lowden
- 35 Good Times LLC (Former Opera House), Lowden
- 36 Visible Curb, Lowden
- 37 Concrete Bridge, Lowden
- 38 Concrete Culvert, Lowden
- 39 Elliott Parr Marker & Flag by Grave, Lowden
- 40 Hannah Morse Fowler Hall House, Buchanan
- 41 Cedar County Historical Society Museum and Prairie Village, Tipton
- 42 Hardacre Community Garden Scenic Area, Tipton
- 43 Spear Bed and Breakfast, Tipton
- 44 Old Cedar County Jail, Tipton
- 45 Carnegie Library, Tipton
- 46 Floral Hall, Tipton
- 47 John Christian and Bertha Landrock Reichert House, Tipton
- 48 Cedar County Sheriff's House and Jail, Tipton
- 49 Tipton State Bank, Tipton
- 50 Hardacre Theater, Tipton
- 51 Tiffany's Tipton Bakery, Tipton
- 52 Gruwell and Crew General Store, West Branch
- 53 Herbert Hoover Presidential Library and Museum, West Branch
- 54 President Hoover Birthplace, West Branch
- 55 President Hoover Grave Site, West Branch
- 56 West Branch Commercial Historic District, West Branch
- 57 Scattergood Friends School, West Branch
- 58 Downey Savings Bank, Downey
- 59 William Green House, Cedar County
- 60 Mormon Handcart Trail Historical Marker, Cedar County
- 61 St. Paul's Episcopal Church and Parish Hall, Durant



- **2** Bubba's Sports Bar and Grill, Mechanicsville
- 3 Downtown, Mechanicsville
- 4 Fast Stop, Stanwood
- 5 Ditto's Family Restaurant, Stanwood
- 6 Casey's General Store, Clarence
- **9** River Valley Co-Op, Clarence
- 10 Lincoln Hotel, Lowden
- 11 Corner Café (CLOSED), Lowden
- 12 Schneids Bar and Grill, Lowden
- 13 Lowden Fast Stop (CLOSED), Lowden
- **15** Spear Bed and Breakfast, Tipton
- 16 Tiffany's Tipton Bakery, Tipton
- 17 Tipton Motel, Tipton
- **18** West Branch Commercial Historic District, West Branch



Subsection 5: Linn County

The Lincoln Highway travels through four communities in Linn County: Lisbon, Mount Vernon, Marion, and Cedar Rapids. When Mount Vernon Road was paved, the Lincoln Highway was realigned and Marion was no longer on the route. It is, however, on a loop of the Lincoln Highway Heritage Byway.

Archaeological, Natural, Recreational, and Scenic Intrinsic Qualities

Background

The town of Lisbon is in the Iowan Surface region as it intersects with the Southern Iowa Drift Plain and is characterized by level to gently rolling terrain with stepped topography towards drainage divides and well-established dendritic drainage systems. Scattered areas of large field-stones or glacial erratics across the ground surface are typical. Lisbon is in a broad, nearly level upland interfluve in-between two stream valleys that flow into the Cedar River. Mount Vernon's main street is atop a *Paha*, which is erosional remnants of the once higher and older Pre-Illinoian glacial plain and preserved by thick wind-blown Loess deposits.

A variety of Pleistocene sediments, including Wisconsinan-age loess, mantles the near surface limestone bedrock of the region. Stone quarrying was an early industry in the Mount Vernon-Lisbon area and it was mostly used for foundations and railroad ballast. Clay deposits were used to make bricks. The local clay and sand from the Red Cedar River was used to make bricks and were often baked on site. The reddish-orange soft brick was suitable for chimneys and wall construction, but bricks made in the area were mostly used for building façade. Bricks used for paving would have likely been made in higher quality brick manufacturing facilities like those in St. Louis or other parts of Missouri and shipped to the area.

Fossils from the Silurian Epoch (425 million years ago)

have been found in the Kepler-Palisades State Park when the area was a shallow sea in southern tropics. The vertical cliffs (palisades) have a maximum height of 89 feet and were originally created with lime mud deposits with crinoids (sea lilies) debris and locally common coral. These deposits went through dolomitization, which is a chemical change from the lime originally deposited to dolomite. Today dolomite comprises virtually all the exposed bedrock. Because of molar volume decrease during replacement, some sediment was dissolved and not replaced, creating void spaces. Over time, some of the dolomite dissolved due to modern weathering processes such as rain water, which is slightly acidic and will slowly dissolve the dolomite bedrock. This process has created solutionally enlarged fractures, rock shelters (overhanging rock ledges), and small caves and other openings in the park.

Findings of early civilizations date back to the Paleoindian Period with just a few fluted spear points have been found on the uplands along the margins of the Cedar River valley. This period was 11,000-11,500 years ago when the land had spruce and larch trees and the climate was colder and wetter. Mastodons, mammoths, giant bison, camels, and horses shared the land with the early peoples. A molar from a Mastodon was found in the Palisades-Kepler State Park area.

Pottery from the Early Woodland Period (500-100BC) was found at the Spring Hollow site. Wood or bone tools were used to incise designs on the clay.

A number of Woodland-age sites (500BC-1000AD) have been recorded in the Mount Vernon-Lisbon area, particularly in the Palisades-Kepler State Park. A mound group located just inside the entrance to the campgrounds is marked by an interpretive sign and was first examined by Charles Keyes. He was a professor at Cornell College and founder of the lowa Archaeological Survey, who was responsible for the recording of most of the known burial mound groups in Iowa.

Fragments or sherds of shell-tempered pottery and small triangular points were found from the Late Prehistoric Period near the Pleasant Creek reservoir. They are characteristic of Oneota artifact assembly. A single sherd of shell-tempered pottery was found near the Wickiup Hill Outdoor Learning Center on the east side of the river. Another site in southeast Linn County, near Mount Vernon-Lisbon appears to show the Oneota used temporary camp sites there on a seasonal or sporadic basis.

The Protohistoric Period (1640-1700 AD) found Native America tribes along the major river valleys. They included the loway, Oto, Omaha, Dakota, and Missouri. During this time, European influence started trickling into the area in the form of gunflints, metal trinkets, and glass beads. Evidence of this period in Linn County is sparse. Perhaps the loway and Oto used the Cedar Valley occasionally while living to the north where there is evidence of their cultures.

By the late 1700s, the Meskwaki (originally called the Sac and Fox) had moved into the area. There is evidence the Sac and Fox encamped near Marion as they journeyed to trading points and to hunting grounds. Arrowhead Road area was once the site of an Indian village. It has been noted in early pioneer history that the area experienced friendly relations between Indians and the early settler groups.

Linn County has several creeks and rivers runthrough ning it. The Cedar River enters diagonally from the northwest from Cedar Falls and travels southeasterly towards the corner of the county and into



2008 flooding in Cedar Rapids

Cedar County. The Cedar River floods in 2008 damaged much of Cedar Rapids' business and commercial districts. Big Creek travels through Marion and into Bertram, where flooding has also occurred and a historic bridge was lost. The Wapsipinicon River and Buffalo Creek travel through the northeast corner of the county and then into Jones County.

These rivers and creeks brought opportunities for sawmills and grain mills to flourish in the area. The area was also home for wildlife in the area. Bald eagles are often seen today along the rivers.

Marion was the first county seat, being laid out in 1838.

Cedar Rapids was not laid out until 1841. Mount Vernon was founded in 1847 along the Military Road (now Highway 1) at a point on the road where the route had to climb a steep hill (Paha) to avoid low marshy areas on both sides. First a well was dug to water the horses and soon a saloon and stores followed. In 1851, Lisbon was laid out just one mile to the east. It is unusual for two towns so close in proximity to both survive and one not overtake the other. Cedar Rapids became the Linn County seat in 1919.

The railroad is important to Linn County as several lines travel from east to west and north to south and intersect within Cedar Rapids. They include the Iowa Northern Railroad (IANR), the Canadian National (CN), the Union Pacific (UP), Iowa Interstate Railroad (IAIS), and the Cedar Rapids and Iowa City Railway Company (CRANDIC) or (CIC).

Due to the Cedar River, rail lines, Interstate 380 connecting to Interstate 80 (which goes to the east and west coast), Cedar Rapids has flourished as a leading region for food processing. A number of companies including General Mills, Quaker Oats, PepsiCo Company, H.J. Heinz, and Ralston Foods serve North America from Cedar Rapids.

Linn County, Nature, and the Lincoln Highway

The Military Road was formed in 1839 by Lyman Dillon, hired by the government to lay out a road by digging a furrow between lowa City and Dubuque. The Bloomington Road connected the river port of Bloomington (later called Muscatine) and Marion in Linn County. Joe Goodlove, the Cedar County LHA Consul, says his relative created a furrow with a plow to form Bloomington from Muscatine to Marion. Bloomington Road later became part of the Lincoln Highway. Both roads became important post and stage roads.

Linn County does have some hills that proved to be challenges for the automobile. Lincolnshire Road on what was often called Snake Hill, proved to be one. Historic stories are that early automobiles needed to go up the hill backwards to keep the fuel flowing to the engine. Fuel pumps had not been created at that point in time.

Wildlife/Natural Areas

- Chain-O-Lakes Wildlife Area is 612 acres managed by the DNR with hunting and river fishing. The bottomland river floodplains is 1/3 oxbows and marshes, 1/3 timber, and 1/3 open land is home to waterfowl, turkey deer, squirrel, and pheasant (42.0739899, -91.7893928).
- Hanging Bog is 16 acres of wooded hillsides (42.0374977,-91.7682367).
- Highway 13/30 is 130 acres of bottomland timber flood plain managed by the DNR. Hunting is allowed.
- Indian Creek Nature Center, 6665 Otis Rd., has four



Chain-O-Lakes Wildlife Area

miles of trails winding through 210 acres of wetlands, riparian forests, maple sugar bush, tallgrass prairies, and oak savanna. The land is in various stages of ecological and restoration with hiking, birdwatching, cross country skiing, and fishing available (41.966973, -91.5823637).

- Matsell Bridge Natural Area, Matsell Park Rd., near Central City (not on the Lincoln Highway), has a shooting range and hiking, equestrian trails, and groomed ski trails (42.1280972,-91.374435).
- Morgan Creek Park, 7517 Worchester Rd., is 230 acres with camping (30 amp electric hookups), drinking water, showers, pit toilets, picnicking, hiking trails, cross country ski trails, and facilities for the handicapped (41.989106,-91.7697042).
- Palisades-Dows Preserve is 330 acres of mature hardwood timber (41.9016501,-91.5618132).
- Palisades-Kepler State Park, 700 Kepler Dr., is 840 acres created in 1922 and has modern camping (26 electric campsites, 18 non-electric campsites), hiking trails, boat ramp, lodge, ranger, stream fishing, and rental cabins (41.9110261,-91.504686).
- Squaw Creek County Park is 662 acres south of Marion with camping (50 amp electric hookups), drinking water, flush toilets, picnicking, hiking, bridle and cross-country ski trails, winter sports, and facilities for the handicapped (42.0069568,-91.5613324).
- Vecny Woods is 28 acres of massive hardwood trees stewarded by the neighboring Indian Creek Nature Center (41.966973,-91.5823637).
- Wakpicada Natural Area is 352 acres of oxbow wetlands and several ponds remaining from sand quarrying that took place with the 4-lane construction of Highway 13 in the 1970s. This natural area is just south of Central City near the Linn County Fairgrounds. There is Wapsipinicon River access, no water or electricity, primitive camping and restrooms, hunting, and hiking/ equestriand trails (42.1957599,-91.5370346).

Lakes/Ponds

Pleasant Creek Lake is located four miles north of Palo on the northwest corner of Cedar Rapids and is inside the Pleasant Creek State Park (42.1217313,-91.8168875).

Between the Chain Lakes County Park and the Chain-O-Lakes Wildlife Management Area, there are several smaller lakes, including Mud Lake (42.0652882,-91.7777164).

The Cedar Lake is inside the city of Cedar Rapids, between the Cedar River and Interstate 380 (41.9902559, -91.6772461).

Other Locations of Note

- Chain Lakes County Park, NE of town, 4200-4300 Chain Bridge Rd., (42.0604182,-91.7819255).
- Farmers Markets are held in many communities during the summer and fall months.
 - Cedar Rapids, Green Square Park, 5th St. SE and 3rd Ave. SE, Wednesdays and Saturdays
 - Cedar Rapids, New Bo area, 1100 3rd St. SE, Saturday and Sunday
 - Cedar Rapids, Noelridge (42.0204049,
 -91.6620073), Monday, Wednesday, and Friday
 - Marion, City Park, 2200 31st St., Wednesdays and Saturdays
 - Mount Vernon, Community Center, 221 1st St. NE, Thursdays
- Palisades Natural Area is 89 acres managed by the DNR with camping, picnicking, pit toilets, fishing, boat ramp, and hunting (subject to flooding), (41.916085, -91.572475).
- Palo Marsh Natural Area is 144 acres with pit toilets, hiking and cross-country ski trails, stream fishing, and hunting (42.074380,-91.796053).
- Rock Island Preserve is 20 acres with hiking and cross country ski trails (42.026346,-91.725759).
- South Cedar Natural Area, S. Cedar Park Lane and Cedar Park Rd., Mt Vernon, is 162 acres with camping, drinking water, pit toilets, picnicking, hiking and bridle trails, stream fishing, boating, and hunting (41.8728566,-91.94480107).
- Wickiup Hill Natural Area, 10260 Morris Hills Rd., Toddville, has and education center, hiking and cross-country ski trails, pit and flush toilets, stream fishing, and hunting (42.0830333,-91.7671741).

Other Recreational Activities

- Cedar Rapids has a professional minor league baseball team, the Cedar Rapids Kernels and a professional hockey team, the Roughriders.
- Cedar Rapids College Community Schools Disc Golf Course, on 76th Ave., flows through abandoned little league ball diamonds (41.9025037, -91.736004).




- Hawkeye Downs, 4400 6th St. SW in Cedar Rapids, is a speedway for stock cars, motor cross, and other races. It also has a bingo hall, concessions, and a campground.
- Jones Park Disc Golf on Wilson Ave. in Cedar Rapids has rolling grass and water hazards (41.9505,-91.6532).
- K9 Acres Dog Park,
 5200 Golf Course



Cedar Rapids is home to the Kernels (above) and the Roughriders

- Rd., in Squaw Creek Park, Marion, allows dogs to run off-leash, but a permit is required (42.0125438,-91.5539772).
- Legion Park Disc Golf, 343 Marion Blvd., is at the rear
 of Thomas Park in Marion, secluded in a natural setting
 of open and wooded holes (42.0262881,-91.612735).
- Lisbon City Park and City Park Wading Pool, South Jackson St.
- Lincoln Square Park, on Main St. in Lisbon.
- Mount Trashmore is the site of the former Otis Quarry which, in 1965, became "Site 1 Landfill." It is on the south side of Cedar Rapids on C St. SW, between 22nd Ave. SW and Summit Ave. SW. The landfill was capped in 2006, but with the floods of 2008, it was reopened to accommodate all the flood damaged/destroyed building material. It was capped again for good in 2013. The original 200-foot mound of trash covers 65 acres and it has lost about 30 feet of height due to settling. In 2014, the city hired an outside agency to create a plan for the site. The mound was seeded and has been used for 5K runs, offering great views of the city and



Mount Trashmore

- land below. In 2014, a classic car show was allowed to drive to the top. Mount Trashmore might also have hiking trails added in the future, but downhill skiing is unlikely (41.9622384,-91.6538742).
- Mount Vernon Road is popular for the bicyclist as is many gravel roads like Bloomington Road heading to the Big Creek area.
- Shaver (Titan) Park Disc Golf on Shaver Rd. and J Ave. in Cedar Rapids is a very technical course with a wood chip path in a wooded area and tight fairways. Whitetail deer can often be seen here (42.001437, -91.676075).
- Thomas Park, 343 Marion Blvd., is Marion's largest park with volleyball courts, horseshoes, ice rink, bike trail, tennis, disc golf course, and a sledding hill.
- Cedar Rapids, Marion, and the outlying areas have many bike trails.
 - Bowling Street, neighborhoods and industrial areas (41.955856,-91.657544)
 - Boysen Trail, connects North Crosstown and Marion system (42.0352601,-91.6148602)
 - Cedar Lake Trail, loop around Cedar Lake (41.995672,-91.674410)
 - Cedar Rapids Bikeways longest section (41.995672,-91.674410)
 - Cedar River Trail North connects to downtown, South connects to Hoover Trail. Center point (41.980123,-91.666435)
 - Cedar Valley Nature Trail, connects to Linn County Metro area with Waterloo (42.0475002, -91.6545975)
 - CEMAR Trail, from Cedar Lake Trail to Boysen Trail in Marion (42.00692,-91.6545975)
 - County Home Road Trail, between I-380 and Hwy 13 (42.093817,-91.550974)
 - Ellis Trail, downtown along west banks of Cedar River (42.005089.-91.707650)
 - Grant Wood Trail, Hwy 13 to Oxley Rd., then to Jones County (42.027606,-91.617947)
 - Groomed cross country ski trails
 - Morgan Creek Park, 7515 Worcester Rd., Palo (41.98911,-91.7697042)
 - Wickiup Hill Outdoor Learning Center, 10260
 Morris Hills Rd., Toddville (42.0830333, -91.7671741)
 - Squaw Creek Park, 4305 Squaw Lane (42.0126814,-91.5635368)
 - Matsell Bridge Natural Area
 - Pinicon Ridge Park
 - Hoover Trail, connects Cedar River Trail to Wright Brothers Blvd. and to Ely (41.904276,-91.617947)
 - Kirkwood Trail, C St. SW from Cedar River Trail
 to Kirkwood Community College (41.923182, -91.637688)
 - Lindale Trail, connects C Ave. and Blairsferry Rd. to Boysen Trail in Marion (42.035829,-91.636084)
 - Marion Bikeways, lanes on 7th, 8th, 29th Avenues

- and 15th, 31st, 35th Streets
- Pinicon Ridge Central City Trail (42.2155015, -91.537652)
- Prairie Park Trail, loops around Prairie Park Fishery, 2125 Otis Rd. SE (41.952265,-91.633798)
- Robins Trail
- Sac and Fox Trail, follows Indian Creek and Cedar River (41.948389,-91.624310)

Scenic Views

With the rolling hills in Linn County, there are many places that offer scenic views. The approach to Mount Vernon from the Lincoln Highway, the views from the "seedling mile" and within Mount Vernon are among some of the most spectacular views. A hill to the north of Mount Vernon on Springville Road is the highest point in the county and offers a sweeping view. Linn County landscape looks like that in a Grant Wood painting.

The view from the old Bloomington Road Bridge leant itself to art classes and photographers, but the new bridge in 2016 with its concrete sides will not allow the same view. Towards Bertram, there is a low boggy area that allows a great view of the lowlands.

As in most of Iowa, the changing of seasons brings vibrant colors. Linn County has a very strong roadside vegetation plan and in the spring as plants emerge, the greens take over and wild flowers can be seen along the Lincoln Highway and other roads in Linn County. With harvest season, the grasses and crops turn a golden yellow, which give way to the brilliant white of fresh snow in the winter months.



The Abbe Creek School in Linn County has an original Lincoln Highway marker just outside its doors.

Historical and Cultural Intrinsic Qualities

Buildings and Objects of Note

Lisbon:

- Lisbon History Center, 102 E. Main St., has a military display, research library, taped interviews and family history books.
- Many historic interpretive panels have been installed in Lisbon. One is just outside the Lisbon History Center.
- Historic
 Lincoln Highway

 LISBON
 HISTORY
 CENTER
 & TOURISM
 INFORMATION
- Heritage Hall is in the second floor of the Lisbon Public Library (Wink and Hauser Building) at 101 E. Main. Built in 1875, the second floor was originally used as a meeting area, concert hall, and theatre hall. It was renovated in 1997 and some of the graffiti and signatures on the walls were covered up, but some panels were left exposed. Some of the graffiti dates back to 1875. Today, because of the great acoustics, string quartets and other musical groups perform here. The Heritage Hall also brings in poetry readings and other top flight entertainment.
- The Lisbon Opera House, 122 Main St., is a three-story brick building built in 1893 with the opera house on the first floor also used for school activities and as a gymnasium. The upper floor was used by the Oddfellows fraternal group.
- The bank in Lisbon donated old doors and a safe to Cornell College, but residents are unsure what happened to them.
- There is a Lincoln Highway-era gas station at 502
 E. Main Street and a Lincoln Highway-era service garage at 422 E. Main St. in Lisbon.
- One former gas station in Lisbon has been converted into a private residence and is almost a museum in its own right.
- A Planning for Preservation Project was conducted by Tallgrass Historians in 2007 for the City of Lisbon and many historic buildings were identified.
- In 1916 the Women's Relief Corps obtained a large boulder from Gettysburg and placed it in the Lisbon Cemetery. It is five feet tall and is sheltered from the elements. A bronze plaque shares this information. A few feet away is a concrete triangular base that perhaps held cannon balls like seen in many military displays.

Cornell College:

Bowman-Carter Hall on the campus of Cornell Col-



lege in Mount Vernon is a prime example of an 1880s women's dormitory.

- The finest example of steamboat gothic architecture is at Cornell College.
- Peter Paul Luce Art Gallery, McWethy Hall, 600 1st St. SW, has rotating displays.
- The Cornell College Theater Department gives three or four main productions every



gives three or four Peter Paul Luce Gallery, Cornell College

- year in the Kimmel Theatre, 601 1st St. SW, and teaches students in performance, management, directing, research, analysis, design, and opportunities to study in Chicago and New York.
- Cornell College was the first Iowa College to establish a Geology Department. The Norton Museum Geology Center and Anderson Museum was built in the Carnegie Library-style and houses geology books, maps, periodicals, and over 20,000 specimens of rocks, minerals, and fossils.

Mount Vernon:

- Downtown Mount Vernon could qualify for listing on the National Register of Historic Places with its many historic and well-kept buildings.
- Mount Vernon has many art studios and art galleries.
 - East End Art on Main, 221 1st St. NE, classes and over 50 juried local and regional artists work displayed.
 - Fuel Art and Expresso, 103 1st St. NE, has art and antiques gathered from around the world.
 - First Brick Art Gallery, 224 1st St. SW, located in The Shops at First Brick features many of the area's finest artists' work.
 - Iron Leaf Press, 102 1st St. SW, offers letterpress paper goods using three antique printing presses.
 - Liberty Iron Works, 117 1st Ave. NW, creates custom spiral staircases and stainless steel cable railing for home owners.
 - One Tree Wood Coop, under the Lincoln Wine Bar on 2nd Ave., offers unique wood furniture in natural form.
 - Ruth's Twig Room, 221 1st St. NE, has art inspired by nature and teaches classes in twig chairs and other twig items.
 - In downtown Mount Vernon, there is a sign with a sun on it and a description of the solar system. Further west is another sign about the planet, *Mercury* and further west, other signs about each planet in the solar system. The signs are placed by the Mount Vernon Solar Tourist Society and the distance between the signs are in scale with the entire solar system. The

- Asteroid Crossing sign is located several blocks from the Sun and Pluto is six miles away, out in the country.
- A mural on the side of the building at 101 1st St. NE (Skillet Café) welcomes visitors to Mount Vernon.
- Many Lincoln Highway-era buildings have gone by the wayside. Foundations of old gas stations can still be seen like the Happy Valley Station and restaurant at the end of the Seedling Mile and an old cabin site southeast of Ballard on Mount Vernon Road. Tourist cabins in Lisbon (Dick Moore's) and cabins between Abbe School and the Seedling Mile are reminiscent of the travelers' life along the Lincoln Highway.
- The Abbe Creek School Museum, W. Mt. Vernon Rd., is a one-room schoolhouse built in 1856 and is believed to be the oldest standing one-room brick schoolhouse in Iowa. Early pioneers organized the school in 1844 and built a log school. The brick school house was used until 1936, then used as a private residence, and later donated to the Linn County Conservation to manage as a museum. It is located one mile west of Mt. Vernon near the Abbe Creek. Both the school and the creek are named for the early pioneer, William Abbe, who farmed nearby (41.9410667, -91.4565386).
- Between Mount Vernon and Cedar Rapids, just east of the Palisades Park, is a barn painted with a Grant Wood by artist Mark Benesh (41.9178318, -91.4896412).

Marion:

- The first jail was built in Marion in 1840. The first prisoner was arrested for horse stealing and he was confined in it before the logs were laid higher than his shoulders.
- Klopfenstein Amphitheater, 4901 Alburnett



American Gothic barn

- Rd., is in Lowe Park in Marion and has a 50-foot stage, sub-stage, and oak leaf-like sculptured canopy made of Corten steel.
- Marion Sculpture Trail, 4901 Alburnett Rd., is also in Lowe Park near the Amphitheater. Two sculptures and art displayed on LEED certified buildings adds to the performance art in the amphitheater.

Cedar Rapids:

- The Masonic Library, 813 1st Ave. SE in Cedar Rapids, is the only one in the United States and one of the largest in the world. It incorporates at least three museum collections.
- The current Linn County Courthouse, 50 3rd Ave. Bridge, was built in 1925 of Bedford Stone on a granite foundation. There are ten fluted columns supporting the entablature and parapet. Inside, the walls are

travertine and the floors are marble. Marion was the

original county seat, but the City of Cedar Rapids donated the land on May's Island in the middle of Cedar Rapids and the Cedar River to the county and Cedar Rapids became the county seat. The building sustained some damage in the floods of 2008.



Linn County Courthouse

- Brucemore Mansion, 2160 Linden Dr., is a four-story, 21-room Queen Anne style mansion built on ten acres by 33 year-old widow Caroline Soutter Sinclair for her six children. She commissioned Indianapolis architect, Maximillian Allardt to create the home, but midway through construction his daughter took ill and he returned to Indianapolis. Local architects Josselyn and Taylor finished the project. The Douglas family, important in the industrial and cultural development of Cedar Rapids, were the next residents in the home. The last residents of the home were the Hall family and their descendants donated it to the National Trust Historic Preservation. The property has rolling yards, soaring trees, a timber-lined pond, orchard, stunning gardens, and outdoor rooms covering the present day property of 26 acres.
- The National Czech and Slovak Museum and Library, 1400 Inspiration Place SW, began in 1974 when a group of second- and third-generation descendants of Czech immigrants formed the Czech Fine Arts Foundation in Cedar Rapids with a purpose of preserving the Czech heritage and culture. Their collection of artifacts and books soon outgrew the three-room house and moved to a commercial building in 1981 only to move again in 1993 when they built a new museum and library.



Brucemore Mansion

The floods in 2008 caused \$11 million in damage to the NCSML campus as eight feet of water flowed through the collections, destroying exhibits and leaving mud amongst the books. The NCSML staff and volunteers cleaned and moved what they could to higher ground. Professionals in Chicago and at the University of Iowa cleaned, repaired and restored artifacts and books. In 2011, the 3 million-pound building was raised off its foundation, moved to higher ground, then pivoted, then raised 11 feet in the air, and slowly pushed onto the new foundation. An expansion was added and today the facility has a theater, gift store, exhibit halls, and galleries.

- Palisades-Kepler State Park, 700 Kepler Dr., has a lodge, roads, hiking trails, entry points, and other rock and timber structures built by the CCC (Civilian Conservation Corps) in the 1930s and the lodge was renovated in 1999 (41.9110301,-91.511252).
- The historic Chain Lakes Bridge was built in 1884 and is listed on the National Register of Historic Places. It goes over the Cedar River near the Chain Lakes County Park, to the west of Marion.

Cultural Groups

The Dutch

Early settlers to the Lisbon area were a large contingent of Pennsylvania Dutch who arrived in 1847. The town was later nicknamed "Dutch Town."

Czech and Slovaks (Bohemian)

A large group of Czech and Slovaks immigrated to the Cedar Rapids area in the 1850's. In 1871, T.M. Sinclair opened a meatpacking plant near downtown and the city was opposed to the odors being so close to the downtown. He was persuaded to move to the south end of Third St. East. The business flourished here and Bohemian immigrants found steady work in the slaughterhouse and packing plant. Word got out in Europe and waves of new Bohemians arrived and settled in the area between downtown and the plant.

Between 1900 and 1910, Cedar Rapids decided the area known now as New Bohemia (NewBo) would serve as a wholesale/warehouse manufacturing district. Entire blocks of Czech settlement were destroyed and many Czechs moved into across the river where the Douglas Starch plant (now Penford Products) was located as steady employment was also offered there. Other groups moved into a neighborhood that had original residents of Italian, Russian, and Syrian (Lebanese). A new bridge connecting 4th Ave. NE with 16th Ave. NW made the area more desirable for settlement.

The NewBo 40-block area, south of the downtown, was

designed in 2009 as a way to breathe life into the historic area after suffering economic decline for several years and almost being destroyed by the floods in 2008. The Main Street 4-Point approach, grants and incentives have brought new restaurants, residences, shopping, and events to the area.

Grant Wood

Grant Wood is an iconic American artist who, although he grew up in Anamosa in the next county to the east of Linn County, left his mark on Linn County as well. His art is seen on the side of barns and other buildings and the hills in his paintings are reflective of the Linn County countryside.



Grant Wood

College Legends

Cornell College, like most universities, has some traditions and legends. One of them involves the largest Gingko tree in Iowa that stands on the President of Cornell University's lawn. Legend says female students may see the image of their beloved in a mirror while brushing their hair beneath its boughs on a moonlit night.

Wineries and Breweries

- Sutcliff Cider Company, 382 Sutcliff Rd. in Lisbon, is just north of the Lisbon Historic Buildings near the Cedar River crossing where the old trestle bridge is located. It has an orchard and event center and in 2008, a tasting room was opened (41.8872688,-91.38826).
- Belvedere Vines and Pines, 1191 Museum Rd. in Mount Vernon, is an upstart winery and Christmas Tree Farm just west of town (41.945078,-91.4531977).
- Lincoln Wine Bar, 125 1st St. SW in Mount Vernon offers craft beer, wine by the bottle or glass, and wood-fired pizza.
- Another Road Brewing, 1175 8th Ave., Marion, has brew on tap.
- Walnut Tree Winery, 1197 13th St. in Marion, is a small working winery offering tours and a tasting room.
- Granite City Food and Brewing, 4775 1st Ave. SE in Cedar Rapids, is a chain and was started in St Cloud, Minnesota in 1999. There are now 34 restaurants in 14 states. Wort is shipped from the central brewing facility to individual stores for the beginning of the fermentation process and the brewing completed.
- Lion Bridge Brewing, 59 16th Ave. SW, Cedar Rapids, is a ten-barrel brewery in the Czech Village in the New Bo District brewing both beers and sodas. Bar snacks and appetizers are available as well.
 - Third Base Brewery, 500 Blairs Ferry Rd. NE, was Cedar Rapids' first microbrewery. It is a sports bar and grill

- with outdoor seating and a party room available.
- The Winery at Kirkwood, 6301 Kirkwood Blvd. in Cedar Rapids, is part of the Kirkwood Community College. Wines created through the program are sold at The Hotel at the Kirkwood Center, local Hy-Vee grocery stores, and local restaurants. Students may obtain certificates in either Vitaculture Management or Wine Making and Winery Facility Management.
- Pleasant Creek Vineyard, LLC, 3920 Lewis Bottoms Rd. in Palo, is just on the northwest corner of Cedar Rapids (42.1476724,-91.8223616).

Events

- A Murder Mystery Dinner is held in Lisbon in October and utilizes local writers, actors, and decorators.
- Sauerkraut Days in Lisbon is held every August. There are games, contest, brats and kraut, displays, music, bathtub race, tractor pull, music, parade, and dances.
- Antique Extravaganza in Mount Vernon is held on the 4th of July and the open air market has vendors from all over the country.
- Chalk the Walk in Mount Vernon is held the first full weekend in May. It is Iowa's first and largest Maddonnari Festival presenting the works of over 200 artists using Main Street as the canvas.
- Heritage Days in Mount Vernon is a three-day celebration held in July with live music, parade, kids' entertainment, food, and fireworks.
- The Lincoln Highway Art Festival is held in Mount Vernon in September and offers over 30 artist booths with works for sale.
- Cedar Rapids hosts the Iowa Junior Amateur Golf Championship at the Ellis Park Golf Course every June.

Development of the Lincoln Highway in Linn County

The Lincoln Highway Association felt that each state should pave a "seedling mile" to show how an improved road would feel to drive on and how it would benefit the



Chalk the Walk 2016

traveler. The LHA's thinking was, "One permanent mile established and built under proper specifications will lead to further connecting miles of the same standard." And this theory has never failed to work out.

lowa's first paved section of the Lincoln Highway, the "seedling mile," is between Mount Vernon and Cedar Rapids (41.974416,-91.5005139). It was paved in 1918-1919. The cement was donated by NW States Portland Cement Company, but Linn County paid \$2100 just to have it hauled to the site. The cement was delivered and stored in barns. Three firms submitted bids for paving, but they were all too high. In the re-bidding process, Ford Paving got the bid at \$3.15/square yard, but persuaded the State Highway Commission to approve \$2.84/square yard, change from a two-course concrete to one-course concrete, and use Muscatine gravel as aggregate rather than crushed rock.

The location of the "seedling mile" is eastward of the point where the road known as the "shortcut" connects with the Lincoln Highway. The site selected was one of steep hills and the area was very prone to mud. The locals charged high rates to pull stranded motorists out of the gumbo. Often the visitor was "robbed" or at least overcharged by "mule skinners" and their horses that came to their aid. As a way to alleviate this problem and protect the visitor, legend says the LHA picked this area as the seedling mile.

After the "seeding mile" was paved, families would travel out there and drive back and forth on the road, just for entertainment.

It has been said that Iowa has retained more original Lincoln Highway than any other state. Mount Vernon's portion of the Lincoln Highway, down Main Street, is bricked. Original Lincoln Highway markers are on Walford Rd., Johnson Ave., and Mount Vernon Rd., as well as other sites.

A Parker-through truss bridge on Bloomington Road near Marion was replaced in 2016. It is on the loop section of the Byway, but not original to the Lincoln Highway. The original route was changed in 1921 when Mount Vernon Road was paved. The local historical groups and LHA determined it was not historic, even if it was 85 years old when it was replaced.

The LHA has installed nine interpretive signs in Linn County. They are located outside the Lisbon History Center, in the Prairie Park in Mount Vernon, at the Abbe Creek School, in Cedar Rapids at Thomas Park, Squaw Creek Park, on Mount Vernon Rd. in Cedar Rapids, outside and inside the fire station in Cedar Rapids, in Haskell Park on Johnson Ave. NW, and on the northwest corner of the intersection of 16th Ave. SW and West Post Rd. in Cedar Rapids.



Seedling MIle in Linn County, 1915

Colleges and Universities

Cornell College in Mt Vernon was founded in 1853 by George Bryant Bowman, a Methodist minister from North Carolina. Cornell was originally called Iowa Conference Seminary and then renamed for William Wesley Cornell, a prosperous merchant and devout Methodist. It was the first college west of Mississippi to grant admission to women (the first woman graduated in 1858). Cornell's Department of Geology is the oldest in Iowa.

Kirkwood Community College was formed in 1966 as

part of lowa Governor Harold Hughes' proposal for public colleges to train people for jobs. The original idea was for vocational and technical training, but Kirkwood's founding board chair, Bud Jensen, spoke to the legislature and urged

Cornell College

them to be more inclusive. Community colleges now offer associate degrees that transfer to approved four-year colleges and liberal arts and science education as well as the vocational and technical classes. Kirkwood was named for Samuel J. Kirkwood, Iowa Governor 1860-64, 1876-77 and US Senator and Secretary of State. A bronze statue of Kirkwood, a gift from the University of Iowa, stands at the school gate.

Mount Mercy in Cedar Rapids was formed in 1906 when the Sisters of Mercy leased the land. They purchased the land in 1907 and by 1928, it became a junior college. In the 1950s Mercy became a four-year college and co-ed in 1969.

Coe College in Cedar Rapids was founded in 1851 as the "School for Prophets" by Rev. Willson Jones. He named



Coe College

the college for a Catskill mountain farmer, Daniel Coe, who gave the \$1500 on that condition women would be admitted too. In later years, the college ran into financial problems and the Sin-

clair Meat Packing Co. came to their aid. At that time, it was decided the Presbyterian Synod was to assume future responsibilities for the institution.

New Technology along the Lincoln Highway

The Duane Arnold Energy Center is lowa's only nuclear power plant and is located about nine miles north of Cedar Rapids near Palo, Iowa. It applied for a permit in 1970 and began commercial operation in 1975. The Center is situated on 500 acres on the banks of the Cedar River with most of the site being leased to local farmers for agriculture use. The reactor is a General Electric boiling water reactor with a net electrical output of 615 million watts of electricity which is enough power to supply the annual needs of more than 600,000 homes, equaling eight percent of Iowa's power needs. The plant employs 600 people on a daily basis (1,500 during outage operations) and creates \$246 million in economic growth.


The reactor vessel is 67' high and 15' wide. The two cooling towers are mechanical draft type with 12 cells each using makeup water from the Cedar River. Production cost of 2.72 cents/kilowatt hour makes the plant more cost effective than oil, natural gas, or even other nuclear plants in the United States.

The plant is built on a low seismically stable part of the country and the land was elevated 20 feet above river level to protect it against flooding. During the historic floods of 2008, the Cedar River crested 14 feet below the plant's designed flood level. Operations continued uninterruptedly. NextEra Energy owns the plant and its license expires in 2034.

Famous People along the Lincoln Highway

- Priyaka Chopra, actress
- Marvin D. Cone, artist
- · Joshua Coyne, musician
- Don Defore, actor and president of the National Academy of Television Arts and Sciences
 - Benny the Bat, a local favortie from Mount Vernon, thought she was a vampire and dressed and acted the part.

- Bobby Driscoll, child actor Treasure Island, Peter Pan
- Paul Engle, poet
- Terry Farrell, actress
- · John Hensch, Disney animator and imaginer
- Ashton Kutcher, actor, star of films and television's Two and Half Men
- Ron Livingston, actor Office Space, Band of Brothers
- Grimes Poznikov, called the "Human Jukebox," got his start at Cornell College. He became well-known as a street performer and fixture of the San Francisco Fisherman's Wharf in the 1970s and 80s. He would wait in a cardboard box until a donation offered and then pop out of the box to play a song on a trumpet, kazoo, or other instrument. He once played music on the "Mike Douglas Show".
- Elijah Wood, actor, Lord of the Rings
- Grant Wood, famous painter (American Gothic)



Clockwise from top left: Don Defore, Ashton Kutcher, Ron Livingston, and Elijah Wood

National Register of Historic Places (NRHP)

County	City	Name	Location
Linn	Cedar Rapids	Armstrong, Robert and Esther, House	370 34th St., SE
Linn	Mount Vernon	Ash Park Historic District	5th7th Aves. N, between 6th and 8th St. NW
Linn	Cedar Rapids	Ausadie Building	845 1st Ave. SE
Linn	Cedar Rapids	Averill, A. T., House	1120 2nd Ave. SE
Linn	Cedar Rapids	B Avenue NE Historic District	B Ave. NE. from 15th to 21st St.
Linn	Mount Vernon	Beach School	NW of Mount Vernon off US 30
Linn	Bertram	Bertram Bridge	Ely St. over Big Cr.
Linn	Cedar Rapids	Best Oil and Refining Company Service Station	624 12th Ave. SE.
Linn	Cedar Rapids	Bethel African Methodist Epis- copal Church	512 6th St. SE.
Linn	Cedar Rapids	Bohemian Commercial Historic District	1000 to 1300 Blks of 3rd St. SE and 100 to 200 Blks of 14th Ave SE
Linn	Cedar Rapids	Bohemian Commercial Historic District	Roughly bounded by 9th Ave. SE, 4th St. SE, 14th Ave. SE, 15th Ave. SW, C St. SW, 17th Ave. SW & A St. SW
Linn	Marion	Bowman, James W. and Ida G., House	1372 8th Ave.
Linn	Marion	Braska House	889 2nd Ave.
Linn	Cedar Rapids	Brewer, Luther A. and Elinore T., House	847 4th Ave. SE
Linn	Cedar Rapids	Brown Apartments	1234 4th Ave. SE
Linn	Walker	Burlington, Cedar Rapids, and Minnesota Railroad: Walker Station	Between Rowley and Washington Sts.
Linn	Cedar Rapids	C.S.P.S. Hall	1105 3rd St. SE
Linn	Cedar Rapids	Calder Houses	1214 and 1216 2nd Ave. SE
Linn	Cedar Rapids	Cedar Rapids Central Fire Station	427 1st St. SE
Linn	Cedar Rapids	Cedar Rapids Post Office and Public Building	305 2nd Ave. SE
Linn	Cedar Rapids	Cedar Rapids Pump Company Factory and Warehouse	605 G Ave. NW.
Linn	Central City	Central City Commercial His- toric District	E. Main St. 300-400 blk., N. 4th St. to Commercial
Linn	Hiawatha	Chain Lakes Bridge	Pedestrian trail over Cedar R.
Linn	Cedar Rapids	Consistory Building No. 2	616 "A" Ave. NE
Linn	Mount Vernon	Cornell College-Mount Vernon Historic District	Roughly bounded by RR tracks, College Blvd., N. 10th, N. 8th, and S. 3rd Aves.
Linn	Cedar Rapids	Damour, William and Sue, House	1844 2nd Ave., SE
Linn	Cedar Rapids	DewittHarman Archeological Site	Address Restricted

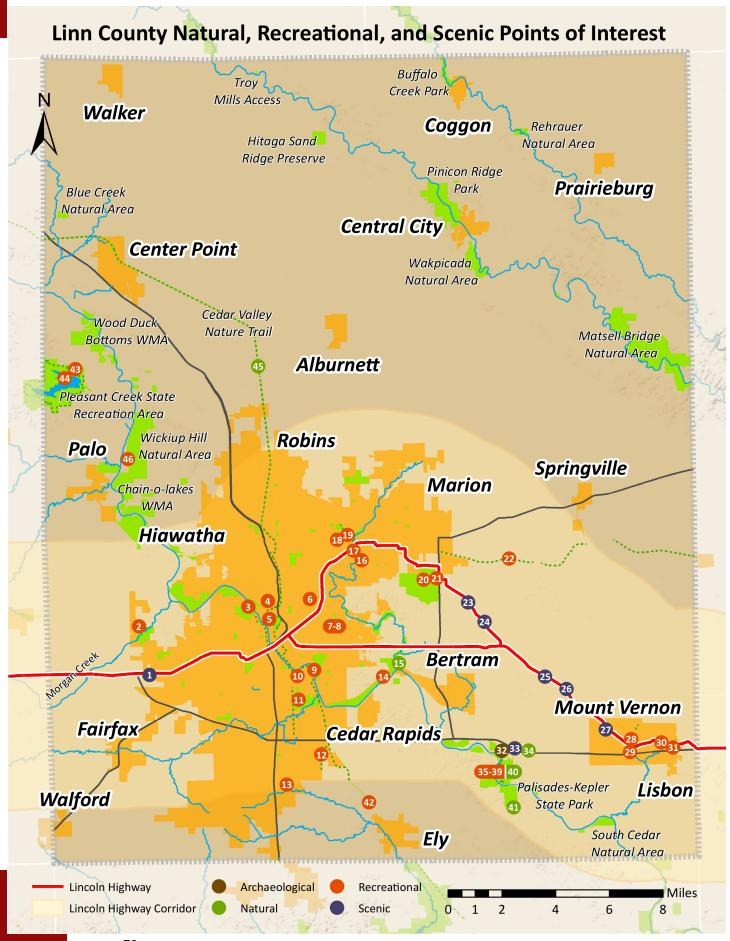


National Register of Historic Places (NRHP) cont.

Linn Ely Dows Street Historic District Linn Marion Dunn, William and Phebe C., 524 10th Sts. Linn Ely Ely School House 1570 Rowley Linn Cedar Rapids Evans Manufacturing Company Building Linn Cedar Rapids First Avenue Bridge US 1510 over Ce Linn Marion First Presbyterian Church of Marion, Iowa Linn Cedar Rapids First Wilversalist Church of Marion, Iowa Linn Marion Granger House 970 10th Strict Linn Warion Granger House 970 10th Strict Linn Warion Grant Wood's "Fall Plowing" Rural Historic Landscape District Linn Marion Grant, Douglas and Charlotte, House Linn Cedar Rapids Hamilton Brothers Building 401 1st St. Linn Cedar Rapids Hamilton Brothers Building 401 1st St. Linn Cedar Rapids Horsek, Henek and Mary, Log Cabin Linn Cedar Rapids In Horecky, Henek and Mary, Log Cabin Linn Cedar Rapids In Horecky, Henek and Mary, Log Cabin Linn Cedar Rapids In Horecky, Henek and Mary, Log Cabin Linn Cedar Rapids In Horecky, Henek and Mary, Log Cabin Linn Cedar Rapids In Horecky, Henek and Mary, Log Cabin Linn Cedar Rapids In Horecky, Henek and Mary, Log Cabin Linn Cedar Rapids In Horecky, Henek and Mary, Log Cabin Linn Cedar Rapids In Horecky, Henek and Mary, Log Cabin Linn Cedar Rapids In Horecky, Henek and Mary, Log Cabin Linn Cedar Rapids In Horecky, Henek and Mary, Log Cabin Linn Cedar Rapids In Horecky, Henek and Mary, Log Cabin Linn Cedar Rapids Indian Creek Bridge Artesian Rd. over Linn Cedar Rapids Indian Creek Bridge Artesian Rd. over Linn Cedar Rapids Indian Creek Bridge Artesian Rd. over Linn Cedar Rapids Indian Creek Bridge Artesian Rd. over Linn Cedar Rapids Laten Dump Company Office and Warehouse Linn Cedar Rapids Laten Building 221 4th Ave. Parmstead District Linn Marion Lane, Samuel M., House 1776 8th A. Linn Cedar Rapids Lattner Auditorium Building 217 4th Ave. District Marion Marion Commercial Historic District 1315 Ks. 1, 1018 8th 696 9th Ave., 760-941 10th, 956 40ch, 760-961 10th Ave., 760-961				
Linn Marion Dunn, William and Phebe C., 524 10th 5 Linn Ely Ely School House 1570 Rowles Linn Cedar Rapids Evans Manufacturing Company Building Linn Cedar Rapids First Avenue Bridge US 151 over Company Building Linn Cedar Rapids First Presbyterian Church of Marion, Iowa Linn Cedar Rapids First Universalist Church of Cedar Rapids Linn Marion Granger House 970 10th 5 Linn Marion Granger House 970 10th 5 Linn Warion Grant Wood's "Fall Plowing" Rural Historic Landscape District Linn Marion Grant, Douglas and Charlotte, House Linn Cedar Rapids Hamilton Brothers Building 401 1st St. Linn Cedar Rapids Highwater Rock Cedar River near 1 st St. N. Linn Mt. Vernon Horecky, Henek and Mary, Log Address Restr Cabin Cabin Cedar Rapids IANR Railroad Underpass Ely Rd. Linn Cedar Rapids IANR Railroad Underpass Ely Rd. Linn Cedar Rapids Indian Creek Bridge Artesian Rd. over Linn Cedar Rapids Indian Creek Bridge Artesian Rd. over Linn Cedar Rapids Iowa Building 221 4th Ave Linn Cedar Rapids Iowa Wind Mill and Pump Company Office and Marehouse Linn Ely Janko, Jan F. and Antonie, Farmstead District Linn Cedar Rapids Lowa Wind Mill and Pump Company Office and Marehouse Linn Cedar Rapids Lowa Building 221 4th Ave Linn Cedar Rapids Lowa Wind Mill and Pump Company Office and Marehouse Linn Cedar Rapids Lowa Wind Mill and Pump Company Office and Marehouse Linn Ely Janko, Jan F. and Antonie, Farmstead District Linn Marion Lane, Samuel M., House 1776 8th A Linn Cedar Rapids Lustron Home #/02102 2009 Williams Linn Cedar Rapids Lustron Home #/02102 2009 Williams Linn Cedar Rapids Lustron Home #/02102 2009 Williams Linn Marion Marion Carnegie Public Library 1988 th A Natsell Bridge Natsell	Linn	Cedar Rapids	Douglas, George B., House	800 2nd Ave. SE
Linn Ely Ely School House 1570 Rowley Linn Cedar Rapids Evans Manufacturing Company Building Linn Cedar Rapids First Avenue Bridge US 151 over Cc Linn Marion First Presbyterian Church of Marion, Iowa Linn Cedar Rapids First Universalist Church of Cedar Rapids First Universalist Church of Marion, Iowa Linn Marion Granger House 970 10th 5 Linn Marion Grant Wood's "Fall Plowing" Rural Historic Landscape District Linn Marion Grant Wood's "Fall Plowing" Rural Historic Landscape District Linn Marion Grant Wood's "Fall Plowing" And Stone Cit House Linn Cedar Rapids Hamilton Brothers Building 401 1st St. Linn Cedar Rapids Highwater Rock Cedar River near 1 1st St. N Linn Mt. Vernon Horecky, Henek and Mary, Log Address Rest Cabin Linn Cedar Rapids Hotel Roosevelt 200 1st Ave Linn Cedar Rapids Indian Creek Bridge Artesian Rd. over Linn Cedar Rapids Indian Creek Bridge Artesian Rd. over Linn Cedar Rapids Iowa Building 211 4th Ave Linn Cedar Rapids Iowa Wind Mill and Pump Company Office and Marehouse Linn Cedar Rapids Low Wind Mill and Pump Company Office and Marehouse Linn Mount Vernon Kang Memorial Chapet Cornel Linn Mount Vernon Kang Memorial Chapet Cornel College Linn Marion Lane, Samuel M., House College College Linn Cedar Rapids Lattner Auditorium Building 217 4th Ave Linn Cedar Rapids Lattner Auditorium Building 217 4th Ave Linn Cedar Rapids Lesinger Block 1317 3rd St Linn Cedar Rapids Lesinger Block 1317 3rd St Linn Cedar Rapids Lustron Home #02102 2009 Williams Linn Marion Marion Campele Public Library 1298 7th Ave Linn Marion Marion Campele Public Library 1298 7th Ave Narion Marion Campele Public Library 1398 7th Ave Nari	Linn	Ely	Dows Street Historic District	Dows St. btwn. State and Main Sts.
Linn Cedar Rapids Evans Manufacturing Company Building Linn Cedar Rapids First Avenue Bridge US 151 over Cot Marion, Iowa Linn Marion First Presbyterian Church of Marion, Iowa Linn Cedar Rapids First Universalist Church of Cedar Rapids Linn Marion Granger House 970 10th St. Cedar Rapids Linn Marion Granger House 970 10th St. Cedar Rapids Linn Marion Grant Wood's "Falt Plowing" And Stone Cit Muse District Landscape District House Hamilton Brothers Building 401 1st St. No. Linn Cedar Rapids Hamilton Brothers Building 401 1st St. Linn Cedar Rapids Hamilton Brothers Building 401 1st St. No. Linn Mt. Vernon Horecky, Henek and Mary, Log Cedar River near 1 st St. No. Linn Cedar Rapids Hotel Roosevelt 200 1st Ave Linn Cedar Rapids Indian Creek Bridge Address Restruction Cedar Rapids Indian Creek Bridge Artesian Rd. over Linn Cedar Rapids Indian Creek Bridge Artesian Rd. over Linn Cedar Rapids Iowa Building 221 4th Ave Linn Cedar Rapids Iowa Wind Mill and Pump Company Office and Warehouse Linn Ely Janko, Jan F. and Antonie, 427 th Ave. Linn Marion Lane, Samuel M., House 1776 8th Action Cedar Rapids Lesinger Block 1317 3rd St. Linn Cedar Rapids Lesinger Block 1317 3rd St. Linn Cedar Rapids Lesinger Block 1317 3rd St. Linn Cedar Rapids Lustron Home #02102 2009 Williams Linn Cedar Rapids Lustron Home #02102 2009 Williams Linn Marion Marion Commercial Historic District 560-748 10th, 986 6th Ave. 760-96 11th 131th St., 1108 8th 969 6th Ave. Inicon Russell Bridge Natsell Park Rd. on incon Russ	Linn	Marion		524 10th St.
Linn Cedar Rapids First Avenue Bridge US 151 over Cc Linn Marion First Presbyterian Church of Marion, Iowa Linn Cedar Rapids First Universalist Church of Cedar Rapids Linn Marion Granger House 970 10th 5 Linn Warion Granger House 970 10th 5 Linn Warion Granger House 970 10th 5 Linn Warion Granger House 970 10th 5 Linn Marion Granger House 970 10th 5 Linn Marion Grant, Douglas and Charlotte, Joseph 20 15trict Linn Cedar Rapids Hamilton Brothers Building 401 1st 5t. Linn Cedar Rapids Hamilton Brothers Building 401 1st 5t. Linn Mt. Vernon Horecky, Henek and Mary, Log Cabin 1st 5t. N Linn Cedar Rapids Hotel Roosevelt 200 1st Ave Linn Cedar Rapids Indian Creek Bridge Artesian Rd. over Linn Cedar Rapids Indian Creek Bridge Artesian Rd. over Linn Cedar Rapids Iowa Building 221 4th Ave Linn Cedar Rapids Iowa Wind Mill and Pump Company Office and Warehouse Linn Ely Janko, Jan F. and Antonie, Farmstead District Linn Marion Lane, Samuel M., House 1776 8th A Linn Cedar Rapids Lattner Auditorium Building 217 4th Ave Linn Cedar Rapids Lesinger Block 1317 3rd St Linn Cedar Rapids Lustron Home #02102 2009 Williams E Linn Marion Marion Commercial Historic District District Shot, 969 6th A Linn Marion Marion Commercial Historic District Shot, 1000 Res Indian Ratell Bridge Natsell Park Rd. ov inicon R	Linn	Ely	Ely School House	1570 Rowley St.
Linn Marion First Presbyterian Church of Marion, Iowa Linn Cedar Rapids First Universalist Church of Cedar Rapids Linn Marion Granger House 970 10th 9 Linn Viola Grant Wood's "Fall Plowing" Rural Historic Landscape District Linn Marion Grant, Douglas and Charlotte, House Linn Cedar Rapids Hamilton Brothers Building 401 1st St. Linn Cedar Rapids Highwater Rock Cedar River near 1 1st St. N Linn Mt. Vernon Horecky, Henek and Mary, Log Cabin Linn Cedar Rapids Horecky, Henek and Mary, Log Cabin Linn Cedar Rapids Horecky, Henek and Mary, Log Cabin Linn Cedar Rapids Horecky, Henek and Mary, Log Cabin Linn Cedar Rapids Horecky, Henek and Mary, Log Cabin Linn Cedar Rapids IANR Railroad Underpass Ety Rd. Linn Cedar Rapids Iowa Building 221 4th Ave Linn Cedar Rapids Iowa Building 2214 th Ave Linn Cedar Rapids Iowa Wind Mill and Pump Company Office and Warehouse Linn Ety Janko, Jan F. and Antonie, Farmstead District Linn Marion Lane, Samuel M., House 1776 8th A Linn Cedar Rapids Lesinger Block 1317 3rd St. Linn Cedar Rapids Lesinger Block 1317 3rd St. Linn Cedar Rapids Lesinger Block 1317 3rd St. Linn Cedar Rapids Lustron Home #02102 2009 Williams B. Linn Marion Marion Commercial Historic District 560-748 10th, 956 40th, A. Linn Marion Marion Commercial Historic District 560-748 10th, 956 40th, A. Linn Springville Matsell Bridge Natsell Park Rd. ov incon R.	Linn	Cedar Rapids		301 6th Ave. SE
Linn Cedar Rapids First Universalist Church of Cedar Rapids Linn Marion Granger House 970 10th Second Second Rapids Linn Woold Grant Wood's "Fall Plowing" Rural Historic Landscape District Linn Marion Grant, Douglas and Charlotte, and Stone Cit Obstrict Linn Cedar Rapids Hamilton Brothers Building 401 1st St. Linn Cedar Rapids Highwater Rock Cedar River near 1 1st St. N. Linn Mt. Vernon Horecky, Henek and Mary, Log Cabin Linn Cedar Rapids Horecky, Henek and Mary, Log Cabin Linn Cedar Rapids Horecky, Henek and Mary, Log Cabin Linn Cedar Rapids Hotel Roosevelt 200 1st Ave Linn Cedar Rapids IANR Railroad Underpass Ely Rd. Linn Cedar Rapids Indian Creek Bridge Artesian Rd. over Linn Cedar Rapids Iowa Building 221 4th Ave Linn Cedar Rapids Iowa Wind Mill and Pump Company Office and Warehouse Linn Ely Janko, Jan F. and Antonie, Farmstead District Linn Mount Vernon King Memorial Chapel Cornell College Linn Marion Lane, Samuel Mt., House 1776 8th Ave Linn Cedar Rapids Lesinger Block 1317 3rd St Linn Cedar Rapids Lustron Home #02102 2009 Williams Linn Marion Marion Carnegie Public Library 1298 7th Ave Linn Marion Marion Commercial Historic District Nave, 760-96 11th 13th St., 1108 8th 969 6th Ave Note of incon R	Linn	Cedar Rapids	First Avenue Bridge	US 151 over Cedar R.
Linn Marion Granger House 970 10th S Linn Viola Grant Wood's "Fall Plowing" Area Historic Landard Cit of and Stone Cit of and	Linn	Marion		802 12th St.
Linn Viola Grant Wood's "Fall Plowing" Rural Historic Landscape District Linn Marion Grant, Douglas and Charlotte, House Linn Cedar Rapids Hamilton Brothers Building 401 1st St. Linn Cedar Rapids Highwater Rock Cedar River near 1 1st St. N. Linn Mt. Vernon Horecky, Henek and Mary, Log Cabin Linn Cedar Rapids Hotel Roosevelt 200 1st Ave Linn Cedar Rapids IANR Railroad Underpass Ely Rd. Linn Cedar Rapids Iowa Building 211 4th Ave Linn Cedar Rapids Iowa Wind Mill and Pump Company Office and Warehouse Linn Cedar Rapids Iowa Wind Mill and Pump Company Office and Warehouse Linn Ely Janko, Jan F. and Antonie, Farmstead District Linn Mount Vernon King Memorial Chapel Cornell College Linn Marion Lane, Samuel M., House 1776 8th All Linn Cedar Rapids Lesinger Block 1317 3rd St. Linn Cedar Rapids Lustron Home #02102 2009 Williams Blinn Cedar Rapids Lustron Home #02102 2009 Williams Blinn Campel Marion Carnegie Public Library 1298 7th Ave. District District District Short, 1318 th. St., 1108 8th All Linn Amarion Marion Carnegie Public Library 1298 7th Ave. District Marion Springville Matsell Bridge Natsell Park Rd. On inicon R	Linn	Cedar Rapids	•	600 3rd Ave. SE
Rural Historic Landscape District Linn Marion Grant, Douglas and Charlotte, House Linn Cedar Rapids Hamilton Brothers Building 401 1st St. Linn Cedar Rapids Highwater Rock Cedar River near 1 1st St. N. Linn Mt. Vernon Horecky, Henek and Mary, Log Cabin Linn Cedar Rapids Hotel Roosevelt 200 1st Ave Linn Cedar Rapids IANR Railroad Underpass Ely Rd. Linn Cedar Rapids Indian Creek Bridge Artesian Rd. over Linn Cedar Rapids Iowa Building 221 4th Ave Linn Cedar Rapids Iowa Wind Mill and Pump Company Office and Warehouse Linn Ely Janko, Jan F. and Antonie, Farmstead District Linn Mount Vernon King Memorial Chapel Cornell College Linn Marion Lane, Samuel M., House 1776 8th Ave Linn Cedar Rapids Lustron Home #02102 2009 Williams Building Arion Cedar Rapids Lustron Home #02102 2009 Williams Building Arion Marion Commercial Historic District Linn Marion Marion Commercial Historic District St., 1108 8th Aug., 760-96 11th 13th St., 1108 8th Aug., 760-96 11th 13th St., 1108 8th Aug. Aug. Springville Matsell Bridge Natsell Park Rd. on inicon R	Linn	Marion	Granger House	970 10th St.
Linn Cedar Rapids Hamilton Brothers Building 401 1st St. Linn Cedar Rapids Highwater Rock Cedar River near 1 1st St. N Linn Mt. Vernon Horecky, Henek and Mary, Log Cabin Linn Cedar Rapids Hotel Roosevelt 200 1st Ave Linn Cedar Rapids IANR Railroad Underpass Ely Rd. Linn Cedar Rapids Indian Creek Bridge Artesian Rd. over Linn Cedar Rapids Iowa Building 221 4th Ave. Linn Cedar Rapids Iowa Wind Mill and Pump Company Office and Warehouse Linn Ely Janko, Jan F. and Antonie, Farmstead District Linn Marion Lane, Samuel M., House 1776 8th A Linn Cedar Rapids Lattner Auditorium Building 217 4th Ave. Linn Cedar Rapids Lattner Auditorium Building 217 4th Ave. Linn Cedar Rapids Lattner Auditorium Building 217 4th Ave. Linn Cedar Rapids Lattner Auditorium Building 217 4th Ave. Linn Cedar Rapids Lustron Home #02102 2009 Williams Building Linn Marion Marion Commercial Historic District District Source, 760-96 11th 13th St., 1108 8th 969 6th Au Linn Springville Matsell Bridge Natsell Park Rd. ov inicon R	Linn	Viola	Rural Historic Landscape	0.5 mi. N of jct. of Matsell Ln. and Stone City Rd.
Linn Cedar Rapids Highwater Rock Cedar River near 1 1st St. N Linn Mt. Vernon Horecky, Henek and Mary, Log Cabin Linn Cedar Rapids Hotel Roosevelt 200 1st Ave Linn Cedar Rapids IANR Railroad Underpass Ely Rd. Linn Cedar Rapids Indian Creek Bridge Artesian Rd. over Linn Cedar Rapids Iowa Building 221 4th Ave. Linn Cedar Rapids Iowa Wind Mill and Pump Company Office and Warehouse Linn Ely Janko, Jan F. and Antonie, Farmstead District Linn Mount Vernon King Memorial Chapel Cornell College Linn Marion Lane, Samuel M., House 1776 8th Ave. Linn Cedar Rapids Lattner Auditorium Building 217 4th Ave. Linn Cedar Rapids Lesinger Block 1317 3rd St. Linn Cedar Rapids Lustron Home #02102 2009 Williams Building Marion Carnegie Public Library 1298 7th Ave. Linn Marion Marion Commercial Historic District District Nation 13th St., 1108 8th Ave. Linn Springville Matsell Bridge Natsell Park Rd. on inicon R	Linn	Marion	_	3400 Adel St. SE
Linn Mt. Vernon Horecky, Henek and Mary, Log Cabin Linn Cedar Rapids Hotel Roosevelt 200 1st Ave Linn Cedar Rapids IANR Railroad Underpass Ely Rd. Linn Cedar Rapids Indian Creek Bridge Artesian Rd. over Linn Cedar Rapids Iowa Building 221 4th Ave Linn Cedar Rapids Iowa Wind Mill and Pump Company Office and Warehouse Linn Ely Janko, Jan F. and Antonie, Farmstead District Linn Mount Vernon King Memorial Chapel Cornell College Linn Marion Lane, Samuel M., House 1776 8th Ave Linn Cedar Rapids Lattner Auditorium Building 217 4th Ave Linn Cedar Rapids Lasinger Block 1317 3rd St Linn Cedar Rapids Lustron Home #02102 2009 Williams Be Linn Marion Marion Carnegie Public Library 1298 7th Ave Linn Marion Marion Commercial Historic District Springville Matsell Bridge Natsell Park Rd. ov inicon R	Linn	Cedar Rapids	Hamilton Brothers Building	401 1st St. SE
Linn Cedar Rapids Hotel Roosevelt 200 1st Ave Linn Cedar Rapids IANR Railroad Underpass Ely Rd. Linn Cedar Rapids Indian Creek Bridge Artesian Rd. over Linn Cedar Rapids Iowa Building 221 4th Ave Linn Cedar Rapids Iowa Wind Mill and Pump Company Office and Warehouse Linn Ely Janko, Jan F. and Antonie, Farmstead District Linn Mount Vernon King Memorial Chapel Cornell College Linn Marion Lane, Samuel M., House 1776 8th A Linn Cedar Rapids Lattner Auditorium Building 217 4th Ave Linn Cedar Rapids Lustron Home #02102 2009 Williams B Linn Marion Marion Carnegie Public Library 1298 7th A Linn Marion Marion Commercial Historic District 560-748 10th, 958 Ave., 760-96 11th 13th St., 1108 8th A Linn Springville Matsell Bridge Natsell Park Rd. ov inicon R	Linn	Cedar Rapids	Highwater Rock	Cedar River near 1st Ave. and 1st St. NE
Linn Cedar Rapids IANR Railroad Underpass Ely Rd. Linn Cedar Rapids Indian Creek Bridge Artesian Rd. over Linn Cedar Rapids Iowa Building 221 4th Ave Linn Cedar Rapids Iowa Wind Mill and Pump Company Office and Warehouse Linn Ely Janko, Jan F. and Antonie, Farmstead District Linn Mount Vernon King Memorial Chapel Cornell College Linn Marion Lane, Samuel M., House 1776 8th Ave Linn Cedar Rapids Lattner Auditorium Building 217 4th Ave Linn Cedar Rapids Lesinger Block 1317 3rd St Linn Cedar Rapids Lustron Home #02102 2009 Williams B Linn Marion Marion Carnegie Public Library 1298 7th Ave Linn Marion Marion Commercial Historic District District Sho-748 10th, 958 Ave., 760-96 11th 13th St., 1108 8th 969 6th Ave Linn Springville Matsell Bridge Natsell Park Rd. ov inicon R	Linn	Mt. Vernon		Address Restricted
Linn Cedar Rapids Indian Creek Bridge Artesian Rd. over Linn Cedar Rapids Iowa Building 221 4th Ave Linn Cedar Rapids Iowa Wind Mill and Pump Company Office and Warehouse Linn Ely Janko, Jan F. and Antonie, Farmstead District Linn Mount Vernon King Memorial Chapel Cornell College Linn Marion Lane, Samuel M., House 1776 8th A Linn Cedar Rapids Lattner Auditorium Building 217 4th Ave Linn Cedar Rapids Lesinger Block 1317 3rd St Linn Cedar Rapids Lustron Home #02102 2009 Williams B Linn Marion Marion Carnegie Public Library 1298 7th A Linn Marion Marion Commercial Historic District 560-748 10th, 958 Ave., 760-96 11th 13th St., 1108 8th 969 6th Av Linn Springville Matsell Bridge Natsell Park Rd. ov inicon R	Linn	Cedar Rapids	Hotel Roosevelt	200 1st Ave. NE
Linn Cedar Rapids lowa Building 221 4th Ave Linn Cedar Rapids lowa Wind Mill and Pump Company Office and Warehouse Linn Ely Janko, Jan F. and Antonie, Farmstead District Linn Mount Vernon King Memorial Chapel Cornell College Linn Marion Lane, Samuel M., House 1776 8th A Linn Cedar Rapids Lattner Auditorium Building 217 4th Ave Linn Cedar Rapids Lesinger Block 1317 3rd St Linn Cedar Rapids Lustron Home #02102 2009 Williams B Linn Marion Marion Carnegie Public Library 1298 7th A Linn Marion Marion Commercial Historic District 560-748 10th, 958 Ave., 760-96 11th 13th St., 1108 8th 969 6th Av Linn Springville Matsell Bridge Natsell Park Rd. ov inicon R	Linn	Cedar Rapids	IANR Railroad Underpass	Ely Rd.
Linn Cedar Rapids lowa Wind Mill and Pump Company Office and Warehouse Linn Ely Janko, Jan F. and Antonie, Farmstead District Linn Mount Vernon King Memorial Chapel Cornell College Linn Marion Lane, Samuel M., House 1776 8th Ave. Linn Cedar Rapids Lattner Auditorium Building 217 4th Ave. Linn Cedar Rapids Lesinger Block 1317 3rd St. Linn Cedar Rapids Lustron Home #02102 2009 Williams Elinn Cedar Rapids Lustron Home #02102 1298 7th Ave. Linn Marion Marion Carnegie Public Library 1298 7th Ave. Linn Marion Marion Commercial Historic District 560-748 10th, 958 Ave., 760-96 11th 13th St., 1108 8th 969 6th Ave. Linn Springville Matsell Bridge Natsell Park Rd. over inicon R	Linn	Cedar Rapids	Indian Creek Bridge	Artesian Rd. over Indian Cr.
Linn Ely Janko, Jan F. and Antonie, Farmstead District Linn Mount Vernon King Memorial Chapel Cornell College Linn Marion Lane, Samuel M., House 1776 8th A Linn Cedar Rapids Lattner Auditorium Building 217 4th Ave Linn Cedar Rapids Lesinger Block 1317 3rd St Linn Cedar Rapids Lustron Home #02102 2009 Williams E Linn Marion Marion Carnegie Public Library 1298 7th A Linn Marion Marion Commercial Historic District 560-748 10th, 958 Ave., 760-96 11th 13th St., 1108 8th 969 6th Av Linn Springville Matsell Bridge Natsell Park Rd. ov inicon R	Linn	Cedar Rapids	Iowa Building	221 4th Ave. SE
Farmstead District Linn Mount Vernon King Memorial Chapel Cornell College Linn Marion Lane, Samuel M., House 1776 8th Ave Linn Cedar Rapids Lattner Auditorium Building 217 4th Ave Linn Cedar Rapids Lesinger Block 1317 3rd St Linn Cedar Rapids Lustron Home #02102 2009 Williams B Linn Marion Marion Carnegie Public Library 1298 7th Ave Linn Marion Marion Commercial Historic District 560-748 10th, 958 Ave., 760-96 11th 13th St., 1108 8th 969 6th Av Linn Springville Matsell Bridge Natsell Park Rd. ov inicon R	Linn	Cedar Rapids		42 7th Ave. SW.
Linn Marion Lane, Samuel M., House 1776 8th Ave Linn Cedar Rapids Lattner Auditorium Building 217 4th Ave Linn Cedar Rapids Lesinger Block 1317 3rd St Linn Cedar Rapids Lustron Home #02102 2009 Williams B Linn Marion Marion Carnegie Public Library 1298 7th Ave Linn Marion Marion Commercial Historic District 560-748 10th, 958 Ave., 760-96 11th 13th St., 1108 8th 969 6th Av Linn Springville Matsell Bridge Natsell Park Rd. ov inicon R	Linn	Ely		4021 Vista Rd.
Linn Cedar Rapids Lattner Auditorium Building 217 4th Ave Linn Cedar Rapids Lesinger Block 1317 3rd St Linn Cedar Rapids Lustron Home #02102 2009 Williams B Linn Marion Marion Carnegie Public Library 1298 7th A Linn Marion Marion Commercial Historic District Ave., 760-96 11th 13th St., 1108 8th 969 6th Av Linn Springville Matsell Bridge Natsell Park Rd. ov inicon R	Linn	Mount Vernon	King Memorial Chapel	Cornell College campus
LinnCedar RapidsLesinger Block1317 3rd StLinnCedar RapidsLustron Home #021022009 Williams BLinnMarionMarion Carnegie Public Library1298 7th ALinnMarionMarion Commercial Historic District560-748 10th, 958 Ave., 760-96 11th 13th St., 1108 8th 969 6th AvLinnSpringvilleMatsell BridgeNatsell Park Rd. ov inicon R	Linn	Marion	Lane, Samuel M., House	1776 8th Ave.
Linn Cedar Rapids Lustron Home #02102 2009 Williams B Linn Marion Marion Carnegie Public Library 1298 7th A Linn Marion Marion Commercial Historic District Ave., 760-96 11th 13th St., 1108 8th 969 6th Av Linn Springville Matsell Bridge Natsell Park Rd. ov inicon R	Linn	Cedar Rapids	Lattner Auditorium Building	217 4th Ave. SE
Linn Marion Marion Carnegie Public Library 1298 7th A Linn Marion Marion Commercial Historic District Sequence Ave., 760-96 11th 13th St., 1108 8th 969 6th Av Linn Springville Matsell Bridge Natsell Park Rd. ov inicon R	Linn	Cedar Rapids		1317 3rd St. SE
Linn Marion Marion Commercial Historic District Ave., 760-96 11th 13th St., 1108 8th 969 6th Ave. Linn Springville Matsell Bridge Natsell Park Rd. over inicon R	Linn	Cedar Rapids	Lustron Home #02102	2009 Williams Blvd. SW
District Ave., 760-96 11th 13th St., 1108 8th 969 6th Ave. Linn Springville Matsell Bridge Natsell Park Rd. over inicon Records.	Linn	Marion	Marion Carnegie Public Library	1298 7th Ave.
inicon R	Linn	Marion		560-748 10th, 958-1298 7th Ave., 760-96 11th St., 766-76 13th St., 1108 8th Ave., and 969 6th Ave.
	Linn	Springville	Matsell Bridge	Natsell Park Rd. over Wapsip- inicon R.
	Linn	Cedar Rapids	May's Island Historic District	Between 1st and 5th Aves. on May Island
Linn Marion Mentzer, Joseph P., House 2233 3rd A	Linn	Marion	Mentzer, Joseph P., House	2233 3rd Ave.
Linn Ely Minor, Josias L. and Elizabeth 7500 Ely R A., Farmstead District	Linn	Ely	•	7500 Ely Rd.

National Register of Historic Places (NRHP) cont.

Linn	Ely	Moorhead, Joseph and Clara Amanda H., House	88 Palisades Access Rd.
Linn	Cedar Rapids	Moslem Temple	1335 9th St. NW
Linn			
Linn	Mount Vernon	Mount Vernon Commercial Historic District	1st St. between 2nd and 1st Aves., N.
Linn	Alburnett	Notbohm Mill Archaeological District	Address Restricted
Linn	Cedar Rapids	Oak Hill Cemetery Historic District	Roughly bounded by Mt. Vernon Rd. SE, 15th St. SE, S.& E. lot lines
Linn	Troy Mills	Odd Fellows Hall	Troy Mills Rd.
Linn	Cedar Rapids	Paramount Theater Building	121127 3rd Ave. SE
Linn	Cedar Rapids	People's Savings Bank	101 3rd Ave. SW
Linn	Cedar Rapids	Perkins, Charles W. and Nellie, House	1228 3rd Ave. SE
Linn	Ely	PodhajskyJansa Farmstead District	Hoosier Creek Rd.
Linn	Marion	Pucker Street Historic District	Bounded by 13th St., 9th Ave., 20th St., and 8th Ave.
Linn	Marion	Pyle, Glenn O. and Lucy O., House	1540 8th Ave.
Linn	Cedar Rapids	Redmond ParkGrande Avenue Historic District	Roughly bounded by US 151, 19th St., and Washington Ave.
Linn	Cedar Rapids	Second and Third Avenue His- toric District	1400 to 1800 blks of Second Ave. SE and Third Ave. SE
Linn	Cedar Rapids	Security Building	2nd Ave. and 2nd St. SE
Linn	Cedar Rapids	Seminole Valley Farmstead	W of Cedar Rapids
Linn	Cedar Rapids	Sinclair, T. M., Mansion	2160 Linden Dr. SE
Linn	Cedar Rapids	Sokol Gymnasium	417 3rd St. SE
Linn	Cedar Rapids	St. Paul Methodist Episcopal Church	1340 3rd Ave. SE
Linn	Lisbon	Stuckslager, Harrison, House	207 N. Jackson St.
Linn	Mount Vernon	Sumner School	877 W. Mount Vernon Rd.
Linn	Cedar Rapids	Taylor-Van Note	4600 Blairs Ferry Rd.
Linn	Marion	Terrace Park Historic District	Roughly bounded by 10th Ave., 9th Ave., 11th St. and E. side of 12th St.
Linn	Lisbon	Torrance House	S. of Lisbon
Linn	Coggin	Upper Paris Bridge	Sutton Rd. over Wapsipinicon R.
Linn	Cedar Rapids	Historic District	3rd Ave. SW between 1st & 3rd Sts. SW.
Linn	Mount Vernon	West, Wesley, House	Palisades Rd.
Linn	Whittier	Whittier Friends Meeting House	Jct. of Co. Rds. E34 and X20
Linn	Cedar Rapids	Witwer Grocery Company Building	905 3rd St. SE.
Linn	Cedar Rapids	Wolff, Philip A., House and Carriage House	1420 Seminole Ave., NW

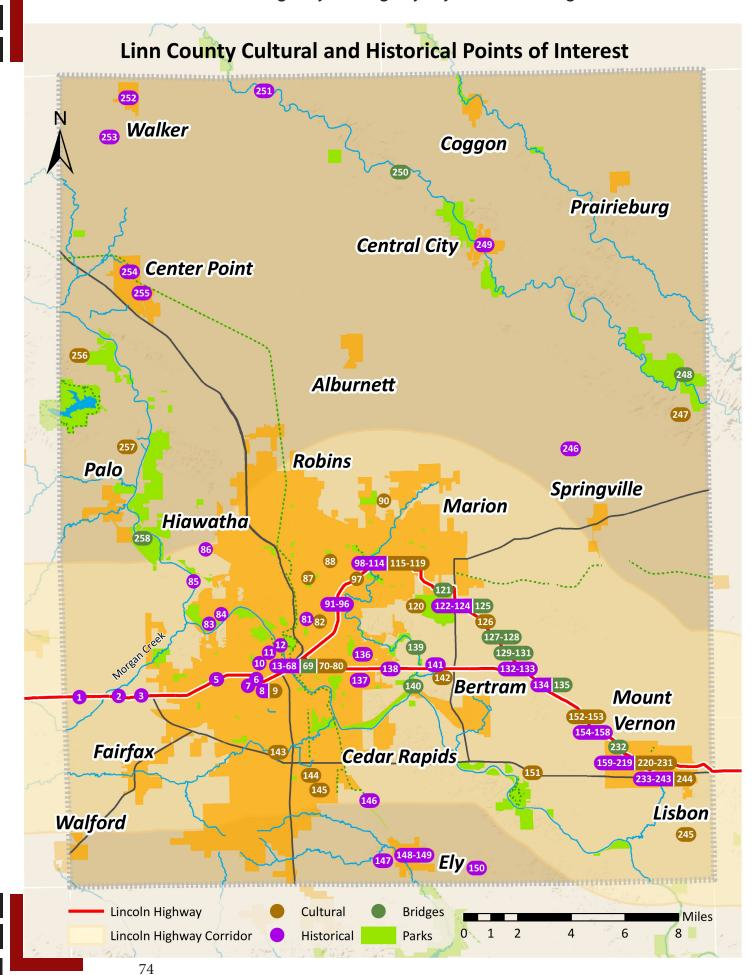


Linn County Natural, Recreational, and Scenic Points of Interest

- 1 Suburban Views, Cedar Rapids
- 2 Morgan Creek Park, Cedar Rapids
- 3 Ellis Trail, Cedar Rapids
- **4** Shaver (Titan) Park Disc Golf Course, Cedar Rapids
- 5 Cedar Lake Loop Trail, Cedar Rapids
- 6 CeMar Trail, Cedar Rapids
- **7** Bever Park, Cedar Rapids
- 8 McDonald's Farm (Petting Zoo), Cedar Rapids
- **9** Cedar River Trail, Cedar Rapids
- 10 Mount Trashmore, Cedar Rapids
- **11** Jones Park Disc Golf Course, Cedar Rapids
- 12 Kirkwood Trail, Cedar Rapids
- **13** College Community Schools Disc Golf Course, Cedar Rapids
- 14 Sac & Fox Trail, Cedar Rapids
- **15** Indian Creek Nature Center, Cedar Rapids
- **16** Legion Park Disc Golf Course, Marion
- 17 Thomas Park, Marion
- 18 Lindale Trail, Cedar Rapids
- 19 Marion Parks Trail, Marion
- 20 Squaw Creek Park, Marion
- 21 K-9 Acres Dog Park, Marion
- 22 Grant Wood Trail, Marion
- 23 Landscape Character, Marion
- **24** Landscape Character, Linn County
- **25-26** Landscape Character, Mount Vernon
- 27 Railroad Views, Mount Vernon
- 28 Lisbon Bike Path, Mount Vernon

- 29 Nature Park (Including Dog Park), Mount Vernon
- **30** Lincoln Square Park, Lisbon
- **31** Lisbon City Park and City Park Wading Pool, Lisbon
- **32** Excavations at Ginger Stairs, Linn County
- 33 Farm Views, Mount Vernon
- **34** Palisades Kepler State Park, Mount Vernon
- **35** Cedar Cliff Trail, Linn County
- 36 Cool Hollow Trail, Linn County
- 37 Woodland Trail, Linn County
- 38 Overlook Trail, Linn County
- 39 Campers Trail, Linn County
- 40 Palisades-Dows State Preserve, Ely
- **41** The Eastern Iowa Observatory and Learning Center, Ely
- 42 Hoover Nature Trail, Ely
- 43 Lake Trail, Center Point
- **44** Pleasant Creek State Recreation Area, Linn County
- 45 Cedar Valley Nature Trail, Robins
- **46** Linn County Conservation and Wickiup Hill Outdoor Learning Center, Palo





Linn County Cultural and Historical Points of Interest

- 1 Ced-Rel Supper Club, Cedar Rapids
- 2 Abandoned Section of the Lincoln Highway, Cedar Rapids
- 3 Orchard Site, Cedar Rapids
- 4 Lincoln Highway Marker, Cedar Rapids
- 5 Twin Tower Tourist Camp and Cabins, Cedar Rapids
- 6 Haskell Park, Cedar Rapids
- 7 Lustron House, Cedar Rapids
- **8** Memorial in All Veterans Memorial Park, Cedar Rapids
- 9 Cedar Rapids Rough Riders Hockey, Cedar Rapids
- 10 Belmont Hill Victorian Bed and Breakfast, Cedar Rapids
- 11 Mosque Temple, Cedar Rapids
- 12 St. James United Methodist Church, Cedar Rapids
- 13 May's Island Historic District, Cedar Rapids
- **14** Gas Station, Cedar Rapids
- 15 Kozy Inn, Cedar Rapids
- **16** Cedar Rapids Central Business District Commercial Historic District, Cedar Rapids
- 17 Consistory Building No. 2, Cedar Rapids
- 18 Grant Wood Studio, Cedar Rapids
- **19** Mittvalsky House, Cedar Rapids
- 20 Veterans Memorial Building (City Hall), Cedar Rapids
- 21 Hotel Roosevelt, Cedar Rapids
- 22 Grant Wood's Boyhood Home, Cedar Rapids
- 23 Brucemore, Cedar Rapids
- 24 Oak Hill Cemetery, Cedar Rapids
- 25 Cottage Gas Station, Cedar Rapids
- 26 People's Savings Bank, Cedar Rapids
- 27 Phillips Gas Station, Cedar Rapids
- 28 West Side Maid Rite, Cedar Rapids
- 29 Cedar Rapids Area Convention and Visitors Bureau (CVB), Cedar Rapids
- 30 African American Historical Museum, Cedar Rapids
- **31** National Czech & Slovak Museum & Library, Cedar Rapids
- 32 Ausadie Building, Cedar Rapids
- 33 A.T. Averill House, Cedar Rapids
- **34** Calder Houses, Cedar Rapids
- **35** Cedar Rapids Post Office (Witwer Building), Cedar Rapids
- **36** William and Sue Damour House, Cedar Rapids
- **37** Carl and Mary Kohler History Center (George B. Douglas House), Cedar Rapids
- **38** Evans Manufacturing Company Building, Cedar Rapids
- **39** First Universalist Church of Cedar Rapids, Cedar Rapids
- 40 Iowa Building, Cedar Rapids
- 41 Lattner Auditorium Building, Cedar Rapids
- 42 Cedar Rapids Scottish Rite Center, Cedar Rapids
- 43 Iowa Masonic Library and Museum, Cedar Rapids

- 44 Czech-Slovak Protective Society Hall, Cedar Rapids
- 45 Bohemian Commercial Historic District, Cedar Rapids
- **46** Luther A. and Elinore T. Brewer House, Cedar Rapids
- **47** Hamilton Brothers Building, Cedar Rapids
- 48 Linn County Courthouse, Cedar Rapids
- 49 B Avenue NE Historic District, Cedar Rapids
- **50** Best Oil and Refining Company Service Station (Panda Lin), Cedar Rapids
- **51** Bethel African Methodist Episcopal Church, Cedar Rapids
- 52 Brown Apartments, Cedar Rapids
- **53** Cedar Rapids 2nd Avenue SE Automobile Row Historic District, Cedar Rapids
- 54 Cedar Rapids Central Fire Station, Cedar Rapids
- 55 Grant Vocational High School, Cedar Rapids
- **56** Harper and McIntire Company Warehouse, Cedar Rapids
- 57 Highwater Rock, Cedar Rapids
- **58** Iowa Wind Mill and Pump Company Office and Warehouse, Cedar Rapids
- 59 Lesigner Block, Cedar Rapids
- **60** Paramount Theater Building, Cedar Rapids
- **61** Charles W. and Nellie Perkins House, Cedar Rapids
- **62** Redmond Park-Grande Avenue Historic District, Cedar Rapids
- 63 St. Paul Methodist Episcopal Church, Cedar Rapids
- **64** Security Building, Cedar Rapids
- 65 Sinclair Building-Smulekoffs Furniture Store, Cedar Rapids
- 66 Sokol Gymnasium, Cedar Rapids
- **67** White Star Ale House, Cedar Rapids
- **68** Lincoln Highway Historical Plaque at Cedar Rapids Fire Station, Cedar Rapids
- **69** First Ave Bridge US 151 over Cedar River, Cedar Rapids
- 70 Cedar Rapids Civic Character, Cedar Rapids
- 71 Coe College, Cedar Rapids
- 72 Grant Wood's Home and Studio, Cedar Rapids
- 73 Grant Wood Stained Glass Window, Cedar Rapids
- 74 Orchestra Iowa, Cedar Rapids
- 75 Cedar Rapids Museum of Art, Cedar Rapids
- 76 Theatre Cedar Rapids, Cedar Rapids
- 77 Green Square Farmers Market, Cedar Rapids
- 78 New Bo Area Farmers Market, Cedar Rapids
- 79 Lion Bridge Brewing, Cedar Rapids
- 80 Glenn M. and Edith Averill House, Cedar Rapids
- **81** Our Mother of Sorrows Grotto Historic District, Cedar Rapids
- 82 Mount Mercy University, Cedar Rapids
- 83 Seminole Valley Farm, Cedar Rapids
- 84 Ushers Ferry Historic Village, Cedar Rapids
- 85 IANR Railroad Underpass, Cedar Rapids
- **86** Taylor-Van Note, Cedar Rapids



Linn County Cultural and Historical Points of Interest

- 87 Noelridge Farmers Market, Cedar Rapids
- 88 Third Base Brewery, Cedar Rapids
- 89 Klopfenstein Amphitheater, Cedar Rapids
- 90 Marion Sculpture Trail, Marion
- 91 Canopy Gas Station, Cedar Rapids
- 92 Auto Dealership, Cedar Rapids
- 93 Gas Station, Cedar Rapids
- 94 Irish Democrat, Cedar Rapids
- 95 Fran Allison Grave, Cedar Rapids
- 96 Douglas and Charlotte Grant House, Marion
- 97 Granite City Food and Brewing, Cedar Rapids
- 98 Old Marion Depot Park, Marion
- 99 Maid Rite, Marion
- 100 Gas Station, Marion
- 101 Milwaukee Railroad Depot, Marion
- 102 Carnegie Library, Marion
- 103 Granger House Museum, Marion
- 104 Marion Heritage Center, Marion
- 105 James W. and Ida G. Bowman House, Marion
- 106 Braska House, Marion
- 107 First Presbyterian Church of Marion, Marion
- 108 Samuel M. Lane House, Marion
- 109 Joseph P. Mentzer House, Marion
- 110 William and Phebe C. Dunn House, Marion
- 111 Marion Commercial Historic District, Marion
- 112 Pucker Street Historic District, Marion
- 113 Glenn O. and Lucy O. Pyle House, Marion
- 114 Terrace Park Historic District, Marion
- 115 Civic Character, Marion
- 116 Campbell Steele Gallery, Marion
- 117 Another Road Brewing, Marion
- 118 Walnut Tree Winery, Marion
- 119 Giving Tree Theater, Marion
- 120 Marion City Park Farmers Market, Marion
- **121** Original Lincoln Highway Bridge Squaw Creek Park, Marion
- **122** Abandoned Section of Lincoln Highway (West), Marion
- **123** Abandoned Section of Lincoln Highway (East), Marion
- 124 Field Gate, Marion
- 125 Concrete Culvert, Linn County
- 126 Architectural Character, Linn County
- 127-129 Concrete Culvert, Linn County
- 130 Truss Bridge, Linn County
- 131 Historic Iron Bridge, Linn
- 132 Abandoned Route, Linn County
- 133 Suburban Development, Linn County
- 134 Seedling Mile, Linn County
- 135 Bridge, Linn
- 136 Robert and Esther Armstrong House, Cedar Rapids
- **137** Monroe Elementary School Historic District, Cedar Rapids

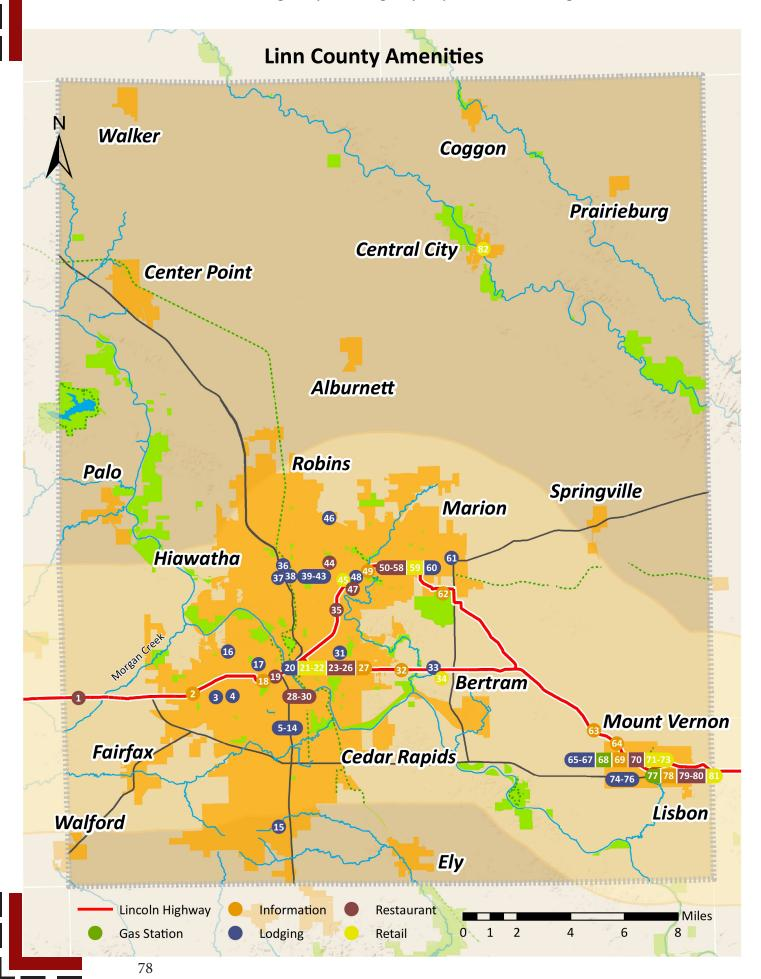
- 138 Weblu Inn, Cedar Rapids
- 139 Indian Creek Bridge, Cedar Rapids
- 140 Indian Creek Bridge (2), Cedar Rapids
- 141 Lighthouse Inn, Cedar Rapids
- 142 The Painted Pony, Cedar Rapids
- **143** Hawkeye Downs Speedway Expo Center, Cedar Rapids
- **144** The Winery at Kirkwood, Cedar Rapids
- 145 Kirkwood Community College, Cedar Rapids
- 146 Josias L. and Elizabeth A. Farmstead District, Ely
- 147 Jan F. and Antonie Janko Farmstead District, Ely
- 148 Dows Street Historic District, Ely
- 149 Ely School House, Ely
- **150** Joseph and Clara Amanda H. Moorhead House, Elv
- **151** Barn Painted with a Grant Wood by Artist Mark Benesh, Mount Vernon
- 152 Abbe Hills Farm (CSA), Mount Vernon
- 153 Belvedere Vines and Pines, Mount Vernon
- 154 Abbe Creek School Marker, Mount Vernon
- 155 Lincoln Highway Marker, Mount Vernon
- 156 William Abbe Historic Marker, Mount Vernon
- 157 Abbe Creek School, Mount Vernon
- 158 Abbe Creek Pioneer Cemetery, Mount Vernon
- 159 Lincoln Highway Boy Scout Marker, Mount Vernon
- 160 Cornell College Historic District, Mount Vernon
- **161** Former Location of Cement Drive Markers and Fence Posts, Mount Vernon
- 162 Mount Vernon Cemetery, Mount Vernon
- 163 Wolfe-Ellison Block, Mount Vernon
- 164 Neff Block, Mount Vernon
- 165 Charles Kepler Building, Mount Vernon
- 166 Post Office Building, Mount Vernon
- 167 Humbolt Block, Mount Vernon
- 168 Smith-Hoggle Block, Mount Vernon
- 169 Kopt Brothers Building, Mount Vernon
- 170 H.A. Collin Bank Building, Mount Vernon
- 171 Old Fellows Block, Mount Vernon
- 172 First Presbyterian Church, Mount Vernon
- 173 Mount Vernon United Methodist Church, Mount Vernon
- 174 Methodist Parsonage, Mount Vernon
- 175 Mount Vernon House, Mount Vernon
- 176 Memorial Park, Mount Vernon
- 177 Dr. Hogel House, Mount Vernon
- **178** Stearns Apartments, Mount Vernon
- 179 Stearns Garage, Mount Vernon
- 180 Strite House, Mount Vernon
- 181 Theodore Stinger House, Mount Vernon
- 182 Old Knox Grill, Mount Vernon
- 183 Kettleson House, Mount Vernon
- **184** Stoner House, Mount Vernon
- 185 Rood House, Mount Vernon

Linn County Cultural and Historical Points of Interest

- 186 Albright House, Mount Vernon
- 187 Wade House, Mount Vernon
- 188 George Lyttle House, Mount Vernon
- 189 Baldwin House, Mount Vernon
- 190 Benesh House, Mount Vernon
- 191 DeBray Hosue, Mount Vernon
- **192** Prall House, Mount Vernon
- 193 Stephen Fellows House, Mount Vernon
- 194 Boyd House, Mount Vernon
- 195 Van Etten House, Mount Vernon
- 196 Jordan House, Mount Vernon
- 197 Marsden Keyes House, Mount Vernon
- 198 William B. Van Valkenburg House, Mount Vernon
- 199 W.H. and Ella Harde House, Mount Vernon
- 200 Henry Bain House, Mount Vernon
- 201 Reuben Ash House, Mount Vernon
- 202 Maaske House, Mount Vernon
- 203 Albert Franklin Johnson House, Mount Vernon
- 204 C.F. Little Barn, Mount Vernon
- 205 C.F. Little House, Mount Vernon
- 206 R.S. Tallman House, Mount Vernon
- 207 Martin Rigby House, Mount Vernon
- 208 Penn Dairy Farmstead, Mount Vernon
- 209 Lawrence Hunter House, Mount Vernon
- 210 Charles R. Keyes House, Mount Vernon
- 211 Rigby House, Mount Vernon
- 212 Barn, Mount Vernon
- 213 Strite Garage, Mount Vernon
- 214 Chicken House, Mount Vernon
- 215 Original Lincoln Highway Marker, Mount Vernon
- 216 Ash Park Historic District, Mount Vernon
- 217 King Memorial Chapel, Mount Vernon
- 218 Bowman-Carter Hall, Mount Vernon
- **219** Mount Vernon Commercial Historic District, Mount Vernon
- 220 Cornell College, Mount Vernon
- **221** Community Center Farmers Market, Mount Vernon
- 222 Peter Paul Luce Art Gallery, Mount Vernon
- 223 Kimmel Theatre, Mount Vernon
- 224 East End Art on Main, Mount Vernon
- 225 Fuel Art and Expresso, Mount Vernon
- 226 First Brick Art Gallery, Mount Vernon
- 227 Iron Leaf Press, Mount Vernon
- 228 Liberty Iron Works, Mount Vernon
- 229 One Tree Wood Coop, Mount Vernon
- 230 Ruth's Twig Room, Mount Vernon
- 231 Lincoln Wine Bar, Mount Vernon
- **232** Chicago & North Western Railroad Bridge, Mount Vernon
- 233 Downtown, Lisbon
- 234 Harrison Stuckslager House, Lisbon
- 235 Carriage House, Lisbon

- 236 Shed, Lisbon
- 237 Lisbon History Center, Lisbon
- 238 Original Lincoln Highway Gas Station, Lisbon
- 239 Original Lincoln Highway Marker, Lisbon
- 240 Heritage Hall, Lisbon
- 241 Lisbon Opera House, Lisbon
- 242 Lisbon Cemetery, Lisbon
- 243 Lisbon Methodist Church, Lisbon
- 244 Sauerkraut Days, Lisbon
- 245 Sutliff Cider Mill, Lisbon
- 246 Whittier Friends Meeting House, Whittier
- **247** Grant Wood's "Fall Plowing" Rural Historic Landscape District, Central City
- 248 Matsell Bridge, Springville
- **249** Central City Commercial Historic District, Central City
- 250 Upper Paris Bridge, Coggon
- 251 Odd Fellows Hall, Troy Mills
- **252** Burlington, Cedar Rapids, and Minnesota Railroad: Walker Station, Walker
- **253** James Greer McQuilkin Round Barn, Eagle Center
- 254 Center Point Depot and Historical Museum, Center Point
- 255 Duffy's Collectible Cars, Center Point
- 256 Pleasant Creek Vineyard, LLC, Palo
- 257 Duane Arnold Energy Center, Palo
- 258 Chain Lakes Bridge, Hiawatha





Linn County Amenities

- 1 Ced-Rel Supper Club, Cedar Rapids
- 2 Lincoln Highway Interpretive Kiosk (8), Cedar Rapids
- 3 Rodeway Inn, Cedar Rapids
- 4 Budget Inn, Cedar Rapids
- 5 Aspen Inn, Cedar Rapids
- **6** Clarion Hotel & Convention Center, Cedar Rapids
- 7 Quality Inn South, Cedar Rapids
- 8 Econo Lodge, Cedar Rapids
- **9** Economy Inn & Suites, Cedar Rapids
- 10 Hampton Inn, Cedar Rapids
- 11 Hometown Inn & Suites, Cedar Rapids
- **12** Holiday Inn Express Hotel and Suites, Cedar Rapids
- 13 Red Roof Inn, Cedar Rapids
- 14 Super 8 Motel West, Cedar Rapids
- 15 Country Inn & Suites, Cedar Rapids
- **16** Best Western Cooper's Mill Hotel & Restaurant, Cedar Rapids
- 17 Belmont Hill Victorian Bed and Breakfast, Cedar Rapids
- **18** Lincoln Highway Interpretive Kiosk (7), Cedar Rapids
- 19 West Side Maid Rite, Cedar Rapids
- **20** Double Tree Hotel and US Cellular Center, Cedar Rapids
- **21** Cedar Rapids Central Business District Commercial Historic District, Cedar Rapids
- **22** Bohemian Commercial Historic District, Cedar Rapids
- 23 Bistro on the River, Cedar Rapids
- 24 White Star Ale House, Cedar Rapids
- **25** Best Oil and Refining Company Service Station (Panda Lin), Cedar Rapids
- 26 Austin Blues BBQ, Cedar Rapids
- **27** Lincoln Highway Interpretive Kiosk (9), Cedar Rapids
- 28 Lion Bridge Brewing, Cedar Rapids
- 29 Village Meat Market & Café, Cedar Rapids
- 30 Czech Cottage, Cedar Rapids
- 31 Homestay, Cedar Rapids
- **32** Lincoln Highway Interpretive Kiosk (5), Cedar Rapids
- 33 Lighthouse Inn, Cedar Rapids
- **34** The Painted Pony, Cedar Rapids
- **35** Irish Democrat, Cedar Rapids
- 36 Days Inn & Suites, Cedar Rapids
- 37 Collins Inn and Suites, Cedar Rapids
- 38 Residence Inn, Cedar Rapids

- 39 Baymont Inn & Suites, Cedar Rapids
- 40 Cedar Rapids Marriott, Cedar Rapids
- 41 Comfort Inn North, Cedar Rapids
- 42 Holiday Inn Express, Cedar Rapids
- 43 MainStay Suites, Cedar Rapids
- 44 Third Base Brewery, Cedar Rapids
- 45 Lindale Mall, Cedar Rapids
- 46 Victorian Lace Bed and Breakfast, Cedar Rapids
- 47 Granit City Food and Brewing, Cedar Rapids
- **48** Best Western Longbranch Hotel & Convention Center, Cedar Rapids
- 49 Lincoln Highway Interpretive Kiosk (6), Cedar Rapids
- 50 Maid Rite, Marion
- 51 Ramsey's Wine Bistro, Marion
- 52 Merrill Gardens, Marion
- 53 Michello's Pizzeria & More, Marion
- 54 Tomaso's Pizza, Marion
- 55 Wit's End Coffeehouse, Marion
- 56 Zio Johno's, Marion
- **57** Zoey's Pizzeria, Marion
- **58** Uptown Snug, Marion
- 59 Marion Commercial Historic District, Marion
- 60 Marion Motel, Marion
- 61 Microtell Inn & Suites, Marion
- 62 Lincoln Highway Interpretive Kiosk (4), Cedar Rapids
- 63 Lincoln Highway Interpretive Kiosk (3), Linn County
- 64 Lincoln Highway Interpretive Kiosk (2), Mount Vernon
- 65 Blythe Cottage Inn, Mount Vernon
- 66 Brackett House Bed and Breakfast, Mount Vernon
- **67** Engelbrecht Inn, Mount Vernon
- 68 Guppy's On the Go, Mount Vernon
- 69 Visitors Center, Mount Vernon
- 70 Lincoln Wine Bar, Mount Vernon
- 71 Fuel Art and Expresso, Mount Vernon
- 72 Iron Leaf Press, Mount Vernon
- 73 Mount Vernon Commercial Historic District, Mount Vernon
- 74 Palisades Road Bed and Breakfast, Mount Vernon
- 75 Sleep Inn & Suites, Mount Vernon
- 76 Mount Vernon Motel, Mount Vernon
- 77 Casey's General Store, Lisbon
- 78 Lincoln Highway Interpretive Kiosk (1), Lisbon
- 79 Gwen's Restaurant, Lisbon
- 80 Whitey's Bar & Grill, Lisbon
- 81 Downtown, Lisbon
- **82** Central City Commercial Historic District, Central City





Subsection 6: Benton County

The Lincoln Highway travels through one town in Benton County: Belle Plaine

Archaeological, Natural, Recreational, and Scenic Intrinsic Qualities

Background

In 1886, it was discovered that Belle Plaine is underlaid by a water-bearing stratum and this fact ushered in an era of artesian well drilling. Private individual and business owners, often forming corporations, began sinking wells along the main streets, often at the corners of streets. This allowed for hot fountains up and down the Main Street. The average well was 225 feet deep and used an iron casing with a diameter of two or three inches and could produce 250 gallons per minute.

All went well until the residents in the south part of town, along Beech and Washington Streets, wanted to dig a well for fire protection. They struck water at 183 feet, using a two inch casing. The water shot 53 feet into the air and the casing would not stay in place. In 24 hours, the hole had become two feet wide and was growing. The strata of the hole was made up of these layers: top crust was silt, clay, and sand mixture for 20 to 25 feet; then a strata of sand (with a guicksand character) from 30 to 40 feet; after which a blue clay was found in the water stratum; and then layers of sand . The blue clay was permeated with pockets of gravel. The loose character of the material made it hard to control the flow of water as it had nothing to hold onto. The wash of water was constantly changing the characteristic of the hole. A civil engineer's measurements showed 8,500 gallons were produced in 24 hours. It was feared this "Jumbo" well would compromise the entire artesian well system. It took 14 months to harness it. This was once called the "Eighth Wonder of the World."

There are still several artesian wells in the area, with the

City of Belle Plaine owning one. The water is too hard to use in the water system.

It is also noted that several peat bogs were located in the county in the early years. As in all 99 counties, parts of the Benton County have been drained for row crops.

Benton County, Nature, and the Lincoln Highway

The Lincoln Highway has had a close relationship with the railroad and that is evident in Belle Plaine. The round-house and machine shop was laid out in 1860 and Belle Plaine became the terminus of the Clinton Division of the Chicago Northwestern. The railroad takes a southern direction after leaving Linn County and angles to Belle Plain. The Lincoln Highway travels across the southern tier of Benton until turning south again to Belle Plaine. Most of Benton County along the highway is a flat prairie.

Wildlife/Natural Areas

The Cedar River begins in Minnesota and enters Benton County in the northwest corner, then travels a southern route before turning eastward on a very crooked route. The Lincoln Highway does not intersect with this main river as the route is in the southern tier of the county.

The Lincoln Highway does cross the Prairie River, which then takes an almost 90 degree turn to the east and flows out of the county. The Iowa River flows just to the south of Belle Plaine, crossing at the corners of Benton, Tama, Iowa, and Poweshiek counties. Although this technically is not in Benton County, lands around it are in the 8500-acre Iowa River Corridor. Deer, turkey, pheasant, waterfowl, rabbit, squirrel find this three-quarters river bottom and one-quarter timber area as home. Hunting is allowed, in season.

Lakes and Ponds

The lake at Hannen Park is a 45 acre man-made lake,

the first built by the County Conservation in the state. Fish species in this lake include Bluegill, Channel Catfish, Crappie, Largemouth Bass, and Redear (41.863999, -92.1159837).

Other Locations of Note

- Hannen Park is 180 acres and has the first county con
 - servation-built (manmade) lake in the state. It offers camping, electricity, drinking water, picnicking, flush toilets, showers, hiking trails, swimming, 45-acre lake, fishing, boat rentals, boat ramp (electric motor only). Facilities for handicapped



Lake at Hannen Park

are available and a park ranger is in residence here (41.863999. -92.1159837).

- Atkins Roundhouse Area is 985 acres with an abandoned railroad roundhouse and turntable area. This is a Game Management Area and offers hunting and fishing. (41.9985145, -91.8428096).
- The Winegar Park Equestrian Trail, 503 22nd Ave., is along the Cedar River in the northern part of the county (42.2962298, -92.0570866).
- The Nature Center is at Rodgers Park, 5718 20th Ave., Vinton (the county seat in the northern tier of Benton County). It has miles of trails, an outdoor garden, bridges, waterside walkways, and indoor displays (42.1933586,-92.0901639).

Other Recreational Opportunities

- Belle Plaine Community Pool, 815 13th Ave., is open seasonally.
- Belle Plaine Country Club, 1911 13th Ave., opened in 1930 and is nine-hole course with 2,857 yards of golf, the longest tees for a par 36. The course rating is 0.0 and the slope rating is 110.
- Franklin Park Disc Golf, 815 13th Ave., Belle Plaine.
- Wildcat Bluff Disc Golf is a professional caliber course in Urbana (not on the Lincoln Highway) (42.191133, -91.884009).

Scenic Views

The views along the Lincoln Highway showcase the Iowa River Corridor and its expansive low prairies. To the north are the beginning of breathtaking hills and spectacular views.

Historical and Cultural Intrinsic Qualities

Buildings and Objects of Note

• Youngville Café, 2409 73rd St., is on the straight east/west portion of the Lincoln Highway, just after leaving Linn County and heading west. It is at the intersection of Highways 218 and 30 and has no other structures



Youngville Cafe

around it. It stands alone alongside the open road, but gives its address as Watkins, Iowa. At one time, it offered food and gas to the Lincoln Highway traveler. The building is on the National Register of Historic Places and today the café is run on limited days by volunteers (41.9638791,-92.0256353).

- The Belle Plaine Area Museum, 901 12th St., has many informative and interesting displays. Attached to the building is the Henry B. Tippie Annex and Auditorium. Mr. Tippie has his own collection of memorabilia on display and donated funds to build the auditorium and annex as a way to thank you to the community for his success as a businessman.
- Sankot's Garage, 807 13th St., is also on the National Register of Historic Places and was operated by Bill Sankot. His display of a working garage tells the tales of early motorists and the changes the auto repair business has seen over the years.
- Preston's Station, 400 IA21 (13th St.), is one of the most noted buildings in Belle Plaine from the Lincoln Highway era. George Preston moved his garage from 8th St. to the Lincoln Highway and the stickers that adorn it makes it stand out to the traveler. Today, his family is in the process of restoring it to its former glory. George Preston was on Johnny Carson's Tonight



Sankot Garage

Show several times. He utilized a 900 phone number in which people could call and listen to recordings of Lincoln Highway stories. He also wrote magazine articles for a country magazine.

- Due to the Lincoln Highway and the increase in travelers, Belle Plaine, according to 1909 advertisements, had 22 gas stations, all doing a prosperous business. Later, auto related businesses used stacked tires with planted corn at the top, upside down ads, and other unusual strategies to entice customers to their location.
- The Lincoln Café, 1214 8th Ave., was established in 1928 and in 2001 was recognized by Governor Terry Branstad and the Main Street Program as "Best of the Best." At one time, an iconic neon light with the name lit the front of the building,



but it proved too costly to maintain.

- The King Theater, 720 Main St., has been a mainstay in the community since 1930 and is complete with the large old style marquee out front and two-story vertical sign. The building is three stories with the upper two levels used for apartments.
- The Belle Plaine Main Street suffered a fire in 1894. It spread quickly in four directions burning five solid blocks. Eighty businesses were lost, causing \$500,000 in losses. Only \$200,000 was covered by insurance.
- Belle Plaine once had a cannery and the building is on the National Register of Historic Places.
- Another historic building houses the Maid-Rite business. It was moved to its current location some time ago.
- Carlos and Leona Tippie created the first motel-type inn in Iowa, called the Wayfarers Cottage Camp. They had seen the concept for tourist cabins while in California and thought it could work in Belle Plaine. They had nine single cabins, two double cabins and a community room. It was successful until 1937 when the bypass went through and they sold out. It is reported at least one cabin was taken to a farmer's field to serve as a ladies' washroom.
- Belle Plaine also has many murals on its downtown buildings, including one depicting the Lincoln Highway. To the north of town, where the Lincoln Highway route turns south to Belle Plaine, there is a large silver grain bin with a mural advertising Belle Plaine to entice the traveler to turn off of Highway 30 and onto the original Lincoln Highway and into Belle Plaine.



One of the many murals in Belle Plaine

Events

- National Train Days are held in May in Belle Plaine.
- A Fourth of July celebration is held in Belle Plaine.
- Jumbo Well Days is celebrated each September.

Cultural Groups

A variety of nationalities settled in the neighboring areas, German to the south in Amana Colonies, Czech to the east in Cedar Rapids, and the Meskwaki to the west near Tama. The influences of these cultures spilled over into Benton County.

The train brought entertainment to Belle Plaine in the form of traveling musicians, acting troupes, and the circus. Politicians traveled by train and made speeches from the last car. William Jennings Bryan stopped in Belle Plaine in 1896 and President William McKinley stopped in 1898 while thanking citizens for their support of the Spanish American War.

The train also brought undesirables of thieves, criminals, and "snake oil" salesmen, usually following the circus through town. Hobos became commonplace and if you offered food to one, they would mark your home for others to get a bite to eat too. Some regulars came through Belle Plaine like Scoop Shovel Scotty.

The Boxer Kingfish Levinsky, as well as other boxers, stopped at the Lincoln Café and had a photo op. The story tells us that they might have been in town for more colorful activities since this was during Prohibition.

Development of the LH in Benton County

At the dedication ceremony for the Lincoln Highway, it rained a lot and no one could get into Belle Plaine from out of town. The guest speaker arrived by train two hours late, delaying everyone until he arrived.

Colleges and Universities

Kirkwood Community College has a satellite school in Belle Plaine.

The town of Vinton, the county seat, is home to the Iowa Braille and Sight Saving School.

Famous People along the Lincoln Highway

- Mary Ingalls (1865-1928), student in Vinton at Iowa College for the Blind (now the Iowa Braille and Sightseeing School) in the 1880s. Vinton is often mentioned in connection with the writings of her sister, Laura Ingalls Wilder, author of Little House on the Prairie.
- Bing Miller (1894-1966), baseball player and coach for the Philadelphia Athletics. His walk-off hit won the final game of the 1929 World Series against the Chicago Cubs. He was born in Vinton.
- Adeline DeWalt Reynolds (1862-1961), actress who made her film debut at age 79 after an eventful life.
 She was born and raised near Vinton.



Bing Miller



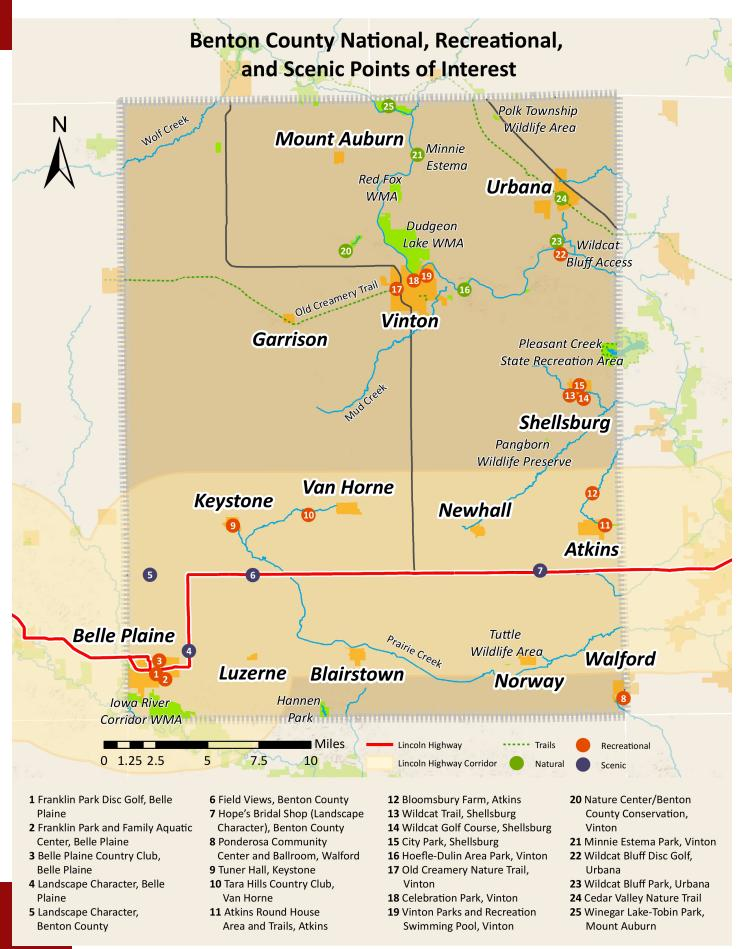
Adeline DeWalt Reynolds

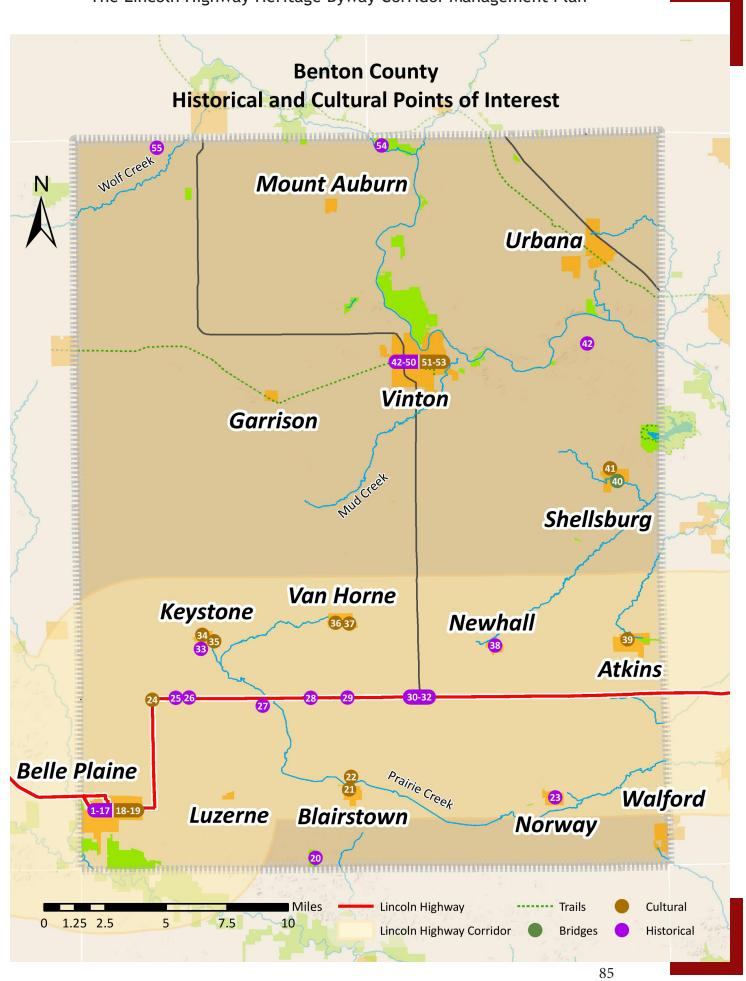


Mural in Belle Plaine

National Register of Historic Places

	1	i	
County	City	Name	Location
Benton	Belle Plane	Belle Plaine Main Street Historic Dis- trict	Roughly bounded by 7th & 9th Aves., 11th & 13th Sts.
Benton	Vinton	Benton County Courthouse	E. 4th St.
Benton	Vinton	Burlington, Cedar Rapids & Northern Passenger StationVin- ton	612 2nd Ave.
Benton	Vinton	Central Vin- ton Residen- tial Historic District	W. 6th Sts.
Benton	Belle Plaine	Herring Hotel	718 13th St.
Benton	Vinton	Iowa Canning Company Seed House Building	201 1st Ave.
Benton	Eagle Center	McQuilkin, James Greer, Round Barn	CR D56
Benton	Vinton	Ray, Frank G., House & Car- riage House	912 1st Ave.
Benton	Eagle Center	Round Barn, Bruce Town- ship Section 3	Off US 218
Benton	La Porte	Round Barn, Bruce Town- ship Section 6	W of US 218
Benton	Belle Plaine	Sankot Motor Company	807 13th St.
Benton	Shellsburg	Shellsburg Bridge	Pearl St. over Bear Cr.
Benton	Vinton	Upper Stone Schoolhouse	E. of Vinton
Benton	Vinton	Vinton Public Library	510 2nd Ave.
Benton	Watkins	Youngville Cafe	2409 73rd St.
Benton	Belle Plaine	Zalesky, Frank E. and Katie (Cherveny), House	802 9th Ave.



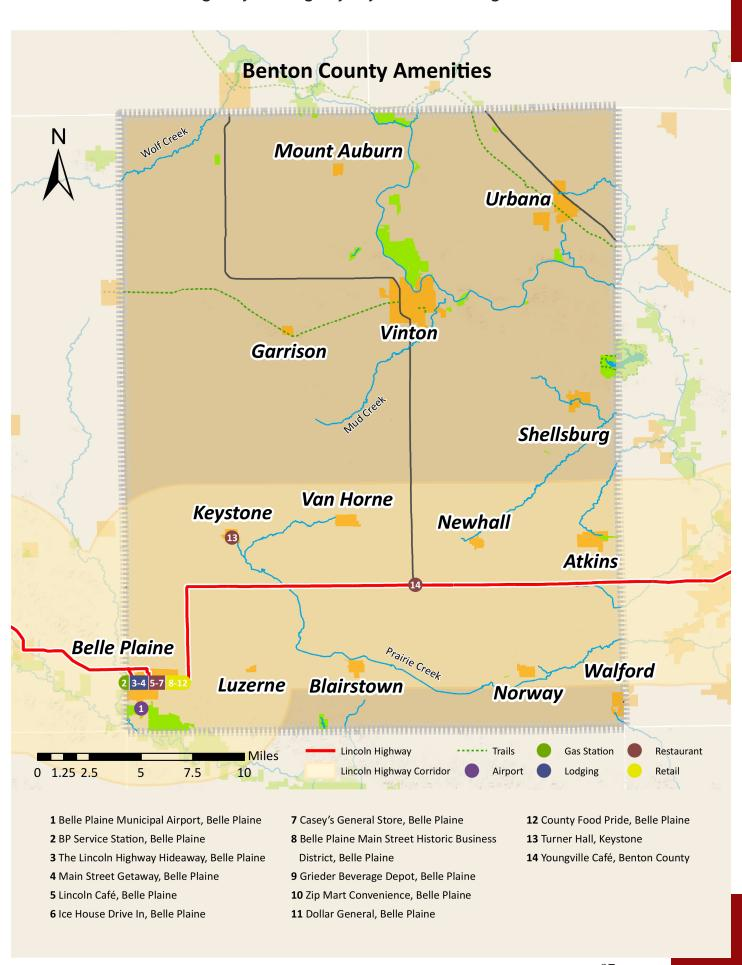




Benton County Historical and Cultural Points of Interest

- 1 George Preston's Station, Belle Plaine
- 2 George Preston's Cabins, Belle Plaine
- 3 Sankot's Garage, Belle Plaine
- **4** Pierce Lumber (Former Brick Factory), Belle Plaine
- 5 Tippie's Corner, Belle Plaine
- 6 Herring Hotel, Belle Plaine
- 7 Lincoln Café, Belle Plaine
- 8 Jumbo Well Marker, Belle Plaine
- 9 King Theatre, Belle Plaine
- **10** The Lincoln Highway Hideaway, Belle Plaine
- **11** Belle Plaine Community Development Corporation, Belle Plaine
- 12 Belle Plaine Area Museum, Belle Plaine
- **13** Belle Plaine Main Street Historic Business District, Belle Plaine
- **14** Frank E. and Katie (Cherveny) Zalesky House, Belle Plaine
- 15 Old Belle Plaine Train Depot, Belle Plaine
- 16 Oak Hill Cemetery, Belle Plaine
- 17 Belle Plaine City Hall, Belle Plaine
- **18** Kirkwood Community College Building (Former Carnegie Library), Belle Plaine
- **19** Belle Plaine Community Library, Belle Plaine
- **20** Hannen Park First Man-Made Lake in Iowa, Blairstown
- 21 Blairstown Public Library, Blairstown
- 22 Blairstown Demolition Derby, Blairstown
- 23 Iowa Baseball Museum of Norway, Norway
- 24 Mural, Benton County
- 25 Pingle's Station, Benton County
- 26 Canopy Gas Station, Benton County

- 27 Benton County Cemetery, Benton County
- 28 Cemetery US Route 30, Benton County
- 29 Hank's Kozy Korner, Benton County
- **30** Youngville Station Cabins, Benton County
- **31** Youngville Station, Benton County
- 32 Youngville Café, Benton County
- 33 Sindt Antique Museum, Keystone
- **34** Schroeder Public Library, Keystone
- 35 Iowa Cricket Farmer LLC, Keystone
- 36 Van Horne Public Library, Van Horne
- **37** Community Center, Van Horne
- 38 Old Public School Site, Newhall
- 39 Atkins Public Library, Atkins
- 40 Shellsburg Bridge, Shellsburg
- 41 Shellsburg Public Library, Shellsburg
- 42 Upper Stone Schoolhouse, Vinton
- 43 Benton County Courthouse, Vinton
- **44** Burlington, Cedar Rapids & Northern Passenger Station, Vinton
- **45** Central Vinton Residential Historic District, Vinton
- **46** Iowa Canning Company Seed House Building, Vinton
- **47** Frank G. Ray House & Carriage House, Vinton
- **48** Vinton Public Library (Carnegie Library), Vinton
- 49 Palace Theatre, Vinton
- 50 Horridge House, Vinton
- 51 Iowa Braille & Sight Svng School, Vinton
- 52 Corn Sculptures, Vinton
- **53** Murals, Vinton
- 54 Tobin's Cabin Area, Mount Auburn
- 55 Round Barn, Bruce Township





Subsection 7: Tama County

The Lincoln Highway travels through three communities in Tama County: Chelsea, Tama, and Montour.

Archaeological, Natural, Recreational, and Scenic Intrinsic Qualities

Background

The Sac and Fox were formerly two distinct nations near the St. Lawrence River and moved around due to conflicts. In 1803, as the Black Hawk Wars ended and as settlers entered Iowa, the Meskwaki came too. The U.S. Government saw them as one people and through treaties over the years, the Sac and Fox ceded away their land and property and became known as the Meskwaki. In 1845, by Federal Mandate, they were removed to Kansas to a reservation. Some Indians stayed in Tama County and other residents hid them from the authorities. Three hundred and seventeen Meskwaki returned from Kansas as they wished to live in Iowa, not in Kansas on a reservation. Citizens in the Tama County were asked by the State of Iowa legislature to vote, allowing the Meskwaki stay and purchase their own land. They bought 80 acres along the Iowa River in Tama County. Today, they own 7,779 acres in Tama and Palo Alto County and are their own sovereign nation and settlement.

The first European settlers from the East came on two distinct paths to Tama County. Settlers following the path from the south came from Davenport and Muscatine and those on the path to the north came from Dubuque. The Southern route settlers came to Tama County later and sometimes settled further west.

Tama County's county seat was formed in 1843. The Cedar Rapids and Missouri River Railroad (now the Chicago and Northwestern) built 2 ½ miles away and placed a depot at the Iowa River. Tama City (first called luka) was built around the depot. Tama City later changed its name to just "Tama." The City of Toledo raised money to build a

three-mile branch to bring the railroad to them, as they feared Toledo might lose its county seat status. In 1872, the first "Iron Horse" rolled into Toledo. The two towns today are connected due to growth.

A roundhouse was located in Tama in the southeastern section near 3rd St., but it has since been removed and a large grain elevator is situated there today. Trains no longer stop in Tama, but whiz through as they do in most lowa communities.

Tama County, Nature, and the Lincoln Highway

Paths created by the Meskwaki and early settlers followed the hills and the Iowa River. The original Lincoln Highway skirted around the many hills in the area and traveled in the low land near the Iowa River. The residents lovingly call the hills to the north the "Bohemian Alps." Many Czechs settled in this area, finding it similar to their homeland.

The current route of the Lincoln Highway leaves Belle Plaine to the east at the Benton County line and travels westward to the town of Chelsea. Chelsea has experienced flooding from the Otter Creek and Iowa River. In the floods of 1993, the town council voted to move as much as they could to higher ground, but residents did not want to relocate out of the floodplain. In 2008, the town experienced flooding again, not as severe, but still with six feet of water in the lowest point and many homes with water in the basements. Many residents still have not moved out of the floodplain.

The Lincoln Highway travels on into Tama and west towards the Meskwaki Settlement. Tama County is similar to many other counties, with tractor and other slow-moving agricultural equipment often found on the highways as they head to fields or to the grain elevators.

US Highway #30 was rerouted to the north of Tama and now travels through Toledo. The Iowa DOT created a Busi-

ness #30 which will take a traveler along the east side of Tama, but not through the town.

Even the American White Pelican follows their own path from southern Minnesota to Tama and the Iowa River. They have been tracked to then fly west to the Missouri River before heading south through Nebraska and Kansas. This is a different flight pattern than the one that travels to the west into Boone County and westward.

Wildlife/Natural Area

- The Otter Creek Marsh is 3,400 acres managed by the DNR. It is half marsh, quarter river bottom, and a quarter timber. The semi-open marsh is home for waterfowl, pheasant, rabbit, and deer. Hunting is allowed, but restricted in areas. The waterfowl refuge is closed to trespassing in the fall. An observation deck and mounted binoculars offer a visitor spectacular views of the marsh, vegetation, birds, and other creatures that call this area home (41.938481,-92.449489).
- The Iowa River Corridor is 10,000 acres of one-quarter timber, three-quarters river bottom and is home to deer, turkey, pheasant, waterfowl, rabbit, and squirrel. Hunting is allowed in season. It runs from Otter Creek marsh to Marengo and is member of the Bird Conservation Area program (41.960682,-92.447427).
- Mericle Woods State Preserve is 132 acres of mature oak forest (42.027979,-92.615553).
- Lohberger Memorial Park is five acres of wildlife refuge (42.0335257,-92.6404222).

Lakes/Ponds

Cherry Lake is a man-made lake and named after Herbert Cherry, who owned and operated the paper mill that used water from the lake for production purposes. Today, part of the South Tama Trail circles the lake and offers biking and hiking opportunities (41.9613102,-92.5955898).

Other Locations of Note

- Columbia Wildlife Area, 2171 370th St., 160 acres with hiking trails, lake fishing (one-acre lake), and hunting (41.9573001,-92.5766752).
- Dufus Landing, 2711 360th St., near Chelsea, one acre with stream fishing and a concrete ramp (41.9058072, -92.5442293).
- Iowa River Natural Wildlife Area, near Chelsea, 100 acres with stream fishing and hunting (41.920860, -92.428413).
- Izaak Walton Tract Rec Area, north of Toledo, 17 acres for archery and has a shooting range (42.0027685, -92.616861).
- Longpointe Landing, 3469 P Ave., one acre with stream fishing and a concrete ramp (41.94965,-92.4970725).
- · Manatt's Landing, 1974 340th St., seven acres with

- stream fishing and a concrete ramp (41.9468248, -92.6252502).
- McCoy Landing, 2970 C Ave., three acres with stream fishing and a concrete ramp (42.0069135, -92.7318642).
- Salt Creek Wildlife Area, 114 acres managed by the DNR. Timber home to deer, squirrel, rabbit, turkey. Hunting allowed (41.979874,-92.392912).
- West Salt Creek Wildlife Area, 80 acres managed by the DNR. Upland home for pheasant and rabbits. Hunting allowed.

Other Recreational Opportunities

ATV Park, Highway 63, south of Tama (41.9573001, -92.5766752).

Tama-Toledo Aquatic Center, 1301 S. Broadway, has a zero depth entry, water slides, and active water features.

Tama-Toledo Country Club, 806 W. 13th St, Tama is a nine-hole semi-private course with a par 35, length of 3,042 yards, slope 121, and a rating of 34.6.

Venture Lanes, 1411 E. 5th St., is a bowling alley in Tama.

Meskwaki Bingo, Casino, Hotel, Hwy 30 West, Tama.

Scenic Views

The road leading out of Belle Plaine, through Chelsea, and on into Tama, is very scenic with wide expanses of the river bottom area and marshes. Another area that is very scenic is further west, along the south side of the Meskwaki Settlement. The area is undisturbed for the most part and wildlife is abundant along the winding lowa River.



King Tower



The Tama County Museum is on the National Register of Historic Places

Historical and Cultural Intrinsic Qualities

Buildings and Objects of Note

- The most iconic feature in Tama is the 1915 Lincoln Highway Bridge on E. 5th St. The words "Lincoln Highway" are spelled out in the concrete side panels. It is a favorite photo op for the Lincoln Highway traveler. Nearby is the Lincoln Highway Bridge Park with a memorial plaque honoring Abe Lincoln, a garden, and soon-to-be butterfly garden (41.9635673, -92.776296).
- King Tower, 1701 E. 5th St., is located just down the Lincoln Highway from the Bridge. Only one tourist cabin remains from the complex. Residents are working to move it to the Lincoln Highway Bridge Park to be used as a Tourist Information Center. The King Tower restaurant recently underwent renovations. The iconic neon light of the head of an Indian Chief in full headdress is still attached outside the building, but it does not light up.
- Meskwaki Tribal Museum is located on tribal land near the casino and hotel. Information and artifacts from early tribal life through the present day are on display. Classes, such as sewing and beading, are offered to pass down skills to the newer generations.
- The Stone House is located on the Meskwaki Pow-Wow grounds and was built in 1941 by the Civilian Conservation Corps (CCC) Indian Labor Division. The intention, perhaps, was to use it as a gas station, for food sales, souvenir stand, or a combination of those purposes. It was to utilize the traffic from the Lincoln Highway, but sales were sporadic. When the Lincoln Highway re-routed to the north in 1955, the building became a sort of gathering place for the Meskwaki community. Tribal members preferred the "Cave" site as a social hub instead, near the intersection of Meskwaki Road and Battleground Road and the Stone House fell into disrepair and in the 1970s, a VISTA group did some repairs on the building. The building never had a full use as the center of the community shifted north. To-

- day, the shell of it stands as a testament to the tribe's persistence to make a living without moving away from the Meskwaki Settlement. It is similar to many other CCC projects across the state, but is the only CCC structure made by hands of the tribe on their own land.
- Tama Paper Company, 117 Siegel St., began in 1878 and drew its water for production from the lowa River. Herbert Cherry was born in 1877 and worked for his father at the Cherry Company in Cedar Rapids. When the company bought the Tama Paper Company in 1914, he moved to Tama to oversee the operations. This paper mill merged with seven other area paper mills and became known as Central Paper Products. Today, the same paper mill has been in Tama since 1878 and operates as Carauster.
- Cherry Mansion, 1412 State St., was built in 1903. By 1949, it was worth more than \$1 million, with its sixhole golf course, heart-shaped garden, reflecting pool, outdoor fireplace with two built-in ovens, and private landing strip. Herbert Cherry, a prominent Midwest industrialist, died in 1949. In the 1950s and 60s, his widow, Louise "Grandma" Cherry, held grand Halloween parties with hot dogs, punch, and individually decorated cookies (no two looking the same). Kids were led through the house to the dining room in the back of the house where Grandma Cherry would sit in a sparkling gown and large hat from her vast collection. After the child would announce his/her name, Mrs. Cherry would hand the child their individual work-of-art cookie.
- The Wieting Theatre is located at 101 S. Church in Toledo. Built in 1912, the theatre eventually fell on hard times and in 1960, concerned citizens became aware it would lose the trust fund it had operated under if not re-opened. The town rallied and volunteers helped clean, repair, and paint the building. In the summer of 1960, the Wall Street Journal featured the Wieting Theatre as a movie house that had made a comeback. It operates yet today.
- Tama County Museum, 200 N. Broadway, Toledo, is in a former county jail with three floors of Indian artifact displays, 1880s log cabin area, and many other historical items. The building is on the National Register of Historic Places.
- The Tama County Courthouse, 100 W. High St., Toledo, was built in 1866 and is also on the National Register of Historic Places. The clock on the front of the building is 95 percent original and the internal workings of the clock may be viewed on the second floor of the courthouse, under glass.
- The Hope Fire Company Engine House, 109 S. Broadway, served Toledo 1867-1989 and is on the National Register of Historic Places.
- The Haven One-Room Schoolhouse is located south and east of Tama, near the community of Haven and is located next to the Haven Community Center. It

was closed in 1968 and then in 2008, it was used for two weeks when the City of Chelsea flooded. Desks were still mounted to the floor and the chalkboard and playground were used for students (41.8916023, -92.4771665).

- Lincoln Land Grant Marker is located about five miles north of Toledo and a few miles to the west at T55 and 260th St. (42.066153,-92.629573). A brass plaque reads "Abe Lincoln served in the 4th Illinois Volunteer Infantry during the Black Hawk War in 1832. For his services, he was granted land warrants in lowa. One of these was a 40-acre tract in Tama County, issued to him on April 16, 1852." The land later transferred to his son, Robert Todd Lincoln, who sold the land. Location is in Howard Township. Legal description is NW ¼ of SW ¼ Sec 20 T.84 R.15 West.
- In Chelsea, the original steel bridge of the Lincoln Highway was replaced in 1928-29 with the Otter Creek Bridge. That bridge was replaced again in 2007, but local citizens encouraged the preservation of the lamp posts, which graced the old bridge railings. They were then added to the new bridge.
- The Periwinkle Bed and Breakfast in Chelsea holds
 - murder mystery dinners and is often the location for antique and car shows.
- Rube's Steakhouse in Montour has a "grill your own" concept and offers large cuts of meat to choose from. It is



Periwinkle Bed and Breakfast

- an anchor for Montour's downtown.
- The Tama County Pioneer Cemetery Association won an award in 2010 for their outstanding work in restoring, maintaining, and educating the public about their 28 pioneer cemeteries located across the county. Maps of the 28 locations are available at the Tama County Museum.

Cultural Groups

The Meskwaki have been in Tama County for over 140 years and are the only Indian Tribe to live directly along the Lincoln Highway. As more land was required by the two railroads and two major roads (Lincoln Highway and new US #30), the Meskwaki bought more land to be able to sustain their residents. As the Highway shifted north, the tribe opened up a truck stop to provide services for travelers. The Meskwaki Nation is the largest employer in the county with their casino, hotel, and convention center at 349 Meskwaki Rd. The Meskwaki would like to elevate their story to the Lincoln Highway traveler.



The Meskwaki Pow-Wow is held each August

In the 1830s, nearby Czech and German citizens learned some Meskwaki language, and vice versa. These Czech communities were built to the north of Tama in the "Bohemian Alps." The Czech influence is still very strong as local cafes, businesses, and social gatherings often offer their specialty-kolaches, a jelly-filled pastry, to visitors.

Germans settled south in the Amana Colonies, but their influence is also seen in Tama County.

Tama, being a railroad town, was rowdy and hid out many bad people in the early part of the 20th Century. It was given the name "Little Chicago."

Development along the Lincoln Highway

Tama's portion of the Lincoln Highway to the east of town was built by going around the hills and in through the lowa River Valley. When Highway 30 was improved in the 1950s, the new road went in a straight line, but caused it to go up and down the many hills. The Lincoln Highway remains in the river valley, but current DOT plans will change it forever.

On June 2, 1920, Henry Ostermann, the field secretary of the Lincoln Highway, died on his 21st trip on the Lincoln Highway. He had been staying with friends in Tama and was headed to Marshalltown to conduct business with the highway's district consul. At 4:00 am, just six miles east

of Tama near the town of Montour, he hit soft earth along the edge of the grade, lost controll, skidded 200 feet, rolled twice, and was killed instantly. Today, there is a marker at this site near Montour.

Wineries and Breweries

• John Ernest Vineyard and Winery, 329 N Ave., Tama.

Events

- Lincoln Highway Bridge Festival held every May in the Lincoln Highway Bridge Park and downtown area.
- Meskwaki Pow-Wow is held early August at the Pow-Wow grounds with dancing and ceremonies. A variety of food is sold, including Indian Fry Bread.
- Double D Rodeo is usually held in August at the Double D Arena.
- Lincoln Highway BuyWay Yard Sale is held in August in various locations around Tama, including the Lincoln Highway Bridge Park.

Colleges and Universities

There is no university or college in Tama County.

Famous People along the Lincoln Highway

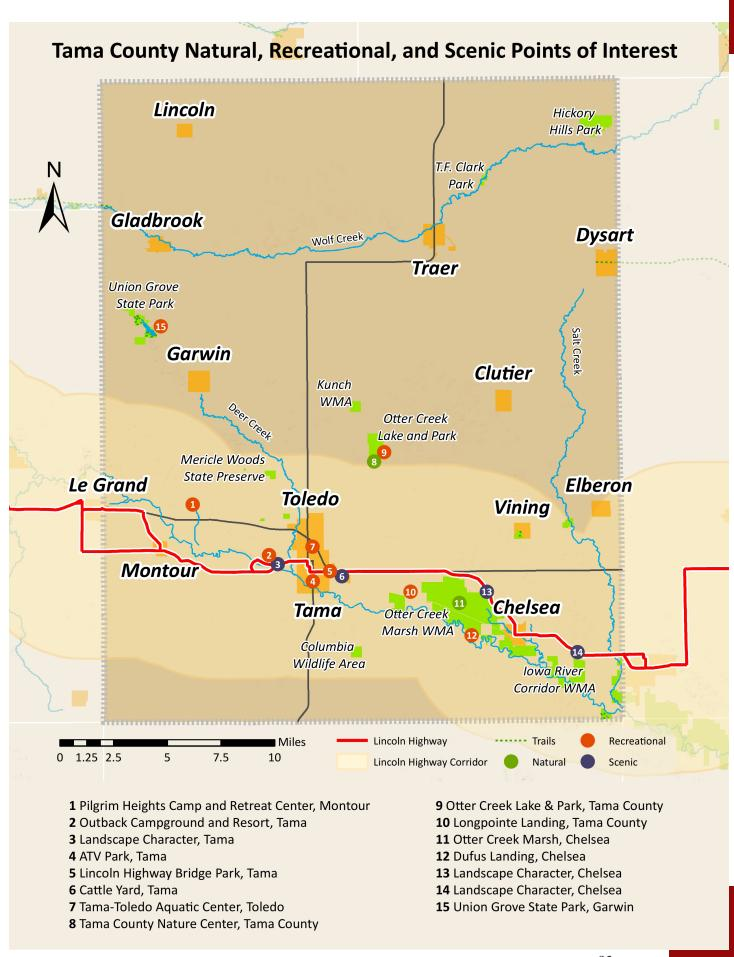
- Outlaw Kid Curry (Harvey Logan) was born in Tama County in 1867 and was a member of Butch Cassidy's "Wild Bunch." He was one of the most feared killers in the West. On June 8, 1904, he and other outlaws were trapped in a box canyon near Parachute, Co. Logan was shot in the shoulder and rather than giving up, he committed suicide by shooting himself in the left temple.
- Leonard "King" Cole, born in Toledo in 1886, was baseball player who won 21 games for the Chicago Cubs in 1910.

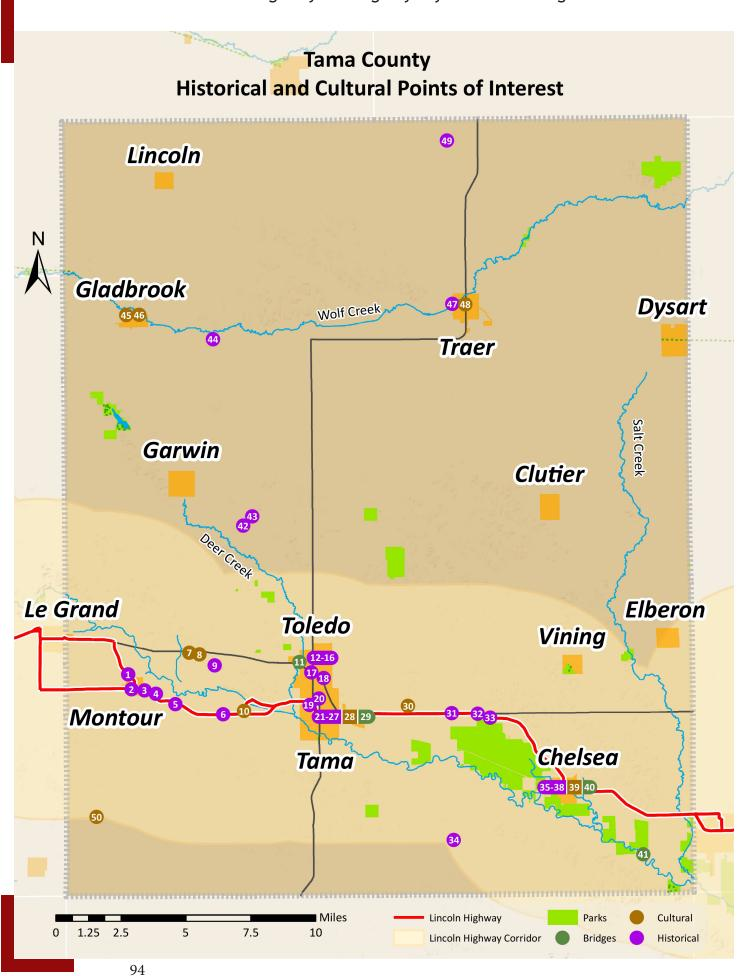


The King Tower Cafe in Tama

National Register of Historic Places

h	ı		1
County	City	Name	Location
Tama	Chelsea	Chambers Ford Bridge	385th St. over lowa R.
Tama	Gladbrook	Conant's Cab- in and Park	IA 96, 3 mi. E. of Gladbrook
Tama	Toledo	Hope Fire Company En- gine House	109 S. Broad- way
Tama	Le Grand	Le Grand Bridge	Abbot Ave. over Iowa R.
Tama	Tama	Lincoln High- way Bridge	E. 5th St.
Tama	Buckingham	Round Barn, Buckingham Township	Off US 63
Tama	Traer	Star-Clip- per-Canfield Building and Winding Stair- way	534 2nd St.
Tama	Toledo	Tama County Courthouse	State St.
Tama	Toledo	Tama County Jail	Broadway and State Sts.
Tama	Toledo	Wieting The- ater	101 S. Church St.
Tama	Traer	Young, John W., Round Barn	Off US 63

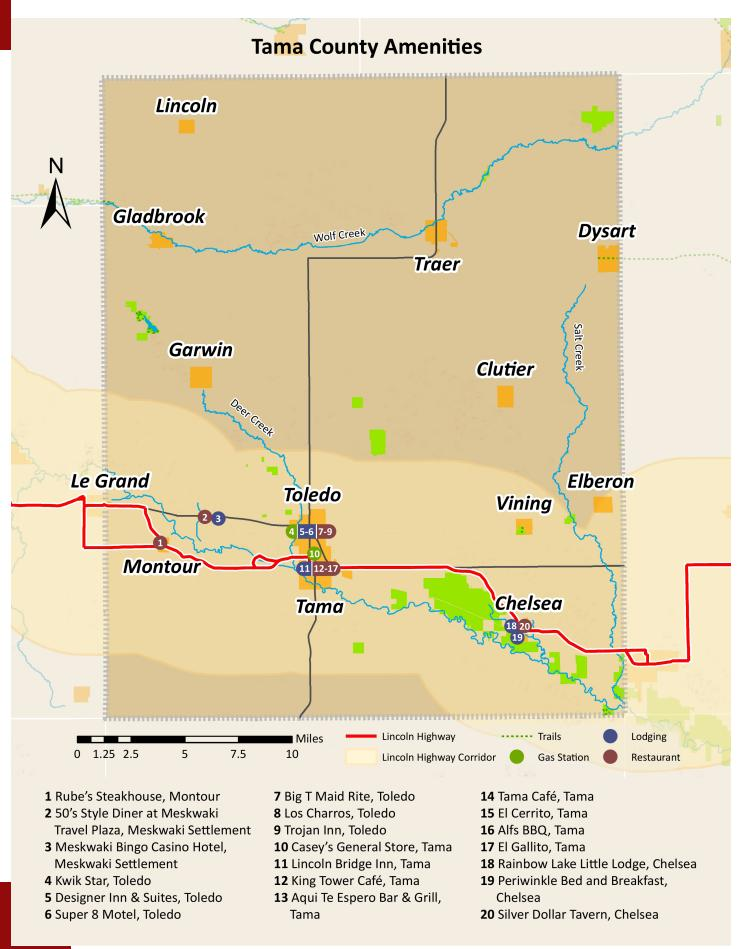




Tama County Historical and Cultural Points of Interest

- 1 Montour West Entry, Montour
- 2 Canopy Gas Station, Montour
- 3 Replica Burma Shave Signs, Montour
- 4 Montour East Entry, Montour
- 5 Osterman's Curve, Montour
- **6** Stone Civilian Conservation Corps (CCC) Building, Montour
- **7** 50's Style Diner at Meskwaki Travel Plaza, Meskwaki Settlement
- 8 Meskwaki Bingo Casino Hotel, Meskwaki Settlement
- **9** Meskwaki Tribal Museum, Meskwaki Settlement
- **10** Meskwaki Powwow Grounds, Meskwaki Settlement
- 11 Toledo Bridge, Toledo
- **12** Hope First Company Engine House, Toledo
- **13** Tama County Historical Museum and Library, Toledo
- 14 Tama County Courthouse, Toledo
- 15 Wieting Theatre, Toledo
- 16 Tama County Museum, Toledo
- 17 Big T Maid Rite, Toledo
- 18 Twin Town Motel, Toledo
- 19 Lincoln Highway Markers, Tama
- 20 Cherry Mansion, Tama
- **21** Concrete Lincoln Highway Marker, Tama
- 22 Canopy Gas Station, Tama
- 23 Canopy Gas Station, Tama
- 24 Auto Garage, Tama
- 25 King Tower Café, Tama
- **26** King Tower Cabin, Tama

- 27 Tama Paper Company, Tama
- 28 Tama Ballroom, Tama
- **29** 1915 Lincoln Highway Bridge, Tama
- **30** John Ernest Vineyard and Winery, Tama County
- **31** Indian Head Sculpture, Tama County
- **32** Old Highway Road Grader, Tama County
- 33 Country School, Tama County
- **34** Haven One-Room Schoolhouse, Haven
- 35 Blazek's, Chelsea
- 36 Auto Garage, Chelsea
- **37** Concrete Lincoln Highway Marker, Chelsea
- 38 S. Dvorak Motor Co., Chelsea
- **39** Periwinkle Bed and Breakfast, Chelsea
- 40 Bridge, Chelsea
- **41** Chambers Ford Bridge, Belle Plaine
- 42 Lincoln Land Grant, Garwin
- 43 Lincoln Land Grant Marker, Garwin
- 44 Conant's Cabin and Park, Gladbrook
- **45** Gladbrook Movie Theater, Gladbrook
- **46** Matchstick Marvels Tourist Center, Gladbrook
- 47 John W. Young Round Barn, Traer
- **48** Traer Salt and Pepper Shaker Gallery, Traer
- 49 Round Barn, Buckingham Township
- 50 Lighthouse Opry Barn Dance, Gilman





Subsection 8: Marshall County

The Lincoln Highway travels through four towns in Marshall County: LeGrand, Marshalltown, Lamoille, and State Center.

Archaeological, Natural, Recreational, and Scenic Intrinsic Qualities

Background

Marshall County is the home to many quarries. In fact, one un-incorporated town is named just that—Quarry. Many of the quarries have been abandoned like Devil's Anvil and Three Bridges, but one continues on today, the LeGrand Quarry.

The LeGrand Quarry, 2238 Zeller Ave., is the oldest quarry in Iowa and produced crushed stone for road and railway ballast, agricultural lime and building stone for the Old Iowa State Historical Building and the Marshall County Courthouse. The limestone is of the Kinderhook stage. The quarry's most significant product, however, is the small flower-like animals, crinoids, that are preserved in the rock. A small "nest" of crinoid fossils was found in 1874 at the LeGrand Quarry. Then in 1931, blasting exposed a cluster of ancient starfish. Burnice Beane, a nearby farmer, saved block of stone that was over 600 pounds and within it, he uncovered 183 starfish and a number of other specimens. He has shared his collection with museums all over the world. The largest slabs are at the Smithsonian, the State Historical Society in Des Moines, and the Marshall County Historical Society's Museum in Marshalltown.

Iowa was once covered by an ocean, forming the fossils found in Marshall County. Today, the Iowa River enters the county from the north traveling southeasterly through the town of Marshalltown, past Quarry, and then past LeGrand where it exits the county.

The Iowa River area was a popular area for Native Americans and many artifacts have been found. The Marshall

County Historical Society Museum has a large collection of arrowheads, parts of bowls, ax heads, and stone tools. The most unique items are mittens made from dog hair and a necklace made from antelope hoof that once belonged to the niece of Sitting Bull.

Marshall County, Nature, and the Lincoln Highway

Marshall County is similar to other Central Iowa counties in that "muddy" was the description of the early Lincoln Highway. There is a famous picture of Henry B. Joy, president of the Packard Company, getting stuck in the mud near LaMoille when taking his inaugural trip across the Lincoln Highway (which he helped to develop).

The Marengo to Fort Dodge stagecoach road that travels on the east side of Shady Oaks became part of the Lincoln Highway and in 1925, the Lincoln Highway was paved past Shady Oaks. Two years later it became known as Highway 30.

Over the years as roads and bridges improved, the Lincoln Highway shifted the route and State Center has had four different alignments.

Roads were not the only modes of transportation making changes over the years. At one time, Marshalltown had seven railroad lines. The four larger were the Cedar Rapids and Missouri, Iowa Central, Chicago Northwestern, and the Union Pacific. Today, only the Union Pacific has an office in town.

Business and Agriculture in Marshall County

In the 1870s, Marshall County operated one of the first canneries in Iowa. Corn was the main product that was canned. Workers spent long hours in the short harvest season cleaning and packing the corn. Most workers were women and children who welcomed small wages despite the hard work and could aid their struggling household budgets. The first cannery is now the home to Iowa Choice

Harvest where apples, sweet corn, aronia berries, and carrots are processed for local markets.

Wildlife/Natural Areas

There are many areas to observe and enjoy wildlife in Marshall County. Bald eagles are a common sight here.

- Alliant Energy's Sutherland Generating Station, 3001
 East Main St. Rd., is in the floodplain of the Iowa River.
 Its goal to establish an emerging wetland that complements the prairie forested wetlands that occur naturally in floodplains was begun with the planting of 100 Red and White Oak trees in 2009. Grasses and a walking trail have been added.
- The Grimes Farm and Conservation Center, 2349 233rd
 St., is 160 acres of forest, wetlands, and prairie with
 - an observation deck. It has a Nature Center built in 1993 and trails added in 1998. The American Discovery Trail linking the Atlantic and Pacific Coasts by bike trail will go through this farm. Leonard and Mil-



Observation Tower, Grimes Farm and Conservation Center

dred Grimes purchased the land in 1964 and began restoring the land using conservation practices and sustainable farming. They donated the land to the Marshall County Conservation and Iowa Heritage Foundation in 1991 (42.022023,-92.9691211).

- Green Castle Prairie Recreation Area, 2891 Green Castle Rd., is 116 acres with a 16-acre lake and has natural prairie with evergreen and hardwood trees. There are small fens—a rare, spring fed type of wetland and saturated soil. Over 200 plant species are found in the fens. Green Castle is good for canoeing and kayaking (41.927504.-92.8614511).
- The lowa River Rail Trail Corridor was created after the abandonment of the Chicago Northwestern Rail line. In 1868, the rail line created to move coal out of Eldora was extended to the south to Marshalltown. It underwent many reorganizations and name changes before becoming part of the C&NW line. In 2012, the final train made its way down the tracks. By 2013, work had been done to create the biking and hiking trail from Eldora to Marshalltown.
- Linn Creek Recreational Trail, trailhead at Grimes Farm, 233rd St., runs through Marshalltown near Linn Creek and the Iowa River (42.022435,-92.971366).
 - Marietta Sand Prairie Preserve started with 17 acres in 1984 and added 212 acres in 2006. The sand prairie remnant is the rarest prairie type with only a few acres

- of it in Iowa's 35 million acres. There is an interpretive trail (42.0987014, -93.0385286).
- The Marshalltown Public Li-105 W. brary, Boone St., has "green" gone with its 90 175watt panels connected to three 6,000-watt SMA Sunny Boy inverters that produce 6 percent of the library's



Marietta Sand Prairie Preserve

- energy needs. At the time it was built, it was the largest photovoltaic array in the state of Iowa. The building is LEED certified to the Gold Level and was the first LEED certified library in Iowa. The "South Meadow" is a reconstruction of a prairie and includes these native species: Coneflower, False Indigo, Black Eyed Susan, and Little Bluestem.
- Three Bridges County Park is 13 acres of bottomland timber with limestone bluffs and was the former site of the Three Bridges Quarry, the first quarry in Marshall County. The park offers camping, picnicking, hiking trails, stream fishing, boat ramp and the 1885 Quarry Bridge that is listed on the National Register of Historic Places. There are facilities for handicapped (Subject to flooding)(42.03510,-92.806717).
- Shady Oaks Campground, 2370 Shady Oaks Rd., was built in 1850 and is the oldest private campground in lowa. It was first called Rock Valley. On the property are a restored Lincoln Highway-era cabin (built in 1925), RV parking, tent sites, shower and bathrooms. A Big Treehouse with 12 levels was added in 1983. It is 55 feet high and over 5,000 square feet of floor space. The stand of trees on the campground contains some of the oldest trees in lowa (42.0116554,-92.8557209).

Lakes, Rivers, and Ponds

The Iowa River runs through Marshalltown.

Green Castle Lake is in the southwest corner of the county (41.927504,-92.8636398).

Other Locations of Note

- Bear Grove Forest Management Area 23 acres with hiking trails and is open for hunting (42.0298153, -93.101406).
- Furrow Access, 2991 Main Street Rd., six acres

- with stream fishing and boat access (42.0489179, -92.9844122).
- Mag Holland, 2283 Zeller Av.e, 80 acres with stream fishing, snowmobiling, and hunting (42.024282, -92.7865385).
- Marshall County Conservation Board Headquarters, 2349 233rd St., two acres with picnicking space.
- Nicholson-Ford Access, 2814 E. Marion St., inside the Nicholson-Ford OHV Park, 78 acres managed by the DNR. Hunting and fishing with Iowa River access (42.35832,-92.525052).
- North Center Street Park, five acres with stream fishing and canoe access (42.0602495,-92.9205906).
- Riverview Park, 402 Woodland, 128 acres with camping, fishing, cross-country skiing, picnicking, boat ramp, electricity, drinking water and restrooms.
- Sand Lake Recreation Area, 2901 Main Street Rd. (42.0493499,-92.8660013).
- The Wehrman Prairie Preserve, 3297 Lafayette Ave., Van Cleve, is one-acre with prairie flowers and is a historic site of an early schoolhouse. This is a good location for birding, watching wildlife and photography (41.8782112,-93.0213163).
- The Wickersham Forest Management, (West) 2563 Starry Grove Rd., 12 acres with opportunities for hiking (41.9793214,-93.0697217), (East) on Marsh Ave.-five acres open for hiking (41.9793214,-93.0697217).

Other Recreational Opportunities

- American Legion Golf Course, 1301 S. 6th St., is an 18-hole course.
- Ball Diamonds are located at 1002 S. 12th St. (Marshalltown Little League Park) and at 6th St. (Softball Diamonds).
- Collision Par 3 Golf Course at 1731 Taylor Ave. is an 18-hole, par 54 course that opened in 1965.
- Elmwood Country Club was opened in 1921 and is a private 18-hole, par 70 course at 1734 Country Club Lane.
- Harvester Golf Course at 833 Foster Dr., near Rhodes, sits on 800-acres with a restaurant, golf shop, instructions, and natural landscape features (41.8769213, -93.2132044).
- Lincoln Valley Golf Course and Clubhouse is an 18-hole, par 72 golf course at 1538 235th St., State Center.
- Marshalltown Family Aquatic Center, 212 Washington St., has a lazy river and slides.
- The Marshalltown Skate Park, 901 S. 6th St., is the site for the annual Skate Park Fest in June. Skaters will find half pipe, quarter pipe, and grindrails and can skate unsupervised, at their own risk.
- Marshalltown Speedway, E. Olive St. and S. 12th Ave., on the Central Iowa Fairgrounds.
- Riverview Park, 402 Woodland St., north of town, offers camping and buildings to rent (community building, reunion hall, and a log cabin). It also has tennis courts.
 At the east end, there is a 4.5 acre, grassy, fenced-in

- dog park for offleash fun. There is a separate area for smaller dogs.
- Riverview Disc Golf Course, 402 Woodland St., north of town at the Riverview Park, is an 18-hole championship cali-



Marshalltown Skate Park

- ber disc golf course managed by the City of Marshalltown.
- Wandering Creek Golf Course, 2436 233rd St. (42.0177181,-92.9529266).
- YMCA/YWCA, 108 Washington St., offers an indoor pool, game room, and offers many programs from day camps for children to Active Older Adults classes.

Scenic Views

The open farmland with its undulating waves of row crops is very picturesque as the traveler drives from town to town and along the Iowa River valley. Some residents even find the JB Swift Meatpacking Plant at 402 N. 10th St. in Marshalltown to be "scenic" as its many lights decorate the night sky.

Historical and Cultural Intrinsic Qualities

Buildings and Objects of Note

- A statue of Henry Anson, founder of Marshalltown, is at the corner of Main and Center St. It contains a time capsule.
- The Elks Club placed a statute of an elk in the Riverside Cemetery, 611 N. Center St. The county has over 35 cemeteries, many of them with early pioneers. Riverside appears to be the largest cemetery in the county.
- The Fisher Community Center at 709 S. Center St. was named for J. William Fisher, a Marshalltown industrialist. His company, started in 1880, is now known as Fisher Controls International and operated worldwide. The Center houses the Fisher Art Gallery, Chamber of Commerce, and Community Nursing Services. There are several bronze sculptures on the grounds, with the signature piece being Christian Petersen's final work "Dedication to the Future." After the sculpture near the pond was installed, a resident called the police thinking the sculpture was one person throwing another person into the pond.
- Historic Barns may be found throughout Marshall County and twice the Iowa Barn Foundation has centered their annual tours in Marshall County. Three featured barns were the Womack Barn, 2196 Lincoln



Highway (42.0074818,-92.9885316); Powers Barn, 2396 238th (42.0105097,-92.9622978) and Highland Acres Rd.; and Jackson Barn, 2383 Marshalltown Blvd. (42.0323679,-92.9688871).

• Iowa Veteran's Home at 1301 Summit St. is home to

565+ residents. Six main nursing care buildings and one residential building sit on 150 acres.

The Marshall County Courthouse at 1 E. Main St. was built in 1884 and is of the Italian Renaissance style. "LeGrand white marble," a type limestone from the LeGrand Quarry was used to build it.



The Marshall County Courthouse features an original Lincoln Highway marker

- The Marshall Coun
 - ty Historical Society has four properties.
 - Marshall County Historical Society Museum is at 202 E Church and has many permanent displays of Indian artifacts, crinoid fossils, and early life in Marshall County.
 - Glick-Sower Historical Homestead, 201 E. State St., is a pre-civil war home with period furnishings. It is on the National Register of Historic Places.
 - Taylor #4 Country School, 60 N. 2nd, is a one-room schoolhouse built in 1913.
 - Edel Blacksmith Shop, 214 1st St., Haverhill, is to the south of the Lincoln Highway. The State Historical Society owns it, but the Marshall County Historical Society staffs the tours. The shop is listed on the National Register of Historic Places. In 1883 Mr. Edel, a German immigrant, opened the shop to repair implements and shoe horses. He died in 1940 and the shop has remained intact.
- The Marshalltown Public Library was established in 1898. Andrew Carnegie donated money to create a new library at 105 W. Boone St. The Leise Addition was added in 1975 and the current building built in 2008.
- Mormon Ridge Log Cabin, 1466 Mormon Ridge Rd. in Albion (not on the Lincoln Highway) is perhaps the oldest building in Marshall County. It is believed to be built in 1856 and underwent many additions. So much so that it was covered up and "rediscovered" during some renovations. The cabin then was donated to the Marshall County Historical Society (42.140321,-93.085984).
 - The Orpheum Theater, 220 E. Main St., was the first theater built by RKO after World War II and opened in

- 1949. In 1957, the U.S. premiere of "Saint Joan" was in this theater because the star, Jean Seberg, was from Marshalltown. It operated for many years and then closed. Concerned citizens bought it and made it into a multi-purpose community space for films, lectures, symposiums. It also has a stage and screen museum.
- State Center's Main Street (Historic Row) has a restored 1895 Watson's Grocery Store, depot, one-room schoolhouse, barbershop, and a 1937 gas station.
- Stone's Restaurant at 507 S. 3rd St. sits under the railroad viaduct and had been in business for 114 years, starting in 1887. It has since closed, but the building and iconic sign still stand.
- The Martha Ellen Tye Playhouse, 709 S. Center St., is the home of the Marshalltown Community Theater. They have been performing since 1932 until World War II broke out and then restarted in the 1960s in several locations. When this Playhouse was built in 1967-9, the Theater group found a permanent home. It is near the Fisher Community Center and Art Museum.
- Veteran's Memorial Coliseum, 20 W. State St., was constructed in 1929 and has a mural created in 1958 depicting 100 years of Marshalltown history.
- A Vietnam-Era F-4C Phantom has been retired from active duty and installed in a display at the American Legion Grounds. It was flown in Vietnam by Joe Latham, a native of Marshalltown.
- The West Main Street Area contains many historic buildings:
 - Binford House at 110 N. 2nd Ave. is an 1874 Italianate style home.
 - The Tremont, 20-8 W. Main was built in 1902 after the Tremont House hotel fire. This two-story Classical Revival Style building uses tan brick with limestone trim.
 - Hopkins Building, 32-4 W. Main St., built in 1866.
 A three-story brick Classica Revival Style received some fire damage from the next-door Tremont fire, but has been extensively renovated since.



The Orpheum Theater

Willard Building, 101-3 W Main, built in 1931. two-story Brick Art Deco was originally used by Willard and Son Furriers.



Binford House

- Times Republican Building, 135 W. Main St., is a 1927 Mission Style building.
- Carmean Home, 607 W. Main, was built in 1927 and was owned by a buggy manufacturer. It has six rooms on three floors and curved windows.
- Willard Mansion, 609 W Main St, is an Edwardian-Georgian built in 1910. LeRoy Willard was the owner of Marshall Oil Co. The three-story home has 9,000 square feet with imported marble, massive woodwork of Oak, Mahogany, Birch and Walnut. The curved Cherry stairway graces the entry and the home also features four fireplaces (one with Italian Marble) and Walnut built-in bookcases.
- Brothers Jesse and Lester Williams started a machine shop in 1890 and a customized a trowel for a plasterer. It became a success and today that business is known as the Marshalltown Company.

Cultural Groups

The Friend's Academy built a grade school in LeGrand in 1873. In the 1860s, the Christian Institute was built, with a boarding house to follow in 1878.

The Quakerdale Wolfe Ranch, 2932 240th St., is part of Josiah White's dream to operate a shelter and give guidance to orphaned youth. White, a Philadelphia Quaker, started White's Manual Labor Institute in Salem, Iowa in 1851 for "poor, white, colored, and Indian youths" to receive a religious education. His operation moved to New Providence and expanded to Marshalltown. Today, youth and families at the Ranch find "solutions to problems as they care for horses" (42.0067838,-92.8589106).

In the town of Bangor (not on the Lincoln Highway, but in the NW corner of Marshall County) a group of Friends (Quakers) settled here in 1850. By 1860, their church had the largest Friends meeting in the world. Many church members helped with the Underground Railroad. One slave couple, the Warrens, stayed in the area and are buried in the local cemetery.

The LeGrand Quarry brought 50 Italian stonecutters from Chicago to work at the quarry. They were housed in company housing and boarding quarters. This area became known as "Little Italy."

Wineries and Breweries

There are no wineries or breweries in Marshall County. One of the earliest businesses was the Marshalltown Vinegar and Pickle Works started in 1869 by Joseph Holmes. He was sympathetic to the Prohibition Party and helped establish the Marshall Gold Cure Institute for the cure of liquor, opium, and tobacco habits.

Events

- BacktoBacktothePark BBQ Bash is held in August at the Riverview Park.
- Oktemberfest, held in September, has a parade, classic car show, concerts, spaghetti supper, crafters, pancake breakfast, chili contest, motorcycle rodeo, and many other events.
- Linn Creek Art Festival is held in July at the Fisher Community Center. Strolling musicians entertain the crowd as they peruse artists' work and visit the food



Oktemberfest in Marshalltown

and beverage tents. There are also art activities for the kids.

- lowa Mid-Am-Golf ateur Championship Tournament is held at the Elmwood Country Club in May.
- State Center Rose **Festival** is held in June with a parade, crowning

a queen and princess, food, games, and tours of the Rose Gar-



Lantern release in the rose garden at the State Center Rose Festival

den. The town is known as the "Rose Capitol of Iowa," and is near the geographical center of lowa.


Colleges and Universities

Marshalltown Community College has two locations, one in Marshalltown and the other one to the south in Grinnell. It is part of the Iowa Valley Community College Dis-

trict offering classes in construction, business and industry, and agriculture. It has community gardens and an art gallery. The college also has the Orpheum Theater Center in downtown Marshalltown.

Famous People along the Lincoln Highway

- Jean Seberg, born in 1938, appeared in stock theater and plays on the East Coast. She had planned on attending the University of Iowa, but director Otto Preminger picked her out of 18,000 aspiring actresses to star in Saint Joan. She was also in Paint Your Wagon and many roles in foreign films. She lived in Paris and had the command of four languages.
- "Cap" Anson, major league baseball player and manager. He was inducted into the Baseball Hall of Fame in 1939.
- Mary Beth Hurt, actress born in 1946, starred in The World According to Garp.
- Toby Huss, actor, born in 1966, starred in *Down Periscope* and *Rescue Dawn*.
- Carl Kurtz, photographer, converted 167 acres of 250 acres of row crops and pasture land in lowa to perennial prairie. He now manages the land for diversity and harvests the seeds in the fall. His love of plants and wildlife, led him to his career in photography.

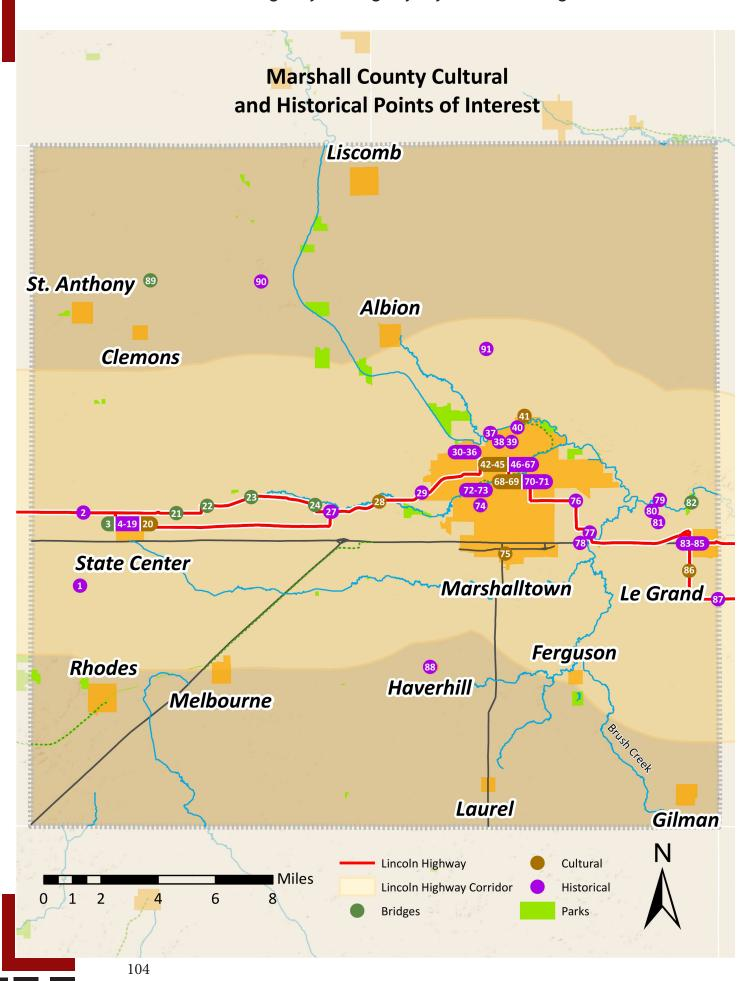


Clockwise, from top left: Jean Seberg, Mary Beth Hurt, "Cap" Anson baseball card

National Register of Historic Places

Country	City	Marra -	1
County	City	Name	Location
Marshall	Marshalltown	Binford, Thaddeus, House	110 N. 2nd Ave.
Marshall	State Center	Dobbin Round Barn	Off CR S52
Marshall	Haverhill	Edel, Mat- thew, Black- smith Shop and House	1st St. and 3rd Ave.
Marshall	Marshalltown	GlickSower House	201 E. State St.
Marshall	Le Grand	Le Grand Bridge	Co. Rd. T37 over backwa- ter of lowa R
Marshall	Marshalltown	Marshall County Court- house	Courthouse Sq.
Marshall	Marshalltown	Marshalltown Downtown Historic Dis- trict	Roughly bounded by 2nd St., State St., 3rd. Ave., and E. Church St.
Marshall	Clemons	Minerva Creek Bridge	Co. Rd. S52 over Minerva Cr.
Marshall	Marshalltown	Quarry Bridge	Co. Rd. I-4 over lowa R.
Marshall	State Center	State Center Commercial Historic Dis- trict	Main St. Blks 200-100 West and 100 East
Marshall	Marshalltown	Sunday, Robert H., House	1701 Wood- field Rd.
Marshall	State Center	Watson's Grocery	106 Main St.
Marshall	Marshalltown	Whitehead, C. H., House	108 N. 3rd St.
Marshall	Marshalltown	Willard, Leroy R., House	609 W. Main St.

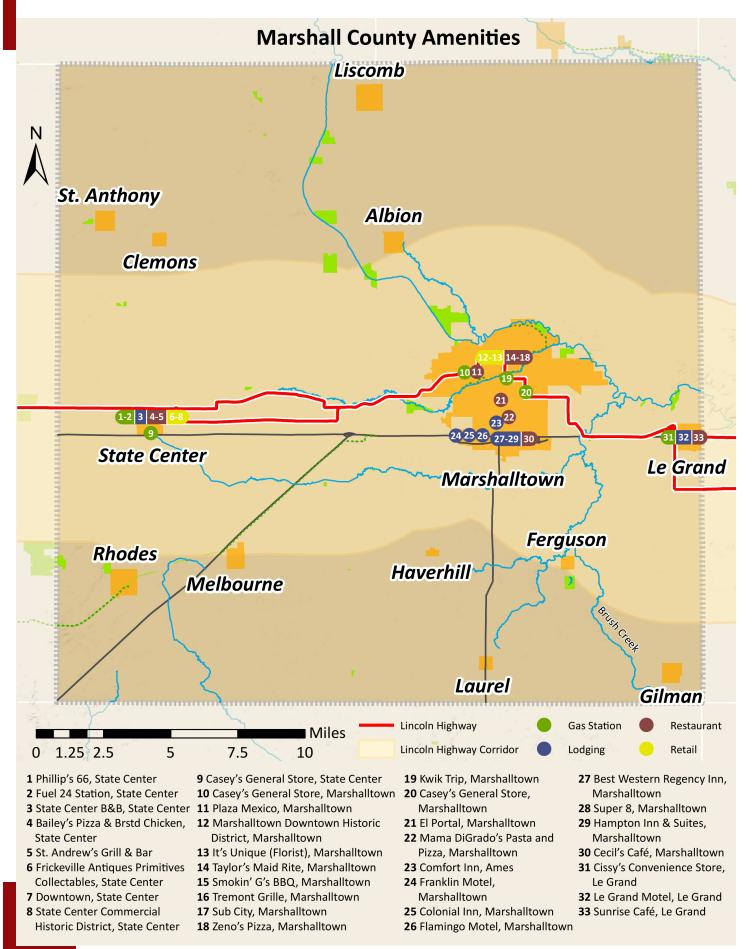
Marshall County Natural, Recreational, and Scenic Points of Interest Liscomb Green Century Farm WMA Grammer Grove Wildlife Area St. Anthony Arney Bend Albion Wildlife Area Marietta Sand Prairie Clemons State Preserve Timmons Grove North Wildlife Area French Grove Wildlife Area Iowa River **WMA** Mag Holland Access Area State Center Le Grand Marshalltown **Ferguson** Rhodes Haverhill Green Castle Melbourne Recreation Area Heart of Iowa Nature Trail Wehrmann Prairie Laurel Gilman Lincoln Highway Natural Scenic Miles 1.25 2.5 7.5 10 Lincoln Highway Corridor Recreational ---- Trails 1 Kaufman Park, State Center 8 Linn Creek Recreational Trail, 14 Riverview Park, Marshalltown 2 Rose Garden, State Center Marshalltown 15 Marshalltown Speedway, Marshalltown **3** Landscape Character, State 9 Wandering Creek Golf Course, **16** Landscape Character, Marshalltown 17 Alliant Energy's Sutherland Generating Center Marshalltown 4 Lincoln Valley Golf Course, **10** American Legion Golf Course Station, Marshalltown and Lounge, Marshalltown 18 Shady Oaks Campground, Marshalltown State Center 5-6 Landscape Character, Marshall 11 Marshalltown Skate Park, 19 The Big Treehouse, Marshalltown Marshalltown 20 Le Grand Community Center, Le Grand County 12 YMCA/YWCA, Marshalltown 21 Harvester Golf Course, Rhodes 7 Marshall County Conservation Board Headquarters, Marshalltown 13 JB Swift Plant, Marshalltown 22 Collision Par 3 Golf Course, Marshalltown



Marshall County Cultural and Historical Points of Interest

- 1 Dobbin Round Barn, Marshall County
- 2 Womack Barn, State Center
- 3 Union Pacific Bridge, State Center
- 4 Lincoln Highway Marker, State Center
- 5 Home Oil Station, State Center
- 6 Garage Building, State Center
- 7 Terry's Body Shop, State Center
- 8 Shepper Barber Shop, State Center
- **9** Frickeville Antiques Primitives Collectables, State Center
- 10 Historical Lincoln Highway Route, State Center
- 11 Intersection of Historic Routes, State Center
- **12** Washington Township No. 6 County School House, State Center
- 13 Watson's Historic Grocery Museum, State Center
- 14 Downtown, State Center
- **15** State Center Commercial Historic District, State Center
- **16-17** Lincoln Highway Marker, State Center
- 18 Center Station Depot, State Center
- **19** Eckhardt Enterprises (Formerly Lincoln Highway Auto Company), State Center
- 20 Cora Unashamed Film Location, State Center
- 21-24 Concrete Culvert, Marshall County
- 25 Round Topped Posts, Marshall County
- 26 Abandoned Section, Marshall County
- 27 Hick's Corner, Marshall County
- 28 Residential Character, Marshall County
- 29 Jackson Barn, Marshalltown
- **30** Whitehill Chapel Iowa Veterans Home, Marshalltown
- 31 Grave of Chief Johnny Green, Marshalltown
- **32** Iowa Veterans Home Cemetery (Old Soldiers Cemetery), Marshalltown
- 33 Iowa Veterans Home, Marshalltown
- 34 Vietnam-Era F-4C Phantom, Marshalltown
- **35** Heinz Hall (Former Old People's Building), Marshalltown
- 36 Assembly Hall, Marshalltown
- 37 David Lennox Grave, Marshalltown
- 38 Riverside Cemetery, Marshalltown
- 39 Grave of T. Nelson Downs, Marshalltown
- 40 Log Cabin Lodge, Marshalltown
- **41** Wood Sculptures in Riverview Park, Marshalltown
- 42 Henry Anson Statue, Marshalltown
- 43 Marshalltown Public Library, Marshalltown
- **44** Echo Sculpture (13th St Park Plaza), Marshalltown

- 45 "Perfect Setting" (Iowa Artists on Display), Marshalltown
- 46 Small Building, Marshalltown
- 47 Automobile Sales and Garage, Marshalltown
- 48 Willard Mansion, Marshalltown
- 49 Taylor's Maid Rite, Marshalltown
- 50 Taylor Country School, Marshalltown
- 51 Glick-Sower House, Marshalltown
- 52 Thaddeus Binford House, Marshalltown
- 53 Marshall County Courthouse, Marshalltown
- 54 Lincoln Highway Marker, Marshalltown
- 55 Marshall County Historical Society Museum, Marshalltown
- 56 C.H. Whitehead House, Marshalltown
- 57 Former Stone's Restaurant, Marshalltown
- 58 Orpheum Theater, Marshalltown
- 59 Veteran's Memorial Coliseum, Marshalltown
- 60 The Tremont, Marshalltown
- 61 Chalet (Former Hopkins Building), Marshalltown
- 62 Marshalltown Company, Marshalltown
- 63 Marshalltown Downtown Historic District, Marshalltown
- **64** ReStore Church (Former Tallcorn Towers), Marshalltown
- 65 Letts-Fletcher Building, Marshalltown
- 66 Former Fred Mount Motors, Marshalltown
- 67 Ford Dealer (Rhude), Marshalltown
- 68 Christian Petersen's Final Sculpture, Marshalltown
- 69 Fisher Community Center, Marshalltown
- 70 Gas Station and Auto Garage, Marshalltown
- 71 Lincoln Highway Sign, Marshalltown
- 72 Vietnam Plane in Legion Memorial Park, Marshalltown
- 73 Freedom Rock in Legion Memorial Park, Marshalltown
- **74** Robert H. Sunday House (Frank Lloyd Wright Design), Marshalltown
- 75 Marshalltown Community College, Marshalltown
- 76 Handorf's Corner, Marshalltown
- 77 Former Shady Oaks Café, Marshalltown
- 78 Quakerdale Wolfe Ranch, Marshalltown
- 79 Historic Mill Site, Le Grand
- 80 Quarry Bridge, Le Grand
- 81 Quarry Depot, Le Grand
- 82 Le Grand Bridge, Le Grand
- 83 Le Grand Motel, Le Grand
- 84 Le Grand Motel (Sign), Le Grand
- 85 Le Grand Cemetery, Le Grand
- 86 Dance Hall in a Barn, Le Grand
- **87** County Paving Marker at Marshall-Tama County Line, Marshall County
- 88 Matthew Edel Blacksmith Shop, Haverhill
- 89 Minerva Creek Bridge, Clemons
- 90 Mormon Ridge Log Cabin, Albion
- 91 Round Stone Barn, Marshall County





Subsection 9: Story County

In Story County, the Lincoln Highway travels through three communities: Colo, Nevada, and Ames.

Archaeological, Natural, Recreational, and Scenic Intrinsic Qualities

Background

Story County has some of the flattest topography of the counties along the Lincoln Highway Heritage Byway. This is due to the Des Moines Lobe and the area being known as the "Prairie Pothole Region." Early cultures traveled and camped along the many rivers, especially the Squaw Creek which meanders through the city of Ames, as well as the Indian Creek in Nevada. The Skunk River was much smaller in early days and was bordered by nearly impassable bogs. Indians preferred to live near, hunt, and fish other streams. As Story County land was found to be too "swampy," Native Americans found travel by river to be the best and often made camp near the riverbanks.

In the 1850s, as a large influx of early settlers arrived (mostly from Indiana, New York, Pennsylvania, and later directly from Norway, Germany, and Denmark) the land was drained and the prairies converted to farm land. The soil was found to be rich for row crops of corn and soybeans. The county has a Corn Suitability Rating of 77.6 by the Department of Agriculture and Iowa State University Extension Service. It rates third in the state, with only Grundy County at 84.7 and Mitchell County at 77.7 rating higher. A map of CSR ratings can be found in Appendix H.

Today, north of Ames on I-35, there is an overlook and down in the valley, a dam was once considered. An archaeological survey was done in that area. Findings from that survey and other items such as bowls, weapons, toys, utensils, and other articles found along river banks are evidence that the Meskwaki and other Native American tribes found this to be a rich area to hunt, fish, and sometime plant crops.

Story County, Nature, and the Lincoln Highway

The wet, swampy land also posed a problem when completing the Lincoln Highway in 1913. Iowa was known for its mud and Story County was among some of the worst. A famous photograph shows a motorist trying to navigate the flooded Lincoln Highway near Colo, near the present day Colo Bogs. The Colo Bogs drain into the Iowa River east of Marshalltown and is 410 acres managed by the DNR. The land has been converted back to grasslands/wetlands and offers habitat for pheasant and waterfowl. It is open for public hunting, in season.

Wildlife/Natural Areas

Colo

- Colo Bogs, described above. (42.0223895, -63.2610849)
- Hendrickson Marsh is 776 acres also managed by the DNR. One-third of it is upland, two-thirds is marsh, with an open water lake and offers habitat for waterfowl, pheasant and rabbit (41.9406984,-93.2607153).

Nevada

The Hertz Family Woods and Nature Preserve, 25369
Country Club Rd., south of Nevada, is a 21-acre reconstructed prairie with 22 species of trees and an abundance of spring wildflowers and a developed trail (41.988378,-93.4464338).

Ames

- Ames High Prairie State Preserve, 1921 Ames High Dr., has 22 acres of prairie at the high school and offers walks monthly from June-September.
- Cooper's Prairie Marsh is ten acres open for public hunting (42.063677,-93.538607).
- Jim Ketelson Greenwing Marsh is 68 acres of upland, open for hunting in season and habitat for waterfowl (42.0467096,-93.5629425).



Reiman Gardens

- Peterson Park is 199 acres with an active 27-acre gravel pit for fishing. Visitors will also find picnicking, hiking trails, swimming, opportunities for winter sports, canoe access, hunting, a pioneer cemetery, and remains of a stagecoach trail (42.0920231,-93.5888814).
- Reiman Gardens, 1407 University Blvd., 17 acres of indoor and outdoor garden areas, a 2,500 square foot butterfly wing with emergence cases and a gift shop. It is the largest public garden in the state of lowa (42.0127697,-93.6401676).
- Robison Wildlife Acres is 78 acres of meadow and woodlands and is used for winter sports. It has hiking trails and pit toilets (41.928414,-93.439983).
- Skunk River Flats is 117 acres of prairie and is open to trapping and hunting, when in season (41.9655463, -93.5346585).
- Skunk River Greenbelt with 620 acres of hiking trails, river fishing, hunting, and canoe access points. Trailheads at McFarland Park, Peterson park, Soper's Mills, Bear Creek, Anderson Canoe Access, E18 Greenbelt Access. Water trail access points for canoeing: Story City, E18, Anderson canoe, Soper's Mill, Peterson Park, Sleepy Hollow (616 W. Riverside Rd.), North River Valley Park, SE 16th St., 265th St., Askew Bridge in Cambridge.
- Sleepy Hollow is 24 acres that includes river fishing and canoe access.
- Soper's Mill is 19 acres of picnicking, hiking trails, river fishing, canoe access, hunting and a historical site (42.1065512,-93.5734741).

Lakes and Ponds

There are three man-made lakes or ponds in the communities along the Lincoln Highway.

- Ada Hayden Heritage Park offers fishing, a walking path, nature area, bike path, and boat access for electric motors and canoes (42.067935,-93.6315684).
- Hickory Grove Lake, south of Colo, is 445 acres with tent and trailer camping, electricity, drinking water, showers, flush toilets, hiking, swimming, beach, boat rental, 98-acre lake fishing, boat ramp (electric motors only), winter sports, hunting, and facilities for

handicapped.

McFarland
Park, a 200acre area with
tallgrass prairie, woodland
and stream
habitats. It is
part prairie
and part forest. Drinking
water, pit toi-



Hickory Grove Lake

lets, picnicking, hiking and cross country skiing tails, six-acre pond fishing, winter sports, facilities for handicapped, and a conservation center with sanitary facilities is open weekdays and summer weekend afternoons (42.0957333, -93.5720701).

Other Natural Locations of Note

Nan Ripley, a renowned Daylily grower, owns Walkabout Gardens just 3 ½ miles south of the Lincoln Highway near the town of Shipley at 26391 595th Ave. She is an instructor for the Hermerocallis Society and plants 2,000 seedlings each spring. Her garden is used as a display for Ball Seed (41.973679,-93.5144127).

Other Recreational Opportunities

All of the above natural areas offer some kind of opportunities for recreation. There are other public and private recreational entities.

Colo

 Twin Anchors Golf Course. 68030 US Hwy 30, is located near the Twin Anchors Campground, 68132 U S Hwy 30, just south and west of Colo. The campground also offers fishing in a small pond (42.0077608,-93.346715).

Nevada

- Harrington Park, E. Lincoln Way, Nevada, has a disc golf course and skateboard park.
- The Indian Creek Country Club, 63012 260th St., is located at the south end of Nevada and the Sports Bowl (bowling alley) is at the east end.
- NABR (Nevada Annual Bike Ride), held the first weekend in May.
- Nevada Trail System, around town and along Indian Creek. One trail head and parking (42.012000, -93.444677).
- The SCORE (Story County Recreation for Everyone)
 Park, 1543 Fawcett Parkway, Nevada, includes soccer
 fields and ball diamonds. It is connected to the city
 trail system and is adjacent to the Fawcett Aquatic
 Center, 1717 Fawcett Parkway, which offers a water

slide and zero entry pool.

Sports Bowl, 1229
 12th St.

Ames

 Ames/ISU Ice Arena is located at 1507 Gateway Hills Park Dr.



SCORE Park

- Ames Dog Park, 605 Billy Sunday Rd.
- Brookside Wading Pool, 1325 6th St., is inside the Brookside Park and a Skate Park, 1330 6th St., is across the street.
- Carroll Marty Disc Golf Course, 1500 Gateway Park Dr., in Gateway Hills Park.
- Golfers in Ames have their choice between Veenker Memorial Gold Course, 1925 Stange Rd.; Coldwater Golf Links, 615 16th St.; and Homewood Municipal Golf Course, 401 E 20th St.
- Iowa State University has facilities for staff, students and alumni including the Lied Recreation Athletic Center, State Gym, Beyer Hall, and Forker Building, as well as many green spaces.
- Perfect Games at 1320 Dickinson Ave. offers bowling and an arcade.
- Skunk River Greenbelt Recreational Trail System- Mc-Farland Park (pedestrian), Peterson Park (pedestrian/ bike/equestrian), Soper's Mill to Bear Creek (pedestrian/bike), Anderson Canoe Access to E18 Greenbelt Access (pedestrian/bikes/equestrian).
- Skunk River Water Trail offers many access points for canoeing (Story City, E18, Anderson Canoe, Soper's Mill, Peterson Park, Sleepy hollow, North River Valley Park, SE 16th St., 265th St., and Askew Bridge/Cambridge).
- Swimming enthusiasts have a choice between open swim time at the Municipal Pool at the high school, 1925 Ames High Drive; Iowa State facilities on campus;



Furman Aquatic Center

or at the new Furman Aquatic Center, 1635 13th St., which includes a 550' lazy river, 50 meter pool with diving boards and slides, and a 5,000 foot pool with zero-depth entry, spray features, large play structure, and children/toddlers slides.

Scenic Views

All of these natural areas, whether man-made or not, offer scenic vistas and views. The geometric patterns of the row crops and rolling hills offer scenic views as well. The flatness of the land gives spectacular views at sunrise and sunset. Two specific spots were pointed out in community meetings and other public discussions as being important scenic areas to be preserved. The first is at the east side of the county, when heading west out of Colo towards Nevada. The railroad overpass with the Lincoln Highway curving underneath and the rolling hills reminds one of the engineering feats taken by early road makers and the strides that have been done in road and bridge construction over the years. The second area is in Ames at the intersection of Lincoln Highway (Lincolnway) and University Boulevard where a "much beloved" American Sycamore tree has lived for an estimated 200 years.

Historical and Cultural Intrinsic Qualities

As settlers came to the new land west of the Mississippi, they drained and converted the land for agricultural purposes. In 1853, Nevada was selected as the county seat and remains as such. Therefore, Nevada has one of the first log cabins built, the Child Family Log Cabin. It was the third house built in Nevada and was discovered in the 1990s when a homeowner had a house fire. Upon surveying the damage, he discovered his house contained a log cabin. He did not reconstruct and offered it to the Rotary Club to restore. After much research, it was discovered it was not on its original site and had a wall or two that needed to be completely reconstructed which disqualified it for placement on the National Register of Historic Places.

As times were tough for the early settlers, they found themselves not only building cabins but in need of cemeteries. Colo has a pioneer cemetery near Hickory Grove, south of town and Peterson Park, near Ames has a pioneer cemetery. Early cemeteries, as well as churches, were usually located on a hilltop to be nearer the heavens. Several other cemeteries dot the landscape in Story County and across lowa.

Buildings and Objects of Note

Colo

The Reed-Niland Corner, 24 Lincoln Hwy in Colo is at the crossroads of the Jefferson Highway and the Lin-



Reed-Niland Corner

coln Highway.

Pioneer Mound Cemetery (41.9902771,-93.778472).

Nevada

- The Nevada Historical Society has several historic sites:
 - Halley One-Room School House is one of several in the county have been preserved. The school house was moved in from the country and first placed at the Story County Fairgrounds and later moved to Brigg's Terrace.
 - The Child Family Log Cabin has also been moved to Brigg's Terrace.
 - Brigg's Terrace, 1204 H Ave., is on the National Register of Historic Places and is an eight-acre former farm located in the middle of Nevada. It has an 1879 Italianate home, carriage house, barn, and other out buildings.
 - The Dyer-Dowell Victorian House, 922 5th St., was the first jail in Story County. The prisoners stayed upstairs and the jailer's residence was on the first floor
 - The Nevada History Center, 624 J Ave., is in the downtown and has several revolving displays.
- Nevada's downtown was placed on the National Register of Historic Places in 2003 as the city celebrated its sesquicentennial.
- Another item of note in Nevada is the cannon outside the Story County Administration Building, 900 6th St. The plaque there reads "1861 Rifled Cannon captured at the Battle of Shiloh Gifted to Story County by the Jason D. Ferguson Grand Army of the Republic Post #31. Ferguson was the Story County's first fatality in the Civil War, Killed April 6, 1852 at the Battle of Shiloh." The cannon was fired for the last time on Armistice Day, 1918 when it misfired and killed a young Jens Jensen and injured a bystander. According to the story, "After sedating the bystander with whisky, a doctor 'lopped' off the rest of his arm on the spot."

 Other WPA (Works Progress Administration) projects were the 1941 Community Building, 57 I Ave. at the Story County Fairgrounds, Nevada, and a tombstone registration program that was done county-wide. The Community Building is underwent a renovation in 2016.

Ames

- Ames History Center, 416 Douglas Ave. #101
- Ames has preserved the 1862
 Hoggatt School,
 18th St. and Burnett, on Meeker Elementary
 School grounds.
 Out of the 53 reserved.



Hoggatt School

of the 53 re-

maining one-room schoolhouses in the county, it is one

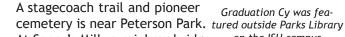
of four used as a museum.

The Bandshell Park, 5th and Duff Ave., was Ames first city park. The Union Pacific came through lowa, from Clinton to Council Bluffs, and brought with it many opportunities for community growth. Towns often were located along the route or moved to be on the route. The railroad named many of the communities and received donated land in hopes the rail would locate on the property. Many smaller routes and spurs were built that sometimes were sold to larger railroad or were completely abandoned. The city of Ames received land from the railroad with the stipulation that it be made into a city park. This land became The Bandshell Park. The first two band stands built either had the wood rot or the brick crumble. The third band shell, built in 1934, still stands. It was built with a basement, which was used as a voting precinct and driver's license station. Today the park hosts many outdoor concerts.



Bandshell Park, Ames

- Downtown art sculptures and fountain on the corner of 5th and Kellogg St.
- lowa State University's mascot, "CY," sculptures around town.
- McMichael Pioneer Cemetery/ Stagecoach Trail, now Stagecoach Rd. (42.0852432, -93.5934427).
- The Ames post office has a mural entitled The Evolution of Corn done by John Bloom in 1938.



- At Soper's Mill, a rainbow bridge on the ISU campus and dam was built 1876. The bridge was moved to McFarland Park where it was destroyed by flooding in 1996. The dam was reconstructed later as a WPA project, and ruble from that dam is still visible.
- Tip-Top Lounge, 201 E. Lincoln Way, 1950's look with neon signs.
- "Woman's Head" sculpture at Lincoln Way and Grand (lowa DOT headquarters) was originally made of redwood in 1976, but due to rot was reconstructed in steel by the same artist in 1998.

Cultural Groups

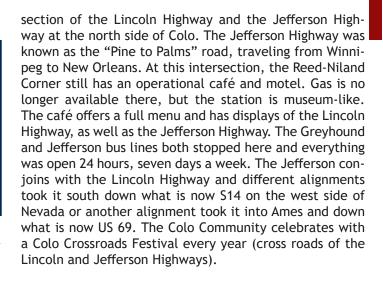
Many of Scandinavian descent settled in the northern part of Story County. Nevada had a cluster of Danes who lived north of the north tracks and had their own "Dane Hall" for events and gatherings.

The Seventh Day Adventists built a school, sanitarium (hospital), and housing for students and teachers in Nevada. Students came from all over the Midwest to live at the school and attend K- 12th grade. The junior and high school have now been closed and student housing has been converted to apartments and the teacher residences to private residences. The sanitarium burned down many years ago.

Development of the Lincoln Highway in Story County

As the Lincoln Highway developed, many gas stations, restaurants, motels, and tourist cabins sprung up. There was a tourist cabin area located between Colo and Nevada, but no cabins remain. Another tourist camp is at the east end of Nevada. The cabins were converted into private residences and the gas station is now an auto repair shop. Ames has several buildings from the 1950s such as motor lodges and the Tip-Top bar along the Lincoln Highway.

The most famous and well preserved site is at the inter-



Lincoln Highway markers installed in 1928 by the Boy Scouts are visible at the corner of Beech and Lincolnway; the Dairy Queen at 316 Lincolnway near downtown; and in Nevada at a private residence, 1135 E. Lincoln Hwy, where a tree stump has been carved into the likeness of Abe Lincoln.

The Hotel Sheldon Munn, 301 Main St., in downtown Ames was a control point for early Lincoln Highway travelers to check their mileage. The Dairy Queen mentioned above has Lincoln Highway-era photos on display as does the Ames Heritage Center, PepperJax, and Snacktime in Nevada.

Breweries and Wineries

- Alluvial Brewing Company, 3715 West 190th St., Ames.
- Della Viti Wine Bar, 323 Main St., Ames
- Olde Main Brewing Company, 316 Main St., Ames.
- Prairie Moon Winery and Vineyards, 3801 W 190th St., Ames (42.078118,-93.670624).
- Torrent Brewing Company, 504 Burnett Ave., Ames.

Events

There are many events held yearly in Story County, especially through Iowa State University. Among them are:

- Colo Crossroads Festival, a regular small community festival with races, rides, music and food.
- Nevada's Lincoln Highway Days in late August with contests, races, parade, music, and food.
- Ames has several festivals throughout the year in their many city parks and downtown area. The Fourth of July has a fireworks display, parade, and many food vendors.
- Midnight Madness race held in July starts at City Hall (5th and Clark).
- The Iowa Masters Golf Tournament is held at Veenker Memorial Golf Course in Ames in July.
- Iowa Senior Amateur Golf championship held at Ames



Golf and Country Club in August.

Colleges and Universities

The Iowa State Agricultural College and Model Farm (42.0244987,-93.6469804) was established in 1858 by legislature of the State of Iowa. The original farm was 648 acres. It is today, a leader in agriculture, engineering, extension, and home economics. The first Veterinary School was created here in 1879. The school changed its name to lowa State University of Science and Technology in 1957. Many buildings on the campus are on the National Register of Historic Places.



Iowa State's iconic Campanile

The Lincoln Highway has a history associated with the lowa State University. Road building was originally considered functions of local governments almost exclusively. By the 1890s only seven states had established highway departments.

From Rebecca Conrad's The Lincoln Highway in Greene County: Highway Politics, Local Initiative, and the Emerging Federal Highway System,

"Iowa briefly dabbled in plank road construction. Between 1849 and 1851 the General Assembly granted authority to build fourteen different plank roads totaling about six hundred miles, but only fifty miles were actually built..... lowa truly began to assume control over its roads in 1902, when the Anderson law created the state's first highway commission, which was actually a research entity located at Iowa State College in Ames. Although the commission had little authority beyond data collection, planning, and public education, the Anderson Act nonetheless began to reverse the tradition of local control.....For many years the State Highway Commission really served as the umbrella for engineer Thomas H. MacDonald's vision of the future. MacDonald studied engineering at Iowa State College under Anston Marston, dean of engineering. For his senior thesis MacDonald had investigated the subject of road building in detail, comparing different types of road surfaces, querying counties and townships about the actual use of road taxes and methods of road improvement, and observing the uses to which roads were put. In the year MacDonald graduated, 1904, the Iowa legislature established the State Highway Commission and

placed it under the direction of Marston and Charles F. Curtiss, dean of agriculture at Iowa State. They, in turn, launched MacDonald's career by placing him in charge of field operations. As Iowa's chief highway engineer until 1919, MacDonald campaigned for good roads, conducted numerous investigations, helped to organize a professionally staffed highway department, and began to set standards for highway construction....The State Highway Commission now operated as a separate state body, still housed on the Iowa State College campus, but not subject to the college administration."

The Lincoln Highway route was developed in 1913 and by 1928 all of Iowa was paved. Through MacDonald, the highway commission, and Iowa State Engineering good methods in road and bridge construction were developed and helped improve the Lincoln Highway.

The Des Moines Area Community College also has a satellite campus in Ames, with its main campus to the south in Ankeny. The DMACC Career Academy Hunziker Center offers trade classes for high schoolers and adults.

New Technology along the Lincoln Highway

Technology still plays an important role in the landscape along the Lincoln Highway and that is very evident with the many wind turbines in and outside of Nevada and to the north at the Fernald Wind Farm. Nevada was the second community in Iowa to have a wind turbine, with Spirit Lake being the first. A prominent banker, Harold Fawcett, donated a wind turbine to the Nevada school and one to the Story County Hospital. The school has now removed theirs as that model is out of production and hard to obtain replacement pieces. Other wind turbines now dot the skyline.

The Fernald Wind Farm to the north of Nevada is a 300 megawatt generation plant owned by New Era Energy Resources. It can power 75,000 homes. Each windmill is 262 feet tall from ground to turbine center. The turbine has a weather station at the top that tells the computer inside the wind speed and direction so the blades can turn into the wind.

The Lincoln Highway route from Nevada to Ames is prime for industrial growth and constructed first was the Lincolnway Energy 50-million gallon per year coal-fired dry mill ethanol plant. It processes corn into fuel grade ethanol and distiller's grains. Corn oil is extracted from syrup generated in production of ethanol. A third party collects carbon dioxide gas produced as part of the fermentation process and converts the raw carbon dioxide gas into a liquid carbon dioxide.

Right next door, to the west, DuPont-Pioneer opened a



Wind Turbines near Nevada, Iowa

cellulosic ethanol plant. It is among the first commercial-scale cellulosic bio-refinery in the world. The plant converts corn stover (corn cobs, leaves, and stalks) into 30 million gallons of fuel-grade ethanol annually.

On the west side of Nevada, just to the south of the Lincoln Highway on W. 18th St., is the Biomass Energy Conversion (BECON) facility. It is the focal point for developing value-added products from Iowa's abundant biomass resources and provides credible first-hand information on biomass technologies to create fuels and chemicals, as well as demos of pilot-scale biomass conversion systems. The facility is open to researchers from all of Iowa's colleges and universities as well as from the private sector.

Famous People along the Lincoln Highway

Story County has been home for several people who have become famous.

- Billy Sunday lived outside Ames on a farm and then as a young boy found work in Nevada as a stable boy for Colonel John Scott. For fun, Sunday began to play baseball in Marshalltown and then played professionally in Chicago for the White Stockings and also for the Alleghenys and Phillies. After an all-night bender, he sat on a curb in Chicago and heard an evangelist preaching. He became saved that morning and started preaching, becoming the "Billy Graham" of his time. He was known for his "fire and brimstone" sermons.
- George Washington Carver was a plant scientist at lowa State.
- Dr. John Atanasoff, also at Iowa State, invented the first electronic digital computer. He was assisted by graduate student, Clifford Berry. The computer was known as the Atanasoff-Berry Computer (ABC Computer).
- Neta Snook was a pioneer aviatrix and teacher to Amelia Earhart.
- Ada Hayden was an early prairie scientist.
- Art Fry invented the post-it note.

- Clarence Lane and Bernard W. Hammer, Iowa State University microbiologists, patented Maytag Blue Cheese process.
- Mildred Day, a native Iowan and Iowa State University graduate, created the rice krispie treat while she worked for Kellogg's in Battle Creek, Michigan.
- · Actor Nick Nolte lived in Ames for a bit as a child.
- Actress Neva Patterson was born in Nevada and was in the movie "Desk Set" with Katherine Hepburn and Spencer Tracy. She also portrayed Buddy Holly's mom in the "Buddy Holly Story" as well as numerous character parts in television westerns and the "V" series on TV. Her father worked in the Nevada post office and both parents are buried in a Colo cemetery.



Clockwise, from top left: Billy Sunday, George Washington Carver, Neva Patterson, and John Atanasoff





National Register of Historic Places (NRHP)

County	City	Name	Location
Story	Ames	Agriculture Hall	Iowa State University
Story	Ames	Alumni Hall	Iowa State University campus
Story	Ames	Ames High School	515 Clark Ave.
Story	Ames	Bandshell Park Historic District	Bounded by Duff Ave., E. 5th St., E. 6th St., and Carroll Ave.
Story	Nevada	Briggs Terrace	1204 H Ave.
Story	Ames	Budd, Prof, J.L., Sarah M., and Etta Budd, House	804 Kellogg Ave.
Story	Maxwell	Calamus Creek Bridge	325th St. over Calamus Cr.
Story	Ames	Christian Petersen Courtyard Sculptures, and Dairy Industry Building	Union Dr. and Wallace Rd., Iowa State University campus
Story	Ames	Colonials Club House	217 Ash Ave.
Story	Ames	Delta Upsilon Chapter House	117 Ash Ave.
Story	Nevada	East Indian Creek Bridge	260th St. over East Indian Cr.
Story	Nevada	Edwards-Swayze House	1110 9th St.
Story	Ames	Engineering Hall	Union Dr., Iowa State University campus
Story	Story City	Grand Auditorium and Hotel Block	Broad St.
Story	Story City	Henryson, Henry T. and Emilie (Wiese), House	619 Grad Ave.
Story	Story City	HerschelSpillman Two-Row Porta- ble Menagerie Carousel	North Park, Story St., and Grove Ave.
Story	Ames	lowa Beta Chapter of Sigma Phi Epsilon	228 Gray Ave.
Story	Gilbert	Keigley Branch Bridge	550th St. over Keigley Branch
Story	Ames	Knapp-Wilson House	Iowa State University campus
Story	Zearing	Lincoln Township Mausoleum	City Rd. E18, N end of Pearl St.
Story	Ames	MacDonald, Gilmour B. and Edith Craig, House	517 Ash St.
Story	Ames	Marston Water Tower	lowa State University campus
Story	Ames	Morrill Hall	Morrill Rd., facing E toward central campus, Iowa St. University
Story	Colo	Mulcahy Barn	25623710th Ave.
Story	Ames	Municipal Building	420 Kellogg Ave.
Story	Nevada	Nevada Downtown Historic District	Approx. 6th St. from I Ave. to M Ave.
Story	lowa Center	Octagon Round Barn, Indian Creek Township	Off CR S14
Story	Ames	Old Town Historic District	Bet. Duff and Clark Ave., and 7th and 9th Sts.
Story	Ames	Pleasant Grove Community Church and Cemetery	56971 170th St.
Story	Ames	Roosevelt School	921 9th St.
Story	Sheldahl	Sheldahl First Norwegian Evangelical Lutheran Church	3rd and Willow Sts.
Story	Ames	Sigma Sigma-Delta Chi Fraternity House	405 Hayward Ave.
Story	Ames	Skunk River Bridge	255th St. over Skunk R.
Story	Iowa Center	Wood, William Kennison, House	Co. Rd. off S27

Story County Recreational, Scenic, and Natural Points of Interest Story City Bob Pyle Marsh WMA Roland **McCallsburg** Zearing Prairie Rail Trail Skunk River Gilbert Greenbelt McFarland Park Peterson Park Ames Cooper's Prairie Marsh Larson Marsh Colo Wetland WMA Colo Nevada Hickory Grove Park Kelley Gladys Leui Jennett Skunk River Preserve Heritage Area Flats WMA Hendrickson L Marsh WMA Robison Wildlife Acres Cambridge Slater Heart of Iowa Nature Trail **Collins Huxley** Maxwell Lincoln Highway Natural Scenic ☐ Miles Lincoln Highway Corridor 1.25 2.5 5 Recreational ----- Trails 7.5 10 1 Suburban Views, Ames 7 Perfect Games, Ames 14 Ames Dog Park, Ames 22 Landscape Character, 2 Veenker Memorial Golf 8 Ames ISU Ice Arena, Ames 15 Planned Greenspace, Ames Colo Course, Ames 9 Carroll Marty Disc Golf 16 Grain Elevator, Nevada 23 Twin Anchors Golf 3 Donald & Ruth Furman Course, Ames 17 Walkabout Gardens, Shipley Course, Colo Aquatic Center, Ames 10 Reiman Gardens, Ames 18 Sports Bowl, Nevada 24 Colo Wetland 4 Ames Skatepark, Ames 19 Harrington Park, Nevada Complex, Colo 11 Squaw Creek Path, Ames 5 Homewood Golf Course, Ames 25 Center Grove Orchard, 12 Iowa State University 20 The SCORE Park, Nevada 6 Ada Hayden Heritage Park, Research Park, Ames 21 Indian Creek Country Club, Cambridge 13 Coldwater Golf Links, Ames Nevada **Ames**

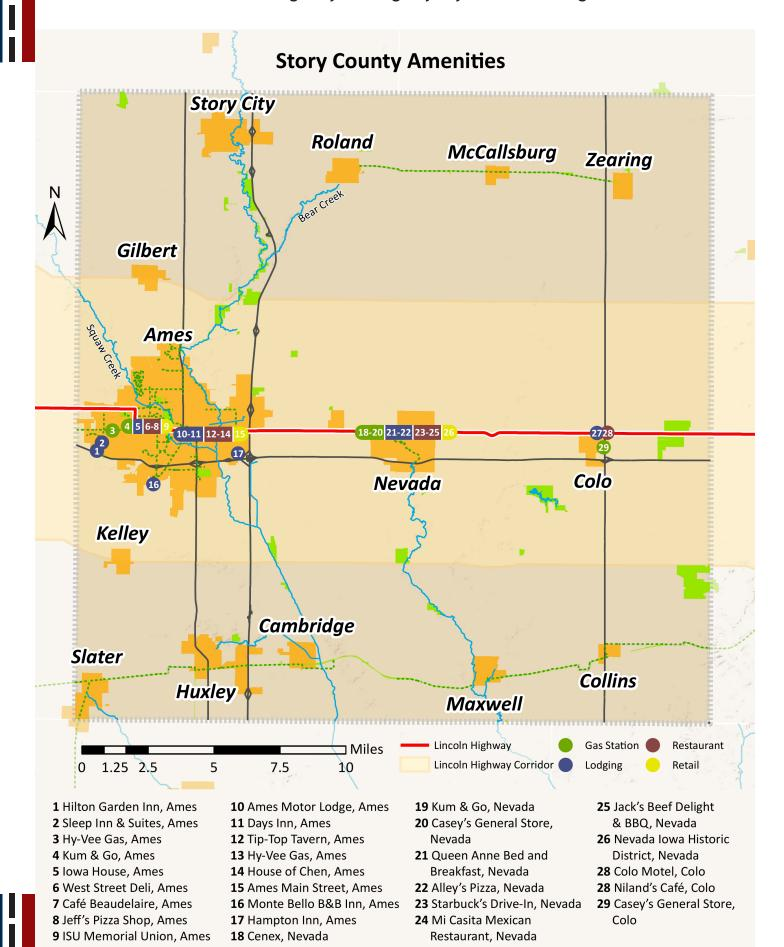


Story County Cultural and Historical Points of Interest

- 1 Grant Wood Mural, Ames
- 2 Stephen Detailer Outdoor Art, Ames
- **3** Christian Petersen Courtyard Sculpture, Ames
- 4 Lincoln Highway Marker, Ames
- 5 ISU Memorial Union, Ames
- **6** Alumni Hall (Enrollment Services), Ames
- 7 Marston Water Tower, Ames
- 8 Sloss House, Ames
- **9** Site of First House in West Ames, Ames
- **10** Engineering Hall (Marston Hall), Ames
- **11** Sigma Sigma-Delta Chi Fraternity House, Ames
- **12** Gilmour B. and Edith Craig MacDonald House, Ames
- 13 Morrill Hall, Ames
- 14 Agriculture (Catt) Hall, Ames
- **15** Wallace Wilson Home (Farm House Museum), Ames
- 16 Dairy Industry Building, Ames
- **17** Curtiss Hall, Ames
- **18** Campanile, Ames
- **19** Delta Upsilon Chapter House, Ames
- 20 Colonials Club House, Ames
- **21** Iowa Beta Chapter of Sigma Phi Epsilon, Ames
- **22** Downtown Art Sculptures and Fountain, Ames
- 23 Dela Viti Wine Bar, Ames
- **24** Olde Main Brewing Company, Ames
- 25 Torrent Brewing Company, Ames
- 26 Woman's Head Sculpture, Ames
- **27** Iowa Department of Transportation, Ames
- 28 Tip-Top Tavern, Ames
- 29 Lincoln Lodge Motel, Ames
- **30** Ames Motor Lodge, Ames
- 31 Gas Station, Ames
- **32** Old Town Historic District, Ames
- 33 Street Markers, Ames
- 34 Ames City Hall, Ames
- 35 Municipal Building, Ames
- **36** Prof. J.L., Sarah, and Etta Budd House, Ames

- 37 Ames History Center, Ames
- 38 Bandshell Park, Ames
- 39 Hotel Sheldon Munn, Ames
- 40 Roosevelt School, Ames
- 41 Martin House, Ames
- **42** Original A&W (Currently Hanger Clinic)
- 43 Hoggatt School, Ames
- 44 Cory Family Cemetery, Ames
- 45 Skunk River Bridge, Ames
- **46** McMichael Pioneer Cemetery/ Stagecoach Trail, Ames
- **47** Prairie Moon Winery and Vineyards, Ames
- 48 Alluvial Brewing Company, Ames
- 49 Schoolhouse, Story County
- **50** Modern Lincoln Highway Marker, Nevada
- **51** Lincoln Highway Marker, Nevada
- **52** Lincoln Highway Mile Marker Post, Nevada
- 53 Starbuck's Drive-In, Nevada
- **54** Cabin at Starbuck's Drive-In, Nevada
- **55** Modern Lincoln Highway Marker, Nevada
- **56** Edwards-Swayze House, Nevada
- 57 Briggs Terrace, Nevada
- **58** Harrington Park Boy Scout Marker, Nevada
- **59** Cabin Court Historic Original Buildings, Nevada
- 60 Historic Gas Station, Nevada
- **61** Nevada Iowa Historic District, Nevada
- **62** Dyer-Dowel Victorian House Museum, Nevada
- **63** Story County Redemption Center, Nevada
- **64** Firehouse or Carriage House, Nevada
- 65 Thompson House, Nevada
- 66 J.B McHose House, Nevada
- **67** Halley One-Room School House, Nevada
- 68 The Nevada History Center, Nevada
- 69 1891 Rifled Cannon, Nevada
- 70 Community Building, Nevada
- **71** Nevada Downtown Historic District, Nevada

- **72** Queen Anne Bed and Breakfast, Nevada
- 73 Wilson Home/Farm, Nevada
- **74** William Sluggard Property, Nevada
- **75** Bridge Support (L Symbol), Story County
- **76** Lincoln Highway Monument, Story County
- 77 Railroad Underpass, Story County
- **78** Abandoned Segment of Lincoln Highway, Story County
- **79** Cabin Court Historic Location, Story County
- **80** Boy Scout Marker Moved from Colo, Story County
- 81 Niland's Café, Colo
- 82 Colo Motel, Colo
- 83 Canopy Gas Station, Colo
- 84 Colo Co-Op, Colo
- 85 Lincoln Highway Sign, Colo
- 86 Jefferson Highway Marker, Colo
- 87 First Elevated Interchange Design, Colo
- 88 Mulcahy Barn, Story County
- 89 Boy Scout Marker Moved, Colo
- **90** Sheldahl First Norwegian Evangelical Lutheran Church, Sheldahl
- **91** Octagon Round Barn, Indian Creek Township
- 92 T Bowman 50', Story County
- 93 East Indian Creek Bridge, Nevada
- 94 Iowa Center, Maxwell
- 95 Maxwell Depot, Maxwell
- **96** William Kennison Wood House, lowa Center
- **97** Maxwell Historical Museum, Maxwell
- 98 Calamus Creek Bridge, Maxwell
- **99** Pleasant Grove Church, Story County
- 100 Keigley Branch Bridge, Gilbert
- **101** Grand Auditorium and Hotel, Story City
- **102** Bartlett Museum (Henry T. and Emilie Henryson House), Story City
- **103** Herschel-Spillman Two-Row Portable Menagerie Carousel, Story City
- **104** Lincoln Township Mausoleum, Zearing





<u>Subsection 10</u>: Boone County

The Lincoln Highway travels through three towns in Boone County: Boone, Ogden, and Beaver.

Archaeological, Natural, Recreational, and Scenic Intrinsic Qualities

Background

The Boone County Historical Center has a display of the Boone County Woodland period burial mound excavated in April, 1908. The mound was located south of the Kate Shelley Memorial High Bridge near the Des Moines River. The excavation was under the direction of the State Historical Society of Iowa and consisted of ten men with two teams of horses. The mound contained various potshards (pottery fragments), stone tools, fresh water mussels, animal bones, and human skeletal remains. After examination of the site, it was covered over and the surface left for cultivation. The Office of the State Archeologist re-interred the human remains.

Boone County Historical Center also has a display of a mammoth tusk from 12,000-8,000 years ago and arrowheads and stone tools from the Archaic Period 8,000-2,500 years ago. The Woodland Period (2,500-1,000 years ago) display shows pottery, stone tools, and spears. The Oneota Period (1,000- 400 years ago) is represented with arrowheads and seeds for the corn, beans, squash they raised. The three crops were known as the "Three Sisters of Life."

The Ledges State Park, to the south of the Lincoln Highway near Luther, has archaeological evidence dating back 4,000 years ago. At the time of European settlement west of the Mississippi, Sac and Fox (now called Meskwaki) and Sioux inhabited this area along the Des Moines River. Native American Mounds can be found in the vicinity.

In 1835, the U.S. Government authorized the formation of

"Dragoons," forerunners of the U.S. Calvary. Their name comes from "dragon," a short bored musket carried by these lightly armed infantry. Their mission was to trace the Des Moines River from Fort Des Moines to southeastern Minnesota and note the pertinent flora and fauna. They found wild strawberries, buffalo, deer, turkey, grouse, ducks, and prairie chickens. Today, the 200-mile trail is marked by the lowa DOT with "Dragoon Trail" signage. John Fitzsimmons', LHA co-president, home is located at the Dragoon Trail waystation site.

Capt. Nathaniel Boone, youngest son of Daniel Boone was the commander of Company H camped near Mineral Ridge, now Boone County. The county was named for him and the county seat established in Boonesboro, now western Boone. The railroad stop of Boone Station was a mile and a half to the east and a town quickly grew up around it. This community was incorporated at first as "Montana" later became "Boone". The towns of Boonesboro and Boone eventually merged into one, called Boone.

Stagecoach lines came through in 1854 with a route from Des Moines to Fort Dodge. There were two stops in Boone County-Boonesboro and Belle Pointe. This allowed for mail and passenger travel to help spur growth in the county.

Boone County and Nature

The Monarch Migration Path runs in the spring through Boone and counties to the west. In the fall, Monarchs travel from Wisconsin into eastern lowa before heading to Mexico for the winter. Boone County is in the flight pattern for both spring and fall migration for the American White Pelican. They follow a path along the Des Moines River Valley to Des Moines and then south through either Saint Louis or Kansas City.

Cicadas, Brood III, emerged in 2014 in Boone County and Iowa. They are on a 17 year life-cycle, and are predicted to return in 2031. There are 3,390 species of cicadas

(sometimes referred to as locusts) in the world. They subsist off sap in plant roots and the males use their cellophane wings to make an incessant mating call for six weeks. It can be as loud as 40 decibels, like the sound of a lawnmower, and as many as 40,000 can be in one tree.

Wildlife/Natural Areas

Don Williams Recreation Area, 610 H Ave., is 598 acres with a 160-acre manmade lake. The dam was created in 1964 and the first water flowed over it in 1967. Major fish species are Largemouth Bass, Bluegill, Channel Catfish, Crappie, and minor species are Walleye and Tiger Musky. There are boat ramps, no wakeboarding, a bait house, camping, electricity, drinking water, two shower houses and flush toilets, picnicking, hiking trails, swimming, nine-hole golf course and clubhouse with dining in the clubhouse, another restaurant, dump station, and facilities for handicapped (42.1082377,-94.0404243).

Iowa Arboretum, 1875 Peach St., near Madrid is on 378 acres and called the "Library of Living Plants." It has displays of hundreds of species of trees, shrubs and flowering plants that can be grown in Iowa and offers scenic nature trails, a meeting room, and modern restrooms. Open sunrise to sunset, daily. Guided tours by appointment (41.9381709,-93.8687861).

Ledges State Park, 1515 P Ave., Madrid, (41.9921878, -93.8759676) is 1200 acres managed by the DNR and has picnic areas, hiking trails, stream fishing, a scenic overlook, camping sites (40 with electricity), and allows snowmobiling. Canyon Drive, winding through the park, allows motorists to crosses low streams without bridges. It became one of the first lowa State Parks in 1924. Some park facilities were created by the Civilian Conservation Corps (CCC) in the 1930s using native timber and field stone. Examples are the arch stone bridge, shelter in Oak Woods, stone trail steps, and the stone shelter in the Lower Ledges.

The High Trestle Trail near Madrid is a ten feet wide concrete trail for bikes, walkers, and runners. Running parallel is a 10-15 foot wide surface trail for horseback riding. Flat Iron Lounge is located on the trail. Trailside Rentals rent out two-wheel bikes, tandems, trikes, kids bikes, recumbent bike or wheelchairs by the hour. Other trailheads are in Ankeny, Sheldahl, Slater, and Woodward. Parking at the Madrid trail head is at Dalander Park (41.8740577,-93.8150387).

Lakes, Rivers, and Ponds

The Des Moines River travels through Boone.

Beaver Creek runs outside of Ogden. Don Williams Lake is north of Ogden (42.1199818,-94.029032).



Entrance to Ledges State Park

Other Locations of Note

- The 4-H Center, at 1991 Peach Ave. near Madrid, was started in 1949 by the 4-H Foundation. It is 1100 acres of woodlands, meadows, wetlands, and fields in the scenic Des Moines River Valley. Deer, wild turkey, raccoons, migratory waterfowl, and other birds call this area home (41.9267513,-93.8633466).
- Camp Hantesa, 1450 Oriole Rd., (means "Red Cedars")
 is a Camp Fire camp located at the north gates of the
 Ledges State Park. It began in 1919 and offers day
 camps, family camps, and equestrian camps.
- Camp Mitigwa, 1820 Magnolia Rd., near Woodward, is 450 acres of rolling river valley land used by the Boy Scouts of America. It has a rappelling tower, swimming pool, campsites, and dining hall.
- Camp Sacajawea, 638 L Ave., is a 430-acre Girl Scout Camp with wooded ravines, just northeast of Boone.
- Dickcissel Recreation Area, 1701-1799 219th St., 38 acres, has a five-acre pond and picnicking. Named for the small sparrow-like Dickcissel, a seed-eating bird of the prairie grasslands (42.0369554,-93.8177328).
- Dogwood Access, on 290th St., west of Madrid, managed by CORPS, with a boat ramp.
- Harrier Marsh, 423 acres managed by the NR, USF &WS with marsh and upland areas. Hunting allowed and home to waterfowl and pheasants (42.0306409, -94.0329983).
- Holst Forest Area, 170th St. and Kale Rd., is 313 acres, managed by the DNR, has a forest area with hunting allowed. It is home to squirrel, deer, and rabbit (42.0369554,-93.8177328).
- Long Refuge, 40 acres managed by the DNR with a forest area. Good for bird watching, no hunting (41.9486,-93.83912).
- McCoy Wildlife Area (near Luther), 435 acres managed by the DNR with upland and timber areas. Open to hunting and home to squirrel, deer, rabbit, and turkey (41.9749842,-93.8835611).
- Riverbend Access, 216th Dr., Boone, managed by

- CORPS, with a boat ramp.
- Saylorville Wildlife Area, between Hwy 30 and E52, SW of Boone (portions are in Dallas and Polk County), is 10,904 acres managed by the DNR. It has timber and upland areas, a reservoir and is home to squirrel, deer, pheasant, waterfowl, rabbit, and turkeys.
- Sportsman Access, Magnolia Rd. and 290th St., north of Woodward, managed by CORPS, with a boat ramp.

Other Recreational Opportunities

- Boone Speedway, 1481 223rd Pl., has sanctioned modified, stock car, hobby stock and non-sanctioned dwarf car races on a dirt track. The Grandstand seats 5,000 people.
- Cedar Pointe Golf Course, 601 S. Cedar St. is an 18-hole championship course. The front 9 is 100 years old with the back 9 being added later.
- Honey Creek Golf Club, 1323 Noble Lynx Dr., is an 18hole championship course with bent grass fairways that are prairie grass rough. Colorful and mature trees and views of the Ledges State Park surround the course.
- Seven Oaks Recreation, 1086 222nd Dr., is south of the Lincoln Highway, just off new Highway 30. It offers snowskiing, snowboarding, snowtubing, paintball, canoeing, kayaking, tube floats, tent camping, hiking, and mountain bike rentals.

Scenic Views

The view from the Kate Shelley Bridge overlooking the Des Moines River Valley is among the best in Iowa. Travelers on the Boone and Scenic Valley Railroad as it crosses the 156 foot tall Bass Point Creek High Bridge get up-close views of the Valley and the wildlife who call it home. Deer, turkeys, and eagles are often seen.

Visitors to the Ledges State Park will enjoy the beauty of the canyons and bluffs as well as the scenic overlook in the park.

Historical and Cultural Intrinsic Qualities

Buildings and Objects of Note

- Kate Shelley High Bridge is the highest double track railroad bridge in the U.S., just three miles west of Boone. It is 185 feet above the Des Moines River, with a length of 2,685 feet and named for Kate Shelley, who as a 15 year old crawled across the tracks to warn an oncoming train that a bridge has washed out on a stormy night in 1881. The bridge she crawled across was replaced in 1900 with a new iron bridge, but its length and height are the same as the original (42.0593212,-93.9693673).
- Boone and Scenic Valley Railroad's line first started out as a line to Fraser to transport coal. It was later electrified with a power plant at Fraser. The Interur-

- ban, as the electric line was known, thrived for quite a while until 1954, when flood water inundated the Fraser power plant. The electric capabilities were removed and diesel engine purchased instead. In 1968, the Chicago Northwestern bought the line and quickly discontinued it. A "Boone Railroad Society" was formed, purchased the line and gave their first rides in 1983. Today at 225 10th St., they offer picnic train rides, dinner rides, and group rides over breathtaking views of the Des Moines River Valley. The line also serves the industrial area to the east of town. The Chicago Northwestern drops cars for them to transport to businesses and back again to the C&NW. The BSVRR has steam, electric, and diesel engines they use.
- The James H. Andrew Railroad Museum, 225 10th St., has a large collection of memorabilia, a theater, and research library. The Museum is named for Mr. Andrew, who served as a quartermaster in the U.S. Army and was involved in shipping military supplies by rail. When he retired, he amassed a large collection of items. Some of the items on sale are track equipment, toy trains, dining room china, passenger train timetables, lanterns, and more.
- Boone Historical Society and Museums has four properties they oversee:
 - Boone County Museum, in the former Champion Memorial Masonic Temple at 602 Story St., has displays with Indian artifacts, Kate Shelley and the railroad, as well as wildlife and fish dioramas. The building was built in 1907.
 - Kate Shelley Memorial Park and Railroad Museum, outside of Moingona, a depot marks the spot where Kate arrived on that night when she saved a train. A video about Kate can be viewed inside the period depot, furnished as it would have been that fateful night. There are also hiking trails in the park (42.016609.-93.9371511).
 - Hickory Grove School is located at the corner of Lincoln Highway and J Ave., just west of the Battin Chapel Church complex. It was built in 1889 and



Boone and Scenic Valley Railroad



Hickory Grove School (left) and the Mamie Dowd Eisenhower Birthplace are two of the historic sites managed by the Boone Historical Society

- operated until 1956. Located at the Don Williams Recreation Area initially, it was moved to its present location in 2006 (42.0377595,-93.9891203).
- Mamie Dowd Eisenhower Birthplace, 709 Carroll St., is where the former first lady (wife of President Dwight D. Eisenhower) was born in 1896. She and her family moved to Cedar Rapids when she was an infant and later to Colorado. She never lost touch with her extended family in Boone. The home was moved across the street in 1975 to save it from being demolished by concerned citizens who restored it. The property has a detached summer kitchen and carriage house.
- A 1921 Sears and Roebuck Kit home was built in Boone.
 The Sears Starlight was the most popular style and was
 available through a catalog purchase. The design offered two bedrooms, a kitchen, living room, pantry,
 dining room, and front porch. Buyers could pick options of with or without a bathroom. Another Sears
 house was moved from Beaver to Ogden near the roller
 rink.
- Legend has it that other buildings were moved around such as the Marion Street gas station moved to E26 and a depot moved to Boone from Berkeley.
- Madrid Mining Museum, 1090 W. 2nd St., has a life-size replica of a portion of a coal mine and a scale model of one of the area coal mines. The towns of Boonehill, Fraser, Moingona, and Madrid were known for their coal mines. Eventually they were all tapped out, causing the towns of Boonehill, and Fraser to disappear. On Highway 17 in Madrid, there is a statue of a coal miner. (41.8747874,-93.8156773). Madrid is the oldest town in Boone County.
 - The town of Beaver is almost a ghost town as it is the last town in Boone County on the Lincoln Highway. It has one functional business, the grain elevator, and a population of 48 in 2010. The remains of "Spark's

- Garage" can be seen.
- The Iowa Barn Foundation Tour once stopped at the Good Barn at 787 210th St. Legend has it the owner, C.G. Good, bought the world-famous Belgian horse at the 1915 World's Fair for \$47,000. He was used as a service stud and when he died, Good (following a European custom) had him buried in the stall of the stud barn, standing up. It took several men several days to dig the grave (42.0492312,-94.0191331).

Cultural Groups

Boone, being a railroad town, saw and still sees its share of hobos riding the rails. Hobos often make camp where ever they can and make "hobo stew" in large barrels. Whatever the group has to offer is added to the stew for everyone to enjoy. They have their own language and leave trail markers for others to know which businesses and homes will offer them food or shelter.

Between 1910 and 1945, Italians and Croatians immigrated to the Madrid area to work in the coal mines. Another coal mining town, Fraser, had a large African American population who worked in the mines and the town had a larger population than Boone.


Development of the Lincoln Highway in Boone County

In 1929, as the city of Ogden was paving their portion of the Lincoln Highway through their main street, someone stepped in to the wet concrete.

From George Franza's book,

"Realizing the mix was still fluid, he hesitated, then proceeded across the paving as fast as he could, and probably ducked into a saloon before anyone caught onto what he'd done."

These foot prints were filled in with a different mix as



1921 Sears Catalog House

to not cause accidents to motor or foot traffic. They are still visible, but fading. Repairs and resurfacing to the street have occurred over the years, but stopped short of covering the foot prints.

Recently, a long-time citizen stepped forward and said he had created those footprints in his youth, but told no one because he did not want to get in trouble. The city has salvaged the footprints to place them in a public park for all to enjoy for years to come. The street was repaved in 2016.



The famous Ogden footprints

Wineries and Breweries

Snus Hill Winery, north of Madrid at 2183 320th St., was begun in 1999 and now creates 18 wines. There is a large banquet room with a dance floor (41.8926074, -93.7400444).

Events

Pufferbilly Days are held in September in Boone. "Pufferbilly" is a slang term for a small old-time steam engine. Boone is a railroad town and they pay homage to their railroad history. The festivities include a quilt show, craft fair, motorcycle show, fireworks, bands, food stands and much more.

The Farm Progress Show is a biannual event with over 500 farm related exhibitors. It is the largest outdoor logo event with field demonstration, manufacturers, and suppliers. The 100-acre site at the junctions of Highway 30 and 17 also houses the Central Iowa Expo Center.

Stratford Bluegrass Festival (not on the Lincoln Highway) is held in July in the Stratford City Park. Groups perform, but jamming welcomed.

Colleges and Universities

Des Moines Area Community College (DMACC) began in the Des Moines Metro in 1966 and built its main campus in Ankeny in 1968. By 1969, it expanded with its campus in Boone when the college bought the Boone Junior College. Expansion continued with the Urban campus in 1973, Carroll Campus in 1979, Newton Campus in 1993, and West Campus in 2001. The college has grown as a response to

the 21st Century renaissance of interest in career and technology degrees.

New Technology along the Lincoln Highway

Wind turbines are allowed in Boone County, but ordinances limit the height and power for land less than one acre.

Famous People along the Lincoln Highway

Mamie Geneva Doud Eisehnhower, born in 1896, married Dwight D. Eisenhower at the age of 19. They moved around frequently between military postings. She served as First Lady 1953-1961 when Dwight was elected President of the United States.

John "Hard Rock Kid" Mislen, hobo, was a five-time Hobo King at Hobo Days in Britt, Iowa. He lived in New Hampton, but died on his annual trek through Ogden on his way to the celebration. He is buried in Ogden. Over 150 people attended his funeral including Fry Pan Jack, Sparky Smith, and Virginia Slim.





First Lady Mamie Doud Eisenhower and John "Hard Rock Kid" Mislen

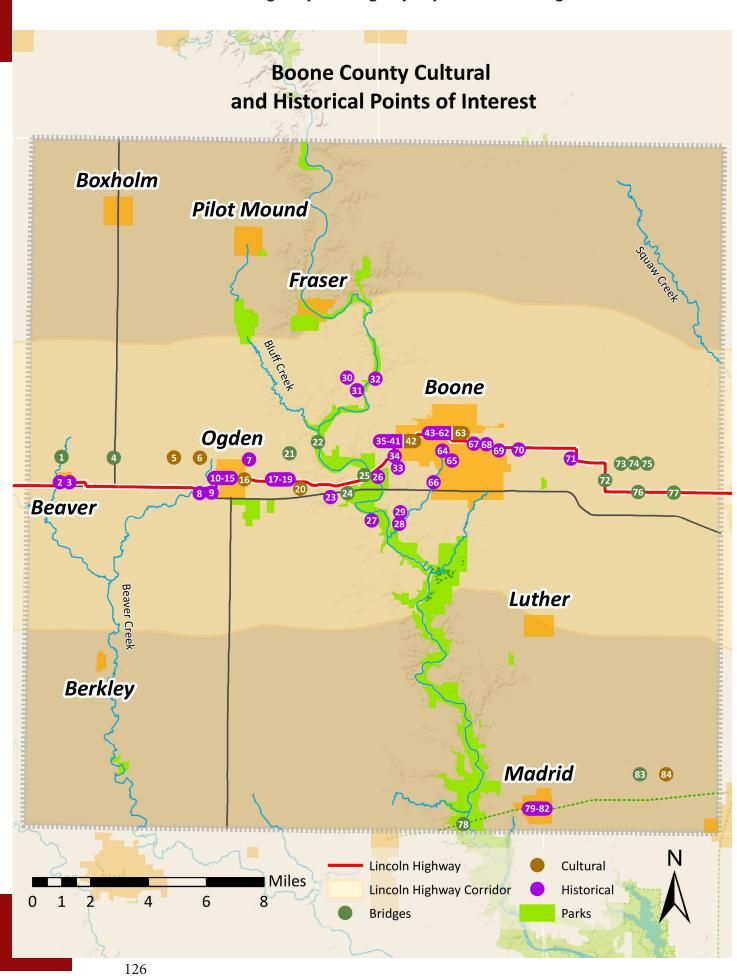




National Register of Historic Places (NRHP)

County	City	Name	Location
Boone	Boone	Barkley, Alonzo J. and Flora, House	326 Boone St.
Boone	Ogden	Beaver Creek Bridge	210th St. over Beaver Cr.
Boone	Madrid	Big Creek Bridge	2110 300th St. over Big Cr.
Boone	Madrid	Big Creek Bridge 2	2130 320th St. over Big Cr.
Boone	Boone	Boone Bridge	Old US 30 over Des Moines R.
Boone	Boone	Boone Bridge 2	1000 200th St. over Des Moines R.
Boone	Boone	Boone County Courthouse	N. State and W. 2nd Sts.
Boone	Boone	Boone Viaduct	W. of Boone
Boone	Madrid	Cassel, Carl and Ulrika Dalander, House	415 W. 2nd St.
Boone	Boone	Champlin Memorial Masonic Temple	602 Story St.
Boone	Boone	Ericson Public Library	702 Greene St.
Boone	Boone	First National Bank	8th and Story Sts.
Boone	Boone	Herman, John H., House	711 S. Story St.
Boone	Boone	Perrigo-Holmes House	721 Carroll St.
Boone	Boone	Riekenberg, J. H., House	310 N. Tama St.
Boone	Ridgeport	Squaw Creek Bridge	120th St. and V Ave. over Squaw Cr.
Boone	Ridgeport	Squaw Creek Bridge 2	110th St. and V Ave. over Squaw Cr.
Boone	Boone	Stoll Building Works	824 Allen St.

Boone County Natural, Recreational, and Scenic Points of Interest Rhoades Acres Boxholm **Pilot Mound** Barkley Fraser State Forest Don Williams Recreation Area Holst State Forest Boone Saylorville 👝 Ogden WMA 1 14 Beaver Harrier Marsh WPA Ledges State Park Luther Мссоу WMA Long Refuge Berkley Saylorville Lake Buffalo Grove Madrid Ankeny to **Woodward Trail** Miles Lincoln Highway Natural Scenic 0 1.25 2.5 5 7.5 10 Lincoln Highway Corridor Recreational · · · · Trails 1 Landscape Character, Beaver 8 Kate Shelley Trail, Boone County 16 Camp Sacajawea, Fraser 2 Landscape Character, Ogden 9 Honey Creek Scenic Area, 17-19 Landscape Character, Boone County 3 Lincoln Prairie Park, Ogden **Boone County** 20 Suburban Views, Boone County 4 Landscape Character, Ogden 10 Camp Hantesa, Boone County 21 Camp Mitigwa, Woodward 5 Seven Oaks Recreation, Boone 11 Honey Creek Golf Club, Boone 22 Sportsman Access, Boone County 12 Boone Speedway, Boone 23 Iowa Arboretum, Madrid County 6 Saylorville Wildlife Area Access, 13 McHose Park, Boone 24 4-H Center, Madrid **Boone County** 14 Cedar Pointe Golf Course, Boone 25 Dogwood Access, Madrid 7 Riverbend Access, Boone County 15 Industrial Views, Boone 26 High Trestle Trail, Madrid

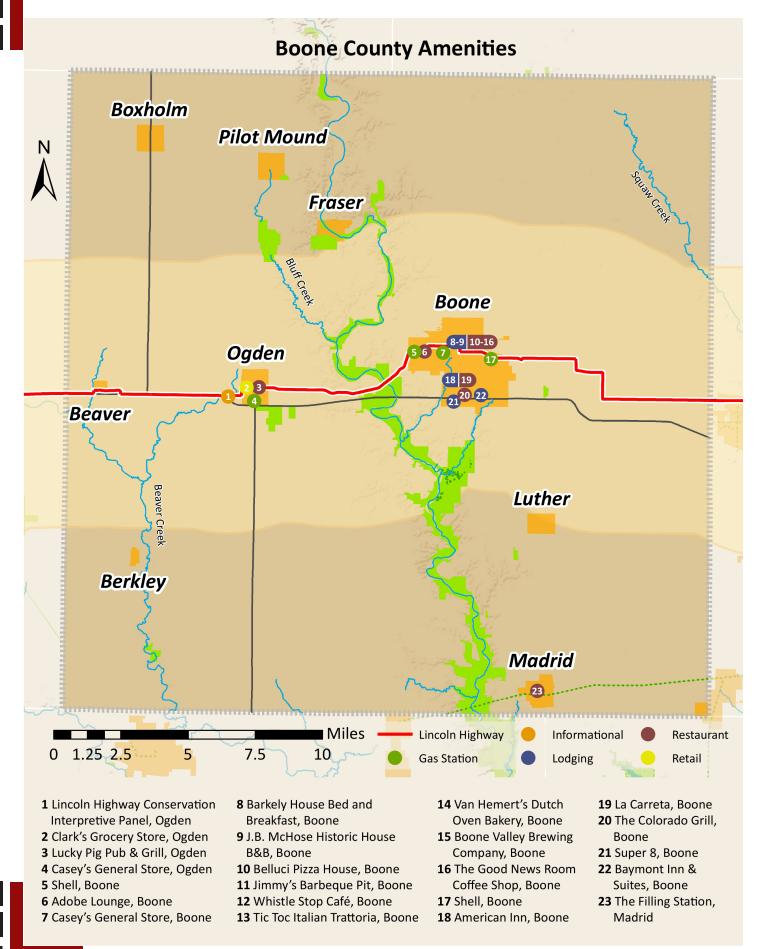


Boone County Cultural and Historical Points of Interest

- 1 Marsh Arch (Rainbow) Bridge, Beaver
- 2 Beaver Post Office, Beaver
- 3 Spark's Garage, Beaver
- 4 "L" Bridge, Boone County
- 5-6 Architectural Character, Ogden
- 7 The Good Barn, Ogden
- **8** Boy Scout Marker Moved from Unknown Location, Ogden
- 9 Concrete Curbing, Ogden
- 10 Hobo John "Hard Rock Kid" Burial Site
- **11** Footprints in Concrete (Partially Removed for Installation in a Park), Ogden
- 12 Old Standard Station, Ogden
- 13 Former Motorcourt, Ogden
- 14 Former Maid Rite, Ogden
- 15 Historic Downtown, Ogden
- 16 Residential Character, Ogden
- 17 Burma Shave Signs, Ogden
- 18 Battin Chapel Complex, Ogden
- **19** Hickory Grove School, Ogden
- 20 Architectural Character, Boone County
- 21 Camelback Bridge, Boone County
- 22 Kate Shelley High Bridge, Boone County
- 23 Danger Hill, Boone County
- **24** Abandoned Route with Bridges, Boone County
- 25 Des Moines River Bridge, Boone County
- **26** Abandoned Route and Rose Ferry Bridge Remains, Boone
- 27 Kate Shelley Railroad Depot, Boone
- 28 "Biggest Tree" in Boone County, Boone
- 29 Honey Creek Bridge Site, Boone
- **30** Restored Brick Standalone Station and "Standard Gas" Sign, Boone County
- 31 Milton Lott's Grave Site, Boone County
- **32** Boom Town Iowa (John Fitzsimmon's Museum of Old Mining Bldgs), Boone County
- **33** Sacred Heart Cemetery (Kate Shelley Grave Site), Boone
- 34 Abandoned Route, Boone
- 35 Lincoln Highway Sign, Boone
- **36** Shale Pile (On Private Property, May Be Seen from Mamie Eisenhower Ave), Boone
- 37 Canopy Gas Station, Boone
- 38 Lincoln Highway Boy Scout Marker, Boone
- 39 Boone County Courthouse, Boone

- 40 32nd Infantry Monument, Boone
- 41 Freedom Rock (At Courthouse), Boone
- 42 Industrial Architecture, Boone
- **43** Boone and Scenic Valley Railroad and James H. Andrew Railroad Museum, Boone
- 44 Former Capri Motel, Boone
- 45 Former Don and Ray's Body Shop, Boone
- 46 Former Small Gas Station, Boone
- 47 Lincoln Highway Marker, Boone
- 48 Hotel Buildings, Boone
- 49 Kruck Plumbing, Boone
- 50 Boone Railroad Depot, Boone
- 51 Stoll Bottling Works, Boone
- 52 Barkley House Bed and Breakfast, Boone
- 53 J.H. Riekenberg House, Boone
- 54 Boone History Center, Boone
- 55 First National Bank, Boone
- 56 Ericson Public Library, Boone
- 57 Mamie Doud Eisenhower Birthplace, Boone
- 58 Perrigo-Holmes House, Boone
- 59 Iowa Suffragist Parade Marker, Boone
- 60 J.B. McHose Historic Home B&B, Boone
- 61 Former Mondt Hotel, Boone
- 62 Former Livery Stable, Boone
- 63 Boone Valley Brewing Company, Boone
- 64 Linwood Park Cemetery, Boone
- 65 John H. Herman House, Boone
- 66 Theodore Roosevelt Statue, Boone
- **67** Former Machine and Welding Shop, Boone
- 68 Topper Motel, Boone
- 69 Lincoln Highway Marker, Boone
- 70 Former Green Gables Cabin Site, Boone
- 71 Boone Grain Elevators, Boone County
- 72-77 Concrete Culvert, Boone County
- 78 High Trestle Trail Bridge, Madrid
- 79 Madrid Mining Museum, Madrid
- **80** Carl and Ulrika Dalander Cassel House, Madrid
- 81 Madrid History & Clay Castle, Madrid
- **82** The Filling Station (Former Gas Station),
- 83 Big Creek Bridge (2), Boone County
- **84** Snus Hill Vineyard & Winery (and Old Corn Crib), Madrid







Subsection 11: Greene County

The Lincoln Highway travels through four communities in Greene County: Grand Junction, Jefferson, Scranton, and Ralston.

Archaeological, Natural, Recreational, and Scenic Intrinsic Qualities

Background

As with other central lowa counties, Greene County has its share of Native American artifacts in its museum as the Raccoon River and in the surrounding area were used for camps and transportation. Indian mounds are located around the county as well. There are ten pioneer cemeteries cared for by the Greene County Pioneer Cemetery Commission, with restoration beginning in 1990. Some of the cemeteries are in the middle of fields and not always accessible to the public.

Early settlers found coal in the southern part of the county near Rippey and Angus, neither on the Lincoln Highway. Keystone Coal Company opened two mines in Angus between 1878 and 1887. By 1887, some of the mines were tapped out. Keystone developed new mines south of Rippey and continued them on into the 20th Century. Keystone was joined by Snake Creek Coal Company and Buckeye Cola Company.

Sand and gravel was mined, mostly along the Raccoon River Valley and used for local roads. The railroad operated a pit for several years until the turn of the century. Spring Lake formed in that pit and is now used for fishing.

Many creeks and rivers travel through Greene County. The largest is the Raccoon River. Others are: East and West Beaver Creek, Hardin Creek, and Otter Creek.

The land in Greene County was found good for farming, once the wetlands were drained. Under lowa code, drainage ditches were created and are under the control of

the Board of Supervisors unless the trustees of the district have elected their own trustees. The districts must maintain the original capacity and landowners, not the county, owns and pays for all maintenance and repairs. Independent contractors hired by the trustees perform the work and bill the district.

Greene County land scores a 76.4 in the Corn Suitability Rating, which is the 5th highest county in Iowa. This is an indicator of the suitability of the soil for row crops. A map of Iowa CSR ratings can be found in Appendix H.

Wildlife and Natural Areas

- Bristol Wildlife Area is 120 acres with hunting (in season) and home to waterfowl and pheasants (42.042431,-94.474798).
- Daubendiek Park, on W. Russell, on the west side of Jefferson, just west of the waste water treatment plant, has a .66 mile walking and hiking trail placed in a natural setting of prairie grasses and wildflowers. It has a shelter house, restrooms, and a jetty for fishing. (42.0053471.-94.389237).
- Dunbar Slough Wildlife Management Area, three miles SW of Scranton, is 2,135 acres of shallow marsh and prairie. It is home to waterfowl, rabbit, and dove (41.9873858,-94.6079293).
- Goose Lake Wildlife Management Area is 464 acres of shallow marsh land and home to pheasants, waterfowl, and rabbits (42.1138201,-94.6079293).
- Hyde Park is 57 acres along the North Raccoon River that is mostly forested. It has 28 electric camping sites and unlimited primitive sites as well as a concrete boat ramp, fishing riffle, sledding hill, and shelter house (42.1127559,-94.5040019).
- McMahon Access is 261 acres of timber with stream fishing, boat ramp, hunting, shooting range, historic site, and facilities for handicapped. Hunting is allowed (in season) and the area is home to squirrels, rabbits, and deer (42.0297723,-94.504019).
- Perkins Prairie is 30 acres of remnant prairie, south-



Dunbar Slough Wildlife Management Area

west of Jefferson near Seven Hills Park. Carroll Perkins donated this land that is rare virgin prairie as 1/10 of 1% of prairie remains in Iowa. A burn of the prairie is done every other year and invasive species kept out. Seed collection is done in the fall (41.992131,-94.396998).

- Pound Pits Wildlife Area is three miles north of Grand Junction on Hwy 144. It is 155 acres of timber/brush, wetlands, and crop ground. It is home to pheasants, waterfowl, small game, fur bearers, and deer. Butterick Creek runs through the wildlife area and there are five former gravel pits with variety of species for fishing (42.0710351,-94.242412).
- Spring Lake Park near Grand Junction is 240 acres with camping, electricity, drinking water, showers, flush and pit toilets, picnicking, hiking trails, swimming beach, 50-acre pond fishing, boat ramp, baseball diamonds, and winter sports (42.070515.-94.2918279).
- The Thomas Jefferson Gardens are located just off the square in Jefferson, lowa. It was created to connect and honor agriculture, education, and the accomplishments of Thomas Jefferson with Green County.
- Tipton Prairie, a remnant prairie, is owned by Greene County Conservation and located on E 57 and P Ave., between Cooper and Rippey. It is named for a nearby neighbor. The four-acre prairie with its assemblage of grasses, flowers, insects, birds, and soil organisms has been there for 7,000 years. It is maintained through burning, mowing sumac, and holding back trees (41.92690,-94.33890).

Lakes/Ponds

Spring Lake was created by an abandoned railroad gravel pit as it filled naturally (42.070515,-94.2940166). The Raccoon River system, East and West Beaver creek, Hardin Creek, and Otter Creek run through Greene County.

Other Locations of Note

Deal's Orchard, 1102 244th St., is a third-generation apple orchard with 45 acres of trees and 25 variations of apples. Other fresh produce such as cherries, tomatoes, sweet corn and pump-



Deal's Orchard

kins is available. Every

year 25,000-30,000 gallons of apple cider is produced and sold by the Orchard. Located three miles west of the Lincoln Highway and ¼ mile south (42.0025216, -94.4317851).

- Finn Pond is 56 acres, managed by the DNR, is a natural marsh and upland that allows hunting (in season) and is home to waterfowl, rabbits, and pheasants. (42.0320859,-94.4214739).
- Snake Creek Marsh, P46 & W Ave., is 480 acres managed by the DNR with marsh and upland. It is home to waterfowl, pheasants, and rabbits (41.9707431, -94.21375313).
- Squirrel Hollow Wildlife Area is 147 acres with hiking trails, stream fishing, canoeing, hunting, and a Works Progress Administration (WPA) building site (41.9492618,-94.2942989).
- Waters Wildlife Area is 40 acres with hiking and stream fishing (42.029612,-94.300192).

Other Recreational Opportunities


- Henderson Park is 39 acres with camping, electricity, drinking water, pit toilets, picnicking, hiking trails, stream fishing, and a boat ramp (42.0022127, -94.2817426).
- Hill Golf Course at 1949 220th St. in Grand Junction is a nine-hole public course with a driving range.
- Jefferson Community Golf Course, 501 Greenwood Rd., has nine holes, a putting green, and clubhouse. It has a slope of 119 and a rating of 69.
- The Jefferson Municipal Pool is open seasonally at 710 Maple St.
- Lakeside Golf Club, 1896 205th St., is a public golf course with nine holes, a slope of 118, and a rating of 35.3.
- Raccoon River canoe access can be found at Hyde Park, Brown Bridge, McMahon Access, Henderson Park, Squirrel Hollow, and Adkins Bridge. The Jefferson Parks and Rec Department rents out canoes.
- Raccoon River Valley Trail is 145 acres that covers 12 miles of converted railroad right-of-way. The trail offers hiking and biking from Jefferson into Dallas County (42.015303,-94.368132).

- Seven Hills Park is an 80-acre sledding park with electricity, drinking water, pit toilets, picnicking, hiking trails, stream fishing, canoeing, hunting, and a historic site (42.002404,-94.383967).
- Spare Time Lanes and Lounge is a bowling alley at 701
 S. 10th St. in Jefferson that offers open and league bowling.
- Squirrel Hollow Park is the second oldest county park in Iowa and is listed on the National Register of Historic Places. The 56 acres has camping, electricity, drinking water, pit toilets, picnicking, hiking trails, stream fishing, boat ramp, and baseball diamonds. The focal point is the rock built shelter house on a bluff overlooking the Raccoon River (41.94927,-94.2899215).
- One of the newest additions to Greene County is the Wild Rose Casino and Resort at the intersection of Hwy 30 and Hwy 4. It features Lucky's Bar, Coaches Corner (restaurant), Cobblestone Hotel, and an Iowa Store.
- The Grand Junction Swimming Pool, 9th St., is a 50 year old facility with a baby pool, diving board, and a water slide.
- Misty Lanes in Grand Junction is a bowling alley established in 1981, located at 208 Main St. East.

Scenic Views

The view from the Mahanay Bell Tower is spectacular. On a clear day, you can see five to six counties and the Lincoln Highway travels as a ribbon in both east and west directions across the countryside. Another feature that can only be viewed from the tower is the rooftop art that has been placed on several downtown buildings.

lowa agricultural land offers many scenic views of the geometric patterns made with row crops and undulating hills. As the seasons change, so do the colors. The fresh green of late spring as crops and grasses spring to life are changed to golden yellows in the fall when the same crops



Rooftop art (left) can be seen from atop the Mahanay Bell Tower

mature and are ready for harvest. The brilliant white of winter snow changes the landscape yet again.

Historical and Cultural Intrinsic Qualities

Buildings and Objects of Note

Grand Junction


- Grand Junction has the Higgins Museum, the Kennedy Museum, and a Fire Department Museum, 107 Main St., all open by appointment only.
- The Greene County Lincoln Highway Museum, 201 Main St., is in downtown Grand Junction on the Lincoln Highway and is in the Watts building. It features many items from the first transcontinental road. On the east side of the building is a garden made in the shape of the United States with many plantings and garden art.
- The Watts Home, 1100 E. Main St., Grand Junction, was built in 1910 by a very successful business family, the Watts. The three-story building with 3,285 square feet of living was built on three acres of well-groomed land. It looked like a palace and had a carriage house, later converted to a rental residence. In 2011, it was sold at auction and the new owners hope to bring it back to its former glory.

Jefferson

- Abraham Lincoln Statue, 114 N. Chestnut, was given as a gift in 1918 from local resident E.B. Wilson to honor the first transcontinental highway across the nation. The Lincoln Highway travels directly in front of the statue outside the Greene County Courthouse.
- The A&W in Jefferson will be moving to a new location in 2016, but the original style building's fate is unknown.
- The Deep Rock Gas Station, E. Lincolnway and S. Cedar St, Jefferson, has been restored.
- The Gallup House, 703 S. Chestnut, was built in the 1900s and is an octagon-shaped boyhood home of George Gallop. It is on the National Register of Historic Places. It has been restored and is used for meetings and retreats.
- The Greene County Courthouse at 114 N. Chestnut was built in 1917 and has a domed rotunda with a stained glass ceiling. Offices are accessed through archways of marble that frame murals depicting the "progress of civilization as recorded in lowa."
- Greene County Historical Museum, at 219 E. Lincoln Way, houses information and historical items relating to the history of Greene County starting with the first settlers in 1849.
- Jefferson Public Library, 200 W. Lincolnway, is a 1903 Carnegie Library.
- The Lincoln Hotel, 117 E. Lincolnway, is near the square as is the former Lincoln Theater, 101 N. Chest-

nut, now housing the All Abilities Bike Shop.

Mahanay Bell Tower, 100 E. Lincolnway, is a 168foot tower built with 14 bells cast at world-famous Pettit and Fritzen Bell Foundry in the Netherlands. Mr. Floyd Mahanay had seen such a tower in Florida and wished to replicate it in Jefferson, Iowa. The tower was dedicated in 1966. A glass elevator rises up the 14 stories (120 feet) to the enclosed observation deck.



Abraham Lincoln statue outside the Greene County courthouse

On a clear day you can see five to six counties. It is open May-September and is located on the southwest corner of the Greene County Courthouse Plaza.

- The Milwaukee Depot, E. Lincolnway, is on the National Register of Historic Places and serves as the trailhead for the Raccoon River valley Trail. It is a restored depot with tourist information, Greene County artisans and craft displays, railroad memorabilia, picnic tables, gardens, and public restrooms (42.0151668, -94.3702592).
- Post offices were also used to display art through murals. The Jefferson Post office, 106 W. Harrison, has a mural done in 1938 called *The New Calf* by Tom Savage.
- RVP ~1875, 115 S. Wilson Ave., is one block south of the Square in Jefferson. Robby Pedersen, Master Furniture Maker, builds period furniture using only hand tools, techniques and finishes from that time period. His living history museum showcases over 100 of Robby's creations and the largest collection of hand tools. Tours, hands-on programs, and weekend workshops are available.
- Sally's Alley, east of 111 E. Lincolnway, is a quaint pocket park near the downtown square. It has a wrought iron railing and bronze plaque, bench, plantings, and a "little library" (42.015287,-94.3741175).
- The Telephone Museum, 105 W. Harrison St., is one block south of the square in the basement of the Jefferson Telecom building. It is one of the first museums ever dedicated to telephone preservation.
- Trailside Lodging offers two locations for a traveler along the 89-mile Raccoon River Valley Trail to stay.
 One is called the Old Lincolnway Hotel, 502 E. Lincolnway, and the other Little House on Russell.
- War Memorial Tank is located across the street from the Milwaukee Railroad depot and the Raccoon River Valley Trailhead. The tank was donated by the Army as a memorial to all land wars and was dedicated on November, 1998 (42.015299,-94.3681603).

 Doreen Wilbur Statue, Lincolnway and Vine, is located on the Lincoln Highway in Jefferson to honor her for receiving a gold medal in the 1972 summer Olympics. She placed first in the women's section of the first modern Olympics in Archery at the age of 42.

Scranton

 The Eberle Gas Station on Highway 25, outside of Scranton, is a good example of an early gas station.

Scranton Water Tower, Madison and Main, is the oldest working water tower in lowa and the ninth oldest in the U.S. It holds 48,000 gallons and is 148 feet high. In February 1907, water mains froze and men decided to light a fire under the tower to melt the ice away. The fire got out of control and men climbed



Scranton Water Tower

up to throw water down on the fire, only to fall inside the tower. One man helped the others too weak to grab the thrown rope. He lowered everyone down and was deemed the town's hero.

Greene County

There are four historic farm sites with historic barns in Greene County:

- McDonald Barn, 1756 F Ave., is actually has two historic barns. The one built in 1876 was blown across the road in a windstorm in 1898. Family picked up the pieces and rebuilt it in 1903. It has 12x12 foot mortise and peg boards (41.9712494,-94.6020235).
- Marland Acres, 527 240th St. (E53) outside of Scranton is on the south side of the Lincoln Highway. The weathered barn built in in 1890 was put together with wooden pegs (42.0083541.-94.5478345).
- Ausberger Barn on Parkland Ave. is west of Grand Junction and east of Jefferson on P Ave. that curves into Parkland Ave. It was built in 1906 and has a tenon and mortise construction. The center portion is pegged with a bridge truss system and a hay mow surrounds three sides of the barn (42.088606,-94.334805).
- Richards Barn at 2201 R Ave. is three miles south of the Lincoln Highway and has a 1930s milking barn with original stanchions and a drive-through hay mow. The horse barn has original stalls and houses grain bins and another haymow. The family is working on preserving

the crib, machine shed and chicken house. The original home, wash house, and cellar date back to 1874 (42.0367689,-94.3376857).

Cultural Groups

Early settlers created quilts using scrap material sewn together to create the coverings. Patterns were often very intricate. Today, we pay homage to this skill by painting quilt designs on barns. In Greene County, there are 20 such designs painted on a square frame over eight feet in size and placed on agriculture buildings around Greene County.

Greene County, like most lowa counties, is known for its civic-minded citizens. In 1900, the President of the Culture Club, a woman's society group, organized an "Art and Loan Exhibit" fundraiser to help establish a library. Funds from the Carnegie Foundation allowed for a building to be constructed in 1903 at 200 W. Lincolnway. In 1967, an addition greatly expanded the space for the collection and renovations to the facility were done in 1990.

Grand Junction has recently built the New Grand Junction Community Center with the help of Vision Iowa funds. It has an informal meeting room, small meeting room, large meeting room, and large kitchen to be used for community gatherings and events.

Greene County's community-minded citizens in Jefferson built the Greene County Community Center, 204 W. Harrison St. It houses basketball courts, racquetball courts, 100 meter walking track, an area for cardio and weight classes, a classroom, and meeting rooms.

The City of Scranton has also created a community center in a former school at 900 Eagle St. The gym has been restored and a commercial kitchen and different size meeting rooms were created in the former shop area and classrooms. A museum of memorabilia is in one classroom. The City Clerk's office and City Council meetings have been moved to this center too.

Vineyards, Wineries, and Breweries

John 15 Vineyard at 343 180th St., Scranton also has conference/event center, lodging, treehouse camping, 18-hole Par 3 pitch and putt golf, besides the vineyard. They produce grapes for jams and jellies, pies, grape juice, and syrup; but do not sell grapes to wineries (42.092624, -94.5874107).

Events

The Mahanay Bell Tower Festival is held every year in Jefferson in early June. In 2016, the festival will celebrate 50 years. Activities include craft and food vendors, car show,

free shows, beverage garden, nightly musical entertainment, and of course tours of the Mahanay Bell Tower.

Deal's Orchard Fall Festival is held the second weekend in October with live entertainment, food, and homemade apple pies.

Development of the Lincoln Highway in Greene County

Greene County residents saw the need for paving the Lincoln Highway and in 1919 paved a 6 $\frac{1}{2}$ mile stretch on either side of Jefferson. It was the first pavement in lowa paid with Federal Aid money and the second paved section of the Lincoln Highway in lowa. The first paved section was the "seedling mile" in Linn County and that was paid for by the Lincoln Highway Association.

With the many creeks and rivers in Greene County, it meant several bridges were built for the Lincoln Highway. Many of them still exist. After leaving Boone County, just on the west side of Beaver, is the L-Bridge (42.049098,-94.141557). Then to the west is the West Beaver Creek Lincoln Highway Bridge, in the Lions' Tree Club Park (42.0326309,-94.2086684). It was built in 1915. The Butterick Creek Bridge is next going west (42.015139,-94.325280), followed by the Hardin Creek Bridge (42.017929,-94.294317). The Tunnel Bridge and Eureka Bridge (42.012031,-94.4292613) are at the Raccoon River and the Union Pacific Railroad has a high trestle bridge over the Raccoon River. The Skew Bridge (42.049059,-94.620822) going over Otter Creek is near the Carroll County line.

In 1921, James Moss installed two markers with busts of Abraham Lincoln as a monument at the curve on E39 (Lincoln Highway) just north of Scranton. Mr. Moss was a decorated veteran who lost a leg in the Civil War (42.048836,-94.552115).

Greene County has many early Lincoln Highway-era buildings and businesses. Some are still intact like the Janco Motel and Tanning, 902 US 30, in Grand Junction and the Redwood Motel at 209 E. Gallup Rd. in Jefferson. Grand Junction has two canopy gas stations and there



Original Lincoln Highway bridge outside of Beaver in Greene County

are two in Jefferson. On the west side of Grand Junction is the remains of the Star Motel, Camp Cozy, and Dales Standard (42.0229441,-94.2421715).

There is an original Lincoln Highway marker installed by Boy Scouts at the corner of Lincoln Highway and Hwy 4 in Jefferson and one in Scranton at the gazebo on Main Street.



Moss marker outside of Scranton on the Lincoln Highway

When the a new Highway 30 route was created, deviating from the original Lincoln Highway just outside of Grand Junction, it left an odd-shaped piece of land with no apparent purpose. The Lions Club created the Lion's Club Tree Park on it and planted many trees. The Lincoln Highway Association added to the Park with many interpretive panels and a parking area. From this park, you can see three generations of the Lincoln Highway bridges crossing the Beaver Creek. One bridge, to the north, is in a field and owned by the Ausbergers. The railroad has its own bridge and the current Lincoln Highway Bridge is just to the south. Looking even further south, the new Highway 30 travels yet over another bridge. In 2016, this last bridge will be converted into a three-box culvert instead, when the overpass that takes new Highway30 over the Lincoln Highway is rebuilt. The Iowa DOT will be using Lincoln Highway elements and logo in this new overpass design.

Colleges and Universities

There are no colleges or universities in Greene County.

New Technology along the Lincoln Highway

Hardin Hilltop Wind Farm was built in 2007 to the north of Jefferson on Hwy 4 and was the first locally-owned wind farm. Seven partners own seven turbines. Iowa ranks second in wind production (Texas being first), but is first in the nation for share of energy derived from wind (20 percent). The Junction Hilltop Wind Farm was built in 2012 with nine partners owning five turbines.

A solar power "farm" has been built in 2015 in Grand Junction. Its 44 kw photovoltaic solar array is near the waste water lagoon on the east edge of Grand Junction. The power produced is being used by the new Grand Junction Community Center and help meet its goal to have net-zero energy cost.

Famous People along the Lincoln Highway

- George Horace Gallop, former resident, was an American statistician and invented the Gallop poll, a successful statistical method of survey sampling for measuring public opinion.
- Doreen Wilbur, born in 1930, was a gold medalist in archery at the 1972 Summer Olympics.
- Eva Leonard, a Ziegfeld Follies entertainer from Grand Junction. Her parents owned a business along the Lincoln Highway.
- Bryce Paup, born in 1968, was a football player from Scranton who played defensive end and outside linebacker for the Green Bay Packers, Buffalo Bills, Jacksonville Jaguars, and the Minnesota Vikings.
- Earl Wampler from Scranton, born in 1895, made his heavyweight boxing in 1930.



Eva Leonard and Joseph Gallup

National Register of Historic Places (NRHP)

County	City	Name	Location
Greene	Jefferson	Chicago, Milwaukee & St. Paul DepotJefferson	507 E. Lincoln Way
Greene	Grand Junction	Frantz Round Barn	Off US 30
Greene	Jefferson	Gallup, George H., House	703 S. Chestnut St.
Greene	Jefferson	Greene County Courthouse	E. Lincoln Way and Chestnut Sts.
Greene	Jefferson	Jefferson Square Commercial Historic District	Courthouse Sq. and fronting blocks of N. Wilson, N. Chest- nut, E. Lincoln, E. State & 115 S. Wilson Sts
Greene	Jefferson	Lincoln Highway Marker (1)	Address Restricted
Greene	Jefferson	Lincoln Highway Marker (2)	Jct. of Lincoln Way and Chest- nut Sts.
Greene	Jefferson	Lincoln HighwayButtrick's Creek Abandoned Segment	Approximately 3.5 mi. E of Jef- ferson on S side of Buttrick's Cr. bridge
Greene	Grand Junction	Lincoln HighwayButtrick's Creek to Grand Junction Seg- ment	From Buttrick's Cr. E to IA 144
Greene	Grand Junction	Lincoln HighwayGrand Junc- tion Segment	Through and 1 mi. E of Grand Junction, S of Chicago & Northwestern RR tracks
Greene	Grand Junction	Lincoln HighwayLittle Beaver Creek Bridge	2.5 mi. E and 1 mi. N of Grand Junction across Little Beaver Cr.
Greene	Jefferson	Lincoln HighwayRaccoon River Rural Segment	Co. Rd. E53 approximately 0.1 mi. W of Jefferson City limits, going W across Raccoon R.
Greene	Grand Junction	Lincoln HighwayWest Beaver Creek Abandoned Segment	Approximately 1 mi. E of Grand Junction between Chi- cago & Northwestern RR tracks and US 30
Greene	Scranton	Lincoln HighwayWest Greene County Rural Segment	N from jct. of IA 25 and US 30, approximately 0.5 mi. N of Scranton, then W to jct. with US 30
Greene	Jefferson	Lincoln Statue	Jct. of Lincoln Way and Chest- nut Sts.
Greene	Jefferson	Squirrel Hollow County Park Historic District	E bank of N. Raccoon R. SE of Jefferson
Greene	Churdan	` St. Patrick's Catholic Church, Cedar	4 mi. W of Churdan on E 19, .5 mi. N on gravel rd.

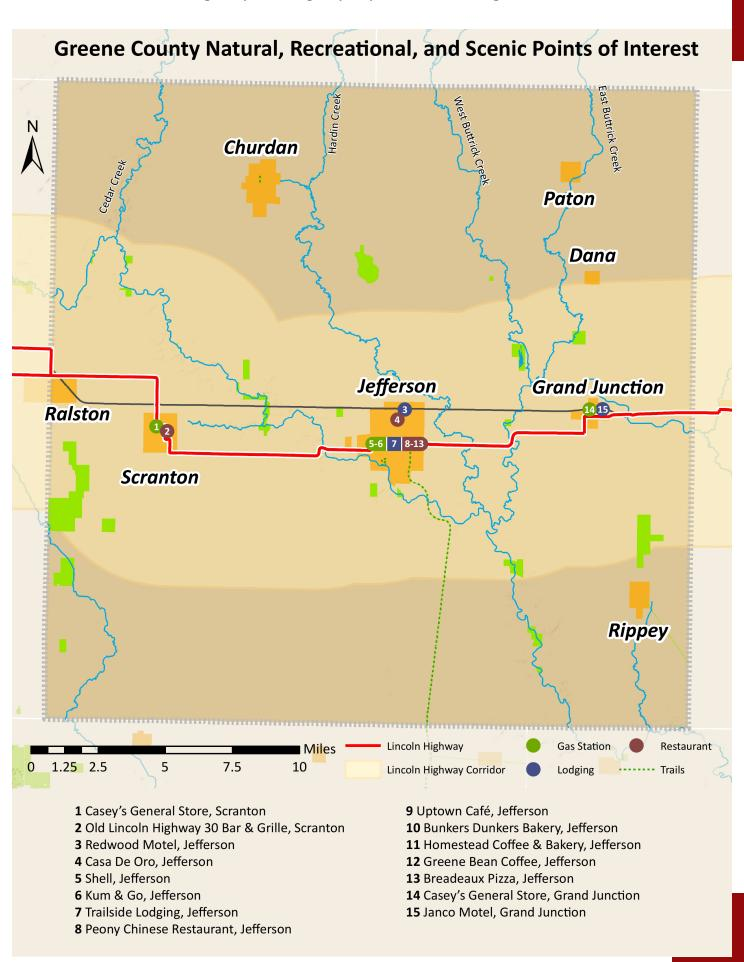
Greene County Natural, Recreational, and Scenic Points of Interest Churdan Paton Hyde Goose Lake Dana Park WMA Scheuermann Wildlife Area Prairie Pound Pits Spring Lake Bristol State Park Wildlife Area Jefferson **Grand Junction** 3 McMahon Raiston Access Scranton Seven 15 Hills Park Snak<mark>e C</mark>reek Dunbar Slough Marsh WMA **WPA** Squirrel Hollow Wildlife Area Raccoon River Rippey Willow Adkins Valley Trail Wildlife Area **Bridge Access** Rippey Access Lincoln Highway Recreational 1.25 2.5 5 7.5 10 Lincoln Highway Corridor Scenic Natural 8 Sally's Alley, Jeffersonn 20 Grand Junction 1 Pond Park, Scranton 14 Henderson Park, Jefferson 2 Community Center, Scranton 9 Greene County Community **15** Perkins Prairie, Jefferson Swimming Pool, **Grand Junction** 3 McMahon State Wildlife Center, Jefferson 16 Landscape Character, Management Area, Scranton **10** Jefferson Municipal Pool, **Grand Junction** 21 Lakeside Golf Club, 4 Prairie Area, Jefferson Jefferson 17 Hill Golf Course, **Jefferson 5** Landscape Character, Jefferson 11 Russell Park, Jefferson 22 Raccoon River Valley **Grand Junction 6** Washington Park, Jefferson 12 Daubendiek Park, Jefferson 18 Lincoln Highway Garden, Trail, Jefferson 7 Spare Time Lanes & Lounge, 13 Jefferson Community Golf **Grand Junction** 23 Squirrel Hollow Park, Jefferson Course, Jefferson 19 Misty Lanes, Grand Junction Jefferson



Greene County Cultural and Historical Points of Interest

- 1 Skew Bridge, Ralston
- 2-3 Concrete Culvert, Ralston
- 4 Burma Shave Signs, Ralston
- 5 Concrete Culvert, Greene County
- 6-7 Moss Marker/Corner, Greene County
- 8 Super-Elevated Curve, Greene County
- 9 Concrete Culvert, Scranton
- 10-12 Gas Station, Scranton
- 13 Auto Garage, Scranton
- 14 Scranton Water Tower, Scranton
- 15 Lincoln Highway Boy Scout Marker, Scranton
- 16 Highway Commission Garage, Scranton
- 17 Marland Acres, Scranton
- 18 Concrete Culvert, Scranton
- 19 Concrete Field Markers, Scranton
- 20 Concrete Culvert, Scranton
- 21 Scranton Grain Elevators, Scranton
- 22 Concrete Field Markers, Scranton
- 23-25 Concrete Culvert, Greene County
- **26** Architectural Character (Old Garage with a "Portage Tire" Sign), Greene County
- 27 Eureka Bridge Abandoned Segment, Jefferson
- 28 Abandoned Motel, Jefferson
- 29 Danger Hill, Jefferson
- 30 Concrete Field Markers, Jefferson
- 31 Quirks Cabin Court, Jefferson
- 32 Deal's Orchard, Jefferson
- 33 Eureka Bridge, Jefferson
- **34** Concrete Culvert, Jefferson
- 35 Wild Rose Casino & Resort, Jefferson
- 36 Mural, Jefferson
- 37 Thomas Jefferson Gardens, Jefferson
- 38 Mahanay Bell Tower, Jefferson
- 39 Mural in Post Office, Jefferson
- 40 Doreen Wilbur Statue, Jefferson
- 41 Rooftop Art, Jefferson
- 42 Mural in Greene County Courthouse, Jefferson
- 43 Book Body Shop, Jefferson
- 44 A & W Drive-In (CLOSED), Jefferson
- 45 Cabin Court, Jefferson
- 46 Canopy Gas Station, Jefferson
- **47** Lincoln Marker, Jefferson
- 48 Deep Rock Station (Pete and Paul's), Jefferson
- 49 Lincoln Marker, Jefferson
- 50 Lincoln Statue, Jefferson
- **51** Lincoln Building (Old Lincoln Hotel), Jefferson
- 52 Jefferson Cemetery, Jefferson
- 53 ILHA Offices, Jefferson

- 54 Chicago, Milwaukee, and St. Paul Depot, Jefferson
- 55 Greene County Courthouse, Jefferson
- **56** Greene County Historical Museum, Jefferson
- **57** Jefferson Public Library, Jefferson
- 58 Lincoln Theater (All Abilities Cycles), Jefferson
- 59 RVP 1875, Jefferson
- 60 Telephone Museum, Jefferson
- 61 War Memorial Tank, Jefferson
- **62** Lincoln Highway Boy Scout Marker (Near Fire Station), Jefferson
- **63** Cabin from Former Green Gables (403 W Lincoln Way), Jefferson
- 64 George H. Gallup House, Jefferson
- 65 Concrete Field Markers, Greene County
- 66 Burma Shave Signs, Greene County
- 67 Buttrick Creek Abandoned Segment, Jefferson
- 68 Grand Junction Cemetery, Grand Junction
- 69 Former Site of Camp Cozy, Star Motel, Grand Junction
- 70 Gas Station, Grand Junction
- 71 Highway Maintenance Building, Grand Junction
- **72** West Beaver Creek Abandoned Segment, Grand Junction
- 73 Gas Station and Garage, Grand Junction
- 74 Lincoln Highway Marker, Grand Junction
- 75 Three-Gas-Station Corner, Grand Junction
- 76 Downtown, Grand Junction
- 77 Greene County Lincoln Highway Museum, Grand Junction
- 78 Watts Home, Grand Junction
- 79 Fire Department Museum, Grand Junction
- **80** Lincoln Highway Boy Scout Marker (Near LH Garden), Grand Junction
- 81 Residential Character, Grand Junction
- 82 Lion's Club Park Bridges, Grand Junction
- 83 Lion's Club Park, Grand Junction
- 84 Abandoned Gas Station, Grand Junction
- 85 Railroad Crossing, Grand Junction
- **86** West Beaver Creek Abandoned Segment, Grand Junction
- 87 Little Beaver Creek Bridge, Grand Junction
- 88 Wooden Rail Culvert, Grand Junction
- 89 McDonald Barn, Scranton
- 90 Trestle Bridge on Raccoon River Valley Trail, Jefferson
- 91 St. Patrick's Catholic Church, Churdan
- 92 John 15 Vineyard, Scranton
- 93 Ausberger Barn, Jefferson
- 94 Richards Barn, Jefferson





Subsection 12: Carroll County

The Lincoln Highway travels through four communities in Carroll County: Ralston, Glidden, Carroll, and Arcadia.

Archaeological, Natural, Recreational, and Scenic Intrinsic Qualities

Background

Carrollton was the first county seat until the railroad built to the north and west and a new town developed nearby, called Carroll City. In 1875, the name was changed to Carroll. As Carrollton's population declined, the county seat was moved to Carroll. Many of the buildings in Carrollton were then moved to the country to be used as stables and outbuildings. Today, the Carrollton Community Heritage Club oversees the Carrollton Cemetery and hopes to restore the prairie and buildings to tell the story of early settlers and the Carrollton community.

A warpath existed north and south through Carroll County to divide the Meskwaki and Pottawattamie from the Sioux. Sioux warriors chased a buffalo over the line and a battle broke out. Reports were that 300 Pottawattamie hid in ambush on the southeast side of Swan Lake and 700 Sioux advanced from the west. Rifles were used at first until they gave out, then bows and arrows, and finally tomahawks in hand-to-hand battle. It was a fight until the end. Only three Pottawattamie and one Sioux survived.

The Carroll County Museum has an Indian peace pipe, moccasins from the 1800s, arrowheads, tomahawk heads, and stone tools, among other artifacts in their collection.

Carroll County, Nature, and the Lincoln Highway

The Missouri and Mississippi Divide is located west of the town of Arcadia. It is marked at a roadside park, with a large rock monument and DOT Historic Sign. The location of the M and M Divide, as it is called, is among the highest elevations in the state at 1429 feet above sea level. The

rivers and streams on the east side flow southeasterly to the Mississippi River and the rivers and streams to the west flow southwesterly to the Missouri River.

In 1867, after the Civil War, the Chicago Northwestern Railroad entered Council Bluffs and established a switch station to the east, called Eastside (no longer exists) and a town on the west side, called Westside (still exists). In the middle, was what the railroad called Tip-Top. A wealthy New Englander traveling from CA to NY was so impressed with the area that he bought 4,000 acres, platted the town, and persuaded the railroad to rename it from Tip-Top to Arcadia.

Wildlife/Natural Areas

Swan Lake State Park is a 510-acre multi-use park with a 110-acre lake. It offers hiking, picnicking, fishing, skiing, swimming beach, boat ramp, tent and trailer camping, electricity (30 amps), baseball, cross country skiing, bridle and snowmobile trails, winter sports, nature center, Farmstead Museum, wildlife exhibit, drinking water, showers, flush toilets, facilities for handicapped.

Sauk Rail Trail (42.034328,-94.847567) runs from Swan Lake State Park to Black Hawk State Park. It is 33 miles of native prairies, wetlands, farmland, and timber areas. Most of it is on an abandoned rail bed and railroad right-of-way. The 250 acres offers hiking, cross country skiing, winter sports, and hunting in certain sections (Permit required for hunting access).

Rivers/Lakes/Ponds

Swan Lake is the largest lake in Carroll County (42.034934,-94.8563644).

Branches of the Raccoon River run through the county and the major species of fish is the channel catfish. Other minor species are Bullhead, Smallmouth Bass, Flathead Catfish, and Walleye. Eagles often nest along the Raccoon



Sauk Rail Trail

River system in Carroll County.

The Raccoon River south of Carroll is good for canoeing, but may have areas where portage is desired. A low head dam near Adel in Dallas County requires portage.

Other Locations of Note

- Dickson Timber north of Glidden on N50 (Velvet Ave.)
 is a forest preserve with 12 electrical campsites for
 RVs, eight electrical equestrian campsites, and tent
 camping available. If too muddy, the equestrian trail
 might be closed (42.1171908,-94.6924445).
- Great Western Park, west of Birch Ave. in SW corner of Manning (not on the Lincoln Highway), is managed by the Carroll County Conservation and has a 12 acre, 14 foot deep lake and offers fishing, boat ramp, shelter house, modern restrooms, play grounds, walking trails, campground with water and electric hook-ups. The shooting range is closed during pheasant season (41.900893,-95.079634).
- Hazelton Wildlife Area is two acres and allows no hunting (42.06943,-94.78082).
- Mid-Prairie Park is 17 acres with stream fishing and hunting (42.0700452,-94.8978565).
- Bob VanHorne, Glidden, is a big game hunter and has a wildlife collection he likes to share with visitors to Carroll County.
- Swan Lake State Park, 22676 Swan Lake Trail, is the trail head for the Sauk Rail Trail (42.034099, -94.8514317).

Other Locations of Note

- Glidden Aquatic Center, corner of Hwy 30 and Arizona St., opened in 2015 and has zero depth entry, sprays, children's play structure, fume slide, family slide, diving area, lap swimming, basketball, and concessions.
- Carroll Aquatic Center, 600 E. 11th St., has two 41-foot speed slides, one- and three-meter diving boards, zero

- depth entry, drop slide, basketball hoop, playground area, lounge areas, concessions, and locker rooms.
- Carroll County Rec Center, 716 N. Grant Rd., has an indoor pool, basketball courts, racquetball courts, weight and cardio equipment, and ping-pong.
- Carroll Country Club, 20069 Olympic Ave., is a championship-style 18-hole course with a full-length driving range, putting green, and short game chipping area. It also has a private swimming pool, restaurant, and bar.
- Carroll Municipal Golf Course, 112 E. 5th St., an 18-hole course with par 71 for men and par 72 for women.
 There is a club house with snack and beverages and a golf shop.
- Manning has a shooting range in Great Western Park.

Scenic Views

Carroll County has some of the highest elevations in the state and the locals call one high point north of town on Hwy 71, Mount Moses. No one is sure how it got its name. One theory is that an Indian battle might have occurred there, but no documentation exists to support that. In the past, young people found it to be a good lover's area. Today, it is not used so much for that reason as the residents in the recently built nursing home have a direct view of Mount Moses.

As with other Lincoln Highway counties, the changing seasons bring new colors. The lush greens of spring and summer turn to golden hues as harvest season arrives in the fall. There are a lot of grassy miles used for animals to graze and the row crops create their own geometric patterns.

Historical and Cultural Intrinsic Qualities

Buildings and Objects of Note

 Glidden was the birthplace of Merle D. Hay, the first lowa soldier killed in WWI. He is buried in the Glidden cemetery, along the Lincoln Highway, with a mon-



Merle D. Hay Memorial

ument in his honor (42.0639304,-94.739226).

• The Carnegie Library, 123 E. 6th St., on the corner of Lincoln Highway and Court St. in Carroll, is now home to the Carroll County Historical Society. The Society also manages a log cabin and school house in Graham Park, 8th and Grant Rd., and Farmstead Museum, 22676 Swan Lake Dr., at Swan Lake State Park.



Carroll Depot


- The Carroll Depot, at 112 E. 5th St., just to the south of the Lincoln Highway, was designed by Charles Sumner Frost. He designed over 200 railroad depots for the Chicago Northwestern Railroad, the Chicago Navy Pier, and Navy Pier terminal. The Depot burned in 1867, was rebuilt in 1896, and restored in 1990. It is used as an office for the Carroll Chamber of Commerce.
- The Carroll Stadium was built in Merchant's Park in 1949 for Carroll's semi-pro baseball team, the Merchants. The team played from the late 1940s into the 1950s and won a championship in 1953. The stadium was a unique site for high school baseball games and hosts many tournaments each year including the state baseball championships in the 1990s to 2005.
- The Chamber of Commerce and Carroll County Museum have brochures available for a driving tour of the south part of Carroll. It includes the former county fairgrounds and the cemetery. The cemetery is divided into the City of Carroll Cemetery and the Catholic side. The cemetery is surrounded by a WPA (Works Progress Administration) built rock wall. There are two WPA buildings inside the cemetery for the sexton to use and a WPA Veterans' Monument in the south side of the cemetery. On the east side, are other war monuments created to look like WPA work.
- The Lakers Basketball Court was installed in Veteran Memorial Park, 2100 N. Grant Rd., in Carroll to commemorate the 50th year of a near-fatal crash of the then Minnesota Lakers. In 1960, a DC-3 plane carrying ten Minnesota Lakers and 13 others made an emergency landing in a cornfield near Carroll. All survived. Just a year before, Richie Valens and Buddy Holly died in a crash near Clear Lake, Iowa.
- A trapper's cabin was brought into Graham Park, 8th and Grant Rd., near the Raccoon River in Carroll, and is open by appointment. It was originally located near Coon Rapids, in the southeast corner of the county.
 - The Carroll Historic Preservation Commission offers a walking tour on the north side of the City of Carroll.

- The Commission is in a three-year program to place plaques on buildings with the history and a picture of what the building used to look like. At this time Adams St. is completed, and other streets are in the process.
- The old Wittrock Auto dealership, at 218 W. 6th St. in Carroll, is located on the Lincoln Highway. It has been re-purposed as the home of the Santa Maria Winery complete with a tasting room, restaurant, and large and small conference rooms.
- Manning, a community in the southwest corner of the county, imported a German Hausbarn that was brought over from Germany and reassembled in Manning in 1999. It is located in the Hausbarn and Heritage Park at 12196 311th St. (41.904906,-95.0522027).
- Manning also has the Leet-Hessler farmstead with eight farm buildings from 1910, within the Hausbarn and Heritage Park, showcasing early farm life in the area.
- A Freedom Rock has been painted in Manning to honor veterans. Located in the Hausbarn and Heritage Park.
- Lanesboro is in the very northeastern corner of the county and is home to Esther's Gas Station, a Standard Oil station that has been restored.

Cultural Groups

Catholic Influence

In 1908, Father Joseph Keumper started the St. Angela Domestic Institute as an all-girl boarding school designed to educate women in the art of Christian Homemaking. It continued until 1954. Under Father Lenz, ten area parishes invested in and supported a new non-tuition, coed high school called Carroll-Kuemper. Catholic grade schools began consolidating in 1964 and by 1976 all K-8 Catholic schools in Carroll County were merged into one Catholic School.



Bootlegging History

Carroll County is known for its connection to bootlegging during the Prohibition years. The Wartime Prohibition Act was passed in 1918 and went into effect on July 1, 1919 on what was known as the "Thirsty First." Around 1920, Templeton residents, in a town directly south of Carroll and a little west, they crafted a bootlegged keg whisky that soon found its way to Chicago and into the hands of Al Capone. It became his personal favorite and was called the Good Stuff. Even after he was sentenced for tax evasion and sent to Alcatraz, rumors were the Good Stuff still made its way to Capone.

In an article by Bob Saar in the spring 2015 Edible Iowa,

"Carroll County, Iowa is synonymous with bootlegging. Folks around there are reluctant to give names, dates, or details about the whisky-making for which the town of Templeton and surrounding area is famous...One anonymous person said, 'The Templeton Rye I knew was bootlegged. I remember adults talking about it; brewed in people's chicken coops. They'd have false floors in their garages. They also brewed it in the basement of the Catholic Church- everybody was in on it. The way you'd get a bottle was, you'd go to your barber and say "Can you get me some?" You never mentioned what. So the barber would go to the baker, who'd go to the candlestick maker, and it would go around like this until it finally got to the person who knew where it was."

Folks say 350 barrels of hooch took the train to Chicago each day, straight to Al Capone. There were at least 30 Templeton-area rye whisky recipes at one time.' Families would pass down the recipe. 'These weren't bad people. They made whisky to save their farms and back in the old, old days, to feed the kids. They'd give you the shirts off their backs.

In a cemetery in Carroll and in one in Templeton, there are headstones with hidden compartments to afford the bootleggers a place to hide the Good Stuff.

Quakers and the Underground Railroad

To the south of Glidden, there once was a large Quaker population. The Quakers were known to help operate the Underground Railroad. One family story is that the Farmstead home, in Swan Lake State Park, was part of the Underground Railroad. The basement had both an inside and outside entrance. Usually homes were built with just an outside entrance, so it helps add credence to the family legend.

Arts in Carroll

The arts are important in Carroll.

All Strings Attached, 1208 Hwy
30W (SuiteH1), is a
non-profit organization specializing
in music education.
Rebecca Windshitl
has 39 years of experience as a music
educator and spe-



All Strings Attached

cializes in the violin, viola, cello, and bass. Individuals may perform as part of string ensembles, jazz band, or orchestra.

- Artworks Studio, 512 N. Adams St., offers classes for three years old and up. Painting, jewelry making, and card making are just some of what is offered. Artists can also schedule studio time.
- Serendipity Acting Studio, 425 US 30 #310, offers youth and adult acting classes.
- Fusion Dance, 1111 Plaza Dr., offers youth dance classes.
- Renee's Dance and Tumble, 519-521 N. Main St., offers dancing and tumbling classes to youth.

Wineries and Breweries

Santa Maria Winery, 218 W. 6th St., started as a home business for John Guinan in Omaha. He and his wife moved to Carroll and started winery outside of town. One day they drove by the old Wittrock Auto dealership and thought it would make a nice winery, event center, and tasting room. And it has. Santa Maria bottles a Lincoln Highway wine, a semi-sweet wine with a refreshing cherry, raspberry, and wild plum flavors with a pleasant smooth finish.

There are two current distilleries in Carroll County, Templeton Rye and Iowa Legendary Rye. Templeton Rye, 209

E. 3rd St., began in 2001 in Templeton as Scott Bush's idea to bring back the skill of whisky making and selling it to the public. He partnered with Meryl Kerkhoff, the son of Alphonse Kerkhoff, one of the most prolific Prohibition-er



hoff, one of the most Templeton Rye was said to be a favorite prolific Prohibition-era of Al Capone during the Prohibition Era

prolific Prohibition-era producers of the Good

Stuff. By 2006, they had 68 barrels aged for four years and ready to be bottled and shelved legally for the public.

Iowa Legendary Rye, 707 N. Main St. in Carroll, is owned

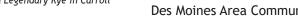
by Lisa and Richard Eggers. They use rye from Carroll County farmers and cook it in small batches to preserve the original taste.

and a street dance.

Legendary States

Events

- Carrollfest is held in August with crafts, art, farmers market, car show, tennis tournament, sand volleyball tournament, and evening bands.
- Carroll Amateur Golf Championship is held every June at the Carroll Country Club.
- Carroll, Iowa RPM (Revolutions Per Minute) Car Club is a group of motorheads interested in classic and vintage automobiles. Every July they hold a car show in Carroll.
- A rural Carroll county resident hosts an annual Harvest Party. He does threshing, makes butter apple cider, and other farming the old-time way. It is by invitation only and held near Maple River to the north and west of Carroll.
- Manning's Kinderfest is held every June. The celebration has been going for over 130 years and is believed to be lowa's oldest heritage celebration. Events include a parade, games, and contests.
- Manning's Oktoberfest is at the Hausbarn and Heritage Park with music and dancing.
- Manning also holds the Weihnachtfest in November, on the Friday after Thanksgiving. The celebration includes a lighted parade, lighting of Main Street, Festival of Trees, holiday music, and the arrival of Santa Claus.
- Coon Rapids hosts the Carroll County Fair every July



Des Moines Area Community College built its Carroll campus in 1979, after establishing its main campus in Ankeny in 1968. Other campuses are in Boone (1969), Urban Des Moines (1973), Newton (1993), and West Des Moines (2001).

with 4-H and FFA exhibits, commercial exhibits, Bill

Coon Rapids is home to Figure 8 Racing at the fair-

grounds on Saturdays in June and July. Race classes

are rear wheel drive, front wheel drive, and stock rear



wheel drive.

Riley Talent Show, and a parade.

New Technology along the Lincoln Highway

The City of Ralston (on the Lincoln Highway,) with part in Carroll County and part in Greene County, has an ethanol plant producing 12 million gallons of bio-diesel per year since 2001.

The Carroll Area Wind Farm, owned by the New Jersey Resources Clean Energy Ventures (NJRCEV), can be seen from the Lincoln Highway at the north side of Carroll. It is built on 1,000 acres of rural ag land and the power sold to MidAmerican Energy who supply energy to customers in lowa, Illinois, and South Dakota. The farm has a total capacity of 20 megawatts.

Famous People along the Lincoln Highway

- Lance Cade, professional wrestler.
- Adam Haluska, professional basketball player.
- Ken Henderson, major league baseball player 1965-1980.



Manning Oktoberfest Celebration





Adam Haluska (left) and Ken Henderson



County	City	Name	Location
Carroll	Carroll	American Express Build- ingCarroll	Jct of N. West and W. Fifth Sts.
Carroll	Coon Rapids	Armour Creameries Poultry House	218 5th Ave. S.
Carroll	Carroll	Carnegie Library Building	125 E. 6th St.
Carroll	Carroll	Chicago & Northwestern Passenger Depot and Baggage RoomCarroll	Jct. N. West and W. Fifth Sts.
Carroll	Coon Rapids	Coon Rapids Bridge	Sumpter Ave. over Middle Raccoon R.
Carroll	Lanesboro	Fobes Octagon Barn	IA 286
Carroll	Carroll	Kittyhawk Avenue Bridge	Kittyhawk Ave. over unnamed stream
Carroll	Manning	Leet, William A., and Frederick Hassler Farmstead District	12196 311th St.
Carroll	Carroll	Olympic Avenue Bridge	Olympic Avenue over unnamed stream
Carroll	Carroll	Quail Avenue Bridge	Quail Ave. over unnamed stream
Carroll	Carroll	Robin Avenue Bridge	Robin Ave. over unnamed stream
Carroll	Carroll	Storm Creek Bridge	Phoenix Ave. over Storm Cr.
Carroll	Carroll	Storm Creek Bridge 2	190th St. over Storm Cr.

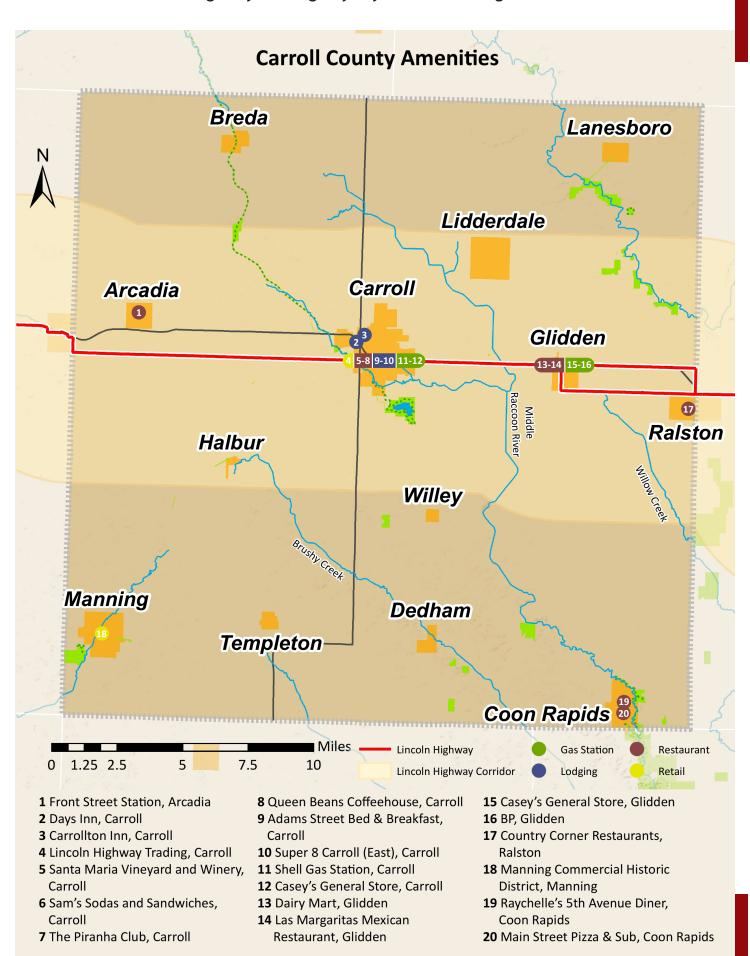
Carroll County Natural, Recreational, and Scenic Points of Interest Breda Lanesboro Artesian Lake WMA Lidderdale Hazelbrush **WMA** Dickson Timber Arcadia Sauk Rail Carroll Richey Trail Access 11 12 Glidden Raccoon Rive Swan Lake Middle State Park Ralston Halbur Willey Tigges North Wildlife Area Manning Dedham Middle Raccoon River Access **Templeton** Daniel Davis Riverside Timber Western Park Park Tigges South Wildlife Area Coon Rapids Miles Lincoln Highway Recreational **Bridges** 1.25 2.5 5 7.5 10 Lincoln Highway Corridor Natural Scenic 1 Concrete Culvert, Arcadia 11 Mount Moses, Carroll 19 Olympic Avenue Bridge, Carroll 2 Landscape Character, Westside 12 Carroll Municipal Golf Course, 3 Missouri and Mississippi Divide, Carroll 20 Storm Creek Bridge, Carroll County 13 Graham Park, Carroll 21 Robin Avenue Bridge, Carroll County 4 Concrete Culvert, Carroll County 14 Carroll Aquatic Center, Carroll 22 Storm Creek Bridge (2), Carroll 5 Culvert, Carroll County 15 Graham Athletic District, Carroll County 6 Bridge, Carroll County 16 Carroll Recreation Center, Carroll 23 Glidden Aquatic Center, Glidden 7-9 Concrete Culvert, Carroll County 17 Sauk Rail Trail, Carroll 24 Concrete Culvert, Glidden 10 Kittyhawk Avenue Bridge, Carroll **18** Carroll Country Club, Carroll 25 Small Arched Bridge, Glidden



Carroll County Cultural and Historical Points of Interest

- 1 Architectural Character, Carroll County
- 2 Architectural Character, Carroll County
- 3 Architectural Character, Carroll County
- 4 Architectural Character, Carroll County
- 5 Architectural Character, Carroll County
- 6 Architectural Character, Carroll County
- 7 Landscape Character, Carroll
- 8 Agricultural Industry, Carroll
- 9 Lakers Basketball Court, Carroll
- 10 Serendipity Acting Studio, Carroll
- 11 Fusion Dance, Carroll
- 12 Artworks Studio, Carroll
- 13 Renee's Dance and Tumble, Carroll
- 14 Iowa Legendary Rye, Carroll
- 15 Industrial Character, Carroll
- **16** Lincoln Highway Marker, Carroll
- 17 Carroll Chamber of Commerce, Carroll
- 18 Lincoln Highway Sign, Carroll
- 19 Industrial Character, Carroll
- 20 Carnegie Library, Carroll
- **21** Chicago & Northwestern Passenger Depot and Baggage Room, Carroll
- **22** Old Wittrock Auto Dealership (Santa Maria Winery), Carroll
- 23 Lincoln Highway Trading, Carroll
- 24 Trapper's Log Cabin
- 25 Farmstead Museum, Carroll
- 26 Quail Avenue Bridge, Carroll
- 27 Landscape Character, Carroll
- 28 Glidden Cemetery, Glidden
- 29 Merle Hay Memorial, Glidden
- 30 Dairy Mart, Glidden
- **31** Concrete Lincoln Highway Marker Post, Glidden

- **32** Hotel, Glidden
- **33** Former Franzwa Garage, Glidden
- **34** Concrete Fence Post and Property Marker, Glidden
- 35 Abandoned Farmstead, Glidden
- **36** Concrete Fence Post and Driveway Markers, Glidden
- 37 Architectural Character, Glidden
- **38** Railroad Crossing, Ralston
- 39 Gregory Corner, Ralston
- 40 Architectural Character, Ralston
- 41 Driveway and Fence Line Markers, Ralson
- 42 East Gregory Marker, Ralston
- **43** Manning Commercial Historic District, Manning
- 44 Kinderfest, Manning
- **45** 26th Annual Show & Shine Car Show, Manning
- **46** 9th Annual Midwest Old Iron Tractor Ride & Fun Day, Manning
- 47 Weihachtsfest, Manning
- 48 Octoberfest, Manning
- **49** William A. Leet and Frederick Hassler Farmstead District, Manning
- 50 Manning Hausbarn Heritage Park, Manning
- **51** Templeton Rye, Templeton
- **52** Carroll County Fairgrounds, Coon Rapids
- **53** Armour Creameries Poultry House, Coon Rapids
- 54 Fobes Octagon Barn, Lanesboro





Subsection 13: Crawford County

The Lincoln Highway travels through five communities in Crawford County: Westside, Vail, Denison, Arion, and Dow City.

Archaeological, Natural, Recreational, and Scenic Intrinsic Qualities

Background

The earliest sign of humans in Crawford County was found at the M.A.D. site when archeologists found evidence that tobacco was cultivated here during the Late Woodland Period (500-1700AD).

Crawford County was once a part of the Empires of three great European powers- Spain, England, and France. They did not like to govern this land that was hunting grounds at various times for the Sioux, Omaha, Otoes, and occasionally Pottawattamie. Indians often camped along the Boyer River and campfire and bones from meat eaten around the campfire have been found.

Fur traders on the Missouri River were the first white people in the area. President Jefferson sent Lewis and Clark to explore this new land and they camped at mouth of Boyer River, a popular spot for the fur traders. Lewis and Clark traveled westward. The Dragoons were also sent out to explore the land to the north, into Minnesota. A buffalo slaughter area from the Dragoons (lightly armed militia sent to the new territory to document the flora and fauna) was found in Crawford County.

After the land opened up for settlers coming west there became three sources of immigrants.

- 1. Natural flow of incoming from the East since 1849.
- 2. The Mormon migration to the west in 1846.
 - Promotion of the land of new frontier by Providence Western land Company of Providence, RI. The company purchased 70,000 acres and persuaded settlers to

purchase land to create a town. The county seat was to be located in the middle of the county and named for the company agent, Jesse Denison.

In 1862, the War Department recalled frontier troops, so it left Crawford County open to bands of Sioux and other Indian raiders. Forty Enfield rifles and rounds of ammunition were obtained from the state by residents to help tame the land and the equipment returned to the state after the war.

The notorious outlaws, Frank and Jesse James, eluded authorities for 16 years between the 1870s and 1880s. Some of their time was spent being laid up in Crawford County hills, near Stagecoach Road by Vail.

Crawford County, Nature, and the Lincoln Highway

Mr. Thomas Rae gives a description of the county when he first saw it in the spring of 1867:

"Between my home and Denison was the Butler farm and the Corbin farm at the sawmill site near Denison. There were few bridges, but many good fords. Where the creeks could not be forded, travelers were forced to go around to the head of the stream on the ridge, thus beginning the ridge roads for which the county is famous. These roads were but paths or trails, leading the most direct way between different homes. The scenery in the valley was very beautiful. Vegetation was luxurious, and the rolling prairie made a pretty sight. Outside of the few houses in the Paradise valley, there was nothing to be seen but open prairie, north, west, and east as far as the eye could reach. Across the valley to the south were the homes of several settlers."

As in other counties along the Lincoln Highway, the road follows the Union Pacific Railroad line. The Lincoln Highway also crosses the winding Boyer River at least four times before heading south into Harrison County.

Crawford County has the unique privilege of having the northern most point of the entire Lincoln Highway as it travels coast-to-coast. Crawford County lies to the west of the Missouri and Mississippi (M and M) Divide. All creeks and rivers in the county flow westward towards the Missouri River.

In 1910, eight landowners joined forces as a drainage district to alleviate flooding issues and paid 6.47 cents per cubic yard for excavation and re-channelized the Boyer River from 44 miles down to 11 miles. The Paradise Creek was also straightened out.

Just to the east of Denison, the first glimpse of terrace farming is seen. The different terraces created allow the farmers to grow crops on the otherwise dangerous hills for larger farm equipment and alleviates soil erosion.

Wildlife/Natural Areas

- Yellow Smoke Park, 2237 Yellow Smoke Rd., is 358 acres of grassland and woodlands with a four-mile paved trail, picnicking, hiking and biking trails, camping, primitive camping (ten sites), drinking and shower water, pit and modern toilets, trailer dump station, beach, bathhouse, swimming, concession stand, nature center, handicap accessible facilities, boat ramp, boating, canoeing, fishing pier, and fishing. The lake covers 40 acres and is 35 feet deep with Bluegill, Channel Catfish, Crappie and Largemouth Bass. Yellow Smoke Park is named for Chief Yellow Smoke of the Omaha Tribe who was the last keeper of the "sacred pole" previously displayed at the Smithsonian Museum (42.0300845, -95.3251832).
- Neal Moeller Environmental Education Center, in Yellow Smoke Park, has had a naturalist on staff since 1990 to educate the public on environmental issues. Inside the center are various displays portraying envi-



Neal Moeller Environmental Education Center inside Yellow Smoke Park

ronmental issues (42.0300845,-95.3251832).

- Newcom Dale Riggleman Natural Resource Area, four miles north of Deloit, is a 132 acres donated to Crawford County in 1998. There is 110 acres of natural prairie, 30 acres of timber. A dam was built to impound a six-acre pond stocked with Bluegill, Catfish, and Bass. The area is open for hunting and horseback riding (42.158480,-95.219851).
- Milwaukee Road Habitat was donated by Pheasants

- Forever in 1995. It is a one-mile stretch of former railroad property that preserves prairie remnants and wildlife habitat. Public hunting is allowed (41.945096, -95.4353746).
- Thul Woodland is a 320-acre woodland northwest of Ricketts. Since 2002, it has been owned by the Iowa Natural Heritage Foundation and managed by the Crawford County Conservation for timber preservation and public hunting (42.2346633,-95.7231821).

Lakes/Ponds

Yellow Smoke Park has a 40 acre lake (42.0312161, -95.8235524). Most water activities occur there or on the Boyer River.

Other Locations of Note

- Ahart/Rudd Natural Resource Area, near Dow City, is 92 acres with 20 acres of reestablished prairies and a seven-acre fishing pond. The area is home to pheasant, quail, deer, song birds and waterfowl. Hunting is allowed (41.9147322,-95.5353276).
- Bliesman Landing is north of Deloit with Boyer River access for canoeing and flat bottom boats. It also has snowmobile access (42.1194313,-95.2941627).
- Boyer River accesses closest to the Lincoln Highway are:
 - Fairground Access, 800 IA39, at the Denison fairgrounds allows entrance to the Boyer River for canoeing and flat bottom boats. Also has access for snowmobiles.
 - Arion Access is a carry-in only Boyer River access for canoes and flat bottom boats with snowmobile access as well (41.942750,-95.458782).
- The County Farm is 173 acres of upland and home to pheasants, quail, and deer. Hunting allowed in season. The original County Home was built on the east side of the Boyer River and after it burned down, it was rebuilt on the west side of the River. The original land became a park (41.9562966,-95.4644157).
- Nelson Park by Dow City is 80 acres with electricity, drinking water, pit toilets, picnicking, hiking trails, stream fishing, canoeing, and hunting (41.9398623, -95.5928011).
- Near the city of Vail there are two natural prairies preserved at local cemeteries, Vail Cemetery (42.0646493,-95.211512) and King Cemetery (42.1009131,-95.2409611).

Other Recreational Opportunities

 The Crawford County Speedway, 800 IA39, Denison, was once a horse track and is now transformed into a premier dirt racetrack. It has a 3/8 mile semi-banked oval. Racing classes include Modifieds, Sport Mods, Hobby Stocks, Stock Cars, and Sport Compacts.



- The Denison Aquatic Center at 70 North 16th St. has a six-lane indoor pool and a climate controlled sauna. The outdoor pool has a child's activity pool, frog waterslide, fountain, and bubbly geysers, a spacious sundeck, two 150- foot water slides, beach area, diving board, eight-hole mini-golf and sand volleyball court has something to offer to everyone.
- The Majestic Hills Golf Course is a public 18-hole course at Boulders Inn and Suites, 2505 Boulders Dr.

Scenic Views

The hills at Yellow Smoke Park and the hill by Job Corps, both at the east side of Denison, allows the viewer to look down on the Boyer River. While traveling the Lincoln Highway in the lowlands along the Boyer River as it winds around the country side and crisscrosses with the Highway is also picturesque. As the seasons change and the crops mature, the colors of vegetation also changes. Crab trees in the county blossom in the spring with pink, purple or white blossoms. The Loess Hills begin to form just to the west of Denison and are more predominant in Harrison and Pottawattamie Counties.

Historical and Cultural Intrinsic Qualities

Buildings and Objects of Note

- Within the city of Vail, a restored old gas station is located on the west side of the Lincoln Highway. A blue stripe was found around the building when sandblasting, indicating it was a Standard Station. Approximate building date is 1928. Owner, Mark Crampton, has plans to install gas pumps for out front and restore the interior. He will have open hours and photos inside for visitors to peruse.
- The Five Mile House outside of Westside, 2401 390th St., is the home of the "King Shoot," an annual shooting event (42.0760967,-95.0988811).
- The Donna Reed Performing Arts Center, 1305 Broad-



Donna Reed Performing Arts Center

- way, Denison, includes the Donna Reed Theatre, Museum and Reiney's Soda Fountain. The Center building was once an opera house. The soda fountain came from Fat Moe's Deli in Chicago. Donna Reed was a TV star (Donna Reed Show) and movie star (It's a Wonderful Life). Letters Donna wrote to a pen pal in Pennsylvania from 1934, as a high school senior, until the 1980s are on display.
- The McHenry's House, 1428 1st Ave. N, was built in 1885 and is now a museum. On display is their prize possession—Donna Reed's Academy Award for From Here to Eternity.
- Clarence Chamberlin's home is on the National Register of Historic Places. He worked as a jeweler in Denison and owned the first automobile in town. He had a knack for fixing electronics and joined the Army Signal Corp during World War I. After receiving his training, the war ended and he returned to the jewelry business in Denison. He worked as a chauffeur to a well-to-do businessman to and around the World's Fair when his love for flying was reignited. He worked as a "barnstormer," flying at low altitudes above towns to gather people's attention and as a fight instructor, airmail pilot, and aerial photographer. His most famous accomplishment was being the second man to pilot a fixed-wing aircraft across the Atlantic Ocean, from New York to the European mainland while carrying the first transcontinental passenger.
- Denison offers a walking tour of homes from the 1870s to the 1900s.
- Cronk's Café, 812 4th St. S, is now a landmark in Denison. The restaurant was started earlier when the Lincoln Highway was but a dirt path. In 1929, the business relocated to the present location on the Lincoln Highway. When L.J. Cronk bought the lot, he tore the home down that was on the property. Over the years, famous people have eaten at Cronk's such as Debbie Reynolds and Shelley Fabres when they were in town for the Donna Reed Festival (event has been discontinued). Politicians have stopped in while stumping for local, state and national contests.
- The Dow House Historical Site, 513S Prince St., Dow City, is a 13-room brick prairie farm home on four acres overlooking Dow City and the Boyer Valley. The home was completed in 1874 and became the area's social center as well as a haven for travelers. It is on the National Register of Historical Places and opens around Memorial Day through September. It has available drinking water, public toilets, picnicking, and facilities for the handicapped.
- Dow City Park, Prince and Park St., has a Rock Island Caboose, country schoolhouse, and town's original jail. Open in season for tours.

Cultural Groups

The population of Crawford County peaked in the 1930s



The McHenry House

with 21,028 residents. It declined somewhat and then since 1990 has started to climb again. Current population projections are around 17,500 residents. This may be due to the influx of Hispanic people. Currently, the Denison school is 51 percent Hispanic, with the state school average at 21 percent Hispanic. Diversity has brought with it many new restaurants and a Hispanic newspaper.

Although the census information does not reflect a large Asian group, those that have moved to the area have also opened restaurants with Burmese and Korea influences. Some Sudanese have also moved into Denison.

Wineries and Breweries

There are no wineries or breweries in Crawford County.

Events

- The town of Vail holds two annual events in September. The first is Vail Fun Days and the second is Back Road Bash in the schoolyard of the old elementary.
 Several country bands and individuals perform.
- Westside holds an annual Western Iowa Tractor Festival and the King Shoot, held the first Sunday in June.
 The area men belong to "Schuetzen Vernin," meaning shooting club, and have had this King Shoot event for over 100 years.
- "Red, White, and Boom" is the Fourth of July celebration in Denison, held at Yellow Smoke Park. Cardboard boat races, sand castle building contest, kid's carnival, and fireworks round out the day-long event.
- The Crawford County Fair is held in mid-July at the Fairgrounds in the northwest section of town. It features livestock shows, 4-H exhibits, a carnival, and grandstand events.
- · The Tri City BBQ Fest held in September in Deni-

- son brings in competitors from Omaha, Des Moines, and Sioux City to compete for \$10,000 in prizes and awards. There is a craft beer tent, carnival games, rodeo, petting zoo, pony rides, car show, historic tours, and street vendors.
- The town of Arion celebrates Buffalo Day the Sunday before Labor Day.

Development of the Lincoln Highway in Crawford County

The Lincoln Highway was created in 1913 and named for President Abraham Lincoln. He had ties to Crawford County as he was a land surveyor and received land in both Crawford and Tama County in Iowa as payment for his services during the Black Hawk Wars. His land in Crawford County was 120 acres in Goodwin Township, seven miles N of Denison on Hwy 59 and two miles east on I Ave. (a dirt road). The DOT historic marker sign routes the traveler on H Ave. as it is a graveled road in a little better condition, but the DAR marker, surrounded by a fence, is at the intersection of I Ave. and 230th St. (42.094682, -95.420208).

Dwight Eisenhower traveled through Crawford County in the 1919 Army Convoy that traveled the Lincoln Highway. One stop was in Denison, Iowa. Eisenhower later became the President of the United States. His Army trip on the Lincoln Highway has been credited as giving him the idea to create the interstate system we have today to move traffic quickly across the nation.

The Lincoln Highway became important in the economic development of Crawford Company when the Iowa Beef Processors started their rural meat operation in Denison. Collector streets brought the beef into Denison and the Lincoln Highway took the processed meat to Omaha and onto other markets.

Colleges and Universities

Western Iowa Technical Community College began in Sioux City in 1966. The Denison Campus at 111 North 35th was built in 1993. It houses a science lab, nursing lab, and HVAC lab, among other amenities for the students. Other campuses are in Cherokee, LeMars, Mapleton, and Sioux City.

Denison Job Corp Center at 10 Opportunity Dr. offers a no-cost education and career technical training program administered by the U.S. Department of Labor that helps young people ages 16-24 improve the quality of their lives through career technical and academic training. Job Corp is the nation's largest residential educational vocational training program for economically disadvantaged youth. The Denison Center, the only in lowa, has male and female dormitories, a cafeteria, and a wellness center.

Famous People along the Lincoln Highway

- Clarence Duncan Chamberlin, aviation pioneer.
- Chuck Darling, a member of the Olympic basketball team which won a gold medal in 1956.
- James E. Hansen, head of NASA's Goddard Institute for Space Studies.
- Donna Reed, Academy Award-winning actress.
- Brandon Scherff, offensive tackle for the Washington Redskins.
- L.M. Shaw, born in 1848 and died in 1932, was the 17th Governor of Iowa and United States Secretary of Treasury.

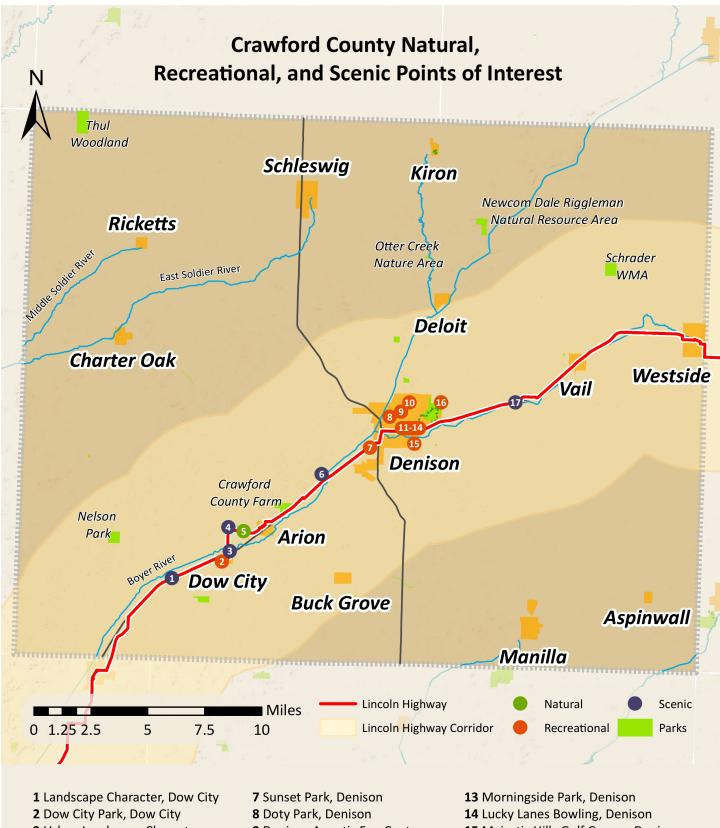


Clarence Chamberlin (left) and Donna Reed

National Register of Historic Places

<i>c</i> ,	C:	.,	, ,,
County	City	Name	Location
Crawford	Schleswig	Beaver Creek Bridge	180th St. be- tween B and C Aves. over Beaver Cr.
Crawford	Buck Grove	Buck Grove Bridge	Buck Creek Ave. over Buck Cr.
Crawford	Denison	Carey, John T. and Marietta (Greek) House	1502 1st Ave. N
Crawford	Denison	Chamberlin, Clarence D., House	1434 2nd Ave., S.
Crawford	Denison	Crawford County Court- house	Broadway between Ave. B and Ave. C
Crawford	Dow City	Dow House	Prince St. at S city limit
Crawford	Dunlap	Dunham, Z. T., Pioneer Stock Farm	IA 37, 1 mi. NW of Dunlap
Crawford	Charter Oak	East Soldier River Bridge	120th St. over East Soldier R.
Crawford	Manilla	Klondike Hotel	332 3rd St.
Crawford	Denison	McHenry, William A., House	1428 1st Ave., N.
Crawford	Manilla	Nishnabotna River Bridge	T Ave. over Nishnabotna R.
Crawford	Manilla	Nishnabotna River Bridge	310th St. be- tween X and Y Aves.
Crawford	Denison	Park Motel	803 4th Ave. S
Crawford	Denison	Yellow Smoke Park Bridge	Pedestrian path over unnamed stream





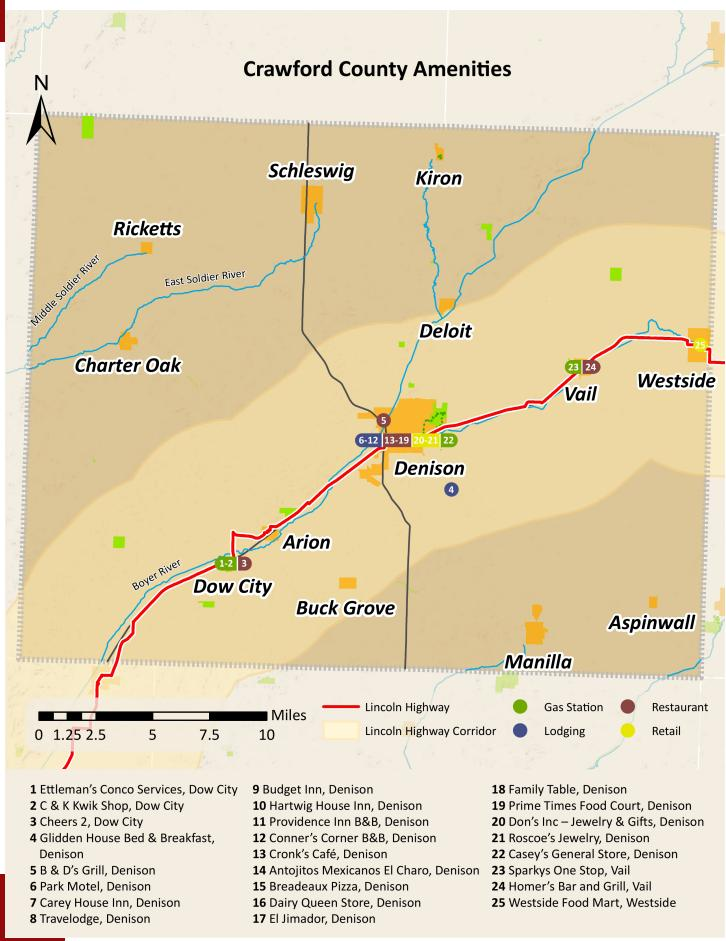
- **3** Urban Landscape Character, Dow City
- **4** Landscape Character, Arion
- 5 Roadside Vegetation, Arion
- 6 Landscape Character, Denison
- **9** Denison Aquatic Fun Center, Denison
- 10 Johnson Park, Denison
- 11 Union Park, Denison
- 12 Washington Park, Denison
- 15 Majestic Hills Golf Course, Denison
- **16** Neal Moeller Environmental Education Center, Denison
- 17 Landscape Character, Denison

Crawford County Cultural and Historical Points of Interest

- 1 Z.T. Dunham Pioneer Stock Farm, Dunlap
- 2-6 Architectural Character, Crawford County
- 7 Buck Grove Bridge, Buck Grove
- 8 Dow House Entry, Dow City
- 9 Dow City Church, Dow City
- 10 Abandoned Route, Arion
- 11 Concrete Culvert, Arion
- 12 Arion School, Arion
- 13 Arion Post Office, Arion
- 14 Arion Church, Arion
- 15 Architectural Character, Arion
- 16 Crawford County Home, Crawford County
- 17 Truss Bridge, Crawford County
- 18 Industrial Character, Crawford County
- 19-20 Architectural Character, Crawford County
- 21 Ramona Laubscher's Ranch (Little Red Schoolhouse), Denison
- 22 Architectural Character, Denison
- 23-24 Industrial Character, Denison
- 25 Historic Powerlines, Denison
- 26 Industrial Character, Denison
- 27 Oakland Cemetery, Denison
- 28 Crawford County Historical Society, Denison
- 29 Denison Fairgrounds, Denison
- 30 Crawford County Speedway, Denison
- **31** Team Ford Lincoln (Former Erickson Garage), Denison
- 32 Dalton Garage, Denison
- 33 Cabin Court, Denison
- 34 Ho Hum Motel, Denison
- 35 Cronk's Café, Denison
- 36 Abandoned Highway Segment, Denison
- 37 Garage, Denison
- **38** The Trees Motel, Denison
- 39 Commercial Building, Denison
- 40 Park Motel, Denison
- 41 Abandoned Highway Segment, Denison
- 42 McHenry House, Denison
- **43** Clarence D. Chamberlin House (Walking Tour of Homes), Denison
- 44 Carey House Inn, Denison
- **45** Crawford County Courthouse, Denison
- 46 Hayes Home*, Denison
- 47 O.A. Patterson Home*, Denison
- 48 Dr. Brannon Home*, Denison
- 49 CJ Soloman House*, Denison
- 50 TC McCarthy House*, Denison
- **51** J.C. Robinson House*, Denison
- **52** Dr DF Philbrook House*, Denison

- 53 Historical Home Built by Julius Balle*, Denison
- 54 Dr. DW Crabb Residence*, Denison
- 55 H. Hartwig Home*, Denison
- **56** ES Plimpton Home*, Denison
- 57 Barney Brodersen Home*, Denison
- 58 W.A. McHenry House*, Denison
- 59 ZT Hawk Home*, Denison
- 60 JW Hill Home*, Denison
- **61** PW Harding House*, Denison
- **62** TJ Garrison House*, Denison
- 63 E.J. Heston House*, Denison
- 64 Pfannebecker Funeral Home*, Denison
- 65 Detlefsen Apartment House*, Denison
- 66 J.P. Conner House*, Denison
- 67 C.F. Kuehnle Residence*, Denison
- 68 R.A. Romans House*, Denison
- 69 Charles Voss House*, Denison
- **70** Claus Scriver Residence*, Denison
- 71 M.E. Jones Residence*, Denison
- 72 Kelly Home*, Denison
- 73 John Menagh Home*, Denison
- 74 Col. Green Cottage*, Denison
- 75 George Sprecker Home*, Denison
- 76 Charles Bullock Residence*, Denison
- 77 G.L. Caswell Home*, Denison
- 78 Earnest Riepen House*, Denison
- 79 Rudolph Lehfeldt Home*, Denison
- 80 Industrial Architecture, Denison
- 81 Donna Reed Performing Arts Center, Denison
- 82 Red, White, and Boom (July 3rd), Denison
- 83 Tri City BBQ Fest (3rd Weekend in September), Denison
- 84 Western Iowa Tech Community College, Denison
- 85 Yellow Smoke Park Bridge, Denison
- 86 Gas Station, Vail
- 87 Gas Station and Garage, Vail
- 88 Grain Elevator, Vail
- 89 Abandoned Highway Segment, Crawford County
- 90 Healy (Garage), Westside
- 91 Garage, Westside
- 92 Westside Entry, Westside
- 93 Lincoln Statue, Westside
- 94 The Five Mile House, Westside
- 95 East Soldier River Bridge, Charter Oak
- 96 Abraham Lincoln Land, Crawford County
- 97 Beaver Creek Bridge, Schleswig
- 98 Nisnabotna River Bridge, Manilla
- 99 Klondike Hotel, Manilla

^{*} Denison Walking Tour of Homes





Subsection 14: Harrison County

The Lincoln Highway travels through four communities in Harrison County: Dunlap, Woodbine, Logan, and Missouri Valley.

Archaeological, Natural, Recreational, and Scenic Intrinsic Qualities

Background

The unique topography of Harrison County is the formation of the Loess Hills. After the last Ice Age, glaciers advanced into the middle of North America. The glaciers ground away at the rock below and formed a fine dust. As temperatures warmed and the glaciers retreated, the meltwaters and sediment flooded the Missouri River valley. Sediment deposited on the flood plain and created huge mud flats, which were exposed after the meltwaters receded. As it dried, strong westerly winds picked up the dust and were moved it over a vast area. The heavier, coarser silt was deposited close to the Missouri River flood plain forming vast dunes fields which were eventually stabilized by grass. The stabilized dunes were eroded into the corrugated bluffs of today. The narrow ridges (sometime only ten feet wide) drop 90 degrees in either direction for 60 feet. The soil has a yellow hue and is known as "sugar clay." It is very hard when dry, but has no cohesion when wet. The only other location in the world with significant loess soil is in Shaanxi, China.

One of the area's most well-known archaeological sites is near Pigsah, in the north central part of Harrison County and within the Loess Hills. Excavation there shows bison were hunted and killed in large numbers during the Archaic time period, between 10,000 and 5,000 years ago.

The Missouri River borders the western side of Harrison County and gives it a winding border to Nebraska. Rivers inside the county and flowing westerly to the Missouri River are the Boyer, Willow, Soldier, Little Sioux, Pigeon, and

Mosquito. Because of the rivers, lush hills, wild grapes and other berries, and abundance of wildlife, many early peoples found Harrison County to be a desirable place to live. Wild roses and tall prairie grass covered the hills.

Later the Sioux, Sac and Fox, Omaha, Winnebago, and Pottawattamie found the Missouri River area good for hunting and camping. Many Native American trails ran between the hills and were simply indentures made in the surface of the soil, but the trampling of horses feet and the end of poles lashed to the backs of horses to carry teepees, provisions or the ill.

Indian mounds have been found in Harrison County. One location has six mounds all 90' in diameter and 15' high all lain in a direct line. Another location has 12 mounds with exactly the same dimensions and same intervening spaces between the mounds. Another mound location included finding hatchets, stone hammers, sledges, pieces of pottery, copper, ornamental tools, and drinking cups. An old Indian trail passed about 20 feet from of these mounds locations.

In Raglan Township in 1914, while constructing a fence line, a grave containing a dozen Native American skeletons was found.

In a washout, 25 feet from the surface, a preserved cedar tree was exposed that was 20" in diameter. Over this stood a large oak tree, four foot in diameter and no less than 1,000 years old. Near the cedar tree, several buffalo skulls washed out at about 15 feet. The cedar tree and buffalo would have had to been hidden under the soil for over 1,000 years.

When white man came in 1846, they forced the Sioux to settle to the north and the Sac and Fox to the south. A forty-mile neutral zone was created to keep them from fighting with each other, but as each tribe felt the other did not adhere to this plan, they often still fought. Even-

tually the white man displaced the Native Americans and they moved further south and west. Daniel Brown was the first settler who settled near what is now Calhoun.

The Lewis and Clark expedition camped just below Soldier River August 4-6, 1804 in Cincinnati, Clay and Morgan townships. At that time, the main channel was exactly where the village of River Sioux is today. The Missouri River is now a mile west.

In 1847, Mormons under the leadership of Brigham Young, came through Harrison County from Nauvoo, Illinois. Some decided to break from the wagon train due to disagreements regarding polygamy. In 1853, Charles B. Thompson was one such Mormon as he led 50-60 families to an area for the "School of Preparation for the Life Beyond." This area is now known as Preparation Canyon. Other Mormons continued on with Young to settle in Salt lake City, Utah.

The white settler drained land to farming purposes. One peat field of 200 acres disappeared after it was drained. What was once swamp in 1857, was completely drained by 1915 and the fertile soil found good for growing corn.

Elk and deer were once plentiful. In 1856, deep snow banks glazed over with a heavy ice. The animals could not escape. Both Indians and white men slaughtered thousands of elk and deer as the ice made them slip and fall and unable to escape the guns and other weapons.

Prairie chickens were once so thick they could cover an entire cornfield. They ate stalks of corn plants and could ruin an entire crop. Prairie chickens were trapped and the meat salted and put in a brine. By 1915, they had entirely disappeared from the county.

Beavers were plentiful and built many dams in the smaller streams and creeks in the area, using mostly willow trees. At one location, the beaver used 100 willows, some 10" in diameter.

Wild grapes that grew along the streams were used to make wild grape wine sold locally and shipped out. In 1867, it was recorded 500 barrels of the wine was shipped by rail to Chicago.

Limestone from Logan was freely shipped to Council Bluffs and some glass sand and sand stone found in the area. Potter's clay was found near Magnolia.

Harrison County, Nature, and the Lincoln Highway

Harrison County once had more timber land than any other Missouri River county in Iowa. The railroad came through first and found the best path to take through the Loess Hills. Missouri Valley is the intersection of three railroads—the Cedar Rapids, Missouri River, and the Sioux

and Valley Railroads. Road building for automobiles in Harrison County still had its challenges, as in other lowa counties.

From Charles W. Hunt's History of Harrison book written in 1915:

"The general surface, or topography, of this large county is almost as varied as the tastes and fancies of men. Here one finds the high, rolling upland, far above danger of malaria; the sunlit cove nestling along the side of the bluffs, beautiful sights to behold; the broad prairie lands, reaching on and on as far as the eve can discern: the elevated lands on lake margins, and river banks, the home of the stately forest kings. Also, Harrison possesses quite an amount of true "gumbo," especially in the southwestern portion, but this is being drained and tiled into profitable farming lands."

The main rivers and creeks in Harrison County are the Boyer River, Willow River, Little Sioux, Soldier, and Pigeon and Mosquito. These rivers and creeks sometimes overflow and levees have been built in Missouri Valley to protect the Lincoln Highway and other roads from flood waters.

Wildlife/Natural Areas

DeSoto National Wildlife Refuge, 1434 316th Lane, is 7,823 acres that allows fishing April 15th-October 14th but no trot lines, no digging or seining for bait, no more than two lines and two hooks per line. Fishermen must catch and re-



DeSoto National Wildlife Refuge

lease bass that are under 15 inches and pike under 24 inches. Ice fishing is allowed January through February. Boating, but no wake speeds allowed. No camping, fireworks, or guns except on authorized hunts. No pets, no swimming, stay out of closed areas. Picnicking allowed and the areas offers hiking trails, marsh, lake, hedge rows, food plots, and native prairie restoration. Artifacts on display recovered from 1865 sternwheeler "Bertrand" at the Visitor Center. Self-conducted "auto tour" runs October 15th- November 30th. Fall migration of snow geese peaks in mid-November (41.541015.-96.0328337).

Schaben Park, on 141st Lane between Woodbine and Dunlap, is a 77-acre hardwood forest with a four-acre fishing pond for electric motors, camping, electricity, drinking

water, pit toilets, picnicking, hiking trails, and hunting (41.8046753,-95.6896002).

Near Logan, the Willow Lake Recreational Area is 222 acres with a 27-acre fishing pond, swimming beach, and boat ramp for electric motors only. Fish species are Bass, Bluegill, Catfish, and Crappie. It also offers camping, cabins, electricity, drinking water, flush toilets, showers, picnicking, hiking trails, and hunting on a certain portions (41.7714999,-95.79932).

Preparation Canyon is in the north end of the Loess Hills Pioneer State Forest, a 344-acre park encompassing what was once the town of Preparation, offers beautiful views as well as picnicking, hike-in camping, trails through the Loess Hills and nearby streams and springs. This remote area is relatively untouched by humans (41.8930637, -95.9101438).

Lakes/Ponds

Smith Lake in Little Sioux Township (41.778143, -96.022592) and Willow Lake (41.7714999.-95.792754) still exist. Round Lake in Morgan Township was evidently part of the Missouri's river bed, but by 1915 it was drained and developed. Horseshoe Lake in Clay Township received its water from the Soldier River, but it was also drained and developed. Nobles Lake is part in Harrison County and part in Pottawattamie County (41.5065967, -95.9835279). It once had a resort, hunting and fishing campground and was home to pickerel, bass, sunfish, and buffalo. The lake is not spring fed, so as drainage ditches and farm improvements were made, it changed the beauty and amount of water in Noble Lake.

Other Locations of Note

- Fish Lake Wildlife Area is 19 acres of upland habitat and hunting allowed (41.5777696, -95.9358443).
- Loess Hills Lavender Farm, 2278 Loess Hills Trail, was started in 2009 to sell lavender for cooking and



Loess Hills Lavender Farm

- aromatherapy purposes. It is a family operation and now includes a gift shop, sitting areas, small trails, and offers High Tea (41.67885711,-95.9394434).
- Rhizosphere Farm, 3306 Lima Trail, Missouri Valley, is part of a CSA (Community Supported Agriculture) and produce includes vegetables, berries, and eggs, all certified naturally grown. The farm also has an internship program.

- Sawmill Hollow Organic Farms, 2159 Kennedy Ave., Missouri Valley, grows Aronia berries organically. The Aronia berry is native to lowa and was once on the endangered list of many states. It is one of the most nutritionally dense fruits in the world. Sawmill makes jellies, salsa, and chili starters from the Aronia berry (41.6609496,-95.8981739).
- Small's Fruit Farm and Pie Parlor, 1844 194th St., Mondamin (not on the Lincoln Highway). It offers pick your own apples, berries, squash, pumpkins, and gourds. It also has a Pie Parlor to sit and enjoy a slice of pie and an event pavilion (41.7126251,-95.9503555).
- St. John's Wildlife Area is 87 acres managed by the DNR. Hunting allowed in the I-29 borrow-area which is home to waterfowl and pheasant (41.5834066, -95.9456607).
- Trapple Orchard, 1377 145th St., Little Sioux, Iowa will be in production for pick-your-own apples, pears, cherries, plums, apricots, peaches, and berries (41.798584,-95.9503555).
- Wilson Island Recreational Area, 3801 Campground Ln, came into existence as an island sandbar in 1900. The 544-acre area has dense cottonwood stands, hiking trails, picnicking, camping, boat ramp, and hunting. Wildlife is plentiful and the area is good for mushroom hunting (41.4915610,-96.009603).

Other Recreational Opportunities

Woodbine

- Woodbine City Pool is located in the City Park.
- Woodbine City Park at 6th and Park Ave. includes rodeo grounds, play equipment, horseshoes, ball diamonds, and tennis courts.
- Shadow Valley Golf Course, 1930 Par Lane (41.730504, -95.7325887).

Missouri Valley

- Aquatic Center, 700 W. Huron, offers lap swim, water aerobic classes, and open swim times.
- City Park/Harrison County Fairgrounds, 800 W. Huron.
- Missouri Valley City Park/Harrison County Fairgrounds, 800 W. Huron, offers camping.
- Summit Park is located on Summit St. between N. 3rd St. and N. 4th St.
- Willow Park is at Park Ave. and W. Superior.

The Boyer River is good for canoeing.

Mushroom hunting is popular in Harrison County and the Loess Hills. Morels need three things to propagate—fire, flood, and fallen trees. They are usually found in the wild near hills and river bottoms.



Scenic Views

With the Loess Hills in the Harrison County, there are many scenic views. Preparation Canyon, near Pigsah, at the north end of the Loess Hills Pioneer State Forest is a relatively untouched-by-humans remote area with beautiful views. The Historical Village and Welcome Center in Missouri Valley has an overlook with spectacular views of the Boyer River Valley and hills in the area. Sawmill Hollow Organic Farm and Willow Lake also has good views from their high elevations. From the top of Interstate 80, travelers have a good view looking down on the river basin.

The Murray Hill Scenic Overlook on County Road F20 near Little Sioux offers panoramic views of the Missouri River Valley. Yucca plants and native flowers dominate the Loess Hills prairie landscape and is one of the most picturesque locations in the Loess Hills.

Historical and Cultural Intrinsic Qualities

Buildings and Objects of Note

- There are four Carnegie libraries in the communities the Lincoln Highway travels through. Andrew Carnegie, a steel industrialist and millionaire, gave grants to many library projects across the nation.
 - Dunlap's Carnegie Library was built in 1912 and is still standing, but no longer used as a library.
 - Woodbine's Carnegie Library, 58 5th St., is on the original bricked Lincoln Highway (Main St.) and has been placed on the National Register of Historic Places. The original library was in the jail section of the old town hall. If the jail was occupied, the library was closed. In 1909, through a Carnegie grant the first library in Harrison County was built.
 - The Logan Library, 121 E. 6th St., was started in 1913 in the courthouse and in 1915 through one of the last Carnegie grants, a new library was built on the current site. The basement was remodeled in 1967 and in 1988 an addition doubled the space.
 - Missouri Valley's Library, 2931 Monroe Ave., was built in 1871 at 6th and Erie and in 1882 the library moved into City Hall. Through a grant in 1909 the current building was built and dedicated in 1912. In 2004, the library underwent renovations and an addition.
- The Dunlap Historical Society owns three properties:
 - The McLean Museum, 1211 Iowa Ave., in Dunlap was originally a church built in 1879 from bricks made in Dunlap. It was used first by the Baptists, then Lutherans, then back to Baptist. Inside are plat books and assessor records and a square grand piano that once was played in the Dunlap opera House.
 - The Dougal House is next door to the McLean Mu-



McLean Museum and Dougal House

seum and was the parsonage. It houses a gasoline stove, pump organ, household utensils, and period clothing and furniture.

- Dunham Barn, 1211 Iowa Ave., is on the National Register of Historic Places and holds a Barn Festival every 4th of July. The barn was built in 1870 with bricks made in a kiln just to the north and west of the barn. It is one of the earliest brick barns in Western Iowa. The walls are four bricks thick on the lower level and three bricks thick on the upper level. It is built into a small hill, so a wagon could be driven into the upper level, hay or grain unloaded through a trap door to the ten horse stalls in the lower level.
- Dunlap is also home to Agnes Dunham's life-sized Nativity Scene that she created in the early 1950s, usually displayed on 130th St., just off of Hwy 37 (41.867465.-95.619658).
- Woodbine is part of the Main Street Iowa program and has completed 23 Main Street building facade improvements.
- Woodbine's Main Street District has an annual exhibit of original outdoor sculptures displayed. The art is owned by the creator and is displayed in the downtown area.
- The Zell Millard Historic Preservation Park, 313 Walker St., Woodbine, includes Merry Brook Rural School Museum, Harrison County Genealogy, the original Depot, and a CNW caboose as well as a renovated 1928 canopy gas station serving as the Welcome Center and Community Meeting Room.
- Woodbine has an iconic steel cornstalk sculpture on the grain elevator at Lincolnway and 2nd St.
- The Harrison County Courthouse, 111 N. 2nd Ave., in Logan was built in 1911 and is a three-story steel and concrete block building faced with Bedford limestone. It replaced one built in 1876 in Logan and the first courthouse built in Magnolia in 1854, deemed unsafe in 1876. The need to build a new structure aided the

- county seat move from Magnolia to Logan.
- Near Logan is the Wisecup Farm Museum, 1772 305th St., with over 100 pieces of farm equipment and replicas of an 1800s schoolhouse, church, and log cabin, and a 1900s gas station. Many events are held here throughout the summer such as a farmer's market on Wednesdays, craft show, and musical shows (41.5647001,-95.9771455).
- In Missouri Valley, the Harrison County Historical Village and Welcome Center, 2931 Monroe Ave., is at the intersection of three Iowa Scenic byways- the Loess Hills, Western Skies, and the Lincoln Highway. It is an official Iowa Welcome Center and has an Iowa Products Store featuring crafts, food, and beverages. The 17-acre site houses Iowa's corn museum, Indian artifacts, pioneer equipment, clothing, firearms, and a log cabin. There is an outdoor and indoor display about the Lincoln Highway as well as videos showing early Lincoln Highway road building and related information.
- Watson Steam Train is in Missouri Valley's City Park, at W. Huron and Shawmutt Ave. The train is a restored coal-fired miniature steam train that gives kids a ride around a 1,800 foot track. Inside the depot museum are several displays includes 160 brass replicas of every UP engine built and a refurbished motorcar.
- The post office in Missouri Valley has a mural entitled *lowa Fair* by Francis Robert White done in 1938.
- The Steamboat Bertrand Museum, 1434 316th Lane, is actually on the Nebraska side of the DeSoto Bend of the Missouri River, within the DeSoto National Wildlife Refuge. The Refuge is in both Iowa and Nebraska. The Bertrand steamboat carried cargo up the Missouri River to Virginia, Montana and hit a snag on April 1, 1865 and sank just north of Omaha, NE. Half of the cargo was recovered 100 years later and is on display in the museum (41.5484834,-96.0300994).



Harrison County Historical Village and Welcome Center

Cultural Groups

Mormons were among the first settlers in Harrison County. Charles Thompson had broken from the Brigham Young wagon train in 1853 and led many families to what is now called Preparation Canyon. He told his followers of a divine message that they were to turn possessions and all deeds over to him. By 1856, the people realized they had made a mistake and tried to lynch him. He escaped. The lowa Supreme Court divided the land between the remaining families. Many years later, the families sold the land to the State of Iowa and Preparation Canyon and the Loess Hills State Forest opened to the public.

As in several other Lincoln Highway counties, the railroad brought its share of undesirables to town. In the 1930s and 40s, pool hustlers frequented the Blue Room in Woodbine. Legend says some Kansas City people came up and "cleaned it out."

The outlaw Jesse James and his gang hid in the hills of Harrison County for a bit.

Events

- Dunlap holds a Barn Festival every 4th of July at the Dunham Barn on 130th St., west of town.
- Applefest is held in Woodbine on the last Saturday in September with a car show, fun run/walk, apple pie-baking contest, Kiwanis pancake feed, flea market, and Main Street beer garden.
- A Country Western Festival is held in August at the Wisecup Farm Museum, 1772 305th St., Picking and grinning sessions are held earlier in the summer as well at a Farmer's Market every Wednesday in the summer (41.5647001,-95.9771455).
- Harvest Spoon Tour is the first Sunday of each month from May to October. Home grown businesses and locations in Harrison and Pottawattamie County are featured each week.
- Mighty Mo Rodeo is held in May in Missouri Valley and features competitors from across the Midwest.

Development of the Lincoln Highway in Harrison County

The brick street in Woodbine is 11 blocks of original Lincoln highway in the downtown and is the largest portion of the original Lincoln Highway remaining in Iowa.

Colleges and Universities

There are no colleges or universities in Harrison County.





National Register of Historic Places (NRHP)

	i	1	
County	City	Name	Location
Harrison	Dunlap	I.O.O.F. Hall	613-615 lowa Ave.
Harrison	Modale	Modale School and Masonic Hall	107 S. Main St.
Harrison	Little Sioux	Murray General Merchandise Store	Jct. of Mulberry and Second Sts.
Harrison	Magnolia	Old Harrison County Court- house	401 Locust
Harrison	Woodbine	Siebels' Department Store Boyer Valley Bank	501-505 Walker St.
Harrison	Logan	State Savings Bank	312 E. 7th St.
Harrison	Dunlap	Wheeler, John R., Jr., House	407 S. Third St.
Harrison	Woodbine	Woodbine Normal and Grade School	5th and Weare
Harrison	Woodbine	Woodbine Public Library	58 5th St.
Harrison	Woodbine	Woodbine Savings Bank	424 Walker St.

Harrison County Natural, Recreational, and Scenic Points of Interest

- 2 Rand Bar Wildlife Management 1 Rand Access, Harrison County
- 3 DeSoto Visitor Center Trail, Area, Harrison County
 - Harrison County
- 4 DeSoto National Wildlife Refuge, Harrison County
- 5 Nobles Lake Wildlife Management
 - 6 Missouri Valley Swimming Pool, Area, Harrison County Missouri Valley
- 7 Summit Park, Missouri Valley
 - 8 Old Town Conservation Area, Harrison County
- 9 Bendy Oak Trail, Harrison County
- 11 Stagecoach Loop, Harrison County 10 Birddog Trail, Harrison County
- 13 Woodpecker Walk, Harrison County 12 Blazing Star Trail, Harrison County
 - 14 Foster's Pass, Harrison County
 - 15 Buffalo Run, Harrison County
- 16 Fish Lake Wildlife Management Area, Harrison County
- 17 Saint John's Wildlife Management Area, Harrison County
- 18 Missouri Bottoms Wetland Area, Harrison County
- 19 Harrison County Welcome Center Scenic Overlook, Harrison County
- Trail, Harrison County

20 Harrison County Welcome Center

- 21 Children's Play Road, Harrison County 22 Roadside Park, Harrison County
 - 23 Logan-Missouri Valley Country Club, Harrison County
- 24 Landscape Character, Harrison County
 - 25 Logan City Park, Logan
 - 26 Boyer River, Logan

- 28 Milliman Park Trail, Logan 27 Millian Park, Logan
- 29 Jim Wood Aquatic Center, Logan
- 30 Road Design Character, Logan
- 31-32 Landscape Character, Harrison
- 33 View of Loess Bluffs, Portsmouth
- 34 Schley Park, Persia
- 35 Shadow Valley Golf Course,
- Woodbine
- 36 Woodbine City Pool, Woodbine 37 Woodbine City Park, Woodbine
 - 38 Panoramic View of Woodbine,
 - Woodbine
- 39 Willow Lake, Harrison County 40 Willow Lake Recreation Area,
- Harrison County
- 42 Prairie Passeur Trail, Harrison County 41 Cricket Creek Trail, Harrison County
 - 43 Red Tail Ridge Trail, Harrison County 44 Winding Willow Way Trail,
- 45 Whispering Pines Trail, Harrison County Harrison County
- 46 Nature Center Trail, Harrison County 47 Schaben Park, Harrison County
- 48 Lake Shore Trail, Harrison County
- 49 Prairie Pass Trail, Harrison County
- 50 Timber Ridge Trail, Harrison County 51 North Loop Trail, Harrison County
 - 52-53 Landscape Character, Dunlap 54 Dunlap Golf Club, Dunlap
- 55 Pleasant View Park, Dunlap
- 56 Pleasant View Park Trail, Dunlap
- 58 Boyer Valley McAllister Field, Dunlap 57 Dunlap Swimming Pool, Dunlap
 - **60** Fawn Island Wildlife Management 59 Landscape Character, Dunlap

Area, Harrison County

61 Sioux Dam Wildlife Area, Harrison County

78 Remington Boat Launch,

62 Murray Hill Scenic Overlook, Little Sioux

79 Magnolia City Park,

Magnolia

Harrison County

81 Sawmill Hollow Wildlife 80 Nolan Wetland Area, Management Area, Harrison 63 Deer Island (Lower) Wildlife

Modale

- County
- Management Area, Little Sioux 65 Little Sioux Access, Little Sioux **64** Three Rivers Wildlife
 - 66 Landscape Character

83 Missouri-Dale Wildlife

Management Area,

Modale

Area, Harrison County 82 Vaile Wetland Nature

Area, Harrison County

- (Panoramic Views of Loess Hills), Little Sioux
- **67** Loess Hills State Forest Visitor Center, Pisgah

84 Horseshoe Lake Wetland

85 Tyson Bend Wildlife

Area, Modale

Management Area,

- 68 Gleason-Hubel Wildlife Area, Harrison County
 - Wetland Areas, Harrison 69 Gee-Hruska and O'Day

86 Cottonwood Marina,

Harrison County

Harrison County

- 70 Upper Bullard Bend Wildlife County
- Management Area, Harrison County
- 71 Ruffcorn Wildlife Area, Harrison County

88 California Bend Wildlife

County

Management Area,

Harrison County

Revetment, Harrison

87 California Cut-Out

- Management Area, Harrison 72 Round Lake Wildlife
- Management Area, Harrison 73 Lower Bullard Bend Wildlife
- 74 Bullard-Soldiers Bend, Harrison County

County

- 75 Mondamin City Park, Mondamin
- 76 Mondamin Wildlife Management Area, Mondamin
- 77 Soldier Bend Wildlife Management
 - Area, Harrison County

Harrison County Cultural and Historical Points of Interest

- 1 Steamboat Bertrand Collection, 2-5 Architectural Character, Missouri Valley
- 6 Wisecup's Farm Museum, Harrison County
 - Missouri Valley
- 7 Rialto Theater, Missouri Valley 8 Watson Steam Train & Depot
- 9 Missouri Valley Public Library, Museum, Missouri Valley
 - 10 Mason and Seabury Garage Missouri Valley
- 11 Abandoned Highway Segment, (Gas Station), Missouri Valley
 - 12 Garage, Missouri Valley Missouri Valley
- 14 Lincoln Highway Marker, Missouri 13 Gas Station, Missouri Valley
- 15 Motor Court, Missouri Valley 16 Gas Station, Missouri Valley
 - 17 Garage, Missouri Valley
- 19 Grain Elevator, Missouri Valley 18 Motor Court, Missouri Valley
 - 20 Downtown, Missouri Valley
- 21 Harrison County Fairgrounds, Missouri Valley
- 22 Music in the Park, Missouri Valley 23 Harrison County Fair, Missouri
- 24 Annual Country Music Festival, Missouri Valley
- 25 Kids' Festival in the Valley, Missouri
- 26 Mural in Post Office, Missouri Valley 27 Abandoned Route, Missouri Valley
 - 28 Lima Trail Bridge, Missouri Valley
 - 29 Rhizosphere Farm, Missouri

- 30 Railroad Underpass, Missouri
- Village & Iowa Welcome Center, 31 Harrison County Historical Missouri Valley
- 32 Lincoln Highway Marker, Harrison County
- 33 Farmers Market, Missouri Valley
 - 34 Harris Grove Memorial Chapel, Logan
- 35-36 Concrete Culvert, Harrison

67 Barry Historical House (Offers

68 Merry Brook Country School

Tours), Woodbine

- County
- 38 Lincoln Highway Marker, Logan 37 Industrial Character, Logan
 - 40 State Savings Bank, Logan 39 Abandoned Route, Logan
- 41 Harrison County Jail, Logan
- 42 Harrison County Courthouse,
- 44 Logan Public Library, Logan 43 State Savings Bank, Logan
- 46 Abandoned Highway Segment, 45 Bridge, Logan
- 47 Concrete Bridge, Harrison County
 - 48 Six-Mile Creek Bridge Abutment, 49 Abandoned Highway Segment, Harrison County

79 Abandoned Route, Harrison

Harrison County

80-89 Architectural Character,

County

Harrison County

77-78 Architectural Character,

75-76 Bridge, Woodbine

- Harrison County
- 50 Abandoned Route, Harrison County 51 Concrete Culvert, Harrison County

90 Roadway Grader, Harrison County 91 Former Carnegie Library, Dunlap

- 52 Culvert in Field, Harrison County 53 Abandoned Highway Segment,
- 55 Abandoned Route, Harrison County 54 Orchard, Harrison County Harrison County
 - 56 Old Highway 30, Woodbine
- 57-58 Canopy Gas Station, Woodbine 59 Joe's Auto Service, Woodbine

Fellows (I.O.O.F.) Hall, Dunlap

96 Independent Order of Odd

Salvage Yard, Dunlap

- 97 Dougal House & McLean Museum, Dunlap 60 Lincoln Highway Marker, Woodbine
- 98 Agnes Dunham Nativity Scene, Dunlap

62 Brick Street Surface, Woodbine

61 Grain Elevator, Woodbine

- 100 Architectural Character, Dunlap 99 Moore's Block, Dunlap 101 Bridge, Dunlap
 - 102 Trapple Orchard, Little Sioux 103 Murray Hall, Little Sioux

Boyer Valley Bank, Woodbine

65 Siebels' Department Store-

Woodbine

64 Woodbine Public Library,

63 Garage, Woodbine

66 Millard Historic Preservation

Park, Woodbine

- 104 Little Sioux and Smith Lake Site, Little Sioux
- 105 Dave's Old Home Keep On Truckin' Café, Pisgah
 - 106 William Haner Polygonal Barn, 107 Noyes Cemetery, Mondamin Harrison County

70 Harrison County Genealogical

69 Sawmill House, Woodbine

Museum, Woodbine

- 108 Spooner/Holton House, Mondamin
- 109 Small's Fruit Farm, Mondamin 110 Mondamin Fruit Market,
 - 111 Loess Hills Lavender Farm, Mondamin

73 Sculpture on Grain Elevator,

Woodbine

72 Architectural Character,

Woodbine

71 Applefest, Woodbine

Society, Woodbine

74 Boyer River Arts, Woodbine

- 112 Pioneer Cabin, Magnolia Missouri Valley
- 114 Old Harrison County Courthouse, 113 Magnolia Cemetery, Magnolia
- 115 Sawmill Hollow Aronia Berry Farm, Magnolia
 - 116 Calhoun Early Town, Logan Missouri Valley
- 118 Modale School and Masonic Hall, 117 Hodge Greenhouse, Logan Modale
 - 119 Town and Country Arts, Modale

93 Lincoln Highway Marker, Dunlap

95 Leaders Tractor & Combine

94 Abandoned Route, Dunlap

92 John Wheeler House, Dunlap



Harrison County Amenities

- 1 Petro Mart, Missouri Valley
- 2 Oak Tree Inn, Missouri Valley
- Rath Inn, Missouri Valley
- Super 8 Motel, Missouri Valley
- 5 DeSoto Inn & Suites, Missouri Valley
- 6 Penny's Diner, Missouri Valley
- 7 The Edge Sports Bar & Grill, Missouri Valley
- 8 The Cornstalk Café, Missouri Valley
- 9 TJ Cinnamons, Missouri Valley
- 10 Loess Moose Bar and Grill, Missouri Valley
- 11 Bamboo Village, Missouri Valley
- 12 JC's Dairy Den, Missouri Valley
 - 13 The Depot, Missouri Valley
- 14 Downtown, Missouri Valley
- 15 C&K Country Store, Missouri Valley
- 16 Kum & Go, Missouri Valley
- 17 Hillside Cottages, Missouri Valley
- 18 Twisted Tail Bar & Grill, Missouri Valley
 - 19 Big House Sports Bar & Grill, Persia
 - 20 Northside Lounge, Persia
- 21 Hodge Greenhouse, Logan
- 22 Blue Bird Run Farm Bed & Breakfast, Logan
- 23 BP Gas Station, Logan
- 24 Logan Country Store, Logan
 - 25 Fuel N Shine, Logan
- 26 Eby Drug Store, Logan
 - 27 Logan Rooms, Logan
- 28 4th Avenue Gril, Logan

- 29 Bunkhouse Café Too, Logan
- 30 Logan Super Foods and Deli, Logan
- 31 Dairy Sweet Restaurant, Woodbine
- 32 Shaw's Family Kitchen, Woodbine
- 33 Roux's Restaurant and Bar, Woodbine
- 34 Corn Palace, Woodbine
- 35 The Town Inn, Woodbine
- 36 Kelly Barry's Bed & Breakfast, Woodbine
- 37 Walker Service & Gas Station, Woodbine
- 38 Casey's General Store, Woodbine
- 39 Valley View Bed & Breakfast, Dunlap
 - 40 Dairy Sweet, Dunlap
- 41 Main Street Cakes & Gifts, Dunlap
- 42 Lampe's Pub, Dunlap
- 43 The Buffalo Club, Dunlap
- 44 Gold Slipper, Dunlap
- 45 Majestic Rose Apartments B&B, Dunlap
 - 46 Town & Country Store, Dunlap
 - 47 Cozy Corner, Dunlap
- 48 Country Store, Pisgah
- 49 Loess Hills Bed & Breakfast, Pisgah
 - 50 Loess Hills Country Corner, Pisgah
- 51 Dave's Old Home Keep On Truckin' Café, Pisgah
 - 52 Jiffy Mart, Mondamin
- 53 C&L Sandbar, Mondamin
 - 54 North 40 Bar, Magnolia
 - 55 Sour Mash, Modale
- 56 Stacey's Corner Café, Modale



Subsection 15: Pottawattamie County

The Lincoln Highway travels through four communities in Pottawattamie County: Loveland, Honey Creek, Crescent, and Council Bluffs

Archaeological, Natural, Recreational, and Scenic Intrinsic Qualities

Background

Glenwood is a subculture of the late Woodland Period from 900-1300AD. These people lived along the Loess Hills. The best site discovered was in Mills County, just to the south of Pottawattamie County. Earth lodges with partial subterranean pits were discovered. Homes usually had a central fire-pit and cache pits to store food items. Charred remains of foods like corn and beans show they grew crops in the easy-to-till land. Scapulae of large animals like elk and bison were used for hoes. Mussel shells were also used for hoes and possibly to shuck corn.

At another archaeological site, the Lewis Central School site, showed evidence of communal graves from the Archaic Period (10,000-5,000 years ago). Deceased were usually covered in red ochre and laid on their side with the knees raised to the chest. Often they were buried with valuable artifacts.

The first white men in Pottawattamie County were French fur traders who traveled up the Missouri River.

In 1755, The Pottawattamie Native Americans joined forces with the French and other Native Americans and fought against the English. At that time, the Pottawattamie lived in Indiana, southern Michigan and eastern Illinois before coming to Iowa. In 1812, they sided with the English. After the Treaty of Ghent, the tribe was placed under the protection of US Government. In subsequent treaties, they signed away more and more land. In an 1846 treaty, they sold their possessions to the Government and were re-

moved to Kansas.

The Lewis and Clark Expedition started in 1804 from St Louis, Missouri and traveled up the Missouri River to its source, then across mountains to Oregon and on to the Pacific Coast. While Lewis and Clark were in Pottawattamie County in Iowa, Indians flocked from every direction to examine the boats and equipment. Frequent meetings or "councils" of commanders of the expedition and local Indians were held. One favorite meeting place was near the corner of the county and it became known as Council Bluffs.

Mormons came to the county after the Pottawattamie Indians left. Brigham Young brought them across Iowa from Nauvoo, Illinois. Many of them stayed in the area and named the county seat Kanesville, after Col. Kane of Pennsylvania, who was a friend of the Mormons. The Mormons created the Mormon Trail through the area and eventually it led to Salt Lake City, Utah.

In 1849, Council Bluffs became a large Gold Rush outfitting port for those seeking to gain fortune in the West by digging and panning for gold.

By 1853, it was decided to rename Kanesville to Council Bluffs as Lewis and Clark and the Native Americans had called it.

The Missouri River was the main mode of transportation for goods and product until the railroad came through lowa. Council Bluffs grew as a city and the railroad had a large influence on the architecture and growth patterns for Council Bluffs as it became the terminus of the Union Pacific Railway. Across the river, Omaha, Nebraska, has developed into a large metropolitan area as well with many opportunities to enjoy the arts, history, and natural resources of the area.

Limestone and sandstone were found in Pottawattamie

County. Some of the best sand and clay was obtained locally and leant itself to brick manufacturing.

Timber was not abundant for the early pioneers, but what was around was mostly cottonwood. Prairie fires were common and if they could have been prevented for 10-15 years, it is thought that timber would be abundant in every county in Iowa. Early history says grapes, raspberries, gooseberries, strawberries and crab apples grew wild in the area. The town of Honey Creek received its name for the many wild bees found there at one time.

Some of the original prairie land has been preserved in the county. The bottom land has been found good for grazing and terrace farming is evident on the hillsides.

Pottawattamie County, Nature, and the Lincoln Highway

Trails were created first by the many ancient civilizations, including Native Americans, followed by Mormons. Some of these same paths were used later for the automobile as roads developed. The Lincoln Highway, as it travels south through Pottawattamie County and westward through Council Bluffs, cuts through low lands and tried to find the flattest possible route through the Loess Hills. That was no small feat, but if the railroad could lay its rail, the Lincoln Highway could find a "best route" too.

Wildlife/Natural Areas

- Hitchcock Nature Center, 27792 Ski Hill Loop, is 829 acres near Honey Creek, just north of Crescent and within the Loess Hills. It is mainly an interpretive education center (Loess Hills Lodge Interpretive Facility) with hiking trails, prairie and woodlands with a good opportunity for birding. It also offers primitive camping, a lodge (rentals for business/private groups up to 200), archery range, and limited season turkey and deer hunting. The Center is also one of the top 25 HawkWatch areas in North America. The program began in 1991 and raptor counts are taken every week. The original Honey Creek grade of the Lincoln Highway is inside the Center's land (41.4145442, -95.8665905).
- The Hitchcock Observation Tower is located within the Nature Center and offers spectacular views of the countryside,
- Lake Manawa State Park, 1100 S. Shore Dr., is 1529 acres with a 660-acre natural lake managed by the DNR. It has modern camping (35 electric campsites, 33 non electric), showers, flush toilets, picnic shelters, bike trails, supervised swimming, and lake fishing. At one time a pavilion was located in the park (41.1971563,-95.8639519).
 - Tom Hanafan River's Edge Park at the base of the Bob Kerry Pedestrian Bridge in Council Bluffs protects and sustains the riparian woodland and wetlands by preserving over 80 acres of park in a natural condition,



A view of the Loess Hills from the Hitchcock Nature Center Observation Tower

- yet carving out a large open space for events and community use (41.2612814,-95.9209214).
- Western Historic Trails Center, 3434 Richard Downey Ave., in Council Bluffs offers hiking and biking trails through 400 acres of prairie and 200 sculptures (41.2286383,-95.9029642).
- Wabash Trace is 63 miles long, running southeast out of Council Bluffs, thru Mills and Page County. It is converted Railroad right-of-way through lowa's Loess Hills and offers hiking, biking, cross country skiing, and an equestrian trail from Council Bluffs to Mineola. No hunting or motorized vehicles. The restored Wabash depot is further south in Shenandoah (41.218697, -95.817652).

Lakes/Ponds

Carter Lake is a town on the south west corner of Council Bluffs and surrounds a lake called Carter Lake. The lake was formed by a flood in March 1877 when the Missouri River was redirected 1.25 miles to the southeast. The town, once a part of Council Bluffs, is the only lowa town that lies west of the Missouri River. In 1892, the U.S. Supreme Court settled a dispute between lowa and Nebraska and decided Carter Lake was part of lowa.

The Missouri River is the largest river in the county, running to the west and creating the border between lowa and Nebraska. The Nishnabotna River, Pigeon Creek, and many branches of Silver Creek run through the county.

Other Locations of Note

- Blackbird Marsh is 14 acres of habitat area. No hunting (41.2828858,-95.8719089).
- Boyer Bend is 81 acres of timber managed by the DNR and accessible by Missouri River only. Hunting allowed.
- Narrows River Access, 2500 N. 25th St., is 36 acres with picnicking, drinking water, primitive camping,

hiking trails, and Missouri River access. There are handicapped facilities (41.2796756,-95.8839163).

- Orchards
 - Ditmars Orchard and Vineyard, 19475 225th St., offers apples, cherries, apricots, peaches, a café, and many yearly events (41.2965275, -95.7668045).
 - Pioneer Trail Orchard and Pumpkin Patch, 21534 Chestnut Rd., offers hayrack rides, gift shop, and a haunted house in an 1890 farmhouse (41.2152283,-95.7756674).
 - Welch's Orchard and Pumpkin Patch, 17676 Sunnydale Rd., has little red wagons to haul apples, gourds, and pumpkins in from the fields (41.218697,-95.817652).
- Organic Farms
 - Honey Creek Creamery, 25593 Old Lincoln Highway, produces goat cheese that is sold at farmers markets, on-line, or to area restaurants (41.38405, -95.8470427).
 - Iowana Farm, 17747 Badger Ave., Crescent, grows vegetables, hay, wheat, field corn, and alfalfa all produce is USDA Certified Organic and sold through the CSA, farmer's market in Omaha, or directly to restaurants (41.359918,-95.8503617).
- Pidgeon Creek, west of Crescent on I680, is 110 acres of timber managed by the DNR, accessible by Missouri River only is home to deer and waterfowl. Hunting allowed.
- Vincent Bluff State Preserve, 2200 Thallas St., is 41 acres of Loess Hills Prairie and is the 94th Iowa State DNR Preserve (41.2415091,-95.8372057).
- Wilson Island Recreational Area is 547 acres of Missouri River bottomland woodlands and managed by the DNR. It offers camping (61 electric, 70 non-electric sites), showers, trailer dump station, cabin rental, hiking trails, river fishing, boat ramp, and hunting in designated areas.

Other Recreational Opportunities

- Birding and hiking are popular activities to do in the Loess Hills area.
- · There are three casinos in Council Bluffs:
 - Harrah's Casino, 1 Harrah's Blvd.
 - Ameristar Casino, 2200 River Rd.
 - Horseshoe Casino, 2701 23rd Ave.
- Golf courses:
 - Westwood Park Golf Course, 421 Harrah's Blvd., Council Bluffs, is a nine-hole, par 27, slope 120, and rating of 35.2, public golf course near the Harrah's complex.
 - Dodge Riverside Golf Club, 2 Harrah's Blvd., Council Bluffs, is an 18-hole course with a club house and pro shop near the Harrah's complex.
 - Bent Tree Golf Club, 23579 Highway 6, Council Bluffs, is an 18-hole course with a clubhouse and

- views of sweeping rolling terrain.
- Fox Run Golf Course, 3001 MacIneery Dr., Council Bluffs, is a semi-private course with a driving range, putting green, club house, and The Den (a full- service restaurant).
- Shoreline Golf Course, 210 Locust St., Carter Lake, Iowa is an 18-hole, par 72 course lined with cottonwood trees. It also has a Bar and Grill.
- Horse riding can be done at Indian Creek Stable, 23136
 Mudhollow Rd., and Shady Lane Ranch, Inc. at 17744
 Shady Lane (41.306576,-95.8493707) in Council Bluffs.
- Mount Crescent Ski Hill, 17026 Snowhill Lane near Honey Creek, offers skiing, snowboarding, chair lifts, ski patrol, and a Swiss-inspired lodge with a café and bar. Other seasonal activities are a mud runs, Oktoberfest, and zip lining. Olympic Gold medalist, Stein Erikkson helped find a location in the Loess Hills and in 1961, Mount Crescent was built. The ski runs are 2,400 feet long (41.3917786,-95.8593796).
- Each city along the Lincoln Highway has a city park and Council Bluffs has numerous neighborhood parks.
- Pottawattamie County and Council Bluffs have an extensive trail system for both hiking and biking and some equestrian trails.
- Wabash Trace Nature Trail is a converted railroad right of way trail starting in Council Bluffs and heads south to the lowa/Missouri state border.

Scenic Views

There are many high points to see panoramic views. Fairmont Park, Vincent Bluff State Preserve, and the Lewis and Clark Monument Scenic Overlook are three natural places to look out over the city, Missouri River, and land-scape. The Hitchcock Nature center north of Crescent has an observation tower that also offers magnificent views of the city and countryside.



Skiing at Mount Crescent

Historical and Cultural Intrinsic Qualities

Buildings and Objects of Note

- Council Bluffs Downtown Art:
 - Broadway Fountain-Broadway and Pearl St.
 - Grant Wood Corn Room Memorials (Pottawattamie County Courthouse).
 - Grant Wood paintings at Iowa Western Community College.
 - Louis Grall paintings- Pottawattamie County Courthouse.
 - Sidewalk mosaics and streetscape tiles- Pearl St. and Main, W. Broadway.
- The "100 Block" is a downtown Council Bluffs area on West Broadway with many unique shops and restaurants.
- Bayliss Park, 1st Ave. and Pearl St., is a green space in downtown Council Bluffs with a fountain, performance space, veterans memorial, and an interactive water feature



Bayliss Park fountain

- with child activated sprays and child friendly touchable art.
- The Bob Kerry Pedestrian Bridge, 705 Riverfront Dr., is a 3,000 foot bridge across the Missouri River between Council Bluffs and Omaha. It opened in 2008 (41,2656203,-95.9222744).
- The August Borsheim House was built in 1897 for a banker and state legislator. It is part of the Dodge Museum Complex.
- Block House Site Marker is a commemorative marker constructed by Dragoons in 1837.
- California Gold Rush Trail Historic Site, at the intersection of Pioneer Trail and Dumfries Ave. located eight miles southeast of Council Bluffs (41.1964022, -95.7387253).
- Eagles of Honor are handcrafted bronze eagles created by a local couple to thank all the veterans and families. One Eagle is installed in all of the communities in Pottawattamie County.
- Fairview Cemetery, 308 Lafayette Ave. in Council Bluffs, has Mormon pioneer graves and the gravesite of Amelia Bloomer, a suffragette credited with promoting the wearing of the "bloomers."
- The Frontier Heritage Library and Museum, 622 S. 4th St., is owned by the Pottawattamie County Genealogical Society.
- Golden Spike Monument, S. 21st St. and 9th Ave., is a

- 56 foot golden concrete spike erected in 1937 in conjunction with the premiere of the film "Union Pacific."
- The Grand Encampment Mormon Battalion Mustering Grounds Marker is located at 1600 S. Highway 275. It is at this location that the Mormons met after traveling across Iowa. Twelve days after arriving at the encampment, the U.S. Army was seeking volunteers and 500 men known as the Mormon Battalion began their trek to southern California.
- Great Plains Wing Museum, houses 2,000 military artifacts and several WWII planes (41.2579767, -95.7647968).
- The Historic General Dodge House, 605 S. 3rd St., is the 1869 Victorian home for the "greatest railroad builder of all time"- Gen. Greenville M. Dodge.
- The Historic Squirrel Cage Jail, 226 Pearl St., is an 1855 three-story jail and is one of three left in the country. The

General Dodge House

- prisoner cells rotate to allow entrance or exit.
- The Kanesville Tabernacle and Visitor Center, 222 E. Broadway, was built by 200 pioneers in 2 ½ weeks. Brigham Young was sustained as the second prophet and president of The Church of Jesus Christ of Latter-day Saints (Mormons).
- Lewis and Clark Park and Scenic Overlook, 19962 Monumnet Rd., just north of Big Lake Park honors the expedition of Lewis and Clark in 1804 and their historic meeting with the Otoe and Missouria Indians.
- The Lincoln Monument, 399 Lafayette Ave., was erected in 1911 to commemorate Lincoln's visit to the site.
- The RailsWest Railroad Museum, 16th Ave. and S. Main, is housed in the former Rock Island depot built in 1899 and features dining car silverware, a telegraph office, uniforms, and ticket stubs among other collectibles. There is a large collection of rolling stock and locomotives outside.
- Ruth Ann Dodge Memorial is at the corner of Lafayette Ave. and N. 2nd St. The wife of General Dodge had a vision and inspired the solid bronze structure known as the "Black Angel" located at the edge of the Fairview Cemetery. It was created by Daniel Chester French, the same person who designed the Lincoln Memorial in Washington, DC.
- Union Pacific Railroad Museum, 200 Pearl St., is in a unique Beaux Arts-style building that was the former Council Bluffs Carnegie Free Public Library. It opened in 1905 and at the turn of the 21st Century, moved into a new facility. The city leases the building to the Union Pacific Museum and it opened in 2003.

Cultural Groups

The Mormons left a large impression on the County through their tabernacle, naming of towns, and honor and preservation of the land. This same appreciation for the Loess Hills and Pottawattamie County continues today in the museums, wildlife areas, nature preserves, and restored habitats.

"WattaWay" is a promotional effort to promote all of Pottawattamie County. It offers ideas for Girls' Weekends, Teen Events, relaxation, and ways to unwind.

"Living Loess" is a collaboration of nine artisan attractions within 20 miles of each other and nestled in the Loess Hills in Pottawattamie and Harrison County. The private/public coalition was formed to encourage visitors and residents to explore the Loess Hills' uniqueness and creative culture of arts, craftsmanship, gourmet artisanal foods and wine, bloom of organic farms, and to embrace nature in its finest setting.

Wineries and Breweries

- Loess Hills Vineyard and Winery, 1120 Old Lincoln Highway, Crescent is part of the Western Iowa Wine Trail.
- Prairie Hawk Vineyards, 21496 Chestnut Rd., Council Bluffs has a tasting room, deck, and occasional music entertainment (41.215705,-95.7760767).
- Breezy Hills Vineyard and Winery, 31735 Tamarack Ave., Minden, produces about a dozen wines and has a tasting room, open year round (41.4613709,-95.5843429).
- Prairie Crossing Vineyard and Winery, 31506 Pioneer Trail, Treynor, sits atop the rolling hills of Western Iowa and offers from light fruity white wines to robust peppery reds. As with most vineyards, the location is often used for weddings or other events (41.1895841,-95.5879775).
- There are several breweries located across the Missouri River in Omaha, NE, but none on the lowa side.

In 2016, the Loess Hills AVA (American Viticulture Area) Wine Trail was approved and initial members are Prairie Crossing Vineyard and Winery, Breezy Hills Vineyard and Winery, and Prairie Hawk Vineyards as well as others in surrounding counties.

Events

- Carson Community Rodeo is held August and features rodeo competition for riders from all over the Midwest as well as a parade and street dance.
- Harvest Spoon Tour is the first Sunday of each month from May to October. Home grown businesses and locations in Harrison and Pottawattamie County are featured each week.



Carson Community Rodeo

Colleges and Universities

Iowa Western Community College, 2700 College Rd., was formed in 1967. The first campuses were in Council Bluffs and the former Clarinda Junior College in Clarinda. Expansion brought new campuses in Atlantic, Harlan, and Shenandoah. Vocational, technical, and liberal art classes are offered.

Kaplan University, 1751 Madison Ave., is in the Mall of the Bluffs in Council Bluffs and offers on-line classes.

Famous People along the Lincoln Highway

- Amelia Bloomer (1818-1894),
 19th Century suffragette.
- Jonathon Browning, gunsmith.
- Walter Cassel, opera singer.
- John Durbin, actor.
- · Addison Farmer, jazz musician.
- Art Farmer, jazz musician.
- Joan Freeman, actress, costarred with Elvis Presley in Roustabout.
- Zoe Ann Olsen-Jensen, diver in 1948 Summer Olympics (Silver medalist); 1952 Bronze medalist.
- Harvey Langdon, silent movie star.
- John S. McCain, Jr., Navy Admiral and father of U.S. Senator and Presidential candidate John S. McCain III.
- Lulu Greene Richards, poet.
- Sauganash or Billy Caldwell, Pottawattami spokesperson, son of William Caldwell.
- Hans Schlegel, astronaut.
- Ernest Schoedsach, film director, including the original King Kong and Mighty Joe Young.
- Ron Stander, boxer, the "Bluffs Butcher" who fought Joe Frazier in 1972 for the heavyweight title.
- David Yost, actor.



Amelia Bloomer



Art Farmer



National Register of Historic Places (NRHP)

County	City	Name	Location
Pottawattamie	Council Bluffs	100 Block of West Broadway His- toric District	W. Broadway, First St., and Fourth St.
Pottawattamie	Council Bluffs	Bennett Building	405 West Broadway
Pottawattamie	Council Bluffs	Beresheim, August, House	621 3rd St.
Pottawattamie	Council Bluffs	Bregant, Jean and Inez, House	514 S. 4th St.
Pottawattamie	Shelby	Carstens Farmstead	S of Shelby on IA 168
Pottawattamie	Council Bluffs	Cavin, Thomas E., House	150 Park Ave.
Pottawattamie	Council Bluffs	Chevra B'nai Yisroel Synagogue	618 Mynster St.
Pottawattamie	Council Bluffs	Chicago, Rock Island & Pacific Railroad Passenger Depot	1512 S. Main St.
Pottawattamie	Council Bluffs	Council Bluffs Free Public Library	200 Pearl St.
Pottawattamie	Council Bluffs	Dodge, Grenville M., House	605 S. 3rd St.
Pottawattamie	Council Bluffs	Dodge, Ruth Anne, Memorial	Fairview Cemetery
Pottawattamie	Shelby	Eckle Round Barn	Off IA 168
Pottawattamie	Walnut	German Bank Building of Walnut, Iowa	Jct. of Highland and Central Sts.
Pottawattamie	Avoca	Graceland Cemetery Chapel	Graceland Cemetery, US 59
Pottawattamie	Hancock	Hancock Savings Bank	311 Main St.
Pottawattamie	Council Bluffs	Haymarket Commercial Historic District	S. Main St.
Pottawattamie	Council Bluffs	Hotel Chieftain	38 Pearl St.
Pottawattamie	Council Bluffs	Hughes, Martin, House	903 3rd St.
Pottawattamie	Council Bluffs	HughesIrons Motor Company	149-161 W. Broadway
Pottawattamie	Council Bluffs	Jefferis, Thomas, House	523 6th Ave.
Pottawattamie	Council Bluffs	LincolnFairview Historic District	Roughly bounded by W. Kanesville Blvd., Oakland Ave., Fairview Cem- etery, and N. 1st St.
Pottawattamie	Council Bluffs	McCormick Harvesting Machine Company Building	1001 S. 6th St.
Pottawattamie	Avoca	Norton, Charles Henry and Char- lotte, House	401 N. Chestnut St.
Pottawattamie	Council Bluffs	Park/Glen Avenues Historic District	101-508 Glen Ave., 102-471 Park Ave., 209 & 301 W. Pierce, & 524 & 600 Huntington
Pottawattamie	Council Bluffs	Pioneer Implement Company	1000 S. Main St.
Pottawattamie	Council Bluffs	Pottawattamie County Jail	226 Pearl St.
Pottawattamie	Avoca	Pottawattamie County Sub Court- house	Elm St.
Pottawattamie	Council Bluffs	Reverend Little's Young Ladies Seminary	541 6th Ave.
Pottawattamie	Council Bluffs	SandwichMarseilles Manufactur- ing Building	1216-1230 S. Main St.
Pottawattamie	Council Bluffs	Shea, John J. and Agnes, House	309 S. 8th St.
Pottawattamie	Council Bluffs	St. Peter's Church and Rectory	1 Bluff St.
Pottawattamie	Council Bluffs	Tulleys, Lysander, House	151 Park Ave.
Pottawattamie	Avoca	Turner, Francis A. and Rose M., House	1004 Cherry St.
Pottawattamie	Council Bluffs	Wickham, O. P., House	616 S. 7th St.
Pottawattamie	Council Bluffs	WickhamDe Vol House	332 Willow Ave.
Pottawattamie	Council Bluffs	WillowBluff3rd Street Historic District	Roughly bounded by Worth, High School Ave., Clark Ave. and W side Bluff St
Pottawattamie	Council Bluffs	Y.M.C.A. Building	628 1st Ave.



Pottawattamie County Natural, Recreational, and Scenic Points of Interest

- 1 River Valley OHV Area, Council Bluffs
 - 2 Malmore Park, Council Bluffs
- 3 Gifford State Forest, Council Bluffs
- 4 Fox Run Golf Course, Council Bluffs
- **6** Longs Landing County Park, Council Bluffs 5 Lake Manawa Trail, Council Bluffs
 - 7 Lake Manawa State Park, Council Bluffs
- 8 Gibson Bend, Council Bluffs
- 9 Twin City Park, Council Bluffs
- 10 Western Historic Trails Center, Council
- 11 Council Bluffs Recreation Complex, Council Bluffs
- 12 Western Historic Trail, Council Bluffs
- 13 Council Bluffs Country Club, Council Bluffs 14 River City Baseball & Softball Youth
 - Complex, Council Bluffs
- 15 Wabash Trailhead Park, Council Bluffs
- 16 Lied Multipurpose Complex, Council Bluffs 17 Valley View Trail, Council Bluffs
- 18 Thunderbowl, Council Bluffs
- 19 Vincent Bluff State Preserve, Council Bluffs 20 Peterson Park, Council Bluffs
 - 21 Katelman Water Park, Council Bluffs
 - 22 Sunset Park, Council Bluffs
- 24 Westwood Park Golf Course, Council Bluffs 23 Joe's Indoor Karting, Council Bluffs
 - 25 Dodge Riverside Golf Club, Council Bluffs
 - 26 Riverfront Marina, Council Bluffs

27 Playland Park, Council Bluffs

- 28 Trolley Park, Council Bluffs
- 29 Cochran Park, Council Bluffs
- 30 Broadway Skate Park, Council Bluffs
- 31 Mid-City Trail, Council Bluffs
- 32 Lightning Bowl, Council Bluffs
 - 33 Bayliss Park, Council Bluffs

- 34 Regal Lanes, Council Bluffs
- 35 Grahm Park, Council Bluffs
 - 36 Kirn Field, Council Bluffs
- 37 Fairmount Park, Council Bluffs
- 38 Valley View Park, Council Bluffs
- 39 Treasure Cove Disc Golf Course, Council
- 41 Prospect Park, Council Bluffs 40 Kimball Park, Council Bluffs
 - 42 Sternhill Park, Council Bluffs
- 43 Bahnsen Park, Council Bluffs
- 44 Pirate Cove Water Park, Council Bluffs
- 46 Council Bluffs Riverfront, Council Bluffs 45 Roberts Park, Council Bluffs
 - 47 Sandpiper Cove Marina, Council Bluffs
 - 48 Blackbird Marsh, Council Bluffs
- 49 Blackbird Marsh County Preserve, Council
- 50 Big Lake Park, Council Bluffs
- 52 Shoreline Golf Course, Carter Lake 51 Narrows River Park, Council Bluffs
 - 53 Buddy's Marina, Carter Lake
- 54 Bent Tree Golf Club, Council Bluffs
- 55 Wabash Trace Nature Trail, Council Bluffs
 - 56 Lewis & Clark Park and Scenic Overlook,
 - 57 Shady Lane Ranch, Inc., Council Bluffs Council Bluffs
- 58 Smith Wildlife Management Area, Pottawattamie County
- 59 Pigeon Creek Wildlife Management Area, Pottawattamie County
- 60 N.P. Dodge Park Marina, Pottawattamie
- 61 Indian Creek Stable, Crescent
- 62 Landscape Character, Crescent
- 63 Mt. Crescent Ski Area, Crescent

- 64 Mount Crescent Ski Park, Crescent
 - 65 Landscape Character,

Pottawattamie County

- **66** Hitchcock Nature Center,
 - Pottawattamie County
- 67 Honey Creek Campground,
- 68 Boyer Bend Wildlife Management Area, Pottawattamie County
 - 69 Wilson Island State Recreation Area, Pottawattamie County Pottawattamie County
- 70 Scenic Overlook I-680, Pottawattamie County
 - 71 Landscape Character, Pottawattamie County
- 73 Green Wildlife Management Area, Avoca 72 Avoca Golf Club, Inc., Avoca
- 74 Arrowhead Park, Pottawattamie County 75 Quail Run Golf Course, Neola
- 77 Golden Hills Resource Conservation and 76 Botna Bend Park, Hancock
- 78 Chautauqua Park, Oakland Development, Oakland
 - **79** Treynor Recreation Area, Treynor
 - 80 Old Town Park, Macedonia
- 81 Farm Creek Public Wildlife Area,
 - **Pottawattamie**



Pottawattamie County Cultural and Historical Points of Interest

 Veterans Memorial Bridge, Council Bluffs Western Historic Trails, Council Bluffs Grand Encampment/Mormon Battalion Mustering Grounds Marker, Council Bluffs
--

4 Horseshoe Casino, Council Bluffs 5 Ameristar Casino, Council Bluffs

6 Harrah's Council Bluffs Hotel & Casino,

8 Bob Kerry Pedestrian Bridge, Council Bluffs 7 Stir Outdoor Concert Cove, Council Bluffs Council Bluffs

9 Golden Spike Monument, Council Bluffs 10 Broadway Fountain, Council Bluffs

11 Grant Wood Paintings in Lobby of Courthouse, Council Bluffs

13 Ruth Anne Dodge Memorial, Council Bluffs 12 Louis Grell Paintings in Pottawattamie County Courthouse, Council Bluffs

14 YMCA Building, Council Bluffs

15 August Beresheim House, Council Bluffs

16 Martin Hughes House, Council Bluffs 17 Thomas Jefferis House, Council Bluffs

18 O.P. Wickham House, Council Bluffs 19 John J. and Agnes Shea House,

20 Saint Peter's Church and Rectory, Council Bluffs

21 Samuel Clinton House, Council Bluffs Council Bluffs

22 Napravnik Boots and Shoes Store, Council Bluffs

23 Franksen Building, Council Bluffs 24 Olsen Saloon, Council Bluffs

26 Bennett Building, Council Bluffs 25 Ogden House, Council Bluffs

27 State Savings Bank, Council Bluffs 28 Ritter Building, Council Bluffs

30 Max Mohn Building, Council Bluffs 31 Straub Building, Council Bluffs 29 Creston House, Council Bluffs

32 Grahl-Peterson Building, Council Bluffs

35 Key Real Estate Company, Council Bluffs 33 Jarvis Building, Council Bluffs 34 White Bakery, Council Bluffs

37 Title Guaranty Building, Council Bluffs 36 Kerney Block, Council Bluffs

41 Wickham Building, Council Bluffs 42 Davidson Building, Council Bluffs

44 Brown-Kelley Building, Council Bluffs 43 Parking Lot, Council Bluffs

45 Peter-Plummer Building, Council Bluffs

46 Schott Building, Council Bluffs 47 Building, Council Bluffs

48 Commercial Building, Council Bluffs 49 Andersen Company Building,

50 St. Joseph House, Council Bluffs 51 Pioneer Implement Company,

Council Bluffs

52 Thomas E. Cavin House, Council Bluffs Council Bluffs

53 Lysander Tulleys House, Council Bluffs 54 Squirrel Cage Jail, Council Bluffs

55 Wickham-De Vol House, Council Bluffs

56 Chevra B'nai Yesroel Synagogue,

Council Bluffs

57 Warner and Company, Council Bluffs 58 Phoenix Block, Council Bluffs

59 Fairmont Pharmacy, Council Bluffs 60 Harkett and Monfort Restaurant,

Council Bluffs

62 Scanlan Meat Market, Council Bluffs 61 Holst Paint Shop, Council Bluffs 63 City Bakery, Council Bluffs

64 Vavra Dry Goods, Council Bluffs 65 Mynster Building (Union Hall),

66 Walters Harness Shop, Council Bluffs 67 Gallagher Grocery, Council Bluffs Council Bluffs

68 General Dodge House, Council Bluffs 69 Jean and Inez Bregant House,

HO Model Display, Council Bluffs 70 RailsWest Railroad Museum/ 71 Council Bluffs Free Public Council Bluffs

73 Hughes-Irons Motor Company, 72 Hotel Chieftain, Council Bluffs Library, Council Bluffs

Company Building, Council Bluffs 74 McCormick Harvesting Machine 75 Reverend Little's Young Ladies Council Bluffs

76 Sandwich-Marseilles Manufacturing

40 Spetman Building, Council Bluffs

39 Culver Building, Council Bluffs

38 Kiel Hotel, Council Bluffs

Seminary, Council Bluffs

Building, Council Bluffs

77 Fairview Cemetery, Council Bluffs 78 Frontier Heritage Library and Museum, Council Bluffs

79 Lincoln Monument, Council Bluffs

80 Kanesville Tabernacle and Visitor

81 Children's Square, U.S.A , Center, Council Bluffs Council Bluffs

82 Kinsman Monument and Fairview

Cemetery, Council Bluffs

83 Union Pacific Railroad Museum, Council Bluffs

86 Chanticleer Community Theater, 85 Blockhouse Site, Council Bluffs 84 Veterans Plaza, Council Bluffs

87 Kaplan University, Council Bluffs Council Bluffs

88 Great Plains Wing Museum, Council

89 Iowa Western Community College, Council Bluffs

91 Welch's Orchard Pumpkin Patch 90 The Arts Center, Council Bluffs

92 Welch Orchard, Council Bluffs 93 Ditmars Orchard & Vineyard, Council Bluffs

95 Skylite Motel, Council Bluffs 94 Gas Station, Council Bluffs Council Bluffs

97 Lewis and Clark Monument, 96 Cabin Court, Council Bluffs

98 Gas Station, Dwelling and Store, Council Bluffs

100 Roadway Grader, Council Bluffs 99 Mile-a-Way Hall, Council Bluffs 101 JM4 Ranch, Crescent Council Bluffs

102 Suburban Development, Crescent 103 Old Lincoln Highway Veterans

Memorial Park, Crescent

106 Loess Hills Vineyard and Winery, 105 Motel Building, Crescent 104 Iowana Farm, Crescent

108 Abandoned Route, Pottawattamie 107 Honey Creek Creamery, Crescent Crescent

109 West Farms, Honey Creek

110 Architectural Character, Pottawattamie County

111 Garage and Service Station, Pottawattamie County

113 Penny's Visions Gallery, Neola 114 Phoenix Movie Theater, Neola Pottawattamie County 112 Abandoned Route,

115 Breezy Hills Vineyard, Minden 117 Agricultural Sculpture, Shelby 116 Eckle Round Barn, Avoca

118 Carstens Farmstead, Shelby 119 Carstens Farm Days, Shelby 120 Farmall-Land USA, Avoca

122 Charles Henry and Charlotte Norton 121 Graceland Cemetery Chapel, Avoca

124 Francis A. and Rose M. Turner House, Courthouse, Avoca

123 1885 E. Pottawattamie County

House, Avoca

125 Sweet Vale of Avoca Museum, Avoca 126 Walnut Creek Historical Museum,

Walnut

128 Hancock Savings Bank, Hancock 127 Monroe #8 1- Room County Schoolhouse, Walnut

129 Nishna Heritage Museum, Oakland

130 Sue's Country Garden, Oakland 131 3 Bee Farms, Griswold

132 Pottery By the Creek, Carson 133 Dreamland Theatre, Carson

135 Pioneer Trail Museum, Macedonia 134 Homeside Farm Market, Carson

137 The Painted Camel Gallery, Macedonia 136 Stempel Bird Collection, Macedonia

138 Grist Mill Fine Arts Council, Macedonia 139 Prairie Crossing Vineyard and Winery,

140 California Gold Rush Trail Historic Site, Council Bluffs

141 Pioneer Trail Orchard & Pumpkin Patch, Council Bluffs

142 Prairie Hawk Vineyards, Council Bluffs



Pottawattamie County Amenities

- 1 Crumbs by the Lake, Council Bluffs
- 2 Lake Manawa Antiques, Council Bluffs
- 3 Days Inn Lake Manawa, Council Bluffs
- 4 Fairfield Inn, Council Bluffs
- 5 Motel 6, Council Bluffs
- 6 Settle Inn & Suites, Council Bluffs
- 7 Country Pride Restaurant, Council Bluffs
- 8 AmericInn, Council Bluffs
- 9 Western Inn, Council Bluffs
- 10 Mall of the Bluffs, Council Bluffs
- 11 Cellar 19 Wine & Deli, Council Bluffs
- 12 Best Western Crossroads of the Bluffs,
- Council Bluffs
- 13 Country Inn & Suites by Carlson, Council Bluffs
- 14 Hilton Garden Inn, Council Bluffs
- 15 SpringHill Suites by Mariott, Council Bluffs
 - 16 Super 8 Motel, Council Bluffs
- 17 Bella's Bakery, Council Bluffs
- 18 Comfort Suites, Council Bluffs
- 20 Holiday Inn Hotel & Suites, Council Bluffs 19 Hampton Inn, Council Bluffs

44 Lansky's Pizza, Pasta & Philly Steaks,

43 Pizza King, Inc., Council Bluffs

42 Dixie Quicks, Council Bluffs

Council Bluffs

45 D & D Antiques, Council Bluffs

Council Bluffs

46 Jan-Tiques, Council Bluffs

- 21 Holiday Inn Express & Suites, council Bluffs
- 22 Microtel Inn & Suites by Wyndham,
 - Council Bluffs

47 Kanesville Kollectibles, Council Bluffs

49 Country Inn & Suites, Carter Lake

48 Christy Crème, Council Bluffs

51 Holiday Inn Express, Carter Lake

50 LaQuinta, Carter Lake

52 Super 8 Motel, Carter Lake

- 23 Value Place, Council Bluffs
- 24 Caddy's, Council Bluffs
- 25 Days Inn, Council Bluffs
- 26 Quality Inn & Suites, Council Bluffs
- 27 Deluxe Inn, Council Bluffs

- 28 Puerto Vallarta, Council Bluffs
 - 29 The New Underground Bar and Grill,

Council Bluffs

30 Juventino's Authentic Mexican Food,

54 JM 4 Ranch, Crescent

Council Bluffs

53 Joyous Bed and Breakfast,

- 56 Crescent View Bed and Breakfast, 55 Casey's General Store, Crescent
- 57 Pink Poodle Restaurant, Crescent Crescent
- 59 Crescent Roadhouse, Crescent 58 Henry's Diner, Crescent
- 61 Shelby Country Inn, Shelby 60 Midtown Motel, Minden

35 Boxer Barbeque Company, Council Bluffs

33 Bucky's Express, Council Bluffs

34 Kum & Go, Council Bluffs

31 Jonesy's Corner, Council Bluffs

Council Bluffs

32 Kwik Shop, Council Bluffs

37 Great Wall Express, Council Bluffs

36 Barley's, Council Bluffs

39 Main Street Café, Council Bluffs

38 Railway Inn, Council Bluffs

40 Taste of China, Council Bluffs

- 62 Motel 6, Avoca
- 63 Avoca Motel, Avoca
 - 64 Capri Motel, Avoca
- 65 Cobblestone Inns and Suites, Avoca
- 66 Clark's Country Inn, Walnut

41 Buck Snort Restaurant and Sports Bar,

- 67 Iowa's Antique City, Walnut
- 68 Welcome Center, Underwood

182

Subsection 16: Amenities

The Lincoln Highway Heritage Byway is fortunate to connect many larger urban areas across the state. It is perhaps because of the Lincoln Highway and the Union Pacific that these communities have grown into the urban areas. Almost 25 percent of lowans live in the 13 counties the Lincoln Highway travels through. Along with the larger populations come many forms of amenities. Maps of each county's amenities can be found in the previous subsections.

Places to Stay

Many chain hotels, conference centers, and casino hotels exist as well along the Byway such as: Holiday Inn, Marriott, Comfort Inn, Super 8, etcet-



An illustration of the CedRel Hotel in Cedar Rapids

era. There are also small "mom and pop" motels, bed and breakfast, and state, county, or private campgrounds. Some of these amenities are historic to the Lincoln Highway and still in operation. They include: the Lincoln Hotel in Lowden, the CedRel Motel west of Cedar Rapids, Shady Oaks Campground outside Marshalltown, the Reed/Niland corner (motel) in Colo, the Janco Motel in Grand Junction, Redwood Motel in Jefferson, and the Park Motel in Denison. The Lincoln Hotel in Jefferson and the Story Hotel in Nevada are no longer used as a hotel, but the buildings still exist and are used by other businesses. Some older homes have been converted into bed and breakfasts, such as the Queen Anne in Nevada.

Places to Eat

Just as with places to stay, there are many chain restaurants available to the traveler, such as: McDonald's, Pizza Hut, Applebee's, Taco John's, Culver's, Pizza Ranch, and Subway, etcetera. There are also many small "mom and pop" restaurants, seasonal snack shops, and even portable sno cone buildings. Ones that are both historic to the Lincoln Highway and are still in operation are the Youngville Café, west of Cedar Rapids (Watkins); Lincoln Café in Belle Plaine; the King Tower in Tama; Rube's Steakhouse in Montour; Taylor's Maid-Rite in Marshalltown; Reed-Niland Corner (café) in Colo; Starbuck's in Nevada; Tip-Top Lounge in Ames; MC's Country Café in Carrol; and Cronk's in Denison. There are also new restaurants in historic buildings, such as: Santa Maria Winery in Carroll; Dixie Quicks, Glory Days, Barleys or other restaurants in the "100 Block" on W. Broadway in downtown Council Bluffs, or chains (like Subway) in a historic building (usually in downtown) in several of the 43 Lincoln Highway communities.



George Preston's Gas Station, Belle Plaine

Fuel and Auto Services

When the Lincoln Highway was created, fuel was available only at hardware stores. Eventually "service stations" were created. An automobile would pull in to the station beside a gas pump and an attendant would come out to pump the gas, wash the windows, check the oil levels and check the air in the tires. Many stations promoted themselves as "full service." Usually attached to the gas station was a service bay where more complex car repairs could be done—new tires, replacing brakes, engine repairs, and even car washes.

Today, the gas station has turned into a "convenience store" where snacks, sodas, and grocery items are available. These include Casey's, Kum and Go, and Git N' Go. Most of the "services" are on a self-serve basis. Customers pump their own gas, put air in their own tires, pour their own coffee or drink, and even pay at the pump—serving as their own cashier. Recently grocery stores such as Hy-Vee or retailers like Sam's Club have added gas stations to their services for customers. Walmart has added an automotive department to change tires, etc.

Car repair shops have become separate businesses. There are oil change chains (i.e. Jiffy Lube), tire installers, car washes, radiator specialists, engine repair shops, and auto parts chains (i.e. O'Reilly, NAPA). Some repairs have become do-it-yourself, including changing wiper blades and changing oil while some require an expert due to the computerization of engines.

A business that is historically important to the Lincoln Highway and still in operation is the Sankot's Garage in Belle Plaine. Most stations, if they are still standing, have turned into museums or are being used for other purposes (even residences). Those include the last canopy gas station in Stanwood (auto sales); and a service garage and gas station (residence) in Lisbon, George Preston's gas station in Belle Plaine (museum); 1932 Home Oil restored gas station in State Center (State Center Police Station); Reed-Niland Corner (station is a museum) in Colo, two

canopy gas stations (Eberle Station and the other a residence) in Grand Junction; Deep Rock Canopy in Jefferson; Standard Station (museum) in Vail, two in Woodbine (a redemption center and the other, "Brick Street Station" is a gift shop and information center).

In some locations along the Highway, only remains of former thriving businesses are visible with lights or signage possibly still standing. One location like this is Dale's Standard on the west side of Grand Junction. It also has the remains of the Star Motel and Camp Cozy visible.

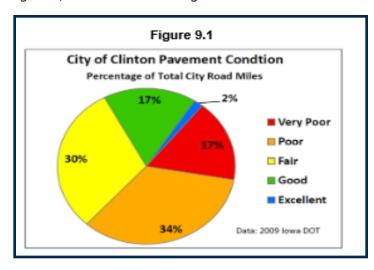
Areas Lacking in Amenities

An area that lacks amenities is between Cedar Rapids and heading west to Tama. In this 52-mile stretch on the new Highway 30, or on the 41-mile stretch on the original Lincoln Highway between Cedar Rapids and Belle Plaine, the only amenity is Youngville which offers lunch and pie from 11AM-2 PM on Tuesdays and Thursdays seasonally. There are no gas stations or restrooms available in the hours, days or months when they are closed.

Section 3: Existing Roadway Conditions

The Lincoln Highway Heritage Byway in often a state highway (Highway #30) or within the city limits of a community, therefore the condition of the road is usually fair to excellent.

The City of Clinton has researched the condition of their roads and it does not appear to be encouraging at first glance, as indicated in the figure below.



Even though only two percent is reported as "excellent" and over half of the roads are "very poor" or "poor," this does not reflect the condition of the Lincoln Highway. The Lincoln Highway in Clinton is a state highway and is well maintained. There is some separation between the Lin-

coln Highway and Highway #30 east of Dewitt and then they conjoin off-and-on for many miles until traveling together from Clarence to Lisbon, but still well-maintained.

The Department of Transportation (DOT) has parts of Highway 30 in their five-, ten-, and 20-year plans. A new bypass around Lisbon and Mount Vernon will cause the original Lincoln Highway to no longer be Highway 30. This means the Lincoln Highway, or at least parts of it, will be converted from a state highway to a county road. As a county road, the pavement may not be as well-kept as it had been previously.

An example of the effect of transfer of jurisdiction is the original Lincoln Highway near Wheatland, in western Clinton County. The Lincoln Highway was never paved in this area and today is a well-maintained gravel road with three bridges within a mile-span going over branches of the Wapsipinicon River. The bridge to the east has been closed to traffic for some time and the Lincoln Highway Association (LHA) has maintained it by cleaning away brush and currently has plans to paint it. The LHA uses it for tour groups when explaining the story of the Lincoln Highway. An older alignment of the Lincoln Highway can be seen in the trees to the north of the current gravel road.

Currently, Clinton County has expressed interest in closing the other two bridges to traffic, no longer maintaining any of the bridges or the roadway, and giving access to the road to private individuals. To avoid this, the Lincoln Highway Association is considering accepting the easement to the road and bridges. They are working with the local historical society, the Department of Natural Resources (DNR), and the Clinton County Conservation Board on plans to maintain and improve the area. The DNR manages the Syracuse Wildlife Management Area which is directly north of the three bridges and the Lincoln Highway. This area was once considered for a trail project and may be once again.

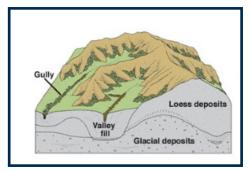
This scenario could be replayed across the state as the DOT and the Highway 30 Coalition (a group formed for the purpose of pushing for a four-lane road across lowa) further their causes and plans over time. Locations where the Lincoln Highway and Highway 30 are separated, it is important that the counties and cities maintain the road. Where the Lincoln Highway and Highway 30 is the same road, the pavement is well-maintained. But as a new four-lane highway may be built, the new road may be relocated due to hills, bridges, and for other topographical reasons. It will be important to monitor what changes are made to the road as it may also change the condition of the road, due to change in jurisdiction and levels of maintenance due to funding.

In the middle part of the state, between the city of Tama

and the eastern side of the city of Carroll, the Lincoln Highway and Highway 30 are two separate roads and have been for some time. Each road is well-maintained. The section between Ames and Boone varies between gravel and pavement in the Boone County portion. The gravel sections of the Lincoln Highway are cause for some concern in early spring when the ground thaws or after heavy rainfall. The gravel roads, through no fault of their own, might be muddy and full of ruts until a grader can smooth it out again and/or add new a gravel layer to the road.

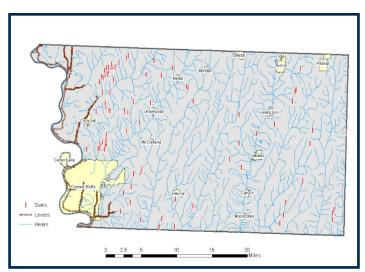
Between Carroll and Council Bluffs, the two roads- the Lincoln Highway and Highway #30 do separate off-and-on again for a few miles at a time. There are many gravel loops in Harrison and Pottawattamie County, in the Loess Hills area.

The Loess Hills make for interesting road conditions. At right is a diagram of the Loess Hills topography. The Loess deposits are very fine and dust-like and the Harrison County



Engineer says shoulders on the county's roads are hard to maintain as they are likely to just fall away and he is continually repairing roads.

Pottawattamie County has issues with water and has an extensive dam and levee system due to the nearby Missouri River and flow of water draining into that system. Below is a map of all the rivers, dams, and levees in Pottawattamie County where the lowa Lincoln Highway Heritage Byway ends in Council Bluffs, in the southwestern part of the county.

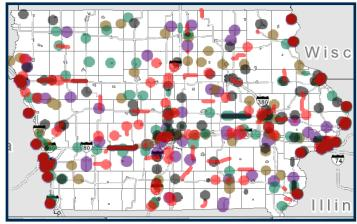


But Pottawattamie County is not the only place where water is an issue. Flooding from heavy rains has been known to happen in Linn County (Cedar Rapids), Tama County (Chelsea), Story County (Ames), and Harrison County (Missouri Valley). Floods affect the condition of the road, weakening the underlayment and sometimes washing away bridges and roads altogether. It is imperative to monitor the condition of bridges and pavement along the Lincoln Highway to make the traveling experience as pleasant as possible.

Changes to the Road

Overview

The DOT has a 5-year plan for the years 2016-2020 for the state roadways and the entire plan may be viewed at http://www.iowadot.gov/program_management/Fl-NAL_2016-2020_5YrProg.pdf.



Listing of Projects for the Lincoln Highway

The following listing has been copied and pasted from the five-year plan and shows only the projects that will affect the Lincoln Highway, traveling East to West. The first section is the programmed changes and in the second section are four projects that are possible due to the increased tax revenues collected with the higher gas tax. The state is able to schedule these additional projects.

Of most importance are the Tama/Benton Bypass, the Mount Vernon Lisbon Bypass, the widening of Dunlap to Missouri Valley, and the interchanges in Nevada that might put more traffic onto the Lincoln Highway. The bridge project at Grand Junction will incorporate some of design styles of the Lincoln Highway. Highway 30 and the Lincoln Highway separate just before that point and Highway 30 then travels, by bridge, over the Lincoln Highway.

As several motor tours, motorcycle rides, and Lincoln Highway/Byway-related conference bus tours have plans

to travel the Lincoln Highway in the coming years, it is important to keep informed on the long-range changes these

projects will make as well as short-term changes that will hinder or impede the traveler.

2016 - 2020 IOWA HIGHWAY PROGRAM

RTE	ADT	r LOC	ATION	M	IILES	TYPE OF WORK	PRO 201		STIM 017	2018	201 201	X \$1000 9 202
			(08) BENTON									
30	4700	IA2	1 TO W JCT US 218		13.9	RIGHT OF WAY BRIDGE NEW GRADE AND PAVE		8	800	569 18231		1220
			(23) CLINTON									
	30	5700	S 6TH AVE, 1.5 MI E OF S JCT US 61 (EB/W	B)		BRIDGE DECK OVERLA	AY.					
	30	6500	MISSISSIPPI RIVER IN CLINTON (STATE SH	HARE)		BRIDGE CLEANING BRIDGE REHABILITATION	ON	20 400		20	20	20
			(57) LINN									
30	35000	0.000	AR RAPIDS/IOWA CITY RR, D.8 MI W OF I-380 AR RAPIDS (WB)	DIN		BRIDGE DECK OVERLAY				520		
30	10800	MOU	NT VERNONLISBON BYPASS		6.0	RIGHT OF WAY BRIDGE NEW CULVERT NEW GRADE WETLAND MITIGATION LIGHTING PAVE TRAFFIC SIGNS EROSION CONTROL	5500	1877 319 2139 188	90		125 48725 249	
			(86) TAMA									
52	200 T	ama by	PASS TO BENTON CO	11.6	BRID CUL\ GRAI	LAND MITIGATION	720	80 378	000 500 839 800		3473	В
			(85) STORY									
0	12000		(85) STORY RT RD INTERCHANGE IN NEVADA	0.1	GF GF LIC	GHT OF WAY NIDGE NEW NADE NADE AND PAVE SHITING NAFFIC SIGNS			100	331 375	55	052 194 324
	12000	AIRPO	* 0 *ychon aluch		GF GF LIC TR	NIDGE NEW RADE RADE AND PAVE SHTING	367		100	331	55	194
		WEST (EB)	RT RD INTERCHANGE IN NEVADA		GF GF LIC TR	IDGE NEW RADE RADE AND PAVE SHTING RAFFIC SIGNS	367		100	331	55	194
) 1	10000	AIRPO WEST (EB)	RT RD INTERCHANGE IN NEVADA BRANCH INDIAN CREEK, 0.7 MI E OF CO RD	S14	BF GF GF LK TR	IDGE NEW RADE RADE AND PAVE SHTING RAFFIC SIGNS	367		100	331	55	194
0 1	10000	WEST (EB)	RT RD INTERCHANGE IN NEVADA BRANCH INDIAN CREEK, 0.7 MI E OF CO RD:	S14	BF GF GF LIC TR BF	RIDGE NEW RADE RADE RADE AND PAVE SHTING RAFFIC SIGNS RIDGE DECK OVERLAY		6121 75	100	331	55	194
0 1	10000 4390 4050	WEST (EB)	BRANCH INDIAN CREEK, 0.7 MI E OF CO RD: (37) GREENE TO JUST W OF CO RD R18	S14 14.	BF GF GF LK TR BF	AVEMENT REHAB			100	331	55	194
0 1	10000 4390 4050	WEST I	BRANCH INDIAN CREEK, 0.7 MI E OF CO RD (37) GREENE TO JUST W OF CO RD R18 PACIFIC RR, 1.3 MI E OF IA 144	S14 14.	BF GF GF LK TR BF	AVEMENT REHAB RIDGE NEW AADE AADE AND PAVE BATTING BATFIC SIGNS RIDGE DECK OVERLAY AVEMENT REHAB RIDGE REPLACEMENT BETLAND MITIGATION		75	100	331	55	194
D 1	10000 4390 4050 4830	WEST I	BRANCH INDIAN CREEK, 0.7 MI E OF CO RD: (37) GREENE TO JUST W OF CO RD R18 PACIFIC RR, 1.3 MI E OF IA 144 BEAVER CREEK, 0.9 MI E OF GRAND JUNCTI	S14 14.	BF GF	AVEMENT REHAB RIDGE NEW AADE AADE AND PAVE BATTING BATFIC SIGNS RIDGE DECK OVERLAY AVEMENT REHAB RIDGE REPLACEMENT BETLAND MITIGATION		75	100	331	55	194
) 1	10000 4390 4050 4830	WEST I	BRANCH INDIAN CREEK, 0.7 MI E OF CO RD (37) GREENE TO JUST W OF CO RD R18 PACIFIC RR. 1.3 MI E OF IA 144 BEAVER CREEK, 0.9 MI E OF GRAND JUNCTI	S14 14.	BF GF	AVEMENT REHAB RIDGE REPLACEMENT ULVERT REPLACEMENT		75	100	331	55	194
) 1	10000 4390 4050 4830 6400	WEST (EB)	BRANCH INDIAN CREEK, 0.7 MI E OF CO RD: (37) GREENE TO JUST W OF CO RD R18 PACIFIC RR, 1.3 MI E OF IA 144 BEAVER CREEK, 0.9 MI E OF GRAND JUNCTI (14) CARROLL PACIFIC RR, 1.1 MI W OF US 71	S14 14.	BR GF GF LIKE TR BR BR W C C	AVEMENT REHAB RIDGE REPLACEMENT ULVERT REPLACEMENT		75	100	331 375	55 51	194
)	10000 4390 4050 4830 6400 4820	WEST (EB) UNION MISSOI	BRANCH INDIAN CREEK, 0.7 MI E OF CO RD: (37) GREENE TO JUST W OF CO RD R18 PACIFIC RR. 1.3 MI E OF IA 144 BEAVER CREEK, 0.9 MI E OF GRAND JUNCT (14) CARROLL PACIFIC RR. 1.1 MI W OF US 71 (43) HARRISON	S14 14. ION HARE)	BR GF GF LK TR BR	ADGE NEW AADE AADE AADE AADE AND PAVE SHTING HAFFIC SIGNS RIDGE DECK OVERLAY AVEMENT REHAB RIDGE REPLACEMENT RETLAND MITIGATION ULVERT REPLACEMENT	900	75 567		331 375	5 5 5	194 324
0 1	10000 4390 4050 4830 8400 4820 9400	WEST I	BRANCH INDIAN CREEK, 0.7 MI E OF CO RD: (37) GREENE TO JUST W OF CO RD R18 PACIFIC RR, 1.3 MI E OF IA 144 BEAVER CREEK, 0.9 MI E OF GRAND JUNCTI (14) CARROLL PACIFIC RR, 1.1 MI W OF US 71 (43) HARRISON URI RIVER E OF BLAIR, NEBRASKA (STATE S	S14 14. ION HARE)	BR BR BR BR	ADE NEW ADE ADE ADE ADE ADE AND PAVE BHTING AFFIC SIGNS BIDGE DECK OVERLAY AVEMENT REHAB RIDGE REPLACEMENT ETLAND MITIGATION ULVERT REPLACEMENT RIDGE DECK OVERLAY	900	75 567		331 378	5 5 5	194 324
0 1	10000 4390 4050 4830 8400 4820 9400 4880	WEST I UNION WEST I UNION MISSOI WILLO BOYER	BRANCH INDIAN CREEK, 0.7 MI E OF CO RD: (37) GREENE TO JUST W OF CO RD R18 PACIFIC RR, 1.3 MI E OF IA 144 BEAVER CREEK, 0.9 MI E OF GRAND JUNCTI (14) CARROLL PACIFIC RR, 1.1 MI W OF US 71 (43) HARRISON URI RIVER E OF BLAIR, NEBRASKA (STATE S	S14 14. ION HARE)	BR BR BR BR BR BR	ADGE NEW ADE ADE ADE ADE ADE ADE ADE AND PAVE SHTING SAFFIC SIGNS RIDGE DECK OVERLAY AVEMENT REHAB RIDGE REPLACEMENT SETLAND MITIGATION ULVERT REPLACEMENT RIDGE DECK OVERLAY	900	75 567		331 378	5 5 5	194 324
00 1	10000 4390 4050 4830 6400 4820 9400 4880	WEST I	BRANCH INDIAN CREEK, 0.7 MI E OF CO RD: (37) GREENE TO JUST W OF CO RD R18 PACIFIC RR, 1.3 MI E OF IA 144 BEAVER CREEK, 0.9 MI E OF GRAND JUNCTI (14) CARROLL PACIFIC RR, 1.1 MI W OF US 71 (43) HARRISON URI RIVER E OF BLAIR, NEBRASKA (STATE S W CREEK, 0.8 MI E OF I-29 IN MISSOURI VALL RIVER, AT CO RD F32	S14 14. ION HARE)	BR GFG GFG GFG GFG GFG GFG GFG GFG GFG GF	ADE NEW ADE ADE ADE ADE ADE ADE ADE ADE AND PAVE BHTING AFFIC SIGNS BIDGE DECK OVERLAY AVEMENT REHAB RIDGE REPLACEMENT AFTLAND MITIGATION ULVERT REPLACEMENT RIDGE DECK OVERLAY IDGE CLEANING IDGE DECK OVERLAY IDGE REPLACEMENT	900	75 567		331 378	5 5 5 D	194 324



2016 - 2020 IOWA HIGHWAY PROGRAM (Projects Funded with Increased Revenue)

	407	LOCATION		705054004	PROJECT EST			
RTE	ADT	LOCATION	MILES	TYPE OF WORK	2016 201	7 2018	2019	2020
		(08) BENTON						
0	4700	IA 21 TO W JCT US 218	13.9	BRIDGE NEW GRADE AND PAVE		56 182	39 31	
		(85) STORY						
30	12000	AIRPORT RD INTERCHANGE IN NEVADA	0.1	RIGHT OF WAY BRIDGE NEW GRADE GRADE AND PAVE LIGHTING TRAFFIC SIGNS		100	3313 3755	5052 194 324
		(88) TAMA						
80	5200	TAMA BYPASS TO BENTON CO	11.8	RIGHT OF WAY BRIDGE NEW CULVERT NEW GRADE WETLAND MITIGATION PAVE	7200	6000 500 37839 1600		34738
		(43) HARRISON						
30	3200	MILL CREEK, 7.2 MI E OF CO RD F32		BRIDGE REPLACEMENT			1850	

Conversations with DOT Planners

The Byway talked to DOT Planners regarding their projects and these are the responses:

Catherine (Cathy) Cutler, District 10 Planner:

"The US 30 bypass is on new alignment south of existing US 30 through the towns of Mount Vernon and Lisbon. We are in final design so are past the point of needing any public meetings. The first major lettings are scheduled for August of this year. I anticipate a two year grade and structures time frame with paving to follow - likely opening in fall 2020.

There could be some small delays as connections are made between existing US 30 and new US 30 but we aren't planning any real closures or detours of any significant length.

Since this is on new alignment, there are no historic bridges impacted. Existing US 30 will eventually be transferred to the local cities and counties, as appropriate, as a local street/road.

Both cities (Mount Vernon and Lisbon) are interested in retaining connectivity and designating the current US 30 as "Business US 30" once the bypass opens. There are two interchanges planned that will lead travelers to current US 30 from the bypass as well as local roads that will

connect."

Mike Clayton, District 1 Planner:

"There is only one state project in District 1 where the LHHB route is actually affected: The department will be replacing the US 30 bridge over Middle Beaver Creek in (0.4 mi. west of the west junction of US 169 in Boone County) in 2015.

That said, there is a mostly un-programmed project in Tama and Benton Counties that you will want to be aware of. The four-lane widening of US 30 from the east edge of Tama/Toledo, east 26 miles to US 218 is currently being developed. This will affect the LHHB from the east Tama/Toledo interchange east to County Road E66 and again from County Road V40 east eleven miles to US 218 (second part is in Cathy's (Catherine Cutler) planning area and is programmed for right-of-way purchase in 2018)."

Andy Loonan, District 1 Field Services Coordinator:

"The department will move forward with the 2020 bridge repair (at US 65 and Lincoln Highway near the Reed-Niland Corner) based on lower cost and overwhelming local support to maintain the current roadway facility."



Task Force's Concept #1 Plan



Dakin Schultz, District 3, 4, 12 Planner:

"Both of the projects that you mention (Grand Junction overpass and bridge over West Beaver converted into culvert) are scheduled in our five-year plan for 2017 construction not 2015. Below is an aerial showing the location of the bridge and the culvert projects. Just to the east of the culvert project is the small roadside park east of Grand Junction."

Scott M. Suhr, District 13, 14, 18 Planner:

"We have an asphalt resurfacing project from Woodbine to Dunlap scheduled for this summer (2016). The start date has not been set. Traffic will be controlled by the use of flaggers and a pilot car from 30 minutes after sunrise to 30 minutes before sunset on work days. We are replacing the bridge on US 30 in Woodbine. There will not be a detour for this project. Traffic will be shifted into temporary lanes during construction."

Changes to the Nevada Project

It should be noted the plans for Highway 30 and Airport Road interchange to the west of Nevada, were voted down by the Nevada City Council in late 2015. The plans would have funneled traffic from Highway 30 onto Airport Road (also known as West 18th St. or 610th Ave.) and then onto the Lincoln Highway. This increased traffic on Lincoln Highway would be a mixture of farm equipment, semis headed for the ethanol and cellulose plants, regular traffic, and bicyclists. A task force of Nevada citizens, rural residents, business owners, city and county personnel, and DOT officials are meeting as this document is being

written to see if an alternative plan can be determined. Above is the task force's concept #1 plan which will be shared at a community discussion meeting this fall.

Maps of Changes

All maps discussed in this section can be found in

Appendix I.

Maps 1, 2, and 3 feature details of the Mt Vernon/Lisbon Bypass. The Lincoln Highway is Highway 30 in Lisbon and continues westerly into Mt Vernon where turns north to the city's main street and then exits the community in the northwestern corner heading on a county road to Marion and Cedar Rapids. The Lincoln Highway route will still be accessible, but will become a county road on the east side of Lisbon.

This project will create five overpasses on the new highway.

Map 4 shows the new interchange near the Youngville Café in Benton County. The Café is in the Northeastern part of the intersection. Access to the Café will be from the north, and travelers will have to do a partial loop from either the east or the west to get to the Café.

Maps 5 and 6 show the changes in Tama and Benton County. Although the changes will be made to Highway 30, it will affect the turn-off on E66 to Chelsea (point 1) and create a new intersection at V18 (point 2) before heading on into Chelsea. There is an interpretive site that travelers will need to back track to if they wish to use the

binoculars and look out over the Iowa Valley.

In Map 5, the new 4-laned Highway 30 will be routed to the north in the "Bohemian Alps", but will cut through them to create a flat road. Scenic views of the Iowa River valley will be lost. The new road will then reconnect with the Lincoln Highway to the east outside of Cedar Rapids.

Map 7 and 8 are at the intersection of US 65 and the Lincoln Highway at the Reed Niland Corner in Colo, Iowa. The first proposal is to just repair the bridge where the Lincoln Highway goes over US 65. This estimated cost is \$740,000.

Proposal 2, shown in Map 8 would raise US 65 up to meet the Lincoln Highway and put stop signs on the Lincoln Highway. The ramps would then be removed. This was one of the first, if not the first designed on-off ramp in the state.

Problems would still occur as US65 travels under the railroad to the south and that bridge is actually a lower height than the current US 65/Lincoln Highway bridge.

The estimated cost would be \$ 2,488,000 for this project.

The residents at the DOT public meeting voiced their opinions and preferred the bridge repair instead of the whole road revision.

Map 9 shows the proposed Grand Junction changes. The Lincoln Highway travels in a straight line under Highway 30, parallel to the Union Pacific railroad. A bridge on Highway 30 that goes over the West Beaver Creek will be converted into a box culvert and the overpass bridge over the Lincoln Highway.

Map 10 shows the project to widen the Lincoln Highway traveling from Dunlap to Woodbine.

Changes in Road Aesthetics

Members of the Lincoln Highway Association (Bob and Joyce Ausberger) worked with the Iowa DOT and their aesthetic bridge designer, Kimball Olson, to develop ways to add a Lincoln Highway element into future DOT projects. The first project to use this idea is the Grand Junction overpass near the Lion's Tree Club Park (Map 9). What follows are the design elements that will be incorporated.

US 30 over 222nd Street and UPRR

Greene County Grand Junction, IA



Proposed Bridge Conceptual Design Features (07 February 2014):

- · Special concrete shaping at the piers and abutments to commemorate the Lincoln Highway
- Lincoln Highway marker icons at the four corners of the bridge, including cast stone "L" insignia, galvanized metal "lowa" coins, and long-life mineral silicate paint accents
- Piers include a total of 12 fluted columns and pier cap cornices to recall the front portico of the Lincoln Memorial in Washington, D.C.









View of proposed bridge looking east along 222nd Street.



View of proposed bridge looking northwest from 222nd Street.



Detail view of proposed bridge pier columns and cap.



Detail view of Lincoln Highway marker icon located at each corner of bridge.



The approval of these design elements led Kimball Olson to consider the following design for other projects. Although, the Lincoln Highway logo could be added to the five overpasses in the Mt Vernon/Lisbon project, the Iowa Lincoln Highway did not agree to add to the new Highway 30, which is not the Lincoln Highway.

The following design, however, was approved by the LHA to be used on the overpass near Youngville in Benton County.





As noted earlier, since the Lincoln Highway is in some locations the same as Highway 30, the DOT may have upcoming projects for many years that affect the road. If bypasses are created, the Lincoln Highway may transfer to county jurisdiction. It will be very important for the Lincoln Highway Heritage Byway to keep current on changes to the road. The Lincoln Highway Heritage Byway, Iowa Lincoln Highway Association, and DOT staff will work to incorporate the logo into road design where appropriate.



Chapter 4: Weaving Strategies into Action





Section 1: Preserving and Maintaining the Intrinsic Qualities and Amenities

The Lincoln Highway Heritage Byway (LHHB) crosses through 13 counties in Iowa. The counties in this corridor through Iowa have some of the most unique lands and land forms in the state and transcends the spectrum of the most productive agricultural land in the world to secluded natural areas that provide critical habitat for 13 federally listed threatened and endangered species of plants and animals.

lowa is one of the most altered landscapes in the world and has seen the conversion of a prairie and grassland environment to one of high production and intensively managed modern-day agriculture. Not only has much of the native prairie/grasslands been converted to agricultural land, but much of it has been drained with both surface and subsurface drainage systems or tile drains many of the wetlands that once existed and limited agricultural production.

In addition, as lowa transitioned from the early subsistence farming to present day production farming, a road system was installed that places a road around all four sides of many square mile sections of land, making aerial views of much the land look as if it were a giant checker board.

In the 13 counties that the Lincoln Highway Heritage Byway crosses there are 5.5 million acres of land, of which 4.9 million acres are utilized in high intensity agricultural production. Each year, most of the 4.9 million acres of agricultural land undergoes intensive tillage, preparing this land as a seed bed for planting. The land is then planted in April and May, cultivated and managed throughout the summer and harvested by mid-to-late October. During this short nine-month intensive period the crop that is produced is estimated to have a value of \$4.5 billion. This intensive agricultural production truly alters and manipulated approximately 90 percent of the land in each coun-

ty the LHHB passes through each year.

The river system delineates the LHHB in Iowa. It begins with the Mississippi River on the eastern side of the state and ends with the Missouri River on the western side of Iowa. The LHHB crosses Iowa seven major internal rivers systems. From east to west: the Wapsipinicon, Cedar, Iowa, Skunk, Des Moines, Raccoon, and Boyer intersect with the Lincoln Highway Heritage Byway. It is these river systems that have defined the non-agricultural areas of the state. It is the geologic incising of the rivers into the prairie system that has left the steep forested and forested riparian areas that punctuated the miles of intense agriculture. These river systems have been the travel corridors for Native American cultures, the in-roads for early settlement and remains as the last piece of forgone landscape of forest. These systems exist today because of the incising of the river into the prairie system formed forested valleys too steep or too wet to be farmed. It is in these riverine systems that most of the habitat for the federally listed Threatened and Endangers species habitat exists and in many situations it holds much of our remnants of our archeological past. However, the single most important feature of the riverine systems may be that the forested areas associated with them provide protection of holding soil in place on steep highly erodible sites. They act as a final filter for waters coming of our agricultural planes. Although not adequate to clean our ground waters they are the final filtrations as water leaves lowa. Without these riparian and forested water filters, and the forests on the steep highly erodible slopes, much more of Iowa would find itself in the Gulf of Mexico.

The 13 counties that the Lincoln Highway Heritage Byway passes through were never heavily forested. Recurrent prairie fires contained the forest expansion into the prairies in pre-settlement times, and agriculture today limits where forests exist. At the time of settlement in the 1850/60's these 13 counties had approximately 750,000 acres of forest land in them. Today, there is less than half that amount.

These forested corridors also contain much of the publically owned recreation and public use areas. With the Lincoln Highway Heritage Byway corridor being about ten miles (five miles each side of the Lincoln Highway Heritage Byway) wide, there are about 2.1 million acres in the corridor. Within this corridor there are about 41,000 acres of public use areas. As travelers cross lowa on the Lincoln Highway Heritage Byway, they will find it much of the publicly owned recreation lands located in the seven major river drainages.

A true challenge for the Lincoln Highway Heritage Byway is to find the mechanism that allows for the enhancement and preservation of these much needed and essential forested riverine corridors.

A chart outlining the public use areas within five miles of the Lincoln Highway Heritage Byway can be found in Appendix J.

County	Total Acres
Clinton	4,448,000
Cedar	3,727,000
Linn	4,588,000
Benton	4,595,000
Tama	4,623,000
Marshall	3,674,000
Story	3,635,000
Boone	3,666,000
Greene	3,641,000
Carroll	3,673,000
Crawford	4,572,000
Harrison	4,453,000
Pottawattamie	6,164,000
TOTAL	55,459,000

Subsection 1: Threatened or Endangered Species

There are several endangered or threatened species along the Byway and below are listed their Federal status, habitat, threats, and how their habitat could be improved.

Threatened and Endangered Birds

Bird	Federal Status	Habitat	Threats	Habitat Im- provement Guidelines
Piping Plover (Harrison)	Threat- ened	Wide flat, flat, sandy shorelines along River Small creeks and wetlands	Conversion of Missou- ri River to faster moving rivers with loss sandy shoreline Human dis- turbance during nesting Succession- al plant growth along san- dy beaches and sand- bars	Clearing of vegetation along sandy beaches and sandbars Limit human contact and other disturbance during nesting season
Interior Least Tem (Harrison)	Endan- gered	Sandbars along slow moving rivers	Conversion of Missou- ri River to faster moving rivers with loss shore- line Human dis- turbance during nesting Succession- al plant growth along san- dy beaches and sand- bars	Clearing of vegetation along sandy beaches and sandbars Limit Human contact and other disturbance during nesting season

Threatened and Endangered Fish

Threatened and Endangered Freshwater Mussel

Type of Fish	Federal Status	Habitat	Threats	Habitat Improve- ment Guidelines
Palid Sturgeon (Pottawat- tamie, Harrison)	Endan- gered	Large turbid rivers with rock or sandy bottoms Naturally meandering rivers with channels, backwater, diversity in water depths and velocities	Human modifica- tions of river habi- tat through dam con- struction and devel- opment of commer- cial naviga- tion	Mimic natural hydrologic flows in areas with flow control structures such as dams Limit new construction dams Avoid channelization of rivers
Topeka Shinner (Crawford, Carroll, Greene, Boone, Marshall)	Endan- gered	Prairie streams with clear, cool water Streams must have consistent year round flow Found seasonally after high water flows in oxbows	Degradation of water quality Stream siltation and disturbance Increased nutrient loads in streams and rivers	Restoration of sandy/ gravelly stream beds Enhancement of water quality and clarity Limit constructions of dams and in river structures Implementation of soil management on upland areas

Type of Mussel	Federal Status	Habitat	Threats	Habitat Improve- ment Guidelines
Higgens Eye Mussel (Linn, Clinton)	Endan- gered	Fresh water mussel found in larger rivers with deep and moderate current Bury themselves in sand gravel beds in river bed Siphons water through their system to remove organisms which they use for food	Water impoundments which slow currents and enhance siltation Decreased water quality Dredging which can cover and decrease bottom habitat	Increase water quality Reduce pesticide use and nutrient transport into river system Avoid land use sys- tems that enhance siltation in rivers



Higgens Eye Mussels

Threatened and Endangered Mammals

Type of Mammal	Federal Status	Habitat	Threats	Habitat Improve- ment Guidelines
Indiana Bat (Story, Tama)	Endan- gered	Large diame- ter, loose barked trees Like low lying areas near water for drinking and abun- dance of insects	Loss of large, loose barked trees and loose barked near water Human disturbance Pesticide use Contamination of water sources	Mainte- nance of large loose barked trees Building bat boxes Maintain- ing "snag" trees Planting trees Reduced use of in- secticides
Norther Long- Eared Bat (Pottawat- tamie, Boone, Story, Marshall, Tama,	Threat- ened	Over winters in caves, mines, cracks, and crev- ices Summers in and un-	Susceptible to disease—white-nose syndrome Loss of forest habitat	Do not disturb hibernat- ing bats Mainte- nance of large loose barked trees

Threatened and Endangered Snails

Type of Snail	Federal Status	Habitat	Threats	Habitat Improve- ment Guidelines
Iowa Pleis- tocene Snail (Clinton)	Endan- gered	Snails live in algif- ic talus slopes Need algific slopes to maintain no greater than 50 degree soil temps in summer and no less than 14 degrees in winter	Increased temperatures/climate change Loss of habitat due to disturbance, such as logging, grazing, road construction, human foot traffic, etc. Misapplications of pesticides Filling sinkholes	Excluding livestock and disturbance from algifil slope areas Limit pesticide use Not filling or disturbing sinkholes



der loose

bark and

crevices of trees

Building

bat boxes

Linn,

Cedar)

Northern Long-Eared Bat



Iowa Pleistocene Snail



Threatened and Endangered Plants

Type of Plant	Federal Status	Habitat	Threats	Habitat Improvement Guidelines
W. Prairie Fringed Orchid	Threatened	Mesic to wet tall grass prairie and sedge mead- ows	Conversion of prairie to ag, road or development	Early or late manage- ment burns
(Crawford, Story, Tama, Benton, Linn)			Invasion of non-native plants	Woody invasion removal
			Fragmentation	Limited haying and grazing
			Overgrazing and haying	Hand harvesting of seed
			Herbicide drift	Establish grassland buf- fers to lessen pesticide drift exclusion
E. Prairie Fringed Orchid (Linn)	Threatened	Mesic to wet tall grass prairie and sedge mead- ows	Conversion of prairie to ag, road, or develop- ment	Early or late manage- ment burns
(21111)		OWS		Woody invasion removal
			Invasion of non-native plants	Limited haying and grazing
			Fragmentation	Hand harvesting of seed
			Overgrazing and haying Herbicide drift	Establish grassland buf- fers to lessen pesticide exclusion
Prairie Bush Clover	Threatened	Well-moderately drained and drained tall grass	Conversion of prairie to ag, road, or develop-	Early management burns
(Story, Linn)		prairie	ment	Woody invasion removal
			Invasion of non-native plants	Limited haying and grazing
			Fragmentation	Handharvesting of seed
			Over grazing and haying	Establish grassland buf- fers to lessen pesticide
Meads Milkweed	Threatened	Mosic tall prairie	Herbicide drift	drift exclusion
	inreatened	Mesic tall prairie	Conversion of prairie to ag, road or development	Early management burns
(Clinton)			Invasion of non-native plants	Woody invasion removal Limited haying and
			Fragmentation	grazing
			Over grazing and haying	Hand harvesting of seed
			Herbicide drift	Establish grassland buf- fers to lessen pesticide drift exclusion

<u>Subsection 2</u>: County and City Comprehensive City and Co

The six intrinsic qualities (archaeological, cultural, historic, natural, recreational and scenic) and amenities will best be preserved through county and city comprehensive plans. A good plan will at least define appropriate include land use and create land use zones. At best, it will include detailed plans for arts, recreation, green space and vegetation, wildlife, natural resources, and other concepts important to the area. Chapter 2, Section 4 detailed what should or could be included in a comprehensive plan. County plans are adopted by their county's Planning and Zoning Commission and Board of Supervisors. A city plan is approved by the Planning and Zoning Committee and the City Council.

Plans and Ordinances

The Lincoln Highway Heritage Byway travels through 13 counties with varying ideas of what should be contained in a comprehensive plan. In Benton County, the comprehensive plan was created in 1984, is on paper, and can be found at the County Recorder's office in Vinton. It is a large document with outdated maps and statistics. The county has felt it was not worth spending the money and time to update the wording as their ideas for land use has not changed. Any land scoring a 70 or higher on the Corn Suitability Rating (CSR) will not be eligible for any improvements on the land. Most of the ground on either side of the Lincoln Highway in Benton County is at 70 or higher. So no new improvements will be allowed. However, the Youngville Café, already at the intersection of US Highway 218 and the Lincoln Highway, is grandfathered in and could rebuild should it be met with a natural disaster or fire.

In Story County, the area between Lincoln Highway and the new US 30 is targeted for strong commercial development. The area already contains stover (cornstalk) piles for the DuPont Cellulosic Ethanol Plant outside Nevada, the cellulosic plant itself, and the Lincolnway Energy ethanol plant as well. There are many semis traveling between the two roads (Lincoln Highway and US 30.)

Benton and Story counties are at extreme opposite ends of the Lincoln Highway corridor land use and the other 11 counties fall somewhere in-between.

Cities, like counties, should also have comprehensive plans that cover the same issues- land use, recreation facilities, etc. The City of Tama does not have a comprehensive plan and the Byway will encourage them to develop a plan.

The Byway will monitor each county or city plan on a regular basis and be aware of revisions and the creation of any new plans.

City and County Ordinances

Ordinances are the enforceable rules and regulations approved by a city or county and are created by using the plan as a guide. Ordinances are written with specifications such as signage dimensions, locations where a sign may be installed, if signage lighting is allowed, if multi-family housing is allowed in an area, if a new development must have a certain size green space included, etc. These ordinances are passed by the city council or Board of Supervisors and enforced through the planning departments or zoning officer.

Each city may have its own planning commission, attorney, or city council who reviews the ordinances. Land use zoning may also include an overlay zoning district which is placed over an existing base zone. The overlay district can share a common boundary with the base zone or cut across base zone boundaries. An example would be to protect a natural resource contained within a zone. Ordinances in the overlay district would be different than in the base zone.

Some other ordinances a city or county may approve are:

- Sign Ordinance
- Subdivision Ordinance
- Planned Conservation Development Ordinance
- Telecommunication Tower and Antennae Ordinance
- Small Wind Energy Systems Ordinances
- Property Tax Exemptions

<u>Subsection 3</u>: Department of Transportation and the Intrinsic Qualities

As changes are made to the road by the Department of Transportation (DOT), some intrinsic qualities may be affected. The Lincoln Highway was the first transcontinental road, stretching east to west across lowa and since the early days, and has been a road deserving attention for improvements. As towns grew around the road and businesses sprung up to accommodate the traveler, it is an odd form of a complement that the vehicle loads are now too heavy in some locations and require building bypasses. Bypasses in one way, help preserve the original Lincoln Highway route, but they also drive the traveler away from it.

The Lincoln Highway Heritage Byway should keep abreast of the changes to the road and help identify ways to encourage travelers to drive the Byway.

Programmatic Agreement Signed in 2006

A programmatic agreement among the Federal Highway



Administration, the State Historical Preservation Officer, and the Iowa Department of Transportation was created in 2006 regarding the "Implementation of All Highway Projects Affecting Historically Significant Segments of the Lincoln Highway Corridor in Iowa." It was signed by representatives of the Federal Highway Administration, the Iowa Department of Transportation, and the Iowa State Preservation Officer, as well as the president of the Iowa LHA, Story County Board of Supervisors, Linn County Board of Supervisors, Clinton County Board of Supervisors, and the Mayors of Wheatland, Chelsea, Mechanicsville, Colo, Denison, Belle Plaine, Logan, Dunlap, and Lowden.

This document spells out specific sections or structures on the Lincoln Highway that has been deemed historical and should be preserved. Pages from the document can be found in Appendix K.

Resources and Amenities along the Byway

Attractions and amenities will also need the Byway's assistance from time to time. The Byway will need to keep current on the conditions of all Byway related attractions and amenities. This could be done through partnering and contact with economic development groups, chamber of commerce, community groups, conservation boards, and the attractions and amenities themselves. The Byway could assist by writing grants, seeking other funding sources, or writing letters of support.

Natural Resources

Among the most delicate intrinsic qualities are the natural resources as once they have been disturbed, changed, or removed, they cannot be rebuilt as authentic resources.

Section 2: Interpretation, Heritage

Tourism, and Visitor Management

<u>Subsection 1</u>: Interpretation

The Lincoln Highway Association, since being re-formed in 1992, has developed its own interpretive plan. The following were identified as National LHA themes:

- Westward Movement in the 19th century through wagon trails and railroads
- Auto trails, the campaign for a transcontinental auto highway, and the LHA
- Designating the route ("Main Street across America")Paving the highway
 - Development of a national highway system, including

- from named to numbered highways
- Route changes, including from Lincoln Highway routes to US1, 30, 40, 50, and I80
- Growth of the commercial roadside along the Lincoln Highway and successor highways
- Impact of Lincoln Highway on popular culture and public consciousness

Iowa Lincoln Highway themes identified by the LHA are:

- In the Mud: the road problem in Iowa, including reports by early motorists
- How lowa got out of the Mud
- Early routes across Iowa, including River to River Road, Iowa Transcontinental Highway, Lincoln Highway
- Lincoln Highway as "Iowa's Main Street"

Two areas identified as State Interpretive Centers are:

- Clinton
- Harrison County near Missouri Valley (a Welcome Center through the State of Iowa program)

Regional Interpretive Centers:

- Mt.Vernon region
- Tama/Belle Plaine region
- Colo region
- Grand Junction region
- Carroll region






Photo from construction of the Harrison County Welcome Center

- Bridges of Wapsipinicon Flood Plain, Clinton County
- Mt. Vernon Viaduct, Linn County
- Youngville Station. Benton County
- Sankot Garage, Lincoln Café and Preston Station all in Belle Plaine, Benton County
- Lincoln Highway Bridge, Tama, Tama County
- Shady Oaks Camp, Cabin Courts and Tree House, Marshall County
- Watson Grocery, State Center, Marshall County
- Lincoln Prairie Park, Ogden, Boone County
- Marsh Rainbow Arch Bridge, Boone County
- Jefferson Depot, Greene County
- Eureka Bridge, Greene County
- Westside Prairie Park, Westside, Carroll County
- Woodbine Brick Streets, Harrison County


In 2015, the Iowa Byways program participated in a Resource Conservation and Development (RC&D) project to create two conservation related interpretive panels to be placed along each Byway. Schmeekle Reserve from Stephens Point, WI was contracted through the DOT program

to develop an interpretive plan for each Byway. They supplied the Byway program with templates for the panels. The Lincoln Highway Heritage Byway panels are installed at the Lincoln Prairie Park on the west edge of Ogden and at the Lions Club Park, east of Grand Junction. The panels are shown below.

Sign at Lions Club Tree Park:



Sign at Lincoln Prairie Park, Ogden



The base is made from weathered steel with the lowa Byways logo cut out in the bottom section. The top of the base has either three cornflowers or three butterfly cutouts in the arch. Additional signs would keep the Byways logo cut-out and the top three cutouts would change depending on topic of the sign.

The Greene County LHA was funded by a grant from the Greene County Community Foundation to install more interpretive signs in Greene County with the Iowa Byway and Lincoln Highway Heritage Byway logos. The project will be completed by the end of 2016.

Schmeekle Reserve will incorporate the LHA interpretive ideas into the Interpretive Plan for the Lincoln Highway Heritage Byway and the plan should be completed in the winter of 2016-17. This will be a separate document and should be referred to for further information.



Sign installation at Lincoln Prairie Park in Ogden



Subsection 2: Heritage Tourism

What is Heritage Tourism?

According to the Michigan State University Museum, a Smithsonian Institute Affiliate,

"Heritage tourism encompasses elements of living culture, history, and natural history of place that communities value and steward for the future. These elements are very specific to the community or region and can contribute to pride, stability, growth, and economic development. Heritage and culture are especially critical in rural settings."

The MSU Museum further defines it as

"Heritage is what we value as a people and choose to pass on to future generations. Heritage has shaped the past and present, will influence future development, and can contribute to stability, growth, and economic development."

Through the Corridor Management Plan process, the Lincoln Highway Heritage Byway conducted community input meetings and gathered intrinsic quality points from these meetings. Even though it is a "heritage" Byway with the historic and cultural being the most prominent qualities, there is more to the story of the Byway through the natural features that helped create and often hindered the road in the early days, recreational opportunities along the route, and scenic areas along the many rivers and hills of lowa.

In the CMP process, communities have identified what it is they wish to pass down to future generations, how they would like their communities to develop, and how the Byway will aid in economic development. It is through this collaboration that the Corridor Management Plan was able to evolve into state and local projects to protect, preserve, educate, and celebrate the many attractions and sites along the route and in the communities it connects.

Why is Heritage Tourism Important?

The popularity of heritage tourism has increased in the past few years as noted on the MSU Museum website,

"For example, between 1996 and 2002 heritage travel increased by 13 percent, more than twice the growth of U.S. travel overall (5.6 percent).

Tourism is big business. According to statistics from the

U.S Travel Association (USTA), in 2010 travel and tourism directly contributed \$759 billion to the U.S. economy. Travel and tourism is one of America's largest employers, directly employing more than 7.4 million people and creating a payroll income of \$188 billion, and \$118 billion in tax revenues for federal, state and local governments. In addition to creating new jobs, new businesses, and higher property values, well-managed tourism improves the quality of life and builds pride in the community. That is particularly true for the heritage segment of the market.

A national study completed by Mandala Research in the Fall of 2009, *The Cultural and Heritage Traveler*, indicated that 78 percent of U.S. adults who traveled for leisure in 2009 (118.3 million travelers) were considered heritage travelers. Heritage travelers stay longer and spend more money than other kinds of travelers, making them a very attractive target tourism market.

The U.S. Travel Association (USTA)'s 2003 *Cultural/Historic Traveler* study confirmed that cultural heritage travelers take frequent trips, with 25 percent taking three or more trips a year.

Heritage travelers are more likely to take part in a wide variety of activities when they are traveling: 17 percent participate in four or more activities compared with 5 percent of all travelers. Other activities such as visiting state/national parks, participating in culinary activities such as sampling artisan food and wines, visiting farmers' markets and enjoying unique dining experiences rank highly with this target audience. The Mandala study found that heritage travelers are looking for more than just museums or historic sites. They are interested in "experiences where the destination, its buildings, and surroundings have retained their historical character...as well as lodging that reflects the local culture." Combining experiences at historic sites with complementary attractions is an effective strategy to use heritage tourism to increase the length of stay and tourism expenditures."

Heritage Tourism Importance in Iowa

The Iowa Tourism Office uses the U.S. Travel Association's Travel Economic Impact Model (TEIM) to generate statistics on the economic impact of tourism. In Iowa, domestic travelers spent a total of \$8.06 billion in 2015 and tourism supported 67,400 in travel-generated employment. This translates into a payroll of \$1.28 billion in payroll. Tourism brought in \$466.7 million in travel-generated state tax receipts.

Subsection 3: Visitor Management

One of the Lincoln Highway Heritage Byway's goals is to encourage travelers to visit attractions and sites along the Byway. If the numbers of travelers are not managed "correctly," it may lead to a burdensome load for attractions and even cause deterioration to the sites. Managing visitors, or at least developing a policy to manage them, is a priority to help ensure all guests have a pleasurable experience.

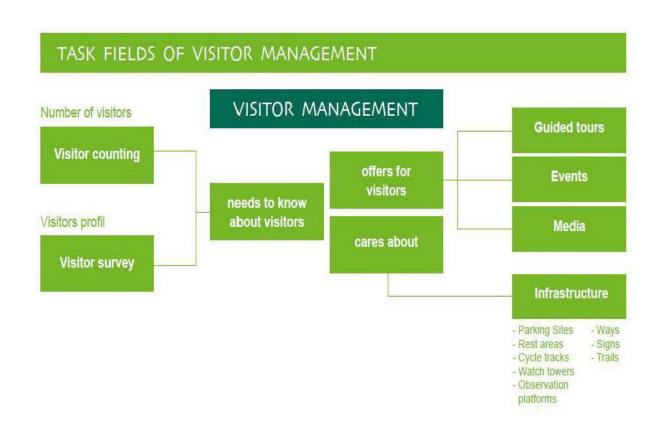
According to Parks and Benefits website,

"A successful visitor management requires qualitative knowledge of visitor numbers and activities undertaken in the protected area. Also accurate information on visitors' wishes is needed.

The aim of visitor management is not only to observe visitors and report about them. The management has also to deal with the visitor flows and activities against negative impacts on environment and nature resources. It is recommended to develop a system of cooperation between protected areas and tourism operators/businesses. Cooperation can support the visitor management and provide better services and more qualitative information to visitors.

A good example of visitor management is at George Washington's Mount Vernon Estate. Tickets are sold to tour the house at a specific time. By knowing how long the house tour should take, a limited number of people are allowed to see it every half hour. The line for the tour is somewhat long, but moves rather quickly. Visitors are entertained by folks in period costume while they wait, which makes the time in line less unpleasant.

There are different strategies that could be employed to manage visitors. The following table was taken from the United Nations Environment Programme website to show the best strategies they have identified in the management of visitors. The goal is to provide an informative and enjoyable visit for all visitors. Although the ideas are for a park, the same ideas could be adapted for any attraction.





Strategy	Management tactics and techniques
Reduce use of the entire protected area	Limit number of visitors in the entire protected area Limit length of stay Encourage use of other areas Require certain skills and/or equipment Charge a flat visitor fee Make access more difficult in all wilderness
2. Reduce use of problem areas	Inform about problem areas and alternative areas Discourage or prohibit use of problem area Limit number of visitors in problem areas Encourage/require a stay limit in problem areas Make access harder/casier to areas Eliminate facilities/attractions in problem areas, improve facilities/attractions in alternative areas Encourage off-trail travel Establish different skill/equipment requirements Charge differential visitor fees
3. Modify the location of use within problem areas	Discourage/prohibit camping/use of horses Encourage/permit camping/horses in certain areas Locate facilities on durable sites Concentrate use through facility design or info Discourage/prohibit off-trail travel Segregate different types of visitors
4. Modify the timing of use	Encourage use outside of peak use periods Discourage/ban use when impact potential high Fees in periods of high use/high impact potential
5. Modify type of use and visitor behaviour	1. Discourage/ban damaging practices/equipment 2. Encourage/require behaviour, skills, equipment 3. Teach a wilderness ethic 4. Encourage/require a party size and/or limit on number of horses 5. Discourage/prohibit borses 6. Discourage/prohibit pets 7. Discourage/prohibit overnight use
6. Modify visitor expectations	Inform visitors about appropriate wilderness/PA uses Inform about potential conditions in wilderness/PA
7. Increase the resistance of the resource	Shield the site from impact Strengthen the site
8. Maintain/ rehabilitate resource	Remove problems Maintain/rehabilitate impacted locations

Section 3: Roadway Safety

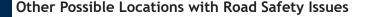
As stated before, the Lincoln Highway Heritage Byway is in some cases the same as Highway 30 and is given much attention by the DOT for improvements and safety issues. As shown in the Chapter 3, changes are scheduled to occur on the Lincoln Highway and new bypasses installed will affect the Lincoln Highway which should also make the road safer. The DOT lists projects that are programmed to respond to safety issues and they may be found at http://www.iowadot.gov/program_management/FINAL_2016-2020_5YrProg.pdf. Projects listed in this report for the 2016-2020 years are within LHHB counties, but only one is directly on the Lincoln Highway. The City of Clinton is scheduled to do "Intersection pavement marking alignments and signage upgrades and signal timing on US 30" (which is the Lincoln Highway) for a cost of \$35,000.

Subsection 1: Top 200 Iowa Crash Iowa Sites

The DOT also compiles the top 200 crash sites based on accident reporting. The most current information available is from 2013 and the report is called "Top 200 Safety Improvement Candidate Locations (SICL) - Intersections." Of the 200 crash sites, 12 are on the Lincoln Highway and are listed in the table on the next page. Five of them are within the City of Ames. A new Lincolnway Corridor Plan is being created by the city of Ames, and hopefully it will help resolve these safety issues within the city limits. A more recent fatality, not shown in this table, occurred at the corner of Ash Ave and Lincolnway. The accident occurred December 14, 2015 and involved an Iowa State University student who was hit by a CyRide bus. The student was left in the street with serious injuries which led to her death and after investigations, the CyRide bus driver was charged. The City of Ames plan should also address this intersection.



Rating Number	City, if within limits	County	Road/Intersection	Problem	Fatalities/#
73		Benton	US 30/73 St & Co Rd V44/16th Ave	Ran a stop sign	Yes-3
194		Benton	US 30/73 & Co Rd V66/21st Ave	Swerving, FTY (failure to yield) from stop, too fast	Yes-3
182	Cedar Rapids	Linn	8th Ave SE & 6th St SE	Ran signal, left turn, improper action	No
50	Ames	Story	Lincolnway &Welch Ave	Too fast/close, FTY to pedestrian	No
95	Ames	Story	US 69/Lincolnway & Clark Ave & S Walnut St	Left turn, too close/fast	No
97	Ames	Story	Lincolnway & Uni- versity Blvd	Ran signal, left turn, too fast/close	No
103	Ames	Story	U S 69/S Duff Ave & Lincolnway	Ran signal, left turn, too fast/ close, improper action	Yes-1
153	Ames	Story	US 69/Lincolnway & Grand Ave	Ran signal, left turn, too close, improper turn	No
188	Beaver	Boone	US 30/220th St & B Ave	Swerving road construction- on a Thurs at noon	Yes-2
52	Council Bluffs	Pottawattamie	U S 6/W Broadway & S 8th St & N 8th St	Ran signal, left turn, too close	No
149	Council Bluffs	Pottawattamie	U S 6/W Broadway & S 21st St & N 21st St	Ran signal, too close, imp action, right on red	No
180	Council Bluffs	Pottawattamie	IA 192/S 6th St & W Broadway & Broad- way Kanesville	Ran Signal, too close, improper turn	No



The Lincoln Highway Heritage Byway has identified two other possible safety locations.

One is in Linn County at the corner of Munier Rd and 35th Street, part of the Byway loop section. As the traveler heads south, they come upon a T-intersection with a steep slope. It is difficult to see traffic coming from the east. If icy, the vehicle would have a hard time scaling the slope and make a turn in either direction before sliding back down the hill.

The second location is in Crawford County on the west side of Denison. Highways 59, 30, and 39 all meet at a confusing intersection. The locals call it a "Can of Worms." The Lincoln Highway Heritage Byway traveler has the most convoluted route to make it across another four-lane road and enter the city of Denison. The DOT has talked about this intersection, but as of date the Byway is unaware of any planned changes to the road.

<u>Subsection 2</u>: Railroads Crossings and the Lincoln Highway

The Lincoln Highway travels adjacent to the Union Pacific Railroad either to the north or to the south for a good share of the route. The road crosses the railroad several times and this could cause vehicular/train accidents. The DOT does not include any vehicular/train accidents in the top 200 crash sites, so this CMP has identified all crossings in the aerial shots and Google earth photos found in Appendix L. Some of them are underpasses or overpasses, but many are at-grade crossings.

Subsection 3: Bridges

See the maps in Chapter 3 for locations of bridges on the Lincoln Highway. Bridges often are a concern as they form ice in the winter months faster than regular pavement as the underside is exposed to the elements. In some situations, bridges may be susceptible to high winds.

Subsection 4: Complete Streets

Accommodating Bicyclists and Pedestrians through

"Complete Streets"

Across Iowa, the Lincoln Highway serves as an important transportation corridor, tourist destination, and historical landmark. Though originally designed for automobiles, new traffic from cyclists, pedestrians, and other forms of transportation provides new opportunities for the historic road. Complete streets, streets that accommodate pedestrians, bicyclists, transit, and cars, can improve the

Lincoln Highway's appearance and function, attract new visitors, and better serve local residents and businesses (American Planning Association, 2016).

"Complete streets is about integrating the needs of all users into transportation planning processes from the very beginning. And the benefits of this include improved safety, greater economic revitalization, reduction in greenhouse gas emissions, and the improvement in health from people getting more physical activity [which makes] communities more sustainable and more healthy."

Barbara McMann, Executive Director of the National Complete Streets Coalition

Streets that are "complete" move all people conveniently and safely; slower speeds help reduce traffic fatalities and injuries through medians, bike lanes, and wider sidewalks. Additionally complete streets provide recreational opportunities that help citizens stay active and prevent disease. Safer and more easily-accessible main streets can revitalize rural and urban communities, and complete streets also provide travel options and improve safety for at-risk populations including children, older adults, and people with disabilities (Iowa Department of Public Health, 2014).

Complete street design considerations include skinnier streets to slow travel speeds and increased street connectivity for greater accessibility. The design of complete streets is also context specific. A complete street in a neighborhood may require sidewalks and shared roadway bicycle facilities while a complete street along a highway may require a separated trail (Iowa Bicycle Coalition, 2014). Streets adjacent to commercial, mixed-use, residential, or industrial land uses have different design challenges and opportunities, but they can all be designed as complete streets (American Planning Association, 2006).

The costs associated with complete streets are often no more and many times cost less than traditional roads. Overtime, small projects along the road, such as raised medians, pedestrian refuge islands, transit shelters, and street furniture, can have a significant impact without requiring a large budget (American Planning Association, 2006). Stepping beyond the original design of the Lincoln Highway by increasing travel options, flexibility, and usability will create a new network of travel for everyone along the highway (McCann and LaPlante, 2008).

Complete Streets along the Lincoln Highway

As the Lincoln Highway continues to evolve throughout the years, communities are recognizing the importance of preserving the highway's sense of place while also accommodating all travelers.

Lancaster, Pennsylvania, an inland town with a population of about 60,000, integrated complete streets into the city's 2015 Lincoln Highway Streetscape Plan. A gateway into Lancaster County, the Lincoln Highway in Lancaster had lost its unique identity and struggled with safety, efficiency, and aesthetic issues (IBI Group, 2015).

The plan's study area encompasses a 2.5 mile segment of the Lincoln Highway, which has high traffic volumes and speeds, a large proportion of truck traffic, and limited sidewalks. In response, the plan aims to transform the corridor from a standard highway into a safer, more attractive roadway with a stronger sense of place (IBI Group, 2015).

Design principles include slowing traffic, providing multi-modal access along the entire corridor, buffering sidewalks from traffic, reallocating underutilized right-of-ways, maintaining consistent through lanes, reducing conflicts, increasing safety with protected left turn lanes, integrating signage and wayfinding, incorporating stormwater management facilities, and enabling interconnectivity (IBI Group, 2015).

Complete Streets in Iowa

Today, complete streets policies in Iowa are bolstered by statewide programs that promote shared values of safety, accessibility, and well-being, such as Safe Routes to School and the Healthiest State Initiative. The Safe Routes to School (SRTS) program is an effort to increase safety and promote walking and bicycling to school (Iowa Department of Transportation, 2016). The Healthiest State Initiative is dedicated to making Iowa the healthiest state in the nation; the program also supports complete streets policies that improve the health of citizens (Healthiest State Initiative, 2016).

Though Iowa communities along the Lincoln Highway vary in size and character from small to large and rural to ur-




Image from IBI Group, 2015

ban, complete streets can be implemented in any setting. Cities such as Cedar Rapids and Marion have already adopted complete streets policies. The City of Ames is working to create a complete streets policy, while Clinton and Council Bluffs have complete street language integrated into their comprehensive plans (Iowa State University Extension and Outreach, 2016).

However, there are still a number of Lincoln Highway communities in lowa without complete streets policies. The following case studies illustrate how complete streets can be integrated into small, medium, and large cities across the state.

Moville, Iowa

In Moville, a town of about 1,600 in north-western lowa, many parents were hesitant to allow their children to walk to school. There was no designated walking route that drivers were aware of, and the sidewalks were also lacking curb ramps to ease passage to the



Figure 1 image from visitmoville.com

street for pedestrians and cyclists. After a walkability assessment to gauge the condition of sidewalks and signage, the City of Moville passed a Complete Streets Resolution March 2, 2016 that says improvements to sidewalks and trails should be made in the upcoming years. Additional curb ramps and ADA pads will be installed funded in part by a three-year, \$120,458 grant awarded to Southland District Health Department and the Live Healthy Siouxland Coalition by the Centers for Disease Control and prevention. Ultimately, city officials hope to increase opportunities for physical activity and help students navigate to and from school safely (Butz, 2016).

Muscatine, Iowa

With a population of about 22,887, Muscatine is a growing city with one of the best complete streets policies in the nation. Muscatine has been involved in the Blue Zones Project initiative, which encourages all lowa communities



Figure 2 image from localtywquad.files. wordpress.com

to change their built environments to make the healthy choice the easy choice. The creation and adoption of a

complete streets policy reinforced Muscatine's commitment to the Blue Zones Project and allowed the city to create written transportation policy that met the community's vision of safe, walkable streets (Anderson, 2014). In 2013, Smart Growth America ranked Muscatine as eighth nationwide for its complete streets program (Liegois, 2014). The city is currently considering incorporating a "green streets" policy into future transportation planning, which would involve sustainable rain water runoff and drainage (Mason, 2016).

lowa does not have laws requiring helmets when riding bikes or motorcycles, but protective gear is suggested. Cell phone usage is illegal for all learner permit and intermediate license holders. All drivers, regardless of age, are banned from texting.

Dubuque, Iowa

Dubuque is home to approximately 57,637 lowans, and in 2012 the city completed an extensive renovation of its Historic Millwork District. The \$7.7 million project was designed with complete streets in mind and included safe and handicap-accessible street use for drivers, pub-




Figure 3 Image from streets.mn

lic transportation users, bicyclists, and pedestrians (City of Dubuque, 2016). Other sustainable elements included LED lighting, recycled brick and concrete, and permeable pavement. Additionally the Millwork District's history was incorporated into the project through the preservation of old railroad tracks in the street design (City of Dubuque, 2016). Complete streets in the Millwork District built upon the city's sustainability vision and capitalized on the district's assets to create a compact, walkable environment for over 1,000 residents (Environmental Protection Agency, 2013).

Subsection 5: Other Safety Issues

The Department of Motor Vehicle has more information relating to safety on their website, http://www.iowadot.gov/index.html#/services

The law states:

- A child under 1 year old who weighs less than 20 lbs. must be secured in a rear-facing child restraint system.
- A child under 6 years old must be secured in a safety seat or booster seat. A seat belt alone is not appropriate.
- Children between 6 years old and 11 years old must be secured in a child restraint system or by a safety belt.
- All children under 18 years old must wear a seat belt in the back seat.
- Everyone in the front seat must wear a seat belt.



Chapter 5: Stewardship





Section 1: Iowa Department of Transportation Support

The Iowa Department of Transportation has contracted with Resource Conservation and Development (RC&D) organizations in the state of Iowa to manage the Scenic Byways. As new Byways are added to the program, other organizations may be asked to help with management in their local areas.

Contracts between the RC&D's (or other organizations) and the lowa DOT are negotiated every three years. Deliverables are identified and agreed upon by both parties. Samples of deliverables are meeting with stakeholders, creating marketing materials, attending Byway meetings, and taking the lead on a state Byway project. This is called the Sustainability Agreement and is broken into phases and years. The DOT has a base funding amount per Byway and then pays an amount per mile to the Byway to carry out the Sustainability Program. This system may change under different 3-year contracts as they are written.

The DOT has also helped fund the Corridor Management Plans for each of the Byways. This is a long range plan and helps identify projects related to the specific Byway.

The funding from the Department of Transportation is essential to the Iowa Byways program. You can find more information on the Iowa Byways program at http://www.iowadot.gov/iowasbyways/index.aspx.

The Federal Highway Administration (FHWA) has a program still in existence but no longer funds byway development project. The LHHB had received funding to complete an interpretive plan, LIDAR, and other photo projects.

State Scenic Byway Program

The State Scenic Byway Program was established to identify, protect, and enhance roadways in lowa that exemplify the state's scenic and historic resources. This effort

is carried out through volunteer work and cooperation between interested citizens, organizations, local governments, and the DOT; however this is not a funding program. The DOT designates a route as a State Scenic Byway on the basis of scenic and historic qualities, using established criteria. Applicants are then responsible for funding tourism and promotional plans. Federal grant opportunities may be available for scenic byways for certain infrastructure projects (see the <u>Federal Transportation Alternative Program</u> for more information).

Section 2: Lincoln Highway Association Support

The Lincoln Highway Association (LHA) has been an integral part of the Lincoln Highway Heritage Byway creation. They are the experts in the highway's history. The group was originally created to help layout the route and promote the road. The LHA worked with locals to make road improvements, create the Seedling Mile, oversee the Boy Scout marker installation, and push for a number in the new highway naming system.

In 1991, several Greene County, Iowa residents who were interested in saving the Eureka Bridge formed the Greene County Lincoln Highway Association. A year later, in 1992, the same group formed the national Lincoln Highway Association. Of the 867 national members, Iowa has 125 members. The LHA will celebrate their 25th anniversary at the national conference to be held in Denison, Iowa in 2017.

In Iowa, the LHA was the applicant requesting the Iowa Department of Transportation to consider the Lincoln Highway as designated Byway.

The Lincoln Highway Heritage Byway and Prairie Rivers of Iowa, the RC&D that manages the Byway, are supporters of the LHA just as the LHA continues to be supporters of the Byway. The Byway coordinator, housed at the Prairie Rivers of Iowa office, serves as the secretary of the Iowa LHA and has attended several National LHA conferences.

Prairie Rivers of Iowa also assists the Iowa LHA and county LHA groups with grant applications, creating brochures, and interpretive panel design and fabrication. Prairie Rivers of Iowa's marketing department also creates the Iowa LHA quarterly newsletter, maintains the Iowa LHA website and Facebook pages.

Section 3: Byway Coordinator

The Byway Coordinator serves under a contract between the Iowa Department of Transportation and the RC&D (or other organization) with which they work. The Lincoln Highway Heritage Byway Coordinator operates from the Prairie Rivers of Iowa office, currently in Ames, which is centrally located along the Byway.

The Coordinator works with a multitude of entities, some of which are: the Department of Transportation, other lowa Byways, other states' Lincoln Highway Byway coordinators, the Iowa LHA, the National LHA, 43 Cities along the Byway, 13 Counties along the Byway, Conventions and Visitor Bureaus, Chamber of Commerce, planning groups, tourist attractions, historical societies, colleges and universities, ethnic groups, County Conservation, Department of Natural Resources, and private individuals.

Because of the length of the Byway and the diversity of the intrinsic qualities, the best way for the Coordinator to learn about the Byway is to travel it and make connections with all of the groups listed above. The public input meetings as part of the Corridor Management Plan was certainly just such a vehicle as the Lincoln Highway Corridor Management Plan project manager changed half way through the process. By including the Coordinator in these public meetings, it was an easier transition between project manager and the Byway Coordinator and allowed for the process to continue almost seamlessly.

Section 4: Advisory Board

The Lincoln Highway Heritage Byway Advisory Board was created to give input and direction towards the deliverables listed in the DOT contract, help develop the Corridor Management Plan process and give guidance as the Plan is carried forward. The Board meets at least once per year.

The current members are:

- Bob Ausberger, Greene County LHA Consul, Grand Junction
- Kathy Dirks, Harrison County Historical Village and Welcome Center Director, Missouri Valley
- Mitch Malcolm, Belle Plaine Area Museum Director, Belle Plaine
- Tonia McCarley, Prairie Rivers of Iowa Board member, Ames
- Matt Parbs, Sawmill Museum Director, Clinton

 Alan Robinson, former Jefferson Matters Director, Grand Junction

Section 5: Partners

As mentioned in the Coordinator section above, many groups are partners of the Byway. The LHA, the group that helped create the Byway, has the longest history as a partner of the Byway.

The Byway and Prairie Rivers of Iowa has also partnered with the University of Iowa's Office of Engagement to aid in statewide project development and through trainings on identified topics to advance the Byway and RC&D organization.

Other groups the Lincoln Highway Heritage Byway will partner with include Silos and Smokestacks, a National Heritage Area. This partnership is identified in the list of projects and is given a high priority. It is scheduled to happen immediately at the conclusion and adoption of the Corridor Management Plan. Although Silos and Smokestacks do not cover all of the 13 counties in the Lincoln Highway Heritage Byway, it does cover eight of them: Clinton, Cedar, Linn, Benton, Tama, Marshall, Story, and Boone. Silos and Smokestacks, is just as it implies, and is concerned with the education and promotion of the story of agriculture and industry in their defined area. The Lincoln Highway Heritage Byway, as they partner with Silos and Smokestacks, will welcome the opportunity to share the rich history lowa has in the area of agriculture and industry with the travelers and visitors along the route.

The Byway will also partner with the Legacy Learning's "Parks to People" initiative. Projects will include Boone County and the Des Moines River Valley, with a special interest in nature, agriculture, the Lincoln Highway, and the story of Kate Shelley, and the Kate Shelley Bridge.

Section 6. Economic Opportunity

<u>Subsection 1</u>: Background

The Iowa DOT's Byway program will continue to grow and evolve in future years. The Lincoln Highway Heritage Byway will implement this Corridor Management Plan over the next 20 years and opportunities for economic growth will occur due to both organizations. The Byway program not only has a focus on tourism, but also in downtown and community revitalization and historic preservation.

Independent of the size of the community, similar strategies for revitalization exist for downtowns. Examples are that it has been found that creating two-way streets are better than one-way streets for downtown shoppers and visitors, any size of community should host their events and festivals in the downtown area, and the removal of parking restrictions (i.e. meters) it will encourage people

to stop and enjoy the downtown businesses.

Historic preservation of downtown buildings not only leads to the ambiance of a downtown, but is attractive to businesses that want to occupy them. Through a multi-pronged approach to revitalization of communities, whether through an Iowa Main Street program or individual community efforts, the Lincoln Highway Heritage Byway will aid in revitalization through this Corridor Management Plan in its own projects and programs and by supporting other organizations with their projects and programs.

In order to track the success of the Corridor Management Plan, the Lincoln Highway Heritage Byway needed to collect a baseline of information to be used in the National Scenic Byway Economic Impact Model. To gather this information, an Economic Impact Study was done.

<u>Subsection 2</u>: Collecting Data for the Economic Impact Study

Different survey projects were reviewed that have been developed over the years and the Paul Bunyan Byway and Lake County Scenic Byway in Minnesota were both found to be the most helpful. These were done by Brigid Tuck from the Extension Regional Office in Mankato, MN. Her reports may be viewed at:

http://www.scenic.org/storage/PDFs/u%20of%20minne-sota%20paul%20bunyan%20scenic%20byway%20economic%20impact.pdf

http://www.tourism.umn.edu/sites/tourism.umn.edu/files/LakeCountryScenicByway.pdf

In one of these studies, a separate Visitor Survey and Resident Survey were created and in the other, both types of questions were combined into one survey creating a document that was more than two pages long. For ease of distributing surveys, two different surveys were created-one for "resident" and one for "visitor."

To calculate the sample size, the following equation and numbers were used.

Sample Size Equation

For 95% confidence

$$N = \frac{(1.96)^2 \sigma^2}{E^2}$$

Where N= Number of Surveys σ = Standard deviation E=margin of error

A pilot study, existing data, or other ways to estimate

these values was needed.

Using Iowa Tourism data, 2013 average spending per party per trip is \$999.15, average party size is 2.5, and average days per trip is 3.5. So, average spending per person per day = \$999.15/2.5=399.66 and 399.66/3.5 = \$114.19 If a margin of error was \pm 5%, then 5% of \$114.19 = 5.7. This value can be used this as E.

If the standard deviation is 60 (from lowa Tourism) then:

N=
$$\frac{(1.96)^2 \sigma^2}{E^2}$$
 $\frac{(1.96)^2 \times (60)^2}{(5.7)^2}$ = $\frac{13829.76}{32.49}$ = 425 surveys

When checking this work with a variety of online calculators, a sample size of around 384 was shown, so the above numbers seemed logical.

To get the sample size of around 400 visitors, optimal locations along the Byway were considered and 11 sites were identified to capture visitor responses. They were: Sawmill Museum in Clinton, Belle Plaine Museum in Belle Plaine, Lincoln Café and Winebar in Mount Vernon, John Ernest Winery outside of Tama, King Tower (restaurant) in Tama, Reed-Niland Café in Colo, Mahaney Bell Tower in Jefferson, Greene County Museum in Grand Junction, Cronk's (restaurant) in Denison, Missouri Historic Village and Welcome Center in Missouri Valley and the Union Pacific Museum in Council Bluffs.

The visitor survey was created using questions to be used in the National Scenic Byway Economic Impact Tool. The paper surveys were distributed to the above locations in mid-July and collected at the end of October, catching both peak tourist season and shoulder season. On the advice of a Byway Advisory Board member and longtime Welcome Center Director, we created 2"x3" magnets to give away as a "thank-you" for taking the survey.

The resident survey was created based on questions required for the same Economic Impact tool. These were initially distributed as paper surveys at local events and then converted into an on-line survey using Survey Monkey. A drawing was to be held to give away a gift card as a "thank-you" for taking the on-line survey, but no respondents wished to be in the drawing.

In October, links were posted on the Prairie Rivers- Lincoln Highway Heritage Byway website and on Facebook to encourage residents and visitors' responses. The link was also sent via email to local Historical Societies, Chamber of Commerce, and Economic Development groups to share with their memberships.

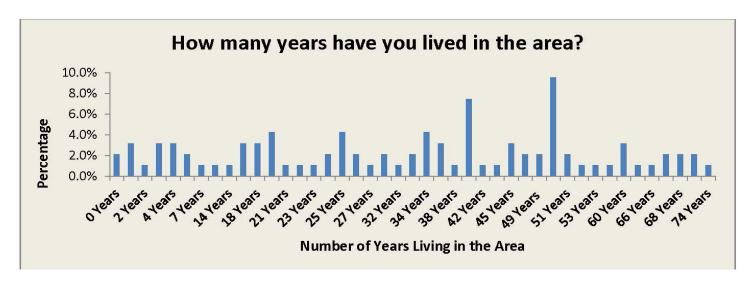
Paper responses for both residents and visitors were entered into Survey Monkey for ease of calculating outcomes.



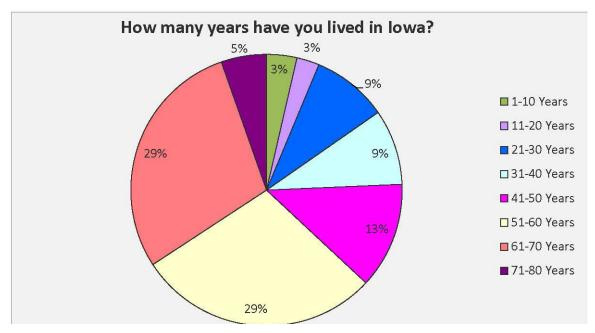
Subsection 3: Resident Survey Findings

A collection of 19 questions had an aggregate of 96 responses, within our Byway community.

When asked how many years lowa residents have been living in the area, 95 percent responded. The number of years with the most responses was 50 years, with the average residency being 34 years.

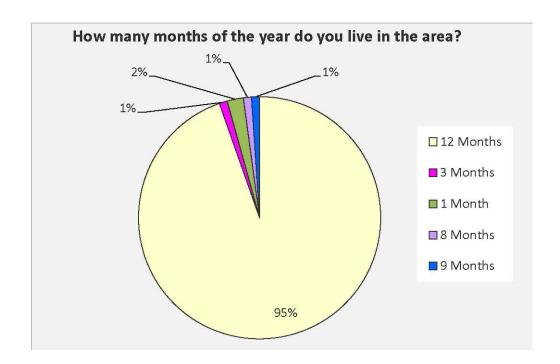


The second question asked, "How many years have you lived in Iowa?" A single person chose not to answer this question, leaving 95 results. The largest group of survey takers has been living in Iowa between 51 and 70 years, assuming they grew up here.

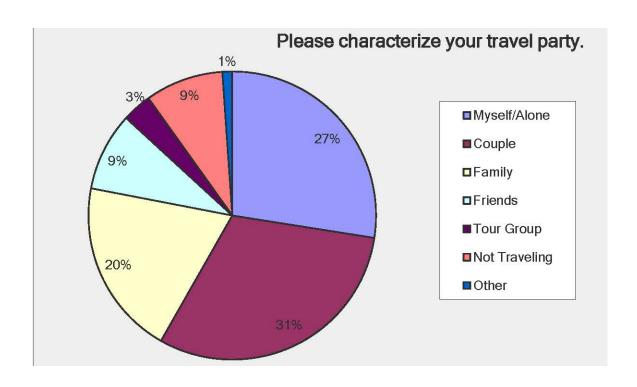




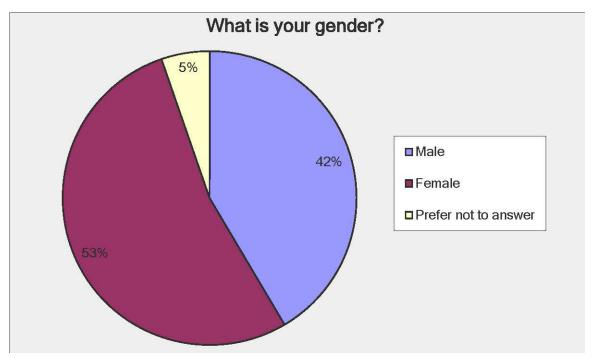
Following, the third question purposed a follow up with those who had answered the one above with, "How many months of the year do you live in the area?" It was calculated that ninety-five percent of survey takers reside in lowa the entire year. A small percentage equating to less than five percent, lives in the area for less than nine months of a given year. Two respondents chose to skip this question, with a response total from 94 residents.



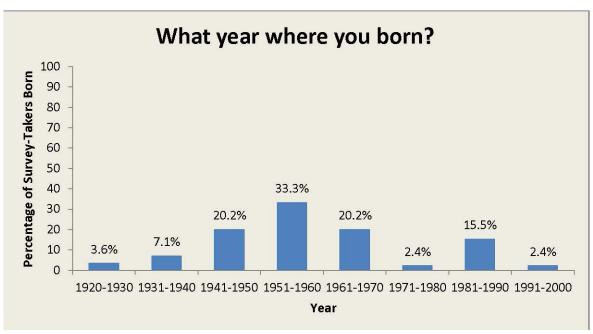
It was found that those traveling on the Lincoln Highway were in parties of either one or two. A small percentage of residents were traveling in either tour groups or with friends.



Gender among lowa residents was separated into three sections: Male; Female; and Prefer not to answer. The majority of survey respondents classified as being a female, at 53 percent and males at 42 percent. Five percent of respondents choose not to classify their gender.

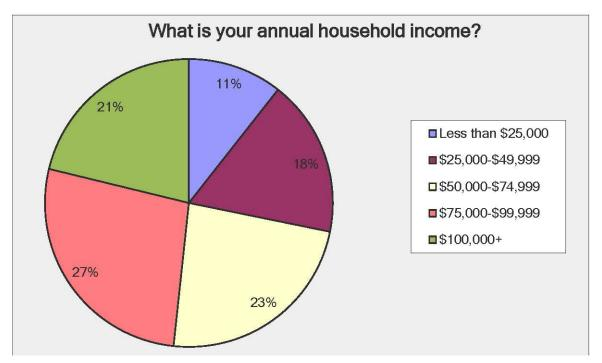


Birth dates were arranged in eight different groups, in increments of nine years. When asked "What year were you born?," the highest number of residents was born between 1951 and 1960, at 33 percent. The second largest group of residents was tied at 20 percent, with birth periods ranging from 1941 to 1950 and 1961 to 1970.

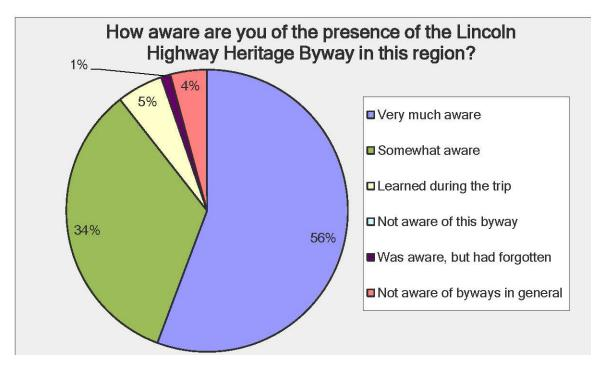




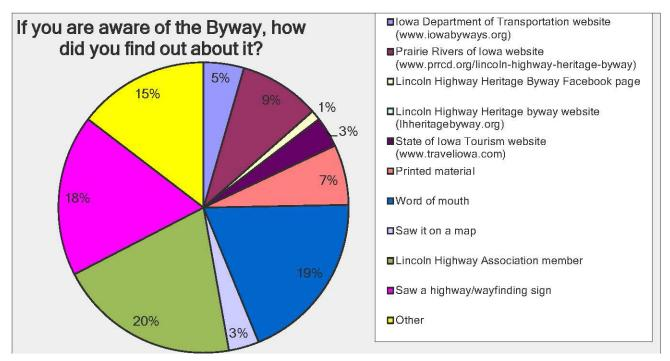
The annual household income ranged between five different categorizes, with less than \$25,000 to over \$100,000. The greatest portion of resident respondents' income ranged between \$75,000 and \$99,999. Less than 11 percent obtain an annual household income of less than \$25,000 a year.



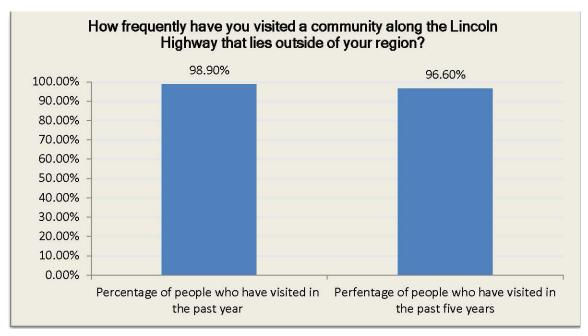
Present awareness of the Lincoln Highway Heritage Byway in the lowa region was broken up into six responses: Very much aware; Somewhat aware; Learned during the trip; Not aware of this byway; Was aware, but had forgotten; and Not aware of byways in general. Fify-six percent of residents were very much aware of the Lincoln Highway, in lowa. Not one resident from this survey responded that they were not aware of the byway, and one percent stated that they were once aware, but had forgotten.



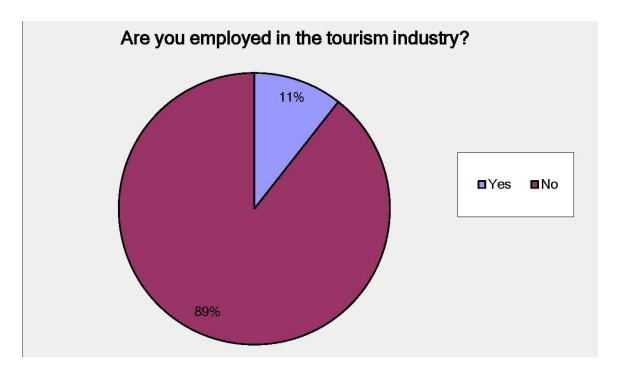
When asked how residents heard about the Byway, seven percent of respondents did not answer this question. Twenty percent of those who did respond were Lincoln Highway Association members, and 19 percent were told about the Lincoln Highway by word of mouth. Eighteen percent drove past a highway or wayfinding sign that informed them about the Lincoln Highway.



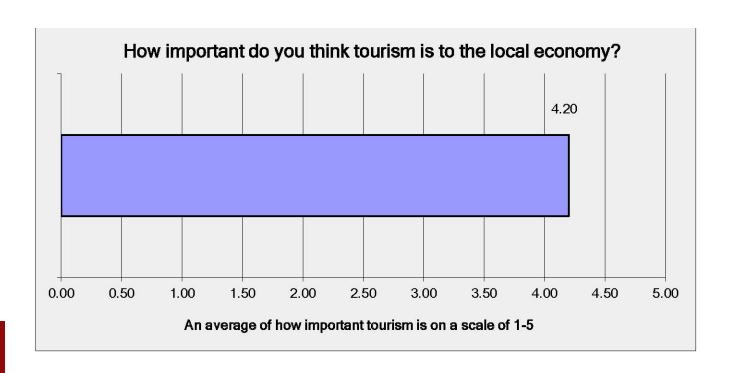
Residents were asked to describe the frequency of visits in a community along the Lincoln Highway that is outside of their residential region. The average amount of visits in the past year for lowa residents was about 23 times. In the past five years, residents on average visited a community along the Lincoln Highway 64 times.



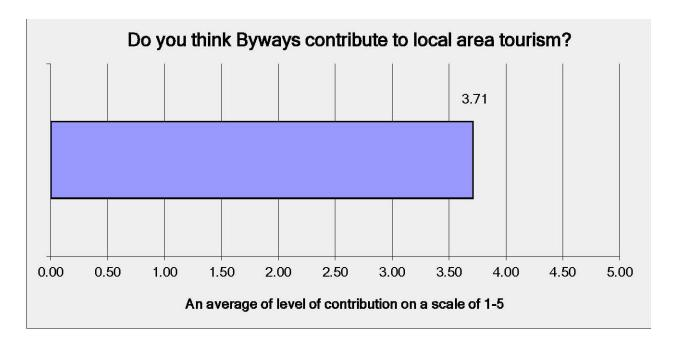
Residents were asked if they were employed in the tourism industry, however a minimal amount of 11 percent work in the tourism industry. The majority of residents, or 89 percent, are not employed in the tourism industry.



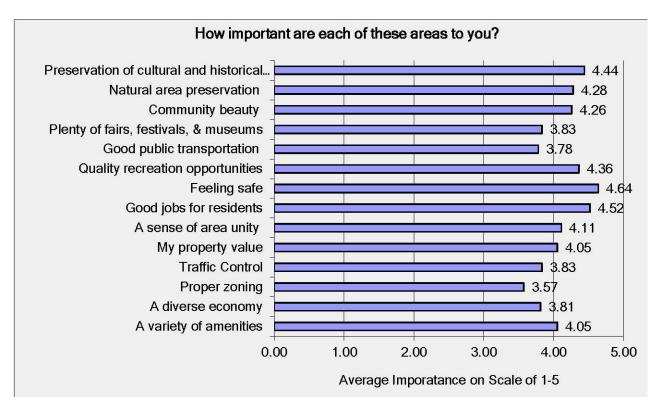
lowa residents were asked how important tourism is to their local economy, on a scale of one to five, with five being very important and one being not important. Nearly 50 respondents stated that tourism is very important and one person writing that it is not important to lowa's local economy. lowans rated tourism as a 4.2, on average, for being important and having a greater effect on lowa's economy.



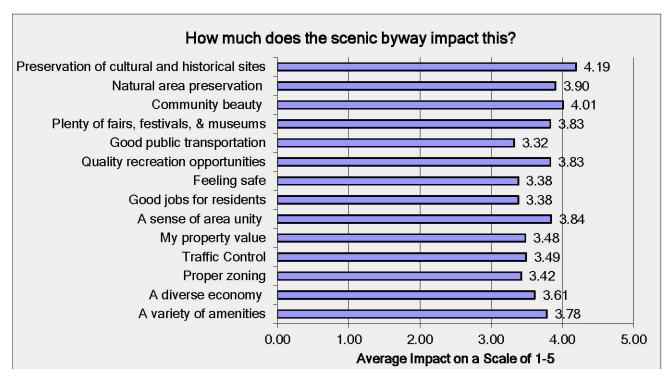
On a scale of 1 to 5, with 5 being that Byways contribute to a great extent, residents were asked whether they believe Byways contribute to local area tourism. The overall average reaction to toursim contribution was a 3.7 out of 4. 14 responds were unsure as the whether Byways had any contribution to local tourism or not, but the majory of residents strongly believe that it has a great impact.



Residents were asked to rank 14 different scenarios, on a scale of 1 to 5, with 5 being the most important to them. The most important quality to residents was feeling safe with a rating of 4.4 out of 5. The next important, at 4.52, was having a good and stable jobs available. The least important was proper zoning, with an overall rating of 3.6. Overall, every scenario was ranked as being fairly important to the average resident.

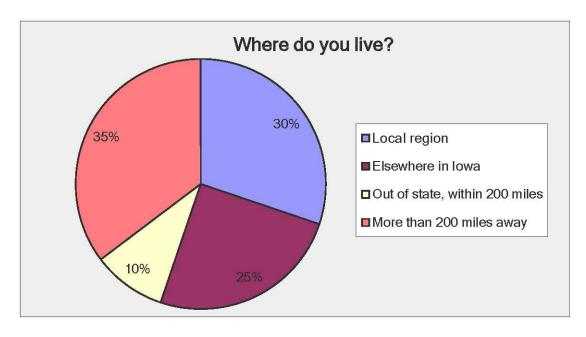


After asking residents how important different scenarios were to them, with the majority of them being very important, residents were then asked how the scenic byway impacts each of those areas. These impacts were ranked on a scale of 1 to 5, with 5 being that the byway greatly increases the impact of that particular area. Residents thought that preservation of cultural and historical sites were the most impacted by the scenic byway. The least impacted, ranked at 3.3 out of 5 was, good public transportation. Overall, residents believe that the scenic byway impacts each of these areas positively.

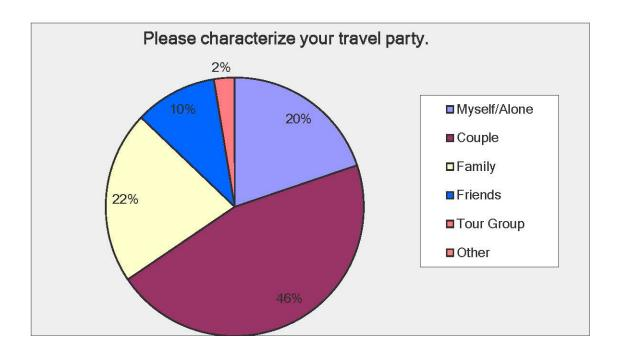


Subsection 4: Visitor Survey Findings

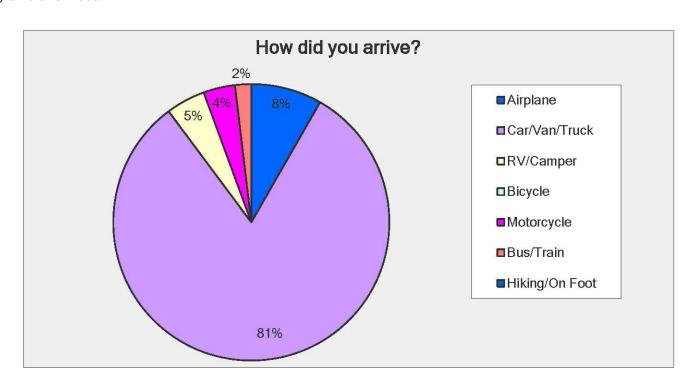
The first question asked in the Visitor Survey was, "Where do you live?" The largest group, a little more than 35 percent, of respondents was traveling from more than 200 miles away. Thirty percent of travelers were coming from the area's local region, 25 percent were traveling somewhere within the state of lowa, and ten percent were from out of state, but within 200 miles of the lowa border.



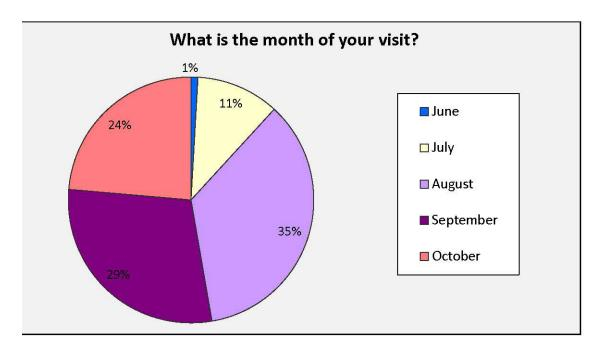
The next significant question was to characterize their travel party. Almost half (46 percent) of all respondents said they were traveling as a couple, or in pairs of two. The next largest traveling party was characterized as a family, meaning more than two traveling at a time. Family parties represent 22 percent. About 20 percent of all people were by themselves. Traveling with friends made up about 10 percent and touring groups covered just around two percent.



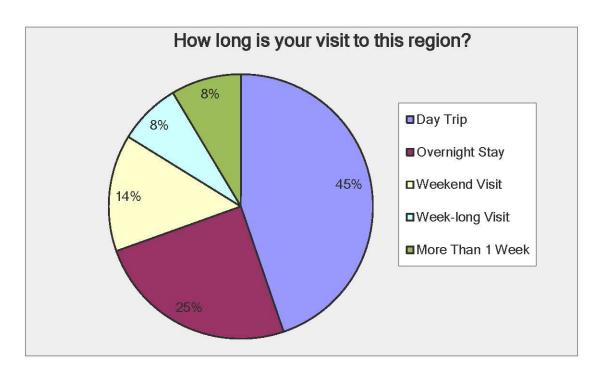
After receiving travel party characteristics, we next asked how travelers arrived: whether by airplane, car, camper, bicycle, motorcycle, bus/train, or on foot. Nearly every traveler arrived using a car, van, or truck, at 81 percent. The next largest travel method was by airplane. A few travelers used a camper, motorcycle, bus or train. No one traveled by bike or on foot.



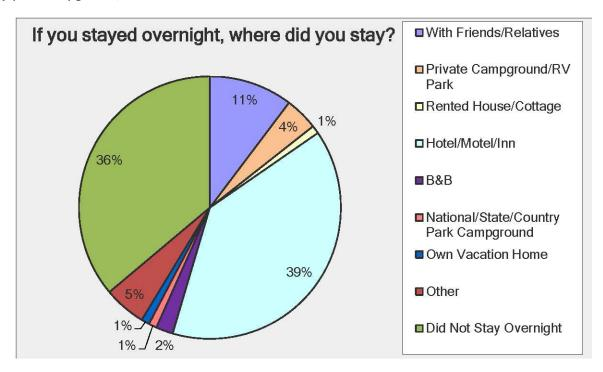
The largest number of visitors (35 percent) traveled to visit the area in August, with September following at 29 percent. June and July had the smallest amount of reported travelers, in the lowa region, with July at 11 percent and June representing a minimal amount just under one percent.



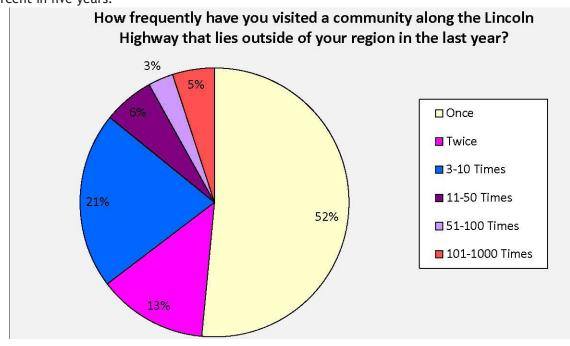
The next important question was how long each travel party visited the region. Almost half of all travelers came for a day trip. A quarter, or 25 percent of visitors stayed overnight for their travel, 15 percent stayed for the entire weekend, nine percent stayed for more than a week and eight percent stayed for a week-long visit.



Of those that stayed overnight, 40 percent stayed in a hotel, motel, or inn. Thirty-six percent of visitors did not stay overnight and traveled only for the day. Ten percent of overnight travelers stayed with either friends or relatives. Around four percent slept at a private campground or RV park. Five percent stayed at places other than the options listed. Two percent stayed at local B&Bs. A minimal amount of one percent rented a house, stayed at a national, state, or country park campground, or owns a vacation home in lowa.

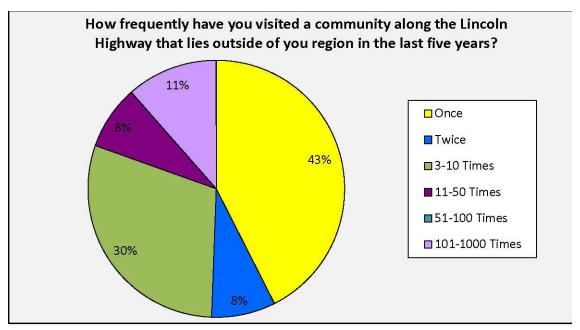


Visitors were asked to describe how frequently they traveled to a community along the Lincoln Highway that lies outside of their region, in the last year and last five years. The results between one and five years were a little different, but overall, fairly projective of what visits in the last year represent. Both graphs show that the majority of visitors travel outside of their region to visit the Lincoln Highway about once, within a year and five years. In one year, 13 percent of visitors reported traveling outside of their region twice to visit the Lincoln Highway in a year, and eight percent in five years. A large amount of travels, 21 percent, stated that they traveled out of the region three to ten times in one year, and 30 percent in five years.

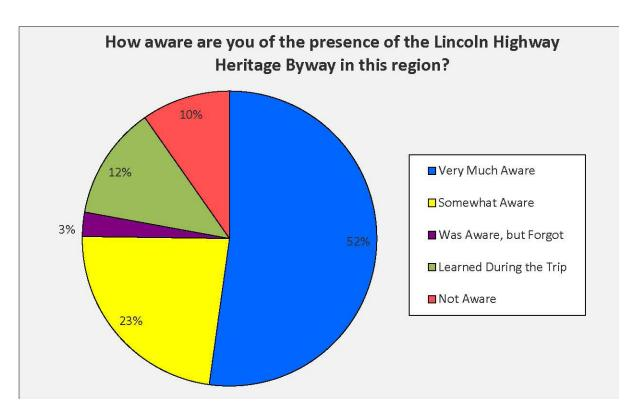




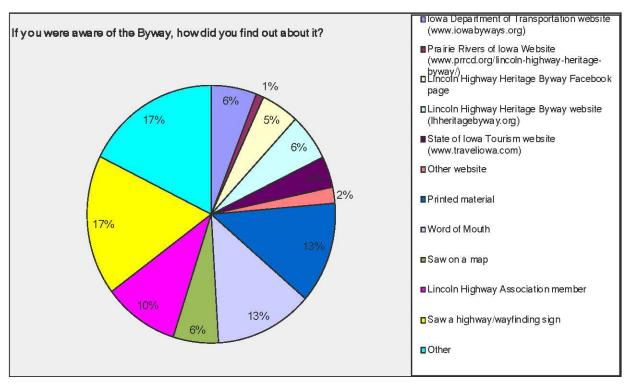




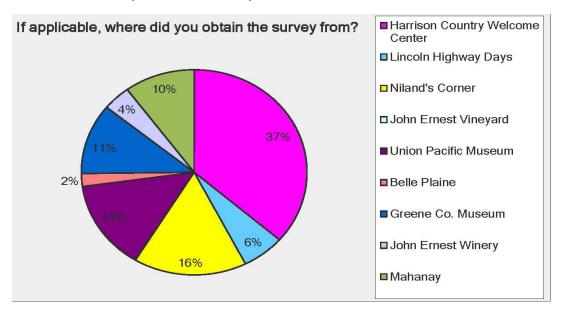
When asked how aware visitors were of the presence of the Lincoln Highway Heritage Byway, in the region, 52 percent said that they were very aware, 23 percent were somewhat aware, 12 percent learned about the Byway during their visit, ten percent was not aware of the Byway, and three percent were once aware, but had forgotten about it.



Of those that were aware of the Lincoln Highway Heritage Byway, the majority of aware visitors found about by seeing a highway, wayfinding sign, or by another source not listed in the options. Word of mouth and printed material were the next two highest sources for informing visitors about the Byway. About ten percent of all travelers with prior knowledge and awareness toward the Byway were Lincoln Highway Association members. Six percent of travelers found out about the Byway through the lowa Department of Transportation website, the Lincoln Highway Heritage Byway website, or saw information about the Byway on a map. Five percent visiting looked on the Lincoln Highway Heritage Byway Facebook page, four percent looked on the State of lowa Tourism website, and two percent found information on other websites not listed in the survey.

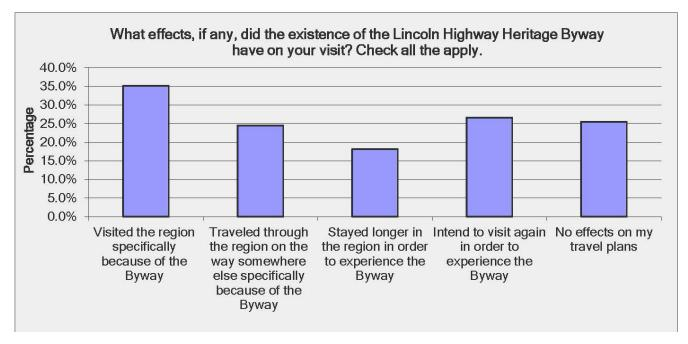


The surveys for visitors were placed at nine different locations, throughout the state of Iowa, at the convenience for incoming travelers. Of these nine locations, 37 percent of visitors obtained a survey from Harrison Country's Welcome Center. Niland's Corner gathered 16 percent of all visitor surveys and Union Pacific Museum had 14 percent. Greene Co. Museum completed about 11 percent and Mahanay Bell Tower averaged ten percent of feedback from visiting groups. Six percent of surveys were completed at the Lincoln Highway Days event, held in Nevada. John Ernest Winery gathered four percent and Belle Plaine two percent of all surveys.

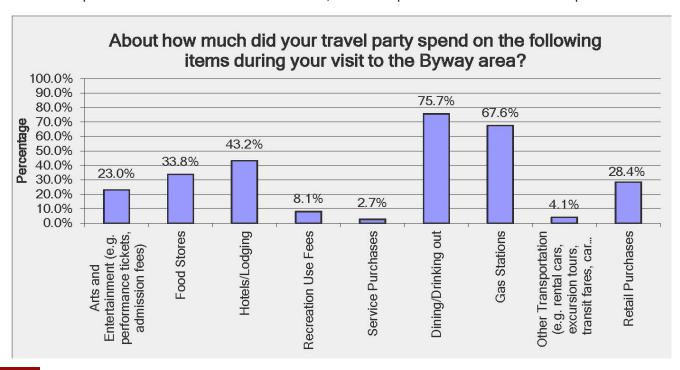




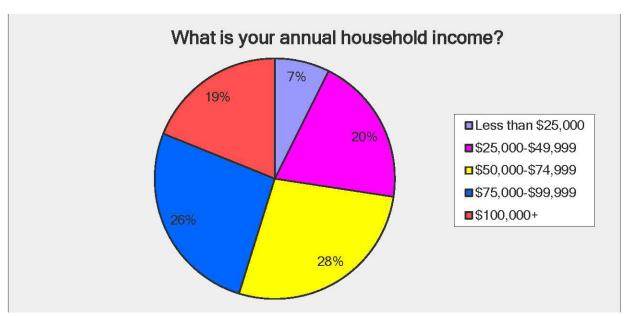
When asked what effects, if any, the existence of the Lincoln Highway Heritage Byway had on visitor's visit experience, many had positive reactions. About 35 percent of all visitors said that they visited the region specifically because of the Byway. Twenty-seven percent of travels intend to visit the area again, in order to experience the Byway. Some travelers of about 26 percent said that the Byway had no effects on their travel plans for visiting the area. Twenty-five percent were traveling through the region on their way to somewhere else. Eighteen percent stayed longer in the region, in order to experience the Byway during their visit.



To better understand how tourism drives our lowa economy, travelers were asked how much their travel party spent on a list of items during their visit to the Byway region. The largest amount of travelers spent money on dining and drinking out, ranging at 76 percent. Being a necessity, 68 percent of travelers spent money at gas stations. Hotels and Lodging received 43 percent of incoming visitors. Thirty-four percent of travel parties spend money at local food and grocery stores. Twenty-eight percent went shopping for retail purchases, in the region. In total, groups had an expenditure of 34 percent on arts and entertainment, like performance tickets. Eight percent was spent on recreational use fees, four percent on transportation costs like car rentals and tours, and three percent was made on service purchases.



Annual household income ranges were broken up into five different groups of traveling residents. The largest group of visitors (27 percent) has an annual salary ranging between \$50,000 and \$74,999. The next group (26 percent) receives an annual salary from \$75,000 to \$99,999. A smaller percentage of people, have salaries anywhere from \$25,000 to \$49,000, which makes up 20 percent of the group of visitors. At 19 percent, more than \$100,000 is made per year. The smallest group makes up eight percent, with those travelers making less than \$25,000 per year. Note that some of the smaller salary ranges may make up a high percentage of people who are retired, and not receiving a yearly earned salary.



Subsection 5: Analysis of Findings

We found that the results are very similar to the data collected lowa Tourism Office. Travelers are usually one to two people, from Iowa on a daytrip by car. If they do spend the night, it is just for one night.

August is the more heavily traveled month due to school and extracurricular activities. Iowans do travel outside their area often as they indicated they visit other areas along the Byway during the year.

Responses were collected from across the state and no one area dominated. Perhaps by using museums and welcome centers, the respondents were a little biased towards history and perhaps made them a little more familiar with the Byway. But to alleviate that, the survey was emailed out to all Byway Chamber of Commerce as well to broaden the sample.

Visitors were aware of the Byway through the Lincoln Highway Heritage Byway and Facebook, so it will be important to keep those up-to-date and do current postings. The Byway visitor still uses printed materials as a source of information (13 percent). Although the percentage is not very high, it is one of the more preferred methods to receive information. A new 52-page Byway brochure was created in late 2016 which should help increase awareness of the Lincoln Highway and the Byway.

Once the visitor came to the Byway area, they stayed a little longer or indicated they would come back to spend more time.

Positive comments were, "Beautiful," "Good signage," "Friendly," "Nice Welcome Center," "Love the Tama Bridge," "Loved the food at Niland's," and "Traveling from Canada along the Lincoln Highway."

Visitor suggestions included, "More Kiosks," "Focused on the Highway, don't understand the Byway," "Don't know what Byway is, why is this an attraction?," "Need more signage, promotion, and awareness," and "Want more restored cafes and motels."

Resident comments were "Lived along the Lincoln Highway forever," "Retired from a business along the Lincoln Highway," "Travel the Lincoln Highway daily," "Great community pride and historical significance."

Resident suggestions included "More bike lanes," "Need more campgrounds in the Ames area," Keep the old bridges," "High expectations of Byway plan. Hope it is creative and thoughtful."

These comments and findings will be incorporated into the plan as well as the community input meetings comments.

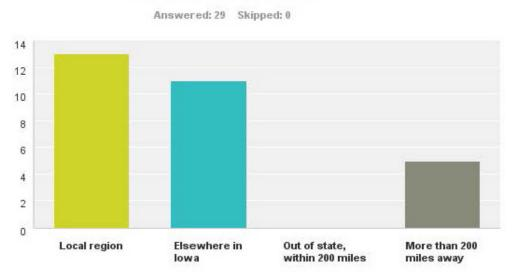
Subsection 6: State Fair Survey Findings

The visitor survey was given out at the Iowa Byway's booth at the Iowa State fair in August 2016 to gather information from people not directly traveling on the Lincoln Highway and gain insight into the average tourist to Iowa.

A collection of 19 questions had an aggregate of 29 responses, within State Fair visitors from August 10 to August 20, 2016. The State FAir is held in Des Moines, Iowa, just 30 miles south of the Lincoln Highway.

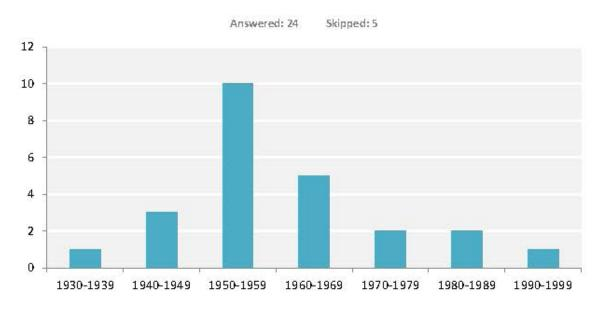
When asked where they lived, 100 percent of State Fair survey participants responded. The majority of people live in the local region (13 respondents) while a minority live more than 200 miles away (five respondents).

Q1 Where do you live?



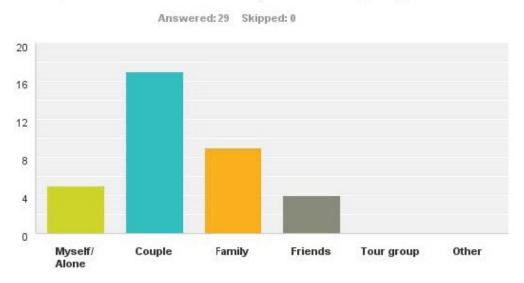
The second question was, "What year were you born?" Five respondents chose not to answer this question, leaving 24 results. The largest group of respondents was born between the years 1950-1959 and are currently ages 66 and 57.

Q2 What Year Were You Born?



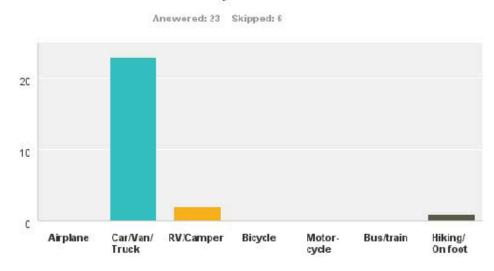
Following, the third question prompted, "Please characterize your travel party." The majority of State Fair respondents characterized their travel party as a couple (17 respondents) while a minority of respondents characterized their party as myself/alone (five respondents) or friends (four respondents).

Q4 Please characterize your travel party



Next respondents were asked, "How did you arrive?" Six respondents chose not to answer the question, and respondents had the option of selecting more than one method of transportation. It was found that the majority of State Fair visitors arrived at the fair via car, van, or truck (23 respondents). A small percentage traveled in an RV or camper (two respondents) or arrived on foot (one respondent).

Q5 How did you arrive?



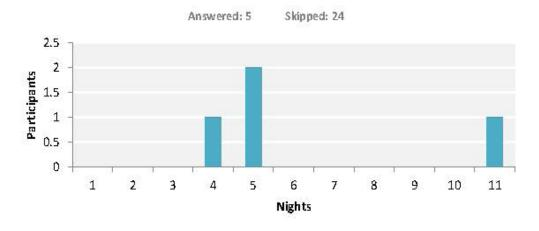
Participants were asked to share the duration of their visit to the region. The majority of survey respondents reported visiting the region as a day trip (ten respondents), overnight stay (five respondents), or weekend visit (five respondents) while a smaller percentage reported visiting the region for a week-long visit (two respondents) or more than one week (two respondents). Five respondents chose to skip the question.

Q8 How long is your visit to this region?



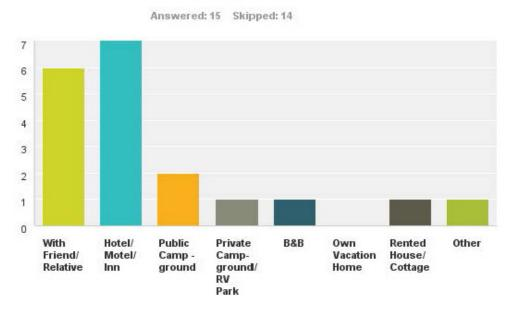
Of the respondents staying more than one night, four respondents answered the follow up question, "How many nights are you staying in the region?" Two respondents answered five nights while one respondent answered four nights and the other answered eleven nights.

Q9 How many nights are you staying in the region?



Respondents were asked, "If you stayed overnight, where did you stay?" 15 respondents replied to this question while 14 respondents chose not to answer. The majority of participants stayed at a hotel, motel or inn (seven respondents) or with a friend or relative (six respondents). No respondents reported staying at their own vacation home.

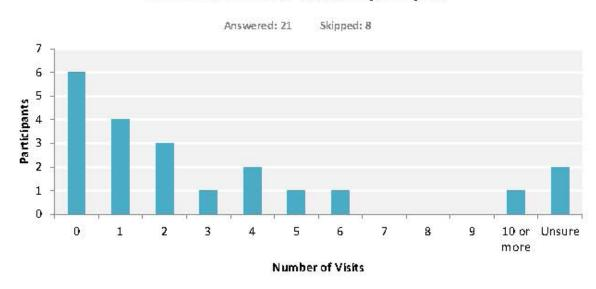
Q10 If you stayed overnight, where did you stay?



Next respondents were prompted to answer, "How frequently have you visited a community along the Lincoln Highway that lies outside of your region." Responses were given for the number of visits in the past year and the number of visits in the past five years.

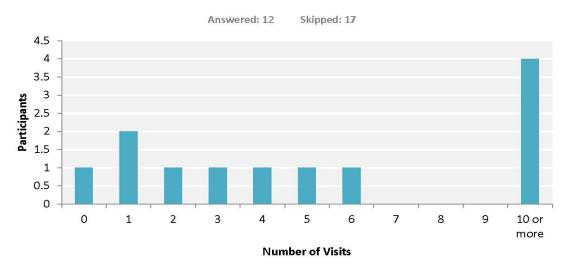
In the past year, six respondents reported never having visited a community along the Lincoln Highway that lies outside your region. However one respondent reported visiting ten times or more within the past year.

Q11a Number of visits in past year



In the past five years, four respondents reported visiting ten times or more. The remaining eight respondents had a range of answers from zero visits to six visits within the past five years.

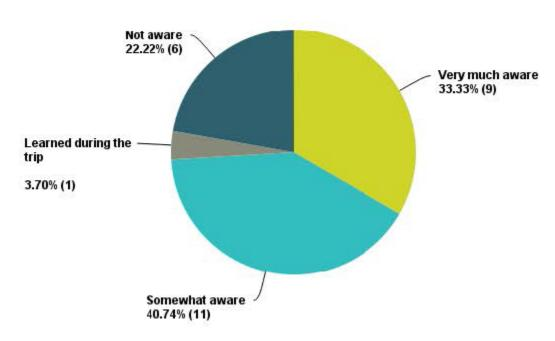
Q11b Number of visits in past 5 years



Present awareness of the Lincoln Highway Heritage Byway in the Iowa region was broken up into six responses: Very much aware; Somewhat aware; Learned during the trip; Not aware of this byway; Was aware, but had forgotten; and Not aware of byways in general. Thirty-three percent of respondents were very much aware of the Lincoln Highway, in Iowa. However, 22 percent of respondents reported that they were not aware of the Byway.

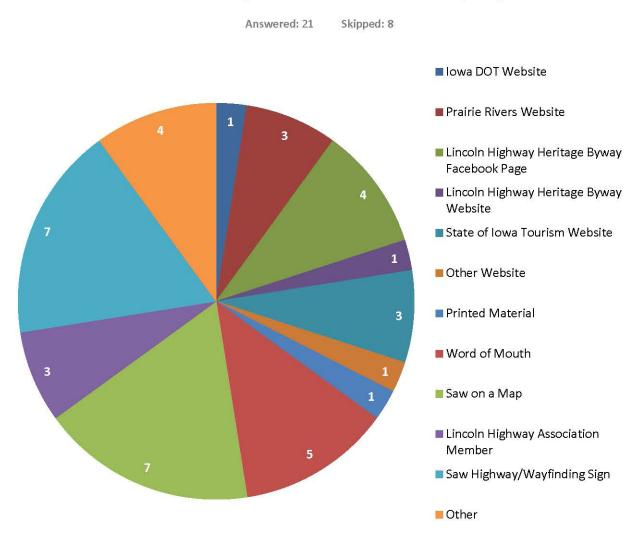
Q12 How aware are you of the presence of the Lincoln Highway Heritage Byway in this region?





When asked about how residents heard about the Byway, eight respondents did not answer this question. Fourteen percent of those who did respond were Lincoln Highway Association members, and 23 percent were told about the Lincoln Highway by word of mouth. Thirty-three percent drove past a highway or wayfinding sign that informed them about the Lincoln Highway.

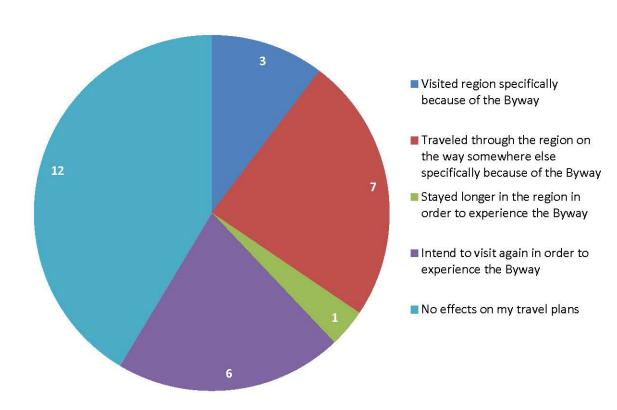
Q13 How did you find out about the Byway?



State Fair visitors were asked what effects, if any, did the existence of the Lincoln Highway Heritage Byway have on their visit. Ten respondents stated that the Lincoln Highway had no effect on their travel plans, and six respondents replied that they traveled through the region on the way somewhere else specifically because of the Byway.

Q14 What effects, if any, did the existence of the Lincoln Highway Heritage Byway have on your visit?

Answered: 22 Skipped: 7



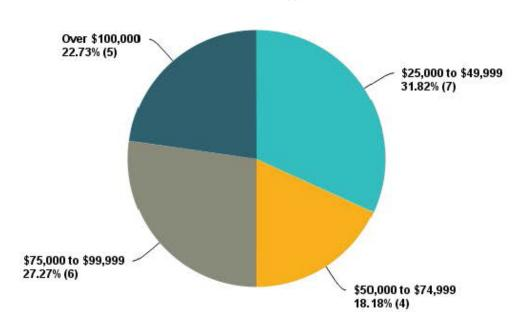
Next respondents were asked, "How much did your travel party spend on the following items during your visit to the Byway area?" Ten categories of expenditures were given as options, and respondents did not respond to the Other Transportation and Service Purchases categories.

	Range of Amounts	Participants
Arts and Entertainment	\$20-\$50	4
Dining/Drinking Out	\$20-\$120	10
Food Stores	\$10-\$40	5
Gas Stations	\$10-\$100	11
Hotels/Lodging	\$100	3
Recreation Use Fees	\$20-\$80	2
Retail Purchases	\$50-\$100	2

Finally visitors were asked, "What is your annual household income?" The majority of participants responded \$25,000 to \$49,999 annually; the remaining participants were distributed among the three other categories. Of all survey participants, seven skipped this question.

Q16 What is your annual household income?

Answered: 22 Skipped: 7



Only one participant replied with an additional comment or suggestion. The participant wrote, "Traveled around Iowa and have seen many Lincoln Highway signs."



<u>Subsection 7</u>: Analysis of State Fair Findings

versus Visitor along the Byway Findings

The visitors to the lowa State Fair either lived locally or at least within 200 miles and inside of lowa. The largest group in the Byway route study lived more than 200 miles away. Both groups traveled mostly as a couple on a day trip. For those staying overnight, a hotel was the preferred choice.

The state fair visitor, perhaps because they lived in the area or within 200 miles of the Lincoln Highway, traveled in the Byway corridor more often, where the other group only once or twice a year.

Interestingly, the state fair visitor, even though living closer to the Byway, had 40.74 percent responding as "somewhat aware" of the Byway and 22.22 percent "not aware" at all. The traveler coming from over 200 miles away and on the Byway was more aware (52 percent) and only ten percent were "not aware" at all. The Byway will need to educate not only the tourists to the area, but also the local residents about the history of the road and the existence of the Byway.

State fair attendees knew about the Byway through word of mouth, saw it on a map, or saw a sign. Those on the Byway knew about the Byway by 17 percent seeing a sign, 13 percent by word of mouth, or 13 percent through printed material. Both groups learned about the Byway through social media, though not through one single website or Facebook (36 percent social media responses by state fair attendees and 20 percent for visitors on the Byway.) This shows the importance of printed materials, social media presence, and educating the public about the Lincoln Highway Heritage Byway.

The figures gathered in this study will be used as a baseline in the National Scenic Byway Economic Impact Model and the study repeated in a few years after the Corridor Management Plan has been implemented to determine the impact of the Byway.

<u>Subsection 8</u>: Resident Questionnaire

Residents along the Lincoln Highway were given the opportunity to fill out a survey. A copy of this survey can be found in Appendix M.

<u>Subsection 9</u>: Visitor Questionnaire

A copy of the questionnaire given to visitors along the Lincoln Highway Heritage Byway can be found in Appendix N.

Section 7: Priority Projects and Programs

Subsection 1: Background

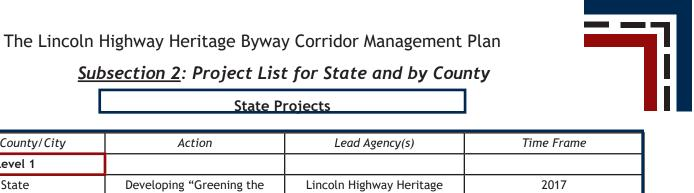
The Lincoln Highway Heritage Byway gathered input from individuals at the community meetings along the Byway as well as consulted the many City and County Comprehensive plans. Projects identified in these existing plans were reviewed and if the Lincoln Highway Heritage Byway could help support (whether through our own resources, applying for grants, or writing letters of support for other organization grant applications) we included them in this listing.

Some will be implemented state-wide and some are more county or city specific. The first listing is for the state-wide and the following are by County, but identified in the left column if county-wide or if for a specific city. Level 1 projects are ones the Byway will take an active lead in and Level 3 are those the Byway will play more of a support role. Level 2 are somewhere in-between.

This plan covers 20 years and each fall a yearly a review of the Lincoln Highway Heritage Byway's progress will be conducted. Every five years, the Lincoln Highway Heritage Byway will conduct an on-line public review. Changes will be made to the document every 10 years or as needed. Since the CMP will be shared electronically with many organizations, changes will be easily made.



Haskell Park, Linn County



State/County/City	Action	Lead Agency(s)	Time Frame
Level 1			
State	Developing "Greening the Lincoln", piloting program in Jefferson.	Lincoln Highway Heritage Byway	2017
State	Restore old gas stations and install electric charging stations. Example is Youngville and Reed-Niland Corner.	Lincoln Highway Association/ LHHB/cities	2017
State	Support hospitality training to ensure communities are welcoming to visitors. Partner with Iowa Tourism/ISU Extension program.	Lincoln Highway Heritage Byway	2017
State	Identify important sites in each community and identify what sets them apart.	Lincoln Highway Heritage Byway	2017
State	Identify ways to market attractions to different interest groups (food, parks and recreation), create a sample itinerary for travelers on website, format for mobile devices.	Lincoln Highway Heritage Byway	2017
State	Identify where Lincoln Highway information is located and where there is a void.	Lincoln Highway Heritage Byway	2017
State	Become a Historical Civil Engineering Landmark through the American Society of Civil Engineers.	Lincoln Highway Heritage Byway	2017
State	Collaborate with the American Automobile Association (AAA).	Iowa Byways/ Lincoln Highway Heritage Byway	2017
State	Translate the Lincoln Highway story into other languages (Babel Fish).	Lincoln Highway Heritage Byway	2017
State	Create Lincoln Highway Heritage Byway stickers and give to businesses to place in their windows.	Lincoln Highway Heritage Byway/Lincoln Highway Asso- ciation	2017
State	Give presentations to City Councils/Chambers and share weblinks.	Lincoln Highway Heritage Byway	2017
State	Inventory installed Byway signs every three years and replace signs as needed.	Lincoln Highway Heritage Byway	2017-2037
State	Develop Oral Histories.	Lincoln Highway Heritage Byway	2017-2027
State	Increase art along the byway (murals, etc.) in each county	Lincoln Highway Heritage Byway	2017-2037
State	Brand nationally in conjunction with other Lincoln Highway states.	Lincoln Highway Heritage Byway	2017-2037





State Projects cont.

	1	T	
State	Work with Boy Scouts on projects as needed.	Lincoln Highway Heritage Byway/ Lincoln Highway Asso- ciation	2017-2037
State	Understand the Lincoln High- way traveler better and tailor marketing to them.	Lincoln Highway Heritage Byway	2018
State	Enhance the story/connection to President Lincoln.	Lincoln Highway Heritage Byway/Lincoln Highway Asso- ciation	2018
State	Promote electronic wayfinding, including Google Maps and audio tours (especially Benton County). May use codes on signs to call and get recorded information.	Lincoln Highway Heritage Byway	2018
State	Connect downtowns, theaters, B&B's and similar businesses along the Byway.	Lincoln Highway Heritage Byway	2018
State	Research a single clearing- house for cell phone apps.	Lincoln Highway Heritage Byway	2018
State	Develop and/or promote geocaching along the Lincoln Highway.	Lincoln Highway Heritage Byway	2019
State	Develop Lincoln Highway education for 5th grade curriculum.	Lincoln Highway Heritage Byway	2019
State	Increase motor tours/military caravans and improve communication so communities are able to plan ahead for tourists.	Lincoln Highway Heritage Byway	2020
State	Broaden promotion to engage all demographics.	Lincoln Highway Heritage Byway/Lincoln Highway Asso- ciation	2020
State	Become a National Scenic Road.	Lincoln Highway Heritage Byway	2020
State	Create "templates" for communities to improve and promote the Lincoln Highway.	Lincoln Highway Heritage Byway	2025
Level 2			
State	Research old newspapers for 1928 marker and dedication dates.	Lincoln Highway Association	2017
State	Partner with Visitor Bureaus, Museums, and Libraries to make them vibrant.	Lincoln Highway Heritage Byway	2017-2037
State	Encourage travelers to spend money along the Byway through events and promotions.	Lincoln Highway Heritage Byway/Cities/Counties	2017-2037
State	Expand Lincoln Highway mer- chandise.	Lincoln Highway Heritage Byway/Lincoln Highway Asso- ciation	2018
State	Support an annual RAGBRAI, Great Race, or LH themed ride on route.	Lincoln Highway Heritage Byway	2020



State Projects cont.

State	Communicate life in 1913 to travelers, including improved versus unimproved roads, historical architecture and transportation, and the story of the area.	Lincoln Highway Heritage Byway	2020
State	Create replicas of 1928 mark- ers for businesses to sponsor and install.	Lincoln Highway Heritage Byway/Lincoln Highway Asso- ciation	2022
State	Develop and/or authentic experiences along the Byway (haying, combining, caring for animals, etc.) even if by simulators.	Lincoln Highway Heritage Byway	2025
State	Market Lincoln Highway Heritage Byway at the International "Powwow" for international travel agents.	Lincoln Highway Heritage Byway	2030

Clinton County Projects

State/County/City	Action	Lead Agency(s)	Time Frame
Level 1			
Clinton County	Promote interpretation along the Wapsie.	Lincoln Highway Heritage Byway	2017
Clinton County	Develop relationship with Silos and Smokestacks National Heritage Area.	Lincoln Highway Heritage Byway	2017
Clinton County	Follow progress on DOT's US 30 S14th to S14th St in Clinton - Stage 2 Liberty Square.	Lincoln Highway Heritage Byway	2017-2037
Dewitt	Support roadside architecture rehab in DeWitt.	City of DeWitt	2017-2037
Wheatland	Monitor the three Wheatland bridges - may be at risk.	Lincoln Highway Heritage Byway/Lincoln Highway Asso- ciation	2017-2037
Calamus	Enroll in a "Main Street" like program.	City of Calamus	2020
City of Clinton	Create Welcome to Iowa/Iowa Byway signage.	Lincoln Highway Heritage Byway/ City of Clinton	2020
Grand Mound	Enroll in a "Main Street" like program.	City of Grand Mound	2020
Wheatland	Enroll in a "Main Street" like program.	City of Calamus	2020
Level 2			
Clinton County	Absorb 235th St into Syracuse Wildlife Area for conservation (east to 142 Ave).	Clinton County	2017
Wheatland	Interpret and preserve Wheat- land, including bridges, differ- ent routes, and cemeteries.	Lincoln Highway Heritage Byway	2017



City of Clinton	Promote Clinton as a tourist destination.	City of Clinton/Lincoln High- way Heritage Byway/Great River Road	2017-2037
Grand Mound	Preserve the remains of old motor court, original buildings in backyards, and tourist cabins.	City of Grand Mound/Lincoln Highway Association	2017-2037
Clinton County	Replace bridge on Y44 over Calamus Creek.	Clinton County	2020
Clinton County	Share information on agriculture types and history, fields, crops, barges, and ships.	Lincoln Highway Heritage Byway	2020
City of Clinton	Provide markers on historic buildings to share what they were originally.	City of Clinton/ Lincoln High- way Heritage Byway	2020
Level 3			
DeWitt	Expand fitness center - build new or partner with school.	City of DeWitt	2017
DeWitt	Expand Paul Skeffington Memorial Trail.	City of DeWitt	2017
Wheatland	Provide new street lights and/ or hanging baskets.	City of Wheatland	2017
City of Clinton	Support development of golf course, more trails, fitness center with pool, senior center, cold weather activities, skating rink, climbing wall, and children's activity center.	City of Clinton	2017-2037
DeWitt	Rename 11th St in DeWitt as Lincoln Highway.	City of DeWitt	2018
City of Clinton	Promote the riverfront (it was an inaugural "Great Places").	City of Clinton/Lincoln High- way Heritage Byway/Great River Road	2020
City of Clinton	Promote start-up businesses.	City of Clinton	2020
City of Clinton	Proactively work to attract new residents.	City of Clinton	2020
City of Clinton	Preserve Lubbers Fountain and re-establish 100 steps in Eagle Point Park.	City of Clinton	2020
DeWitt	Add downtown bicycle parking.	City of DeWitt	2020
DeWitt	Support community gardens and/or a food forest.	City of Dewitt	2020
Clinton County	More planned landscaping (back of property is front for Lincoln Highway).	Clinton County/private land- owners	2025



State/County/City	Action	Lead Agency(s)	Time Frame
Level 1			
Cedar County	Help County Engineer with application for LRTF funds.	Lincoln Highway Heritage Byway	2017
Cedar County	Develop relationship with Silos and Smokestacks National Heritage Area.	Lincoln Highway Heritage Byway	2017
Lowden	Support Historical Society with Lowden Depot.	Lincoln Highway Heritage Byway	2017
Cedar County	Improve county's highways to include wider, paved shoulders and make bike friendly- currently narrow and deteriorating driving surfaces.	Cedar County	2017-2037
Cedar County	Create windbreaks and living snow fences.	Cedar County	2017-2037
Cedar County	Preserve and manage the abandoned section of the Old Lincoln Highway west of Lowden (now in private hands).	Cedar County	2017-2037
Cedar County	Encourage protection of significant woodland areas, scenic vistas, historic sites from destruction and encroachment.	Cedar County	2017-2037
Cedar County	US 30 east of Lisbon, Provide access to Old Lincoln Highway.	Iowa DOT	2017-2037
Mechanicsville	Preserve and manage the abandoned section of the Old Lincoln Highway.	City of Mechanicsville	2017-2037
Stanwood	Promote further community development within town while retaining historic buildings. US 30 in Stanwood is reminiscent of the Lincoln Highway era and E Front St North is an early frontage road. Landscape has high/moderate level of integrity.	City of Stanwood	2017-2037
Cedar County	Sites for kiosks: Stanwood (former Highway Gardens site), Lowden: Lincoln Hotel.	Lincoln Highway Heritage Byway	2018
Cedar County	Develop safe rooms and emergency sirens at county parks, public camps, and Herbert Hoover Historic Site.	Cedar County/ Herbert Hoover National Historic Site	2020
Lowden	Enroll in a "Main Street" type program.	City of Lowden	2020
Mechanicsville	Enrollment in a "Main Street" type program.	City of Mechanicsville	2020
Level 2			
Cedar County	Complete a Community Wild- life Protection Plan.	Cedar County	2020



Cedar County Projects cont.

Level 3			
Lowden	Find new owners for Lincoln Hotel.	Lincoln Highway Association/ City of Lowden	2017
Cedar County	Ensure extraction for Cedar County's mineral resources will not create a detrimental impact on adjacent lands.	Cedar County	2017-2037
Cedar County	Encourage extension, reconstruction, and improvement of county local road system.	Cedar County	2017-2037
Cedar County	Monitor historic sink holes - 3 in Cedar County (most in Iowa further north along Mississippi River).	Cedar County	2017-2037
Cedar County	Discourage non-farming development on prime agricultural land with a high Corn Suitability Rating (CSR).	Cedar County	2017-2037
Cedar County	Continue residential land use along Washington Ave, which has a significant connection to Herbert Hoover Highway.	Cedar County	2017-2037
Cedar County	Update the structural inventory of residential, commercial, industrial, public/quasi-public spaces as needed.	Cedar County	2017-2037
Clarence	Retain the character at 7th Ave/Quincy Ave (residential character with tree-lined and Victorian style homes reminiscent of Lincoln Highway era).	City of Clarence	2017-2037
Clarence	Support rehab of roadside architecture along Lombard St, which already has examples of successful adaptive reuse of LH structures.	City of Clarence/Cedar County Economic Development Com- mission	2017-2037
Cedar County	Inventory weather radios at schools and other critical facilities; provide additional radios as needed.	Cedar County	2018
Cedar County	Become a Fire Wise Commu- nity through the US Forest Service.	Cedar County/Cities in county	2020
Cedar County	Become a Tree City USA through the National Arbor Day Foundation.	Cedar County/Cities in county	2025

Linn County Projects

State/County/City	Action	Lead Agency(s)	Time Frame
Level 1			
Linn County	Develop relationship with Silos and Smokestacks National Heritage Area.	Lincoln Highway Heritage Byway	2017
Linn County	Promote the Seedling Mile.	Lincoln Highway Heritage Byway/Lincoln Highway Asso- ciation	2017-2037
Linn County	Promote Linn County's cultural and historic resources as economic assets.	Lincoln Highway Heritage By- way/ Historical Societies	2017-2037
Linn County	Coordinate/collaborate with Linn County Historical Pres- ervation Commission, State Preservation Office to identify and nominate historic resourc- es to NRHP.	Cities in Linn County/Lincoln Highway Heritage Byway	2017-2037
Cedar Rapids	Make kisoks more visible from the road.	lowa Lincoln Highway Association/Cities of Mount Vernon, Marion, Cedar Rapids/ Lincoln Highway Heritage Byway	2017-2037
Lisbon	Find new ways to get people downtown via bypass.	City of Lisbon/Lincoln Highway Heritage Byway	2017-2037
Mount Vernon	Preserve Main Street.	City of Mount Vernon	2017-2037
City of Marion	Revise sign ordinances to include regulations on height and features.	City of Marion	2018
Linn County	Form a regional alliance for marketing efforts.	Cities in Linn County	2020
Cedar Rapids	Establish a linkage to Cedar Rapids Lincoln Highway routes at the Williams Boulevard exit.	DOT/ City of Cedar Rapids/Lin- coln Highway Heritage Byway	2020
Cedar Rapids	Expand city's outdoor warning system.	City of Cedar Rapids	2020
Lisbon	Create entrance signs and way-finding signs.	City of Lisbon	2020
Lisbon	Enroll in a "Main Street" type program.	City of Lisbon	2020
City of Marion	Establish uniform wayfinding and signage system utilizing city's marketing. Signage and banners are currently in the Historic Districts.	City of Marion	2020
City of Marion	Central Corridor Redevelopment (7th Ave) has potential to emerge as regional destination and drastically transform city, but is constrained by industrial uses and brownfields.	City of Marion	2020
Lisbon	Expand warning siren coverage.	City of Lisbon	2025
Mount Vernon	Expand outdoor siren coverage.	City of Mount Vernon	2025



Cedar Rapids	Prepare a corridor action plan for 1st Ave Corridor (LH loop from Marion) and Williams Blvd SW.	City of Cedar Rapids	Work in as needed
Cedar Rapids	Prepare a corridor action plan for 16th Ave SW (LH).	City of Cedar Rapids	Work in as needed
Level 2			
Linn County	Encourage rehabilitation and reuse of existing commercial buildings in un-incorporated towns.	Linn County	2017-2037
Cedar Rapids	Retrofit high priority corridors with sidewalks and pedestrian amenities ensuring ADA compliance.	City of Cedar Rapids	2017-2037
City of Marion	Encourage tree planting in all parkway areas along major and minor arterials, collectors, local streets, and center of boulevards and roundabouts.	City of Marion	2017-2037
Cedar Rapids	Establish Wayfinding Program.	City of Cedar Rapids	2018
Cedar Rapids	Establish Master Gateway Plan.	City of Cedar Rapids	2020
Linn County	Install trail connections be- tween Marion and Lisbon/Mt Vernon.	Linn County	2025
Cedar Rapids	Install warning system on Indian Creek and develop plan for response.	City of Cedar Rapids	2025
Lisbon	Develop safe rooms.	City of Lisbon	2025
City of Marion	Develop safe rooms.	City of Marion	2025
Mount Vernon	Develop safe rooms.	City of Mount Vernon	2025
Level 3			
Lisbon	Create a Hwy 30 Bypass Area Street Plan within the next five years.	City of Lisbon	2017-2022
Linn County	Support preventative mainte- nance programs and rehabilita- tion of housing stock.	Cities of Lisbon, Mount Vernon, Marion, and Cedar Rapids	2017-2037
Linn County	Retain and protect access to open spaces and significant natural areas near historic/cultural resources.	Linn County/ Cities of Lisbon, Mount Vernon, Marion, Cedar Rapids	2017-2037
Linn County	Encourage projects designed to construct and/or restore prairies, prairie corridors, and wetlands.	Linn County	2017-2037
Linn County	Continue to invest in conserva- tion and recreational infra- structure such as parks, trails, and watershed management.	Linn County/ Cities of Lisbon, Mount Vernon, Marion, Cedar Rapids	2017-2037
Linn County	Connect trail systems.	Linn County/ Cities of Lisbon, Mount Vernon, Marion, Cedar Rapids	2017-2037

Linn County	Add bike and pedestrian trails along former rail corridors.	Linn County/ Cities of Lisbon, Mount Vernon, Marion, Cedar Rapids	2017-2037
Linn County	Increase bike access without removing trees or widening the road.	Linn County/ Cities of Lisbon, Mount Vernon, Marion, Cedar Rapids	2017-2037
Linn County	Support organic waste diversion and composting efforts.	Linn County	2017-2037
Linn County	Support efforts towards pro- tection and propagation of native species and control/ eradication of invasive species.	Linn County	2017-2037
Linn County	Promote open space and recreational opportunities by supporting the Linn County Conservation Department.	Linn County	2017-2037
Linn County	Support "Buy Fresh-Buy Lo- cal."	Linn County/ Cities of Lisbon, Mount Vernon, Marion, Cedar Rapids	2017-2037
Linn County	Support recommendations of the Linn County Food Systems Council.	Linn County/ Cities of Lisbon, Mount Vernon, Marion, Cedar Rapids	2017-2037
Linn County	Support the expansion of community gardens and farmers markets, and eliminate food deserts.	Linn County/ Cities of Lisbon, Mount Vernon, Marion, Cedar Rapids	2017-2037
Linn County	Encourage small or midsize farms with Community Supported Agriculture (CSA) programs or Pick-Your-Own programs.	Linn County/ Cities of Lisbon, Mount Vernon, Marion, Cedar Rapids	2017-2037
Linn County	Support the Linn County Multi-Juris- dictional Hazard Mitigation Plan: 1. Identify how a community can minimize the negative impacts of natural, technological and human caused hazards. Minimize death, in- jury, property damage, and commu- nity disruptions. Completing plan and each jurisdiction adopting is eligible to apply for Mitigation Assistance to complete mitigation strategy. 2. Since 1996, 30 flash floods. Identified critical items to protect in- cluding Duane Arnold Energy Center (nuclear) to the north. 3. Completing plan and each juris- diction adopting, eligible to apply for Mitigation Assistance to complete mitigation strategy.	Linn County	2017-2037
Cedar Rapids	Preserve Bloomington Rd - it includes many original structures and high quality landscape.	City of Cedar Rapids	2017-2037
Cedar Rapids	Continue with City's "Complete Streets" policy.	City of Cedar Rapids	2017-2037



Cedar Rapids	Track construction of High	City of Cedar Rapids	2017-2037
	Priority Sidewalk segments per Sidewalk Master Plan.		
Cedar Rapids	Support the update of Corridor Metropolitan Planning Orga- nization (MPO) Long Range Transportation Plan.	City of Cedar Rapids, City of Marion, City of Mount Vernon, City of Lisbon	2017-2037
Lisbon	Preserve and/or restore streams with native vegetation.	City of Lisbon	2017-2037
Lisbon	Promote and support down- town rehabilitation projects in Lisbon.	City of Lisbon	2017-2037
Marion	Continue plan monitoring and evaluation; through the Corridor Metropolitan Planning Organization a 20 year plan is updated every 5 years (LRTP) and a Trans Improvement Plan (TIP) is updated every 6 years.	City of Marion	2017-2037
Marion	Support realignment of 6th, 7th, 8th Ave in the Central Corridor Master Plan.	City of Marion	2017-2037
Marion	Support the "Central Corridor Master Plan" as addendum to comprehensive plan. Detail land uses, building design, streetscape, and utilities plan. Promote in-fill development before expanding into county. Encourage pedestrian traffic uptown and development with professional offices on the upper floors and a mix of dining/civic/entertainment venues.	City of Marion	2017-2037
Marion	Expand local trail network to connect parks, schools, and regional trails.	City of Marion, City of Cedar Rapids, Linn County	2017-2037
Mount Vernon	Promote and support down- town rehabilitation projects in Mt Vernon.	City of Mount Vernon	2017-2037
Mount Vernon	Promote small businesses like the Sleep Inn in Mount Vernon.	City of Mount Vernon/Lincoln Highway Heritage Byway/Lin- coln Highway Association	2017-2037
Mount Vernon	Continue work of Iowa's Living Roadways Community Visioning Program (worked with Trees Forever and ISU faculty to create).	City of Mount Vernon	2017-2037
Mount Vernon	Preserve historic Mt Vernon; retain characteristics of traditional neighborhoods (narrower right of way, porches, mixed uses).	City of Mount Vernon	2017-2037

Lisbon	Apply for the Downtown Reinvestment Grant (to fund façade improvement, expan- sion, start-ups).	City of Lisbon	2018
Cedar Rapids	Rehab transportation-related structures on 1st Ave and Mt Vernon Rd.	City of Cedar Rapids	2019
Cedar Rapids	Promote Core Districts through façade program and other improvements.	City of Cedar Rapids	2019
Linn County	Mitigate challenges to doc- umenting history; currently takes inordinate amount of time to scan documents, cata- logue items. Knowledge is lost.	Linn County Historical Societ- ies/Lincoln Highway Heritage Byway	2020
Cedar Rapids	Create an economic development brand (for marketing and communications).	City of Cedar Rapids	2020
Cedar Rapids	Evaluate transit ridership, serviceability, and analysis of a mini-hub system at the Lindale Mall and Westdale.	City of Cedar Rapids	2020
Cedar Rapids	Rename 1st Ave and 7th Ave as Lincoln Highway.	City of Cedar Rapids	2020
Cedar Rapids	Coordinate with adjacent jurisdictions to identify conservation opportunities in future growth areas.	City of Lisbon, Mount Vernon, Marion, and Cedar Rapids and Iowa City	2020
Cedar Rapids	Convert select areas of park turf grass to native prairie or woodland plantings to create wildlife habitat and reduce maintenance.	City of Cedar Rapids	2020
Cedar Rapids	Create a green building program that facilitates projects that incorporate green building and low-impact development features.	City of Cedar Rapids	2020
Cedar Rapids	Amend urban agriculture policies to allow for flexibility, such as gardens in ROW and front yards; allow beekeeping in certain zones.	City of Cedar Rapids	2020
Cedar Rapids	Identify ways to promote connectivity and accessibility as part of the comprehensive update to zoning code.	City of Cedar Rapids	2020
Cedar Rapids	Prepare a one-way to two- way conversion plan including schedule.	City of Cedar Rapids	2020
Cedar Rapids	Create a business advisory board.	City of Cedar Rapids	2020
Cedar Rapids	Develop site master plans for Noelridge, Bever, Ellis, Jones, and Cherry Hill Parks.	City of Cedar Rapids	2020



1		<u> </u>	
Cedar Rapids	Apply agriculture land preservation programs to Bloomington Rd and W Mt Vernon Rd.	City of Cedar Rapids	2020
Lisbon	Connect parks and trails.	City of Lisbon	2020
Lisbon	Promote Main Street as a friendly/walkable destination.	City of Lisbon	2020
Marion	Clean up brownfield areas. Rail corridor no longer in service, but industrial uses and brownfields occupy much of city's historic center.	City of Marion	2020
Marion	Build and/or expand more north/south and east/west connections for better traffic flow; the existing road network has divided the community into segmented neighborhoods.	City of Marion	2020
Mount Vernon	Partner with Cedar Rapids Metro Economic Alliance for marketing.	City of Mount Vernon	2020
Mount Vernon	Connect City's Nature Park with new development south of Hwy 30.	City of Mount Vernon	2020
Mount Vernon	Establishing a pedestrian crossing at Hwy 30 and 1st St SE.	DOT/City of Mount Vernon	2020
Mount Vernon	Develop the Highway 30 (Lincoln Highway) Bypass Area and promote strategic investment in economic development.	City of Mount Vernon	2020-2037
Linn County	Develop strategies to replace volunteers as they age out.	Linn County/ Cities of Lisbon, Mount Vernon, Marion, Cedar Rapids	2022
Marion	Provide free wi-fi hotspots throughout Uptown and Cen- tral Corridor (7th Ave.)	City of Marion	2022
Mount Vernon	Develop a process to notify the special needs population of weather.	City of Mount Vernon	2022
Linn County	Become the next "first" road to use new materials (like recycled ground-up tires).	DOT/ Linn County	2025
Linn County	Create an energy plan (for example including incentives or converting waste to energy).	Linn County/ Cities of Lisbon, Mount Vernon, Marion, Cedar Rapids	2025
Cedar Rapids	Prepare a Climate Action Plan that addresses emissions from land use, transportation, street lights, water consumption, waste generation, and building energy. Develop a greenhouse gas emission inventory and reduction target.	City of Cedar Rapids	2025
Cedar Rapids	Create a business expansion and retaining program.	City of Cedar Rapids	2025



Linn County Projects cont.

Cedar Rapids	Use segues as mode of tour transportation.	City of Cedar Rapids	2025
Lisbon	Educate community about weather radios and flood insurance.	City of Lisbon/Linn County	2025
Marion	Rehabilitate transportation-related structures on 7th Ave.	City of Marion	2025
Mount Vernon	Develop truck routes, increase north/south arterial street on west side of town.	City of Mount Vernon	2025
Marion	Build new fire station.	City of Marion	2030
Mount Vernon	Develop a light rail.	DOT/City of Mount Vernon	2030

Benton County Projects

State/County/City	Action	Lead Agency(s)	Time Frame
Level 1			
Benton County	Support DOT enhancements on overpass by Youngville.	Lincoln Highway Heritage Byway	2017
Benton County	Develop relationship with Silos and Smokestacks National Heritage Area.	Lincoln Highway Heritage Byway	2017
Belle Plaine	Support preservation of Sankot Garage.	Lincoln Highway Heritage Byway	2017
Belle Plaine	Support preservation of Preston's Gas Station.	Lincoln Highway Heritage Byway	2017
Belle Plaine	Support preservation of Herring Hotel.	Lincoln Highway Heritage Byway	2017
Level 2			
Belle Plaine	Develop and/or support family friendly activities and attractions.	Lincoln Highway Heritage Byway/ Benton County	2018
Benton County	Add 24/7 restrooms and/or rest stops.	Lincoln Highway Heritage Byway/ Benton County	2020
Level 3			
Belle Plaine	Support current and future rehab projects in Belle Plaine.	Lincoln Highway Heritage By- way, City of Belle Plaine	2017
Youngville	Expand hours and recruit more volunteers.	Youngville	2017
Benton County	Retain existing and promote future development at Hwy 218 and V40 intersections.	Benton County	2018
Belle Plaine	Expand the Glad Hand Club.	City of Belle Plaine	2020



Tama County Projects

State/County/City	Action	Lead Agency(s)	Time Frame
Level 1			
Tama County	Develop relationship with Silos and Smokestacks National Heritage Area.	Lincoln Highway Heritage Byway	2017
City of Tama	Repair and preserve E 5th St iconic bridge (City plan due 11/2016.)	City of Tama/Lincoln Highway Heritage Byway	2017
Tama County	Preserve the Lincoln Highway and retain its character after the 4-lane Hwy 30 is built.	DOT/Tama County	2017-2037
Meskwaki Settlement	Elevate the story of the Mesk- waki.	Meskwaki Tribal Council/Lin- coln Highway Heritage Byway	2017-2037
Tama County	Interpret site east of Montour of Henry Osterman's death in a Packard on an early tour across US.	Lincoln Highway Heritage Byway/Lincoln Highway Asso- ciation	2018
Montour	Repair the 1947 Montour gas station; signs and gas pumps willing to be donated.	City of Montour/private own- er/Lincoln Highway Association	2018
City of Tama	Support Tama in creating a Comprehensive Plan.	City of Tama/Lincoln Highway Heritage Byway	2018
City of Tama	Move King Tower Cabin to Lincoln Park.	Lincoln Bridge Park organiza- tion/City of Tama	2020
City of Tama	Improve wayfinding for King Tower, the Lincoln Highway Bridge, and tourist cabins, and encourage businesses to show- case pictures on walls.	City of Tama/Lincoln Highway Heritage Byway	2021
Level 2			
Tama County	Communicate life in 1913 to travelers, including improved versus unimproved roads, historical architecture and transportation, and the story of the area.	Lincoln Highway Heritage Byway	2017-2037
Tama County	Promote land use controls on T47, E40, US 30 east of Tama to retain high landscape integrity.	Tama County	2017-2037
Chelsea	Preserve Chelsea's many trans- portation-related structures from the Lincoln Highway era, including the bridge.	City of Chelsea	2017-2037
Montour	Support current and future rehab projects in Montour.	City of Montour	2017-2037
City of Tama	Support current and future rehab projects in Tama, especially the King Tower Café.	City of Tama	2017-2037



Tama County	Encourage travelers to spend money along the Byway through events and promotions.	City of Tama, Chelsea, Mon- tour/Lincoln Highway Heritage Byway	2018
City of Tama	Restore neon sign at King Tower.	Owner of King Tower/Ec Development	2020
Level 3			
Tama County	Support the "Pitch and Build" program. Businesses "pitch" ideas and economic development helps develop them.		2017-2037
Tama County	Support the County developing a Comprehensive Plan.		2020
City of Tama	Rename E 5th St as Lincoln Way		2020
City of Tama	Create a replica of one of the depots.		2030
Meskwaki Settlement	Create a museum with inter- national connections - a place where people can gather, relax, and explore.		2030

Marshall County Projects

State/County/City	Action	Lead Agency(s)	Time Frame
Level 1			
Marshall County	Develop relationship with Silos and Smokestacks National Heritage Area.	Lincoln Highway Heritage Byway	2017
LeGrand	Increase connectivity to bypass north of LeGrand - currently isolated community.	City of LeGrand/Lincoln High- way Heritage Byway	2017
Marshall County	Connect fragments or discontinuous habitat areas to create wildlife travel corridors.	Marshall County	2017-2037
Marshall County	Develop key exit points from Hwy 30 to lead travelers to the Lincoln Highway.	DOT/Lincoln Highway Heritage Byway	2018
LeGrand	Enroll in "Main Street" type program.	City of LeGrand	2020
Level 2			
Marshall County	Preserve 230th St's (LaMoille Rd) 5 original structures because they have high landscape integrity and strong association with railroad and Lincoln Highway road design.	Marshall County	2017-2037
State Center	Combine historical resources with a profitable business.	City of State Center	2017-2037



Marshall County Projects cont.

	1		
Marshall County	Partner with trip planners (arranged auto tours) to better welcome tourists to commu- nity.	Lincoln Highway Heritage Byway/Lincoln Highway Asso- ciation	2020
Marshall County	Enhance quality of vegetative, hydrologic, and visual resources.	Marshall County	2020
Level 3			
Marshall County	Preserve agricultural land for agriculture production, except in identified growth areas.	Marshall County	2017-2037
Marshalltown	Promote optimal health for all residents/promote healthy living.	City of Marshalltown	2017-2037
Marshalltown/ Marshall County	Improve trails, parks, and trail access.	City of Marshalltown/Marshall County	2017-2037
Marshalltown	Support the 7 focus areas for development/redevelopment, including Lincoln Way and Madison Rd.	City of Marshalltown	2017-2037
Marshalltown	Support IEDA's Main Street programs in Marshalltown.	City of Marshalltown	2017-2037
State Center	Support IEDA's Main Street programs in State Center.	City of State Center	2017-2037
Marshall County	Use a picture of the Old Rainbow Bridge on interpretive sign. Bridge is gone.	Lincoln Highway Heritage Byway	2018
Marshall County	Support an open air bus with tour guide (Marshalltown to Tama) and/or use established tour groups.	Marshall and Tama County Economic Development	2020
Marshall County	Develop Riverfront at River- view Park - beautified and more access.	Marshall County/City of Mar- shalltown	2020
Marshalltown	Extend streets and explore pedestrian/bicycle facilities.	City of Marshalltown	2020
Marshalltown	Create incentives for density in new construction.	City of Marshalltown	2020
Marshalltown	Create design standards in zones, including ordinances for building materials, setbacks, streetscapes, site amenities, parking area, signage, etc.	City of Marshalltown	2020
Marshall County	Create buffers between development and sensitive environmental areas.	Marshall County	2025

Story County Projects

State/County/City	Action	Lead Agency(s)	Time Frame
Level 1			
Story County	Develop relationship with Silos and Smokestacks National Heritage Area.	Lincoln Highway Heritage Byway	2017
Nevada	Support the Nevada Historical Community Society in grant applications and projects.	Lincoln Highway Heritage Byway	2017
Nevada	Support Nevada becoming a Main Street community.	City of Nevada/Lincoln High- way Heritage Byway	2017
Story County	Encourage agri-tourism (i.e. local festivals, farm tours, farmer's markets).	City of Colo, Nevada, Ames/ Lincoln Highway Heritage Byway	2017-2037
Story County	Encourage maintenance and adaptive reuse of historic buildings, including barns and silos.	Story County/private landown- ers	2017-2037
Story County	Ensure any known cemeteries, human burials, and/or arch sites are protected from encroachment by roads or other development.	Story County	2017-2037
Ames	Improve signage along entry points located on Hwy 30 and 13th St off I35; currently don't include the Lincoln Highway at all.	DOT/Lincoln Highway Heritage Byway	2017-2037
Ames	Improve ways for pedestrians/ bikes to cross Lincoln Way in Campustown and access downtown.	City of Ames	2017-2037
Ames	Preserve large sycamore tree at Lincoln Way and University Boulevard.	City of Ames/Iowa State Uni- versity/DOT	2017-2037
Colo	Support Reed/Niland and LH/ JH interchange.	City of Colo/Lincoln Highway Heritage Byway/Lincoln High- way Association	2017-2037
Nevada	Create and environmental education program.	City of Nevada/Lincoln High- way Heritage Byway	2019
Ames	Create gateway at east and west ends of Lincoln Way as developed in the City of Ames LincolnWay Corridor Plan.	City of Ames	2020
Level 2			
Ames	Promote roadside architecture adaptive reuse in Ames.	City of Ames	2017-2037
Ames	Support natural resource areas for pedestrian ways and bikeways.	City of Ames	2017-2037
Ames	Support the creation of a "Complete Streets" policy - should include safety, bikes, pedestrian, auto, transit needs.	City of Ames	2017-2037



Story County Projects cont.

Nevada	Expand promotion of the Jefferson Highway and Lincoln Highway conjoining and travel- ing through Nevada.	City of Colo/Lincoln Highway Heritage Byway/ Jefferson Highway Association	2017-2037
Story County	Rehab Union Pacific underpass between Nevada and Colo.	DOT/ Union Pacific	2020
Nevada	Expand community wide recycling.	City of Nevada/Greening the Lincoln program	2021
Level 3			
Nevada	Organize a community volun- teer program.	City of Nevada/Nevada Cham- ber	2017
Story County	Inspect wells and close abandoned wells.	Story County	2017-2037
Story County	Promote mixed use zoning on E Lincoln Highway between Ames and Colo and E Lincoln Way in Ames.	Story County	2017-2037
Ames	Increase connectivity for bike, pedestrian, and automobile traffic from east Lincoln Way to County Line Road.	City of Ames	2017-2037
Ames	Link Lincoln Highway to bike trails and offer bike rentals.	City of Ames	2017-2037
Ames	Develop new streetscaping - unified but different for differ- ent parts of town.	City of Ames	2017-2037
Ames	Create a proactive program of public acquisition and replanting because the original vegetation is virtually depleted.	City of Ames	2017-2037
Ames	Support resources vital to community: provide habitat for wildlife, minimize storm water run-off, stabilize soils, modify climatic effects, provide visual attractions and serve recreational purposes.	City of Ames/Story County	2017-2037
Ames	Preserve the Tip-Top Lounge.	City of Ames	2017-2037
Ames	Preserve the Ames Motor Lodge.	City of Ames	2017-2037
Ames	Rehabilitate scarce roadside resources on Ontario, Hyland, Sheldon, and Lincoln Way in Ames.	City of Ames	2017-2037
Nevada	Attract more doctors to hospital/clinic.	City of Nevada/Story County Hospital	2017-2037
Nevada	Focus on needs of existing businesses.	City of Nevada/Nevada Cham- ber	2017-2037
Nevada	Promote "Whole Community" in marketing campaign.	City of Nevada/Nevada Cham- ber	2017-2037
Nevada	Promote new park at City Hall with band shelter.	City of Nevada	2017-2037

Story County Projects cont.

Nevada	Link City trail to the Ames and/or Story County trail system.	City of Nevada/Story County	2017-2037
Nevada	Develop 1,000 housing units in next 20 years.		2017-2037
Nevada	Tap resources of senior volunteers.	City of Nevada/Nevada non-profits	2017-2037
Nevada	Develop a Youth Leadership Nevada class.	City of Nevada	2019
Ames	Create more park areas in the former Taylor Farm, Hallett's Quarry, Northwest, and Southwest.	City of Ames	2020
Ames	Start a tree planting program - recognized by Tree USA Organization.	City of Ames	2020
Ames	Create a "Sense of Place" with mixed use development and variety in housing density.	City of Ames	2020
Nevada	Define/develop family resource center.	City of Nevada/Nevada Schools	2020
Nevada	Hire someone with specialization in multi-language skills.	City of Nevada	2020
Nevada	Create school-to-career programs.	Nevada Schools	2020
Nevada	Develop life skills training for low-income/transitional residents.	City of Nevada/Nevada Schools	2020
Nevada	Retain community grant writer to seek funds.	City of Nevada	2020
Nevada	Rename L Ave in Nevada to Lincoln Way.	City of Nevada	2020
Nevada	Develop new recreation complex (YMCA/gym).	City of Nevada	2025
Nevada	Promote the fairgrounds as center for agriculture expositions.	Story County Fair Association	2025
Nevada	Develop public transportation to Ames.	City of Nevada	2025
Nevada	Develop community college campus and continuing education center.	City of Nevada/DMACC	2025
Nevada	Create more senior housing.	City of Nevada	2025
Nevada	Develop regional rapid transit or interurban system.	Cities of Nevada and Ames	2030





Boone County Projects

State/County/City	Action	Lead Agency(s)	Time Frame
Level 1			
Boone County	Work with "Parks to People" program to create a Dragoon Master Plan and a Welcome Center focused on Kate Shelley, transportation, and handson arts, history, and nature learning.	Parks to People and the Lincoln Highway Heritage Byway	2017
Boone County	Develop relationship with Silos and Smokestacks National Heritage Area.	Lincoln Highway Heritage Byway	2017
City of Boone	Support "YesterBoone" history event.	Boone County History Center	2017
Ogden	Create an interpretive panel about the Lincoln Highway footprints in the 1920's pavement. Footprints have been partially removed and stored for an installation in a park.	City of Ogden/Lincoln Highway Heritage Byway	2017
Boone County	Retain historic structures and promote land use controls on 210th St.	Boone County	2017-2037
Boone County	Preserve the high quality views of Des Moines River Valley through preservation programs.	Boone County	2017-2037
Boone County	Increase public arts and con- nections with local artists.	Lincoln Highway Heritage Byway	2017-2037
Boone County	Create kiosk about the Lincoln Highway in the Des Moines River Valley (Nic-O-Let Park cabins flowed down river).	Lincoln Highway Heritage Byway	2018
City of Boone	Identify historical and signif- icant architecture. Identify resources in existing housing stock and create inventory.	City of Boone/Lincoln Highway Heritage Byway	2018
City of Boone	Support the History Center's pocket park.	Boone County History Center/ Lincoln Highhway Heritage Byway	2018
City of Boone	Create experience for travelers and visitors (like Galena, Il).	Lincoln Highway Heritage Byway/City of Boone	2020
Level 2			
City of Boone	Preserve and protect natural resources and ecological systems while promoting activities and tourism in a sensitive way.	City of Boone/Lincoln Highway Heritge Byway	2017-2037
City of Boone	Work with Department of Cultural Affairs to survey historic structures and see if any qualify as historic districts or buildings.	City of Boone/Lincoln Highway Heritge Byway	2018

Boone County Projects cont.

City of Boone	Historical buildings with kiosks - Mamie Eisenhower and building to the north. History center installing one in 2017.	City of Boone/Lincoln Highway Heritge Byway	2020
City of Boone	Promote urban landscape rehab through a "Main Street" type program.	City of Boone	2020
Level 3			
City of Boone	Create a Nathaniel Boone mon- ument. (Boone was an import- ant mapmaker for Dragoons.)	Lincoln Highway Heritage Byway/City of Boone	2017
Boone County	Protect endangered species in Boone County: Bald Eagle, Least Tern, Piping Plover, and Peregrine Falcon. Birds use Des Moines River for migration.	Boone County	2017-2037
Boone County	Protect endangered mammals: Indiana Bat, Bobcat, and River Otter. Recent sightings of Bob- cats and many deer.	Boone County	2017-2037
Boone County	Protect endangered am- phibians: Crawfish Frog and Mudpuppy.	Boone County	2017-2037
Boone County	Protect endangered reptiles: Slender Glass Lizard, the Cop- perhead, the Western Hognose Snake, and the Speckled King Snake.	Boone County	2017-2037
Boone County	Create contiguous land for habitats; presence of small breaks in vegetation has a negative impact on travel.	Boone County	2017-2037
Boone County	Increase paths, trails, walking, biking, and hiking connections.	Boone County/City of Boone/ City of Ogden	2017-2037
City of Boone	Redevelop the NE corner of Boone as industrial land; it is served by Boone and Scenic Valley Rail Road.	City of Boone	2017-2037
City of Boone	Promote industrial development east of Boone on 210th to Hwy 17.	Boone County/City of Boone	2017-2037
City of Boone	Develop vacant and undeveloped land within city limits first.	City of Boone	2017-2037
City of Boone	Provide tax abatements to promote restoration rather than selling and moving.	City of Boone	2017-2037
City of Boone	Apply unpaved to concrete recommendations for area of suburban development.	City of Boone	2017-2037
City of Boone	Promote roadside architecture reuse in Boone - especially the adaptive reuse of Mamie Eisenhower.	City of Boone	2017-2037



City of Boone	Develop parks and trails - especially to Ledges and part of potential regional trail.	Boone County/City of Boone	2017-2037
City of Boone	Identify locations for new commercial/retail locations.	City of Boone	2017-2037
Ogden	Support Ogden in efforts retaining historic character of downtown. Rename Walnut St to Lincoln Way.	City of Ogden	2017-2037
City of Boone	Expand industrial land and utilize airport property after expansion.	City of Boone	2018
City of Boone	Highlight specialty shops downtown.	City of Boone	2018
City of Boone	Double the size of the Boone Business Park.	City of Boone	2020
City of Boone	Paint a red and blue line in town to mark the Lincoln Highway.	City of Boone	2020
City of Boone	Develop programs and grants that promote preservation, rehabilitation, and restoration of housing stock.	City of Boone	2020-2037

Greene County Projects

State/County/City	Action	Lead Agency(s)	Time Frame
Level 1			
Greene County	Create Interpretive Panels for grant received in 2016 for Jefferson, Scranton, and Grand Junction communities along the Byway.	Lincoln Highway Association/ Lincoln Highway Heritage Byway	2017
Greene County	Pilot the "Greening the Lin- coln" program.	Lincoln Highway Heritage Byway	2017
Greene County	Create interpretive panels at Eureka Bridge; it is a unique and significant LH resource.	Greene County/ Lincoln High- way Association	2017
Jefferson	Support complete bell cotillion in the Mahanay Bell Tower.	Mahanay Bell Tower/Greene County Chamber and Develop- ment	2017
Scranton	Catalogue items in the community center memory room.	City of Scranton/Lincoln High- way Heritage Byway/ Universi- ty of Iowa	2017
Greene County	Preserve buildings along the route.	Greene County/ Lincoln High- way Association	2017-2037
Greene County	Rehabilitate transportation-re- lated structures that retain roadside character of urban landscape.	Greene County/ Lincoln High- way Association	2017-2037

Greene County Projects cont.

Greene County	Support the preservation of	Greene County/ Lincoln High-	2017-2037
	X Ave/210th St - this route retains the road design char- acter of original engineering and several original structures including Marsh Rainbow Arch Bridge.	way Association	
Greene County	Preserve monuments to Lincoln, 18' of original pavement (now in right-of-way), and high landscape integrity section in road design and land use controls.	Greene County/ Lincoln High- way Association	2017-2037
Grand Junction	Promote and support inter- pretive program at Lion's Club Tree Park	Greene County/ Lincoln Highway Association/Lincoln Highway Heritage Byway	2017-2037
Greene County	Add National Register of Historic Places listings all along the Lincoln Highway route.	Lincoln Highway Association	2020
Grand Junction	Encourage Grand Junction to consider a "Main Street" type program again.	City of Grand Junction	2020
Level 2			
Greene County	Embrace Raccoon River as a resource with canoeing, fishing, snowmobile events, wildlife hikes, river clean-up and/or other annual events.	Greene County	2017-2037
Jefferson	Increase marketing for businesses, especially social media and co-op advertisements.	City of Jefferson/ Iowa Tourism	2017-2037
Greene County	Support bus tours (like through RSVP- Retired Senior Volunteer Program.)	Lincoln Highway Heritage Byway/Lincoln Highway Asso- ciation	2020
Jefferson	Continue with the Community Development Block Grants (CDBG) for downtown buildings that are at a "tipping point". Rehabbing several in 2016.	City of Jefferson	2020
Level 3			
Greene County	Use preservation and/or zoning to protect character of Greene County.	Greene County	2017-2037
Greene County	Preserve Greene County soil, which has one of the highest Corn Suitability Ratings (CSR) in Iowa.	Greene County	2017-2037
Greene County	Protect the Western Prairie Fringed Orchid and Prairie Bush Clover; the Topeka Shriner is also endangered.	Greene County	2017-2037
Greene County	Expand recreational opportu- nities at County Conservation areas.	Greene County	2017-2037



Greene County Projects cont.

-			
Greene County	Encourage bike trails with bike shops, concessions, and lodging	Greene County/Cities of Jef- ferson, Scranton, and Grand Junction	2017-2037
Greene County	Support economic develop- ment: promote new business- es, support existing businesses, increase workforce, encourage entrepreneurs, and expand renewable energy	Greene County/ Cities of Jefferson, Scranton, and Grand Junction	2017-2037
Greene County	Promote green spaces in com- munities, like the Jefferson Gardens.	Cities of Jefferson, Scranton, and Grand Junction	2017-2037
Jefferson	Continue work to upgraded movie theater and bowling alley, benches, flower pots, artwork, lamp posts. City has already completed streetscaping, landscaping, alley renovations, public gardens, live theater.	City of Jefferson	2017-2037
Greene County	Provide interpretation or hand- outs regarding corn/agricul- ture, ethanol, and wind farms.	Lincoln Highway Heritage Byway/ Lincoln Highway Asso- ciation	2018
Greene County	Monitor changes to the road as the Lincoln Highway is expanded to 4-lanes (currently 2-lanes) or transformed into "Super Two."	DOT/ Lincoln Highway Heri- tage Byway/ Lincoln Highway Association	2020
Greene County	Continue Deep Rock station impromptu reenactment and similar types of programs.	Greene County Historical So- ciety/Lincoln Highway Associ- ation	2020
Jefferson	Develop a design review pro- cess and/or fine tune design guidelines.	City of Jefferson	2022
Greene County	Expand public hunting areas.	Greene County	2025
Greene County	Clean up dilapidated/aban- doned farmsteads.	Greene County/ private land- owners	2025

Carroll County Projects

State/County/City	Action	Lead Agency(s)	Time Frame
Level 1			
City of Carroll	Increase interest in history and help travelers stop at Historical Society/Carnegie Library.	Lincoln Highway Heritage By- way/Carroll Historical Society	2017-2037
Glidden	Enroll in a "Main Street" type program.	City of Glidden	2020
Level 2			
City of Carroll	Create an interpretative site at Grant Park.	Lincoln Highway Heritage Byway/City of Carroll	2018
Level 3			
City of Carroll	Enact Downtown streetscape in Phase 9 during 2016.	City of Carroll	2017
City of Carroll	Salvage the mural from the old courthouse for the new one.	Carroll County	2017
Glidden	Collect family recipes for a book and vintage clothing/ props for style show to celebrate the 150th in 2017.	Glidden 150th committee	2017
Carroll County	Support economic diversifica- tion of unincorporated areas, including home businesses and rural enterprises.	Carroll County	2017-2037
Carroll County	Encourage wind towers as pop- ular/viable source of alterna- tive energy.	Carroll County	2017-2037
Carroll County	Promote the "virtual" specu- lative building north of Farner-Bocken.	Carroll County	2017-2037
Carroll County	Preserve ghost signs on sides of buildings (such as advertising); save originals or produce new re-creations.	Lincoln Highway Heritage Byway/Lincoln Highway Asso- ciation	2017-2037
Carroll County	Encourage non-agriculture uses to locate in areas that are less suitable for agriculture due to soil types, topography, vegetation/structures.	Carroll County	2017-2037
Carroll County	Locate industrial development near rail and highway access.	Carroll County	2017-2037
Carroll County	Prioritize the protection of high quality agricultural lands in rural areas of the county.	Carroll County	2017-2037
City of Carroll	Retain historic transporta- tion-related businesses in Carroll.	City of Carroll	2017-2037
City of Carroll	Consider emission of smoke, gasses, condensation in development near airspace zones. Visibility problems.	City of Carroll	2017-2037

Carroll County Projects cont.

Carroll County	Start a Service Corps of Retired Executives (SCORE) chapter in Carroll County.	Carroll County/City of Carroll	2020
Carroll County	Create signage that is like the old Burma Shave advertisements.	Lincoln Highway Heritage Byway/Lincoln Highway Asso- ciation	2020
Carroll County	Promote community theater; dress in period costumes and recreate historic scenes.	Carroll Community Theater/ Lincoln Highway Heritage Byway	2020
Carroll County	Create a business succession strategy plan.	City of Carroll	2020
Carroll County	Assemble equity capital group for entrepreneurial development.	City of Carroll	2025
City of Carroll	Provide free Campgrounds (maybe in Grant Park).	City of Carroll	2025

Crawford County Projects

State/County/City	Action	Lead Agency(s)	Time Frame
Level 1			
Westside	Integrate Lincoln Highway Heritage Byway interpretive panels into planned park.	City of Westside/Lincoln High- way Heritage Byway	2017
Denison	Encourage streetscaping committee to continue streetscaping in the Hwy 30 corridor, using Jens Jenson landscaping ideas. Need entryway beautification with a large archway of larger, branded signs on Hwy 30 leading to uptown/downtown area.	City of Denison	2017-2037
Crawford County	Create passing lanes on hills to aid in comfortable travel.	Crawford County	2020
Dow City	Enroll in a "Main Street" type program.	City of Dow City	2020
Level 2			
Crawford County	Retain garages and other in- dustrial buildings and allow for future development of similar character and style.	City of Denison	2017-2037
Denison	Retain historic transporta- tion-related businesses and architecture in Denison.	City of Denison	2017-2037



Vail	Retain route in Vail with grain elevators and remnants of transportation-related structures for future industrial developments within the city limits.	City of Vail	2017-2037
Denison	Create park with kiosk and interpretation about Denison.	City of Denison/Lincoln High- way Heritage Byway	2018
Crawford County	Restore/interpret the museum, tourist camp, and gas stations.	Crawford County Hist Society/ Lincoln Highway Association/ Cities in Crawford County/Lin- coln Highway Heritage Byway	2025
Level 3			
Denison	Support performance standards for key and highly visible corridors. Enforce the Hwy 30 Overlay.	City of Denison/P and Z De- partment	2017-2037
Denison	Promote agriculture industry developments on Lincoln Highway (west of Denison).	City of Denison/Crawford County	2017-2037
Vail	Promote industrial and com- mercial development that is compatible with Lincoln High- way in Vail.	City of Vail	2017-2037
Westside	Promote industrial and com- mercial development that is compatible with Lincoln High- way in Westside.	City of Westside	2017-2037
Crawford County	Support creation of comprehensive plan; currently 35 ordinances/amendments since 1979 include flood plain management and airport obstructions.	Crawford County	2018
Denison	Rename 4th Ave South to Lincoln Way.	City of Denison	2020
Denison	Support a Rent-to-Own housing program.	City of Denison	2020
Westside	Rename First Street as Lincoln Way.	City of Westside	2020





Harrison County Projects

State/County/City	Action Lead Agency(s)		Time Frame
Level 1			
Woodbine	Prioritize the preservation of 11 block brick street section.	City of Woodbine	2017
Harrison County	Retain original route - 2 sections of stair-steps are earthen, only remaining in state.	DOT/Harrison County	2017-2037
Woodbine	Support the 2011 Woodbine Façade Master Plan.	City of Woodbine	2017-2037
Harrison County	Address safety issues - Wood- bine intersection, Logan Intersection.	DOT, City of Woodbine, City of Logan	2020
Missouri Valley	Mitigate impacts of traffic congestion in Missouri Valley.	DOT/ City of Missouri Valley	2020
Harrison County	Add city parks with restrooms; also need signs for travelers.	City of Dunlap, Woodbine, Logan, and Missouri Valley	2022
Level 2			
Woodbine	Work with Woodbine on a sound barrier around the bandstand.	City of Woodbine/Lincoln High- way Heritage Byway	2017
Harrison County	Retain Niagra Trail - original road design retains much of LH character including original structure.	Harrison County	2017-2037
Missouri Valley	Retain historic transporta- tion-related businesses and architecture in Missouri Valley and Logan.	City of Logan and City of Mis- souri Valley	2017-2037
Woodbine	Support the continued efforts of art in Woodbine.	City of Woodbine	2017-2037
Woodbine	Retain historic transporta- tion-related businesses and architecture in Woodbine.	City of Woodbine	2017-2037
Logan	Establish viewing areas at the quarry north of Logan, and at abandoned section north of the stair-step.	quarry north of Logan, and at abandoned section north of	
Level 3			
Harrison County	Monitor changes to road as others push for 4-lane for Hwy 30.	or 4-lane for Hwy tage Byway/Lincoln Highway	
Harrison County	Build community with similar businesses.	Build community with similar Cities of Dunlap, Woodbine,	
Harrison County	Promote land use controls along Spokane/Toledo Ave.	Harrison County	2017-2037
Harrison County	Focus quality and appropriate development at the Interstate 29 interchange.	DOT/ Harrison County	2017-2037
Harrison County	Support BlueZone project member efforts (www.bluezoneproject.com).	Harrison County	2017-2037



			2017 2027
Dunlap	Support "Main Street" efforts.	City of Dunlap/Lincoln High- way Heritage Byway	2017-2037
Woodbine	Support green Initiatives of the Main Street 4-Point Approach (Woodbine is one of 2 pilot Green Communities): 1. Wise selection of construction sites and materials 2. Preservation of existing buildings and systems. 3. Working for a compact community utilizing energy and water efficiency. 4. Designs which include an emphasis on Walkability and Health/wellness for community members.	City of Woodbine	2017-2037
Woodbine	Support "Cross the Rail Art Trail" and Main Street District's sculpture contests.	City of Woodbine/Lincoln High- way Heritage Byway	2017-2037
Harrison County	Connect with trails.	Harrison County	2020
Missouri Valley	Promote Missouri Valley and adjacent urban landscape character through a "Main Street" type program.	City of Missouri Valley/Lincoln Highway Heritage Byway	2020
Woodbine	Support "Main Street" efforts.	City of Woodbine/Lincoln High- way Heritage Byway	2020

Pottawattamie County Projects

State/County/City	Action	Lead Agency(s)	Time Frame
Level 1			
Honey Creek	Support interpretation of Honey Creek Lane abandoned section in the Hitchcock Na- ture Area.	Lincoln Highway Heritage By- way/Hitchcock Nature Area	2017
Pott County	Market Economic Development as a regional prospective.	Pottawattamie County	2017-2037
Pott County	Promote Loess Hills tourism as appropriate.	Pottawattamie County/Lincoln Highway Heritage Byway/Loess Hills Scenic Byway	2017-2037
Council Bluffs	Provide a positive image of lowa at a significant gateway through quality development and opportunities for visitor interpretation.	City of Council Bluffs/Lincoln Highway Heritage Byway	2017-2037
Pott County	Implement stabilization projects on stream and river banks.	Pottawattamie County	2020





	Is		2222
Council Bluffs	Develop art area - West Broad- way railroad viaduct.	City of Council Bluffs/Lincoln Highway Heritage Byway	2020
Council Bluffs	Develop art area -West Gate- way (green space between Kanesville and Broadway).	City of Council Bluffs/Lincoln Highway Heritage Byway	2020
Pott County	Ensure shelters and critical fa- cilities have adequate back-up power capabilities.	Pottawattamie County	2025
Level 2			
Council Bluffs	Encourage participation in Council Bluff's local landmark designation program.	City of Council Bluffs	2017
Pott County	Prevent soil erosion, especially in Loess Hills.	Pottawattamie County	2017-2037
Pott County	Retain historic transporta- tion-related business on High- way 6 and L20.	Pottawattamie County	2017-2037
Pott County	Retain high quality visual land- scape character.	Pottawattamie County	2017-2037
Pott County	Promote preservation methods that preserve the Loess Hills region, yet allow appropriate levels of development.	Pottawattamie County	2017-2037
Pott County	Identify areas that contain prime farmland, sensitive ecosystems, rough terrain, and important environmental features considered poorly suited for future development.	Pottawattamie County	2017-2037
Pott County	Restore natural habitats that have been compromised through land development wherever possible.	Pottawattamie County	2017-2037
Council Bluffs	Encourage new housing in Downtown through rehabilitation of historic buildings.	City of Council Bluffs	2017-2037
C Bluffs Wish list	Support improved landscaping and beautification.	City of Council Bluffs	2017-2037
Council Bluffs	Create guide for Art Gift and Loan Policy, guide for maintenance, restoration, and conservation.	City of Council Bluffs	2018
Council Bluffs	Find new uses for the existing 1st Ave corridor; it is a former rail line and is currently unused. Large vacant lots set stage for creative develop- ment.	City of Council Bluffs	2025
Council Bluffs	Find creative uses for brown- fields, including parks (i.e. dog park, water park/splash park/ world's largest water slide using Indian Creek).	City of Council Bluffs	2025



Level 3			
Pott County	Maintain and improve dam and levee structures as needed.	Pottawattamie County	2017-2037
Pott County	Maintain County Emergency Plan Action for possible failure of dam located on Indian Creek. (Dam failure changed from "medium" to "high".)	Pottawattamie County	2017-2037
Pott County	Ensure road conditions are conducive to driver safety by implementing capital improvements to upgrade roads and safety devices.	Pottawattamie County	2017-2037
Pott County	Offer household hazardous waste initiatives.	Pottawattamie County	2017-2037
Pott County	Limit concentrations of single family dwellings to prevent erosion of sensitive Loess Hills soils. Develop methods that promote least amount of site leveling and re-grading.	Pottawattamie County	2017-2037
Pott County	Allow lot sizes that utilize natural topography to "step" the dwellings into the hillside. Cluster housing environmentally suitable.	Pottawattamie County	2017-2037
Pott County	Develop a Slope Protection Overlay District.	Pottawattamie County	2017-2037
Pott County	Strive to improve substandard conditions of rural Pottawattamie County by providing a cleanup and reuse program.	Pottawattamie County	2017-2037
Pott County	Create incentives to preserve agricultural lands for traditional agricultural uses.	Pottawattamie County	2017-2037
Pott County	Partner with Iowa Western Community College, Pottawat- tamie County Growth Alliance, and Council Bluffs.	Pottawattamie County	2017-2037
Pott County	Leverage technology for eco- nomic development and give incentives to businesses.	Pottawattamie County, Cities in the County, Economic Development Organizations	2017-2037
Pott County	Promote further conservation of Missouri River lands.	Pottawattamie County	2017-2037
Council Bluffs	Strengthen relationship be- tween community and Council Bluff's collection of museums.	City of Council Bluffs/Area Museums	2017-2037
Council Bluffs	Encourage redevelopment of obsolete commercial property following current design standards (look into transit, cycle, and pedestrian opportunities within corridor).	City of Council Bluffs	2017-2037



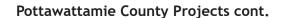
Pottawattamie County Projects cont.

Council Bluffs	Recognize and preserve the character of Council Bluff's individual neighborhoods through contextually appropriate infill development.	City of Council Bluffs	2017-2037
Council Bluffs	Continue public land acquisition to increase transformative redevelopment.	City of Council Bluffs	2017-2037
Council Bluffs	Continue to implement design enhancements to bridges and overpasses.	City of Council Bluffs	2017-2037
Council Bluffs	Continue to update the Parks and Recreation Master Plan and Recreation Trails Master Plan.	City of Council Bluffs	2017-2037
Council Bluffs	Encourage/incentivize upkeep and maintenance of historic housing in neighborhoods adjacent to downtown.	City of Council Bluffs	2017-2037
Council Bluffs	Continue revitalization of Downtown as guided in the 2003 Downtown Plan.	City of Council Bluffs	2017-2037
Council Bluffs	Permit local community gardens and urban agriculture in neighborhoods with vacant properties where appropriate.	City of Council Bluffs	2017-2037
Council Bluffs	Require development to provide appropriate buffers from critical natural areas.	City of Council Bluffs	2017-2037
Council Bluffs	Continue to implement and update Loess Hills Preservation Plan through development, regulation, infrastructure investment, and ecological restoration.	City of Council Bluffs	2017-2037
Council Bluffs	"Cluster" new development to protect wetlands, wooded areas, and/or floodplains.	City of Council Bluffs	2017-2037
C Bluffs Wish list	Add neighborhood and commu- nity park amenities.	City of Council Bluffs	2017-2037
Pott County	Encourage residents to prepare disaster kits.	Pottawattamie County	2019
Pott County	Develop and promote programs to educate the residents of Pottawattamie County and visitors of the rich heritage and history of region.	Pottawattamie County/Lincoln Highway Heritage Byway	2020
Pott County	Create a "shelter-in-place" program with Pottawattamie County Emergency Plan Committee.	Pottawattamie County	2020
Pott County	Create view sheds - especially in Loess Hills area.	Pottawattamie County	2020
Pott County	Develop safe rooms - especially at schools.	Pottawattamie County/local school systems	2020
i e e e e e e e e e e e e e e e e e e e			

Pottawattamie County Projects cont.

Council Bluffs	Enhance the function of the city's commercial districts through wayfinding and access management.	City of Council Bluffs	2020
Council Bluffs	Continue marketing image campaign that projects a clear and positive image for Council Bluffs and introduces landscape enhancement including median tree planting, lighting, signage, furnishings, & reconstruct cross streets.	City of Council Bluffs	2020
Council Bluffs	Develop 1st Ave as a "Green Street" with Bus Rapid Transit and Recreation trails.	City of Council Bluffs	2020
Council Bluffs	Support the establishment of a business incubator within the Chamber of Commerce.	City of Council Bluffs	2020
Council Bluffs	Expand city's free wi-fi service to all commercial areas and public spaces.	City of Council Bluffs	2020
Council Bluffs	Implement the City's Public Art Master Plan in conjunction with the Iowa West Foundation.	City of Council Bluffs	2020
Council Bluffs	Create a public art ordinance, including governance structure, funding consideration, and contract authority.	City of Council Bluffs	2020
Council Bluffs	Provide accommodations for a future Bus Rapid Transit corridor that connects region and downtown.	City of Council Bluffs	2020-2037
Council Bluffs	Develop 2nd Ave as a neighborhood street, including 2-way traffic and cycle track connecting riverfront trail through mid-city and downtown.	City of Council Bluffs	2020-2037
Council Bluffs	Introduce multi-family housing and residential units in urban environment, close to amenities and employment.	City of Council Bluffs	2020-2037
Council Bluffs	Develop and implement a com- prehensive tourism strategy that builds on Council Bluffs' unique history and geography.	City of Council Bluffs	2021
Council Bluffs	Transform parallel streets Ave A (convert from 1-way to 2-way) and 1st Ave (66 ft wide ROW) into a regionally unique "green street" with Bus Rapid Transit (BRT), shared side path, green infrastructure.	City of Council Bluffs	2022
C Bluffs Wish list	Develop a rec-plex with indoor aquatic center.	City of Council Bluffs	2025





C Bluffs Wish list	Create twelve miles of new trails and 113 acres of greenway.	City of Council Bluffs	2025
C Bluffs Wish list	Renovate Fairmont Park.	City of Council Bluffs	2025
C Bluffs Wish list	Develop an aquatic center for family water play.	City of Council Bluffs	2030
C Bluffs Wish list	Develop nine new neighbor- hood parks in underserved or new development areas.	City of Council Bluffs	2030
C Bluffs Wish list	Enhance Lake Manawa North Shore.	City of Council Bluffs	2030
C Bluffs Wish list	Develop a nature center at Big Lake Park and Vincent Pre- serve.	City of Council Bluffs	2035

Subsection 3: Sample of Projects

In the agreement with the Department of Transportation, the Lincoln Highway Heritage Byway was to identify 14 projects that would be implemented upon the completion of the Corridor Management Plan. The following sections will be used in the implementation of the Corridor Management Plan. Included are six state-wide projects and eight city-specific projects.

Greening the Lincoln

"Greening the Lincoln" will be a program developed by Prairie Rivers of Iowa to assist businesses along the Byway to be more sustainable and energy efficient. Many larger communities already have programs in place and some communities in the Iowa Main Street program are utilizing their "green" pilot program. However, a vast majority of the towns along the Lincoln Highway do not have these options or resources. After a business would join the "Greening the Lincoln" program, the Lincoln Highway Heritage Byway would assist the business in entering their energy data into a computer program, develop an energy reduction or re-use program geared toward the individual business, and help track the success of the program. The city of Jefferson has been identified as a good size community to pilot the program. This is identified as a Level 1, 2017 start date, state project.

Electric cars and the Lincoln Highway

Also identified as a Level 1, 2017 start date, state project was the idea of electric cars and the Lincoln Highway.

About the same time the Byway was researching the possibility of this project and the feasibility of it, the State of lowa was doing the same research. The State report may be viewed at http://www.iowaeconomicdevelopment. com/userdocs/documents/ieda/AdvancinglowasElectric-VehicleMarketReport.pdf. The Byway's findings mirror that state's findings. Iowa does not have an abundance of electric charging stations and appears to be significantly behind other states. Stations are clustered in larger communities, usually along the Mississippi River (Quad Cities) on the east side of the state and along the Missouri River (Council Bluffs/Omaha) on the west side of the state. The electric car driver is not able to drive across the state on one charge. The Lincoln Highway Heritage Byway would make a great east/west electric highway with more for the traveler to experience than of I-80 as the state report suggests. The Lincoln Highway also has several old gas stations that could be restored and retrofitted as charging stations. This could spur community revitalization efforts, lead to more tourism, and be an amenity for visitors and residents. Following is our research on the idea.

Background

Currently, Iowa is lacking in terms of electric vehicle programs and charging access throughout the state, when compared to more pro-active states throughout our country. There are many states that presently offer incentivized programs for the advancement of electric vehicles, including the implementation of charging station infrastructures.

lowa is one of 13 states to not offer any current programs

in favor of electric vehicles. The other 37 states and the District of Columbia offer state and utility or local electric vehicle incentives. Some states, like California and Washington, offer dozens of programs and incentives to their residents. The majority of thirty-seven states offer at least a handful of jump-start programs including, free parking, HOV lane exemption, rebate programs, manufacturers sales tax exclusion, incentives, insurance discounts, rate reductions, tax credits, reduced fees, emission inspection exemptions, equipment financing, and loans.

Charging Infrastructure

One of the biggest problems with electric vehicles in the state of lowa, is the lack of public access to charging stations, especially along the Lincoln Highway. Implementing new charging infrastructure throughout the Lincoln Highway will not only increase consumer flexibility and minimalize range anxiety while traveling, but boost local business and attraction among charging locations.

Charging equipment for electric vehicles (PHEVS or EVs) is described as the rate of which batteries are being charged, per length of time. There are three different levels of charging currently offered, ranging anywhere from 15 minutes to 20 hours per charge. These different levels are classified at AC Level 1, AC Level 2, and DC Fast Charging. AC Level 2 and DC fast charging will most often be used for public charging use. AC Level 1 and 2 are best used when EV owners are concentrated in one area for a long period of time, areas where there are shopping malls, airports, hotels, offices, and parking garages, for example.

AC Level 1 produces about 2-5 miles per hour of charging with 120V available, and requires a J1772 charge port. This level of charging requires the longest amount of wait time, demanding eight hours to produce 40 miles of electrical driving range. Most frequently, level 1 charging is found in homes of electric vehicle owners or available at work offices, where is it convenient to charge overnight or during a full day of work.

AC Level 2 is the second type of charging and generates anywhere from 10-20 miles of range for every hour of charge, demanding a J1772 charging port. Level2 equipment commonly offers a 240V. Level 2 charging is also popular for home and business use, allowing for a shorter time commitment per charge, along with a higher driving range.

DC (direct current) fast charging offers three types of quick charging systems, based upon charging port types. This charging level option allows for 50-70 miles for every 20 minutes of charging. Charging ports include J1772, CHAdeMO, and the Tesla combo. J1772 is used by Chevy and BMW, CHAdeMO by Nissan, Mitsubishi, Toyota, and

Fuji, and the Tesla supercharge restricted to only Tesla users.

Adapters are available for all electric vehicles, allowing users to plug-in to any level station. (U.S. Department of Energy)

Workplace charging, fleet charging, zoning, codes, and ordinances are all things to keep in mind as well. There are all regulatory tools to organize electric vehicle implementation and equipment usage. Parking regulations, along with permits are usually enforced by regulators either within the public, like officers, or by private monitoring. Parking ordinances are essential, especially when parking for longer periods of time. A system of allocating charging spot to only EV owners is essential and can be implemented with signs and online cellular phone applications.

More information on code requirements for electric vehicles is available in the Draft Handbook 44 Device Code Requirements and the NIST Handbook 130 Method of Sale for Electrical Energy.

Current Charging Stations

As mapped by the Department of Energy, there are currently 75 electric stations and 147 charging outlets, throughout the entire state of Iowa. Along the Lincoln Highway specifically, stations are very seldom. There are stations placed in Jefferson, Boone, Ames and DeWitt, and six in Cedar Rapids. Public stations in Pottawattamie, Harrison, Crawford, Carroll, Greene, Marshall, Tama, Benton, Cedar, and Clinton are non-existent, making long-distance traveling for electric vehicle users unpractical.

All current charging stations or outlets located along the Lincoln Highway are either Level 1 or Level 2. There are eight Tesla DC Fast charging stations located in Council Bluffs; however these are restricted to Tesla users only. All other stations, excluding dealership stations, are open daily, 24 hours a day. Dealership stations may not be open to the public, but allowable to their customers when calling ahead of time and are open during regular business hours.

The majority of stations are operated by cash, credit, or checks, like any other gas station procedure. Other companies and organizations, like Tesla, offer free charging as an incentive to customers to use their products. Along the Lincoln Highway, using a system similar to the ones offered at gas stations are the most logical economically.

Proposed Charging Stations along Lincoln Highway

To utilize the ability for electric vehicles to travel along the Lincoln Highway throughout the state of Iowa, plac-

ing charging stations in counties where stations are currently obsolete will allow users to travel without running out of a charge and reduce range anxiety. Placing one station in Pottawattamie, Crawford, Tama, Cedar, and Clinton will al-



Rendering of an electric charging station

low electric vehicle owners the ability to travel across the state of lowa with confidence. The appropriate charging stations would be Level 2 and DC Fast Charging stations.

Working with these communities to place charging stations in optimal areas will depend on the location and desired areas of attraction. Commonly, residents across the state of lowa are looking to see historical buildings and land restored and preserved. This is a perfect area to implement new charging stations, allowing visitors to stop along multiple historical spots, during an hour-long charge.

Finance and Implementation

There are several different charging station options ranging from \$1000-\$10,000. Commercial charging stations would be the best option for the Lincoln Highway to adopt due to the practicality and pricing. For example, Charge-Point, a company selling Level 2 and DC Fast Charging options are optimal, equipped with two charging ports on each station with the ability to easily incorporate the Lincoln Highway logo. ChargePoint Level 2 charges at a rate of 25RPH (mile range per hour) and their DC Fast Charge allows for the option of either a 100RPH or 200RPH. These charging capabilities are accessible by all electric vehicle users.

Incentives and Programs

Incentives for electric vehicles are offset by state and federal tax credits. To qualify, the vehicle needs to occupy a capacity of 4kWh at minimum, and have to ability to recharge. The standard federal tax credit is \$2,500, adding \$417 for vehicles with batteries, and on top of that, an additional \$417 for every kWh, up to the amount of \$7,500 total. There are a few additional specialized federal programs and incentives to cover the costs of electric vehicle adoption as well.

Unfortunately, the state of lowa currently does not offer electric vehicle incentives, due to the high cost of implementation. There are a few other programs that offer financial support to small business working to jump-start electric vehicle programs. Incentives are available through tax credits, refunds by state, the state's refund-

able research credit, or local property taxes, and through the Iowa Economic Development Authority. The Alternative Fuel Vehicle organization provides grants to organizations that are interested in conducting research in electric car conversion.

The High Quality Jobs Program also offers a tax credit to electric vehicle projects to businesses, within the state, through the Iowa Economic Development Authority. This program offers incentives in the form of tax credits distributed over five years, a refund within state revenue or services, refundable research credits, or property tax exemptions qualifying up to the full amount.

Among a few of the state level programs, there are several federal incentives. The Federal Transit Administration with the U.S. Department of Transportation has a Low and Zero Emission Vehicle Research, Demonstration, and Deployment Funding incentive to a few listed providers, including non-profit organizations for the use of research, demonstration, and projects involving low or zero emission transportation. Requirements are mandated for vehicle use to be used for public transportation and show that the vehicle is being used to reduce emissions. The DOT covers up to 80 percent of the vehicle costs.

The U.S. Internal Revenue Service also offers a tax credit through the Alternative Fuel Infrastructure Tax Credit, which provides a tax credit of up to \$30,000 for qualified fueling equipment. The credit is available for each charging site individually. Qualified unused credits may be transferred to general tax credits, and held back for one year, and then carried for 20 years following.

Another program that could be implemented within different communities of lowa, where prospective charging stations would be located, could be a program devoted to reducing air pollution within their county. The following program would then offer a loan to finance the charging stations. The U.S. Department of Energy's Loan Guarantee Program provides Improved Energy Technology Loans to projects devoted to reducing air pollution and greenhouse gases, covering up to 100 percent of the project costs.

Partnering

The DOT has pledged by public law, 114-94, to establish electric vehicle charging stations, along with fueling corridors along highways throughout the nation by December of 2016. The Lincoln Highway could work alongside the DOT to implement charging stations along the Byway throughout the state of Iowa.

Clean Ports USA is a program that works to reduce emissions and adopt cleaner fuels by offering incentives to organizations and entities to overcome the adoption of clean technologies. The U.S. Environmental Protection

Agency has a program that offers strategies through their National Clean Diesel Campaign through Clean Ports USA.

The U.S. Department of Energy offers several programs to assist in the process of adapting electric vehicles programs. Specifically, their State Energy Program (SEP) provides funding to implementation of designing and developing clean energy programs. Funding is also available through their Energy Efficiency and Renewable Energy program geared towards special projects.

In California, Farmer's Insurance offers a discount to electric vehicle owners. Speaking with Farmer's Insurance about reduced pricing for insurance coverage for electric vehicle charging stations in Iowa may be a good starting point. Local outreach may also be important in starting a charging station program along the Lincoln Highway. Because charging stations allow for promotion to be shown on the screen of the actual station, large donors could be awarded with ads along the screen of the station throughout Byway.

Hospitality Program

Why a Hospitality Program and What Is It?

Byway leaders are the official host for the Byway, but since they cannot be everywhere and at all times an ambassador team of front-line employees should be created. The front-line people help create the first impression of the Byway. The ambassador program should be an organized system of identifying, equipping and rewarding front-line employees who sell the Byway to travelers. There should be one leader who will organize and groom the program. By having one central contact person, accessible by address, phone, email, a business will know who to contact should they want to be included, need materials or training or have news to share with other ambassadors, such as new/expanded services or location.

These ambassadors are the front-line employees and volunteers of places where your traveler goes, such as gas station clerks, hotel front desk staff, restaurant waitresses, attraction employees, and shop clerks. They should be given the necessary knowledge to be effective ambassadors through a familiarization tour of local businesses and attractions, a fact sheet of the history of the area or frequently asked traveler questions, and be taught how to give directions (with the map upside down).

The Ambassadors should be trained in customer service and how to handle complaints. As front-line people often have high turnover, this training should be on-going.

Printed materials of suggested restaurants (including addresses, hours, and menu basics), things to do (attractions, events, interesting stops), and lodging (including

addresses, phone numbers, websites) should be available for them to share with travelers. A map that is easy to understand should be created with street names and important landmarks identified.

The Byway program or community should reward the ambassadors through recognition in the local media, offer "Ambassador Specials" to gain familiarity with fellow attractions and businesses, or offer exclusive "Ambassador Events." Ambassadors should be awarded for exceptional customer/traveler service. Remember to thank the ambassadors for their invaluable expertise in customer service. They should feel valued and appreciated for their efforts to enhance the traveler's experiences.

Travel Iowa, Eastern/Central/Western Tourism Regions and the Iowa State University's Extension Service collaborated through a Hospitality/Customer Service Training Special Project and gave training sessions for community leaders, business owners, attractions and tourism professionals in 2016. The trainings were two hours in length and included speakers from ISU's Extension and Outreach Community Economic Development Division. Through a pre-workshop questionnaire, they were able to facilitate a customized session for the community. Each Community paid \$150 to host the meeting and organized the event and registration.

The Lincoln Highway Heritage Byway will continue this type of training and bring it to the front-line workers in the service industry- gas stations, fast food, hotel/motels, etc. as well as businesses decision makers along the Byway.

Historic Civil Engineering Landmark Award

The Lincoln Highway Heritage Byway will apply for a Historic Civil Engineer Landmark Award through the American Society of Civil Engineers in 2017. This distinction is awarded to sites that have demonstrated engineering accomplishments. As the first improved transcontinental road, the Lincoln Highway was first nothing more than dirt toads, wagon trails, and some existing roads. Through the development of the Lincoln Highway and the "Seedling Mile," much research and refinement of road building was done for the road by the lowa State University Engineering Department. It was from these early roads, that the road system we know today with interstates, overpasses, underpasses, bridges and other road building designs and infrastructure was developed.

The application is quite extensive and it will take at least a year for the American Society of Civil Engineers to review once the state chapter submits it. The Lincoln Highway Heritage Byway has the support from the officer of the state chapter to pursue this application. This is a Level 1, 2017 start date, state project.

Oral Histories

The Lincoln Highway Heritage Byway and the University of Iowa Outreach Department will work together to develop an Oral History project. The stories of people along the Byway will be recorded and housed at the University of Iowa Library. This may be a two-pronged endeavor with one part of the project using existing recordings exposed to the Byway during the CMP public input meetings. These (often cassette recordings) would be converted into modern technology to share electronically with the public. The other portion would be to interview residents as they tell their stories; and those recordings will be shared with public as well. This is a Level 1, 2017 start date, state project.

Geocaching

A popular activity to do outdoors is geocaching. The Lincoln Highway will pilot this program in one county, and if successful will replicate it in other counties as well. The premise of geocaching is to hide, in a fairly visible location, some kind of trinket. People searching for the trinket would use latitude and longitude coordinates to find the trinket and then sign their name with date of discovery. They may also have a book that could be stamped (stamp also in the hidden location), that they would turn in after finding all objects within the county and receive some kind or prize or award.

This would help promote the natural and recreational areas within the county. Some county parks already offer geocaching on some level. The Lincoln Highway Heritage Byway contacted the 13 county conservation offices to see if geocaching was allowed in their parks and the results are listed in the table below. This is a Level 1, 2017 start date, state project.



Hannen Lake

County	Active Program	Allow Caching	Active Groups	Comments
Clinton	No	Yes	Yes	Teach outdoor classroom classes
Cedar				Cannot get response
Linn	Yes	Yes	Yes	Very active, https://lin- nparkschal- lenge.org/
Benton	No	Yes	Some	
Tama	No	Yes	Some	
Marshall	No	Yes	Some	
Story	Yes	Yes	Yes	
Boone	No	Yes	Yes	
Greene	No	Yes	Some	Most groups from out- side of area
Carroll	No	Yes	Some	
Crawford	No	Yes	Some	
Harrison	No	Yes	Some	
Pottawat- tamie	Yes	Yes	Yes	Teach class- es, loan equipment

County Plans

These are all Level 1, start date of 2017, in the respective county list of projects.

Belle Plaine-Preston's Garage

George Preston operated a garage in Belle Plaine that is covered with auto-related stickers. He had many stories to tell about life along the Lincoln Highway and was often a guest on "The Tonight Show" with Johnny Carson. His daughter, Mary Helen Preston, is moving back to Belle Plaine from Kansas and wishes to restore the garage to its former glory when her father was alive. She is currently undertaking renovation of the house and then will proceed with restoration of the garage and small tour-

ist cabin in the backyard. The Lincoln Highway Heritage Byway met Mary Helen at our community input meeting and discussed her timeline and plans for the property. An instructor at Kirkwood Community College, which has a satellite office in Belle Plaine, is interested in any "handson" restoration/preservation projects the Byway will be working on. This will be a collaborative project between the Preston family, Kirkwood Community College, and the Lincoln Highway Heritage Byway.

Tama- Iconic E 5th St Bridge

The bridge on E. 5th St. in Tama has long been a favorite spot for tourists to stop and take photos. The side concrete panels spell out "Lincoln Highway." The bridge was built in 1915 and is a one-of-a-kind bridge in the entire United States.



Tama's E. 5th St. Bridge

The nearby Lincoln Highway Bridge Park has an engraved plaque that tells about the history of the bridge. The city of Tama hosts a Lincoln Highway Bridge Festival every year with the kick-off activities in this park.

During an inspection of the bridge by city officials, it was discovered that repairs should be made to the bridge to ensure the safety of all that travel over it. The life expectancy of the bridge with some temporary patches made to the underside should be 2024. Initial verbal quotes were for \$15,000 for the underside repairs and \$25,000 for the topside. The City of Tama took core samples and according to the Tama city clerk (Judy Welch) "cores samples were taken from the bridge testing for chloride levels and the testing failed. This means the levels were higher than acceptable and would cause corrosion in any steel in the bridge." The City should have an engineer's report by November, 2016 and will decide at that time as to how to proceed.

The city does want to repair this bridge and the Lincoln Highway Heritage Byway will work with them to locate funds and support for this project

Ogden- Footprint Interpretive Panel

When the city of Ogden paved their section of the Lincoln Highway (Walnut St- their main street) in the summer of 1929, a person walked across the new fluid mix and left his shoe imprints in the concrete. The footprints were filled in with other aggregate as a way for other pedestrians and cars to avoid the footprint "pothole," but the prints were still visible to the eye. As the road was repaved over the years, projects stopped just short of the footprints.

As time passed and more vehicles wore the prints down, it was feared they would disappear. In the summer of 2016, the more visible prints were cut out of the roadway and the slab saved to be installed in a park within Ogden. The city has the slab safely stored until needed. The City of Ogden would like an interpretive panel installed beside the footprints to tell the story. One version is that the person was heading to a saloon. Another version which has surfaced is an older gentleman, when in his youth, accidently walked across and never confessed to the act.

Grand Junction- Interpretive Panel

The Greene County LHA applied for, and received funding, to do interpretive panels. They will follow the Byway interpretive design that was created by Schmeekle Reserve in the Conservation Innovation Grant (CIG) project. A sign was installed through that program in the Lions Club Tree Park to the east of Grand Junction. Two new signs will be created to tell the story of the connection between the railroad (which is within feet of the park) and the Lincoln Highway.

Jefferson- Interpretive Panel

The Greene County LHA will also install an interpretive panel in Jefferson at the restored Deep Rock gas station with information about early travel and gas stations. This will use the same Byway interpretive design developed by Schmeekle Reserve.

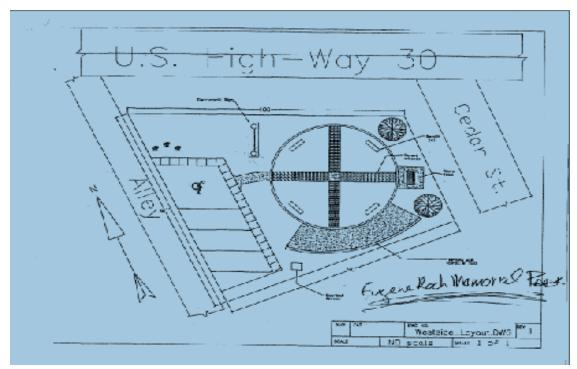
Scranton-Interpretive Panel

The Greene County LHA will install an interpretive panel in Scranton near the water tower, built in 1897. It is the oldest working water tower in Iowa and the 9th oldest in the United States. There is an interesting story about the water in it freezing in it one winter. To resolve this, a fire was lit underneath. The frame caught on fire and in the process of putting out the fire, several workers fell into the water tower. One brave sole rescued everyone and became the town hero. This panel will also follow the design created by Schmeekle Reserve.

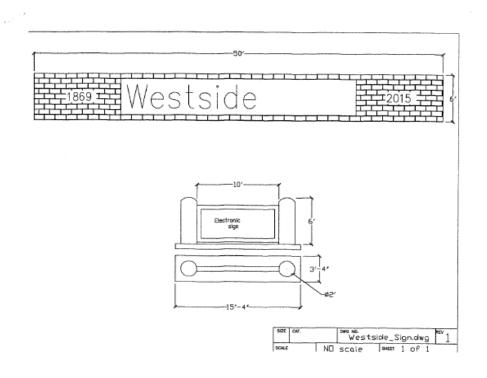
Westside- Eugene Roch Memorial Park

The City of Westside is developing a new park on the south side of the Lincoln Highway in memory of Eugene Roch, a local youth who was a casualty in the Vietnam War. The park committee has approached the Lincoln Highway Heritage Byway to add an interpretive panel using the Schmeekle Reserve design and the Iowa Byway logo. Dirt work and pouring the concrete portion of the memorial took place in late summer 2016 and will continue as funds are secured for each phase. Drawings of the park and side views of the welcome sign can be found on the following page.





Drawings for Eugene Roch Memorial Park





Denison- Entryway along the Lincoln Highway

The City of Denison completed their downtown streets-caping in 2015-2016. The 20/20 Committee and the City would like to continue this same look of native plantings along the entryways to the community, which is the Lincoln Highway. The land is mostly automotive businesses and the entryway stretches for a great length. The City Administrator reports they may tie into the Jens Jensen landscape drawings and his ideas for natural, native plantings. Jensen also designed a streetlight and that design is being considered as well.

The Lincoln Highway Heritage Byway will aid the city in locating funding sources and support them in this plan. The Byway has already connected them to the archives at the University of Michigan to obtain Jens Jensen drawings of the Lincoln Highway landscape designs and streetlight drawing.

Section 8. Marketing

<u>Subsection 1</u>: Why Market the Byway?

Introduction to Marketing the Byway

Marketing and promotional strategies that work with our communities along the Byway will attract more visitors to the Byway while influencing and instilling important historical value in our marketing messages. Our Lincoln Highway Heritage Byway program includes strategies for educating visitors on the first improved transcontinental road, the community they are visiting, and the resources around them. It is important to discuss the preservation of the Lincoln Highway and its aspects so that, in lowa, it will always be a special place for generations to enjoy as time goes on.

Encouraging the awareness, education, and knowledge of the resources and the intrinsic qualities of the Lincoln Highway Heritage Byway is an essential aspect of the marketing and promotions portion of the program. Marketing the Lincoln Highway Heritage Byway has direct results in the economic benefits in the 43 communities and 13 counties the Byway travels through. More travelers translate into more hotel stays, jobs, revenue generated by sales, and hotel taxes. Even existing businesses benefit from new clientele, such as visitors coming into their shops to purchase food and merchandise. In 2015, Iowa's travelers spent an average of \$710 during their time in Iowa. Day-trippers spent an average of \$318. Lodging constituted 31 percent of spending, entertainment 20 percent, food 19 percent, shopping 18 percent, and transportation 13 percent.

The Ideal Lincoln Highway Heritage Byway Visitor

Typically, the type of visitor that is targeted by the Lincoln Highway Heritage Byway is those interested in the historical aspects of the Lincoln. This ideal visitor, a heritage tourism traveler, believes and understands the responsibilities and rewards of travel. Figures from the lowa Economic Development Authority indicate this visitor wants to experience outdoor recreation (68.7 percent), wildlife watching, unique attractions, scenic byways (74.8 percent), food and drink (57.3 percent), local art, performing arts, historic features (69.9 percent), and festivals and events (73.9 percent). These are aspects that the traveler is already seeking, we just need to communicate that we have them.

Once on the byway, the traveler will stay for two or more nights along the byway (49 percent of visitors stay for one to two days on their trips with an average of 3.6 days per trip), allowing them to experience all the amenities and attractions the community and county have to offer. Once returning home, they will tell their friends and family about their wonderful experience through social media and word of mouth.

The Iowa Economic Development Authority defines a traveler as someone who travels fifty miles or more from their home. Most of Iowa travelers are from within the state (39.3 percent). The majority of Iowa trip planners are also female (74.3 percent) with an average age of 54.6 years old. On average, groups travel with a party size of 2.7 people and 77.6 percent of them are adults traveling with no children.

The surrounding states of Minnesota, Wisconsin, Illinois and Missouri combine for 50.5 percent of the other travelers. During the months of June-December, 42 percent of lowans have a trip planned within thirty days of any given date.

Important travel trends, based on research and data from the United States Travel Association, to consider when planning marketing and promotion schedules are:

- Travelers are taking shorter, more frequent trips closer to home. This is a trend that is influenced by the economy and time constraints of modern travelers.
- Travelers are doing less advance planning and making more last-minute bookings related to their travel, again due to the economy and busy schedules. People often are not sure they will have the time or resources to take a trip until the last minute.
- Websites are crucial to travel planning, due in large part to the growing accessibility of the Internet, as well as travelers having less time to plan ahead. People continue to use the Internet to plan and book their trips. Online travel programs have largely replaced

- travel agent services, and many destinations are providing authentic, niche experiences in ways that make them attractive and easy to purchase online.
- Visitors are demanding more authentic and enriching travel experiences - unique destinations and experiences with more exposure to local culture. More and more, travelers want the "local experience" of the places they visit, not the "visitor experience," and as such, they seek out the local fare and culture when thev travel.

<u>Subsection 2</u>: Marketing Thus Far

Involving Communities and Public with Other Outreach

Traveling through 43 communities and 13 counties, the Lincoln proceeds through the middle part of Iowa and may be used as a tool to growing awareness of the importance of the road and its history and bring people in these towns together to share their similarities and differences, not only with visitors but to the residents too. The way the Byway has built this relationship with communities is by holding grassroots meetings for the Corridor Management Plan. Residents were made aware of what the Byway is and what the Byway is planning for the future. This was a way to be transparent to them. It was also a way to educate the public and ourselves on what is important in their community and to the Lincoln Highway Heritage Byway. Through these conversations, we were able to create the Corridor Management Plan and update our marketing brochure. This information will be used as we continue to move forward, including surveying residents and visitors across the state to acquire data on their thoughts of travel, and the Lincoln Highway.

The Lincoln Highway Heritage Byway also created a children's camp for the summer to educate children on the importance of the Lincoln Highway, as well as to educate them on the natural resources along the Lincoln Highway Heritage Byway. From these summer camps, we were able to fit into the educational component of Iowa School curriculum. We were able to work with two elementary schools in Ames and one school in Tama. The school year component was similar to the summer camp, as visits along the Lincoln Highway fit into their areas of study. This helped promote the Byway on a local level and inspired stewardship for the Byway in future generations of residents and visitors.

The Lincoln Highway Heritage Byway is in partnership with many different organizations. One relationship the Byway has built up over the years, and one that we are proud to have such a close relationship with, is the relationship with the Iowa Lincoln Highway Association. Over the years, the Byway has helped them toward achieving their goal of educating the public on the Lincoln Highway. The ways the Byway has helped are:

- Hired and managed interns
- Created a new website and updated information
- Created a PowerPoint to showcase the 2017 National Conference to be held in Denison
 - Creation of conference materials
 - Creation of the 2017 conference logo
- Oversaw their social media
- Created marketing materials such as individual county brochures
- Updated their membership brochure
- Scanned historical postcards
- Facilitated registration of the Buy-Way yard sale
- Submitted facts and pictures for the Central Iowa Tourism Region guide
- Oversaw their quarterly newsletter
- Created interpretive panels in Greene County

Promotional Tools

There are a variety of specific tools and projects that aid marketing and promotional efforts for the Lincoln Highway Heritage Byway. Many tools, like travel guides and brochures, are already developed and distributed by Prairie Rivers of Iowa and our partners each year.

Byway Interpretive Guide(s) and Map(s) and Informa-


tion Displays

As a primary promotional piece, printed materials are a staple for the Byway's general traveler. The ways the Lincoln Highway Heritage Byway fulfills this need is:

- Creation of a calendar of
- Iowa Byways book (In 2015 there were 7,942 books requested state-wide.)
- Creation of an initial trifold Brochure
 - Distributed across the state of lowa at events, rest stops, welcome centers, restaurants, and oth-

er various locations

- The front cover of the 2016 Byway Booklet
- In 2016, this brochure was updated into a 52-page booklet based on the intrinsic qualities from the Corridor Management Plan and included a pull-out
- Contributions are made in our organization's Annual Report about the Lincoln Highway Heritage Byway's major accomplishments.
- Created banners and displays to take to events we par-



ticipate in.

 Worked with other organizations who want to showcase the Lincoln by developing interpretive panels.
 The Byway brand image on these signs will aid in recurring messages across the state of lowa.

Media Outreach

Involving the media is a very cost-effective way to get the word out to the public. It is also a means for conveying strong messages about the historic staple the Lincoln Highway plays in our lives. The Lincoln maintains strong ties with media representatives in various towns and the thirteen counties across the state to help promote the Byway.

Items that have been accomplished:

- Prepared notices of special events. For example, when we held a photo contest with the lowa State Fair.
- Festivals, such as local events and the lowa State Fair
- We welcomed special byway tours to our state such as the 100th year LHA anniversary tour and foreign tours.
 We also participated when RAGBRAI came through Marshalltown on the Lincoln.
- Provided local and regional newspaper stories on the Byway. We participate in the Power of Travel Day at the State Capital and sent out press releases.
- Community meetings were held for this CMP plan and the media was notified to spread the word for the public to participate.
- Completed a grant for Conservation Innovation Grant (CIG). The Byway designed the interpretive panels and when they were installed, the Byway alerted the me-



Screenshot of the Lincoln Highway Heritage Byway Facebook page

- dia and documented the occasion.
- In celebration of the 100th anniversary of the Lincoln Highway formation (2013) the Byway asked for, and received, a proclamation signed by the Governor, to be known as "The Lincoln Highway Heritage Byway Day" on October 31st, 2013.

Other ways we have done outreach is through magazines, television and radio venues.

Byway-specific opportunities include the following:

- Given various radio interviews over the years to promote events along the byway and the byways itself to educate and inform
- Partnered with lowa magazines (Our Iowa and The Iowan) to help write articles about food stops along the Lincoln and about traveling the Lincoln.
- Prairie Rivers of Iowa held a Local Food Cycle event and the route taken was partially along our byway. The last stop was at a historical staple in central Iowa for the Lincoln Highway (Reed-Niland Café.) Through that partnership, we were able to talk about the Lincoln Highway in all of the Local Food Cycle promotions, radio and TV interviews, as well as marketing materials.
- Partnered with another RC&D to help organize and facilitate a regional conference. Using the Lincoln Highway Heritage Byway support at this event, it gave us a platform to share our branding with byway professionals and talk about our organization and byway to a greater audience from across the United States.

Social Media

Social marketing such as Twitter, Facebook, Pinterest, Instagram, travel websites, popular blogging sites, and others have become crucial in how people communicate, learn about places and events, or plan leisure activities or vacations. They learn from family and friends that they trust and even from online reviews from strangers.

The Lincoln Highway Heritage Byway has worked on partnering with travel bloggers, visitors, locations, and other organizations to build relationships to cross promote one another. The Byway's Facebook page has grown to over 842 likes (June 2016) and has interaction through comments, likes, and shares. We also have a Pinterest page to show off the scenic views, art, and history of our highway. It has grown to over 16,649 average engaged users through its lifetime. The Lincoln Highway also participates in our organization, Prairie Rivers of Iowa's Facebook and Twitter, to hit another audience it may not have on its own.

Website

Byway information and scenic photographs have been combined to create a specific website for the Byways of

Iowa on the Iowa Tourism webpage as well as the Lincoln Highway Heritage Byway page on the Prairie Rivers of Iowa website. In the past, the Byway shared a site with the other Iowa Byways on the DOT website. But it has been integrated to be a part of the Iowa Tourism site. This will be a benefit to us as it gives us more potential travelers from Iowa and other states. In 2015, Iowa Tourism's Travel Iowa site had 1,290,057 total visitors.

As stated, the Lincoln Highway Heritage Byway has a page on the Prairie Rivers of Iowa site. Maintaining a blog with various posts, the Byway is able to customize what we want our visitors to see and learn about the Byway and its history. We also link to the main byways site mentioned above and other options. A domain name was bought specifically for our portion of the site for quicker and easier access to the traveler, www.lhheritagebyway.org.

Other

Other initiatives we have taken with the Lincoln Highway include a successful internship program. Prairie Rivers of lowa has had four interns work in this program and also oversaw two interns for the lowa Lincoln Highway Association. Interns have been a vital part to continuing our work as they help us accomplish more and bring a new, younger perspective to the table.

To also help further our efforts, our organization created an online store and a majority of the items for sale were Lincoln Highway memorabilia. These efforts allowed us to raise some funds to continue our outreach efforts.

Pursuing National Scenic Byway Designation

The National Scenic Byways Program provides excellent tools for marketing and promoting byways. The Lincoln Highway Heritage Byway would like to apply to be a National Byway should a call come for new applications. With a national designation, the Lincoln Highway Heritage Byway would be listed in other brochures and maps. Information on the national website includes not only places visitors are encouraged to see, but also travel information messages that are critical to the byway experience. The National Scenic Byways Program also has a comprehensive clearinghouse of guidance for local scenic byway organizations, including marketing and promotions ideas and strategies. A feature of the National Scenic Byways Program website is a section on Marketing Byways, which contains useful information about brand building and other online trainings.

The Iowa Lincoln Highway Heritage Byway met with other Lincoln Highway Byway representatives from the states of Ohio, Indiana, and Nebraska to form the Lincoln Highway National Byway Alliance (LHNBA) in 2015. The Alliance will work with the Illinois Lincoln Highway Coalition (already a

National Scenic Byway) and the Lincoln Highway Heritage Corridor in Pennsylvania as well as any of the other seven states that wish to join forces to promote the entire road. The Alliance will work together now and if another call is made for National Scenic Byway status, they will be in position to make that application.

Subsection 3: Future Marketing Plans

Taking into consideration our market research and our past marketing efforts, our future marketing plans for the Lincoln Highway Heritage Byway include the following.

Printed Materials/Brochures

Printed brochures are still relevant today, especially when there is low cell service and/or access to the internet is unavailable. We will continue to work with our partners to develop and distribute travel guides and brochures to travelers along the Byway.

In addition to our 52-page booklet, we are creating a brochure that highlights camping and recreational opportunities along the Lincoln Highway. Information for this brochure will be compiled by the Byway Coordinator and design and layout will be completed by the Marketing Coordinator.

Future plans also include brochures featuring other interests, such as food and wineries/breweries found along the Byway. This will follow a similar process as the camping brochure with the Byway Coordinator compiling information and design done by the Marketing Department.

Another possible future marketing project includes introducing a passport program to Byway visitors. These projects have proved successful to other byways in the past and we expect Lincoln Byway visitors would find it engaging and entertaining as well.

Website and Blog

The Lincoln Highway Heritage Byway website and blog are ongoing projects. The Byway provides the Prairie Rivers of Iowa Marketing Coordinator with semi-annual updates, as well as on an as needed basis.

We plan to continue blogging at least once a month on the Prairie Rivers of Iowa website. Posts will be about the Byway experience, what there is to see and do along the Byway, event announcements and recaps, along with other miscellaneous posts. We plan to post links to these blog entries on our social media channels as well.

With the Internet being a key travel planning tool, we plan to have downloadable information and maps available, as well as links to special attractions, locations, and

amenities for travelers. This could all culminate in a trip planner feature on our website that includes a brief description of the attraction, days and times of operation, seasonal changes, street addresses, a website link, and contact information. Sample itineraries will also be available for download by travelers.

Social Media

Social media is also an ongoing project. We will continue to do Facebook posts on the Prairie Rivers of Iowa Facebook page for "Motoring Monday," and will continue to have someone (usually the Byway Intern) handle posting on the Lincoln Highway Heritage Byway Facebook page regularly. An active presence on Pinterest will also be maintained.

A future project for social media includes a Facebook photo contest. Users will submit pictures that follow a given prompt or theme. Winners will see their photos used in various promotional materials for the Lincoln Highway Heritage Byway. This contest will be run by the Marketing Coordinator and will likely take place in the months of September and/or October due to the picturesque scenery during that time of year.

Interpretive Panels and Other Promotional Items

Plans are already in place to install more interpretive panels along the Byway. We expect this to continue in different places along the byway in the future.

We plan to promote the Lincoln Highway National Byway Association in various promotional materials, particularly in conjunction with the national conference being held in Denison in June 2017.

Media interviews and press releases will continue to be important tools in our arsenal for promoting events and accomplishments to local and national media outlets.

Future Events

Annual events include:

- Iowa State Fair
- The Iowa Tourism Conference

A presentation on this Corridor Management Plan is scheduled for the National Lincoln Highway Association conference in June 2017.

We would like to continue having a regular presence at trade shows and special interest events, such as H.O.G. rallies and other motorcycle rides and automotive tours.

<u>Subsection 4</u>: Lincoln Highway Heritage Byway Social Media Policy/Technology Policy

To ensure that all employees protect themselves and the RC&D from improper use of social media and technology, a policy has been written and adopted by the Prairie Rivers of Iowa board. This can be found in Appendix O.

Section 9. Funding Opportunities

The Lincoln Highway Heritage Byway will need to find funds from outside sources to aid in the project delivery and program development. Currently, the Department of Transportation is the main funder of the program, but grants and other sources will be required help carry out projects.

Past Grants/Funding

Past grants has included one from Alliant Energy for the "Greening the Lincoln" program which is being piloted in Jefferson and then be replicated across the state. We are helping small businesses become more sustainable through small projects and work towards larger projects to conserve our natural resources.

Another grant was received from Iowa Tourism to create a 52-page brochure showcasing the 6 intrinsic qualities (Archaeological, Cultural, Historic, Natural, Recreational, and Scenic) in all 13 counties.

Future Grants/Funding

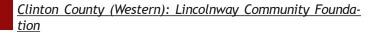
The Lincoln Highway Heritage will seek out funding opportunities to aid in projects along the route and the communities it ties together. A good source will be the local Community Foundations which are organized by county, except in Clinton County which has a separate foundation for the city of Clinton and another one for the rest of the County. Care should be taken to check the due dates and review instructions for each grant as application is made as changes due occur from year-to-year.

Community Foundations in Lincoln Highway Counties:

Clinton County (Eastern): River Bluff Community Foundation

Several grant opportunities, but some located outside of the Lincoln Highway Heritage Byway Corridor. Those the Byway could qualify for are the Q2030 grants (smaller, general purpose) and the Amy Helpenstell Foundation Grant.

http://www.cfgrb.org



Community Grant Application due in March and September.

http://www.iowacommunityfoundations.org/lincoln-way-community-grant-information.aspx

Cedar County: Community Foundation of Cedar County

Grant Application is due February.

http://www.iowacommunityfoundations.org/community-foundation-of-cedar-county-grant-information.aspx

<u>Linn County: Greater Cedar Rapids Community Foundation</u>

- Program Grant Fund: due Feb15, July 16, Oct 15 (supports new or ongoing programs \$5000-50,000)
- Capacity Grant Fund: due Feb 15, July 16, Oct 15 (supports org development \$2000-\$15,000)
- Linn County Endowment Applications due June 15 and Oct 15
- Corporate and Advised Funds Applications due Feb 15, July 16, Oct 15
- Education Grant Program Applications due Sept 7 http://www.gcrcf.org/page22834.cfm

Benton County: Benton County Community Foundation

Application deadline March 15

Grants awarded in Arts and Culture, Community Betterment, Education, Environment, Health, Historical Preservation, and Human Services (under \$10,000) http://www.cfneia.org/affiliates/BentonCounty/grants

Tama County: Tama County Community Foundation

Application deadline March

Grants awarded in Arts and Culture, Community Betterment, Education, Environment and Protection, Health, Historical Preservation, and Human Services http://www.cfneia.org/affiliates/TamaCounty/grants

Marshall County: Application deadline January

Grants awarded in Arts and Culture, Community Development, Education, Environmental Education and Protection, Health, Historical Preservation, and Human Services

http://www.cfneia.org/affiliates/MarshallCounty/grants

Story County: Story County Community Foundation

Major Grant (up to \$20,000) Intent to Apply August 1 and Full Application due September 30 <a href="http://www.

- storycountyfoundation.org/MajorGrants.html
- Community Grant Application (\$6000) September 30 <u>http://www.storycountyfoundation.org/CommunityGrants.html</u>

<u>Boone County (Boone County all): Boone County Community Endowment Fund</u>

Grant Application due February

http://www.iowacommunityfoundations.org/boone-county-endowment-fund-grant-information.aspx

Greene County: Greene County Community Foundation

Grant due February forgreenecounty.org

Carroll County: Community Foundation of Carroll County

Grant Application due September

http://www.communityfoundationcarrollcounty.org/grant-process.html

<u>Crawford County: Crawford County Community Foundation</u>

Grant Applications due February

http://www.iowacommunityfoundations.org/craw-ford-county-community--foundation-grant-information.aspx

<u>Harrison County: Harrison County Community Foundation</u>

Grant Applications due February

http://www.iowacommunityfoundations.org/harrison-county-community-foundation-grant-information.aspx

<u>Pottawattamie County: Pottawattamie County Community Foundation</u>

- Community Grants (up to \$2500) due March and September http://www.ourpccf.org/grants/community-grants-1
- Neighborhood Strengthening Grants (must be neighborhood based) (up to \$5000) due April-Nov http://www.ourpccf.org/grants/neighborhood-strengthening-grants

Other Sources of Funding

There are many other private and public sources of funding. One of them is the REAP (Resource Enhancement and Protection) grant are available to nonprofits, cities, and counties to protect and enhance natural and cultural resources. In Iowa, the Department of Natural Resourc-

es manages the grant process. The Iowa legislature has funded REAP for 25 years and the dollars allocated go to Conservation Education, DNR administration, Roadside Vegetation, Historical Resources, Public Lan Management, City Parks and open Space, Soil and Water Enhancement, County Conservation, State Open Space.

Many large corporations have grant programs. The key is to find a grant that fits your project, follow the application instructions, and submit the application prior to the deadline. If there are questions about the process, most grant programs have grant application trainings or are willing to answer any questions.

Calendar of Funding Opportunities for Lincoln Highway

Heritage Byway

January

<u>February</u>

<u>March</u>

April

<u>May</u>

State Historical Society: Historical Resource Development Program Grant/REAP

http://www.iowahistory.org/about/grants/hrdp/index.
html

http://www.iowadnr.gov/Environment/REAP/REAPFundingatWork/HistoricalResources.aspx

May - Silos and Smokestacks Deadline

May 2 - Robert Wood Johnson Foundation Brief Proposal for Roadmaps to Health

May 15 - REAP Conservation Education Program

http://www.iowadnr.gov/Environment/REAP/REAPFundingatWork/ConservationEducation.aspx

<u>June</u>

June 1 - REAP Roadside Vegetation

http://www.iowadnr.gov/Environment/REAP/REAPFundingatWork/RoadsideVegetation.aspx

<u>July</u>

July 1 - Iowa State Recreational Trails Program http://www.iowadot.gov/systems_planning/fedstate_rectrails.htm

July 25 - Robert Wood Johnson Foundation Full Proposals for Roadmaps to Health due

August

August 1 - Story County Community Foundation Major Grant - Intent to Apply

http://www.storycountyfoundation.org/MajorGrants.html

August 15 - REAP City Parks and Open Spaces (available only to cities)

http://www.iowadnr.gov/Environment/REAP/REAPFundingatWork/CityParksOpenSpaces.aspx

August 15 - REAP County Conservation (available only to counties)

http://www.iowadnr.gov/Environment/REAP/REAPFundingatWork/CountyConservation.aspx

August 15 - REAP Open Spaces Protection

http://www.iowadnr.gov/Environment/REAP/REAPFundingatWork/OpenSpacesProtection.aspx

September

September 30 - Story County Community Foundation Major Grant - Full Application

http://www.storycountyfoundation.org/MajorGrants.
html

September 30 - Story County Community Foundation Community Grant Application

http://www.storycountyfoundation.org/CommunityGrants.html

October

October 1 - IDOT Transportation Enhancement Grants http://www.iowadot.gov/systems_planning/trans_enhance.htm

October 1 - Iowa Federal Recreational Trails Program http://www.iowadot.gov/systems_planning/fedstate_rectrails.htm



October 1 - Iowa Safe Routes to School Program http://www.iowadot.gov/saferoutes/

October 1 - Iowa's Clean Air Attainment Program http://www.iowadot.gov/systems_planning/icaap.htm

November

November 1 - REAP Conservation Education program Fall Deadline

<u>December</u>

Volunteer Iowa AmeriCorps VISTA Concept Papers due (or January)

http://www.volunteeriowa.org/americorps/ac-vista.aspx

Other Ideas

http://www.rurdev.usda.gov/RD_Grants.html

http://www.iowawestfoundation.org/

Main Street Iowa Challenge Grants (because of funding cuts, no funding cycles in near future)

Other Sources of Funding

University of Iowa/Office of Engagement

The University of Iowa's Office of Engagement partnered with the Prairie Rivers of Iowa/Lincoln Highway Heritage Byway and a non-profit class under Dr. Jill Smith to create a list of possible grants with which the Byway could apply.

Name of Community Foundation	Boone County Community Endowment
Website	http://www.iowacommunity- foundations.org/boone-coun- ty-endowment-fund-grant-in- formation.aspx
Types of Grants Offered	Arts and culture, community affairs & development, education, environmental protection, health, historic preservation and human services
Grant Due Dates	2017 application will likely be early February 2017

Name of Community Foundation	Madrid Community Endowment Fund
Website	http://www.iowacom- munityfoundations.org/ madrid-community-endow- ment-fund-grant-information. aspx
Types of Grants Offered	Arts and culture, health and fitness, youth activities, education, human services, community betterment, historic preservation, etc. Limited to the 50156 zipcode
Grant Due Dates	Annually on April 30th

Name of Community Foundation	Community Foundation of Marshall County
Website	http://cfmarshallco.org
Types of Grants Offered	Arts and culture, community development, education, environmental protection, health, historic preservation, human services- emphasis on meeting "critical needs"
Grant Due Dates	January 15



Name of Community Foundation	Story County Community Foundation
Website	http://www.storycountyfoun- dation.org/
Types of Grants Offered	Major Grant (up to \$25,000), Community Grant (up to \$6,000), Capacity Building Grant (up to \$2,500) • Address community needs in the areas of art/culture/humanities, education, health, human services, environment of community/public/society benefit • Strengthen the nonprofit sector by supporting nonprofit organizations, promoting philanthrophy, and encouraging civic involvement. • Encourage residents of Story County communities to be inclusive, welcoming, and understanding of diverse cultures. • Support strong, stable families and provide solid beginnings for children and youth. • Serve as a catalyst in collaborative efforts for the betterment of communities in Story County. • Serve as seed money for a new program or project. • Address other identified community needs with identified solutions.
Grant Due Dates	Major Grant- July 31, Com- munity Grant-September 30, Capacity Building- August 31

Name of Grant Resource (e.g. government agency, private foundation, corporate foun- dation, etc.)	Aegon Transamerica Founda- tion, corporate foundation
Website	https://www.transamerica. com/individual/about-us/ who-we-are/aegon-transa- merica-foundation/
Types of Grants Offered	Arts & Culture: Programs that foster creativity in the areas of music and the performing arts, including venues for artistic expression.
	Civic & Community: Programs that strive to promote community development, encourage civic leadership, and enhance work and business opportunities.
	Education & Literacy: Programs with a mission to provide knowledge and to expand individuals' capabili- ties, especially in the areas of financial literacy.
	Health & Welfare: Programs committed to improving the condition of the human body through nutrition, housing for the homeless, disease prevention and more.
	United Way: In addition to leading an annual campaign, employees' contributions are matched by at least 50%.
Grant Due Dates	Applications accepted on a rolling basis



Name of Grant Resource (e.g. government agency, private foundation, corporate foun- dation, etc.)	Rockwell Collins Community Partnership, corporate foun- dation
Website	https://www.rockwellcollins. com/Our_Company/Corpo- rate_Responsibility/Communi- ty_Overview/Charitable_Giv- ing.aspx
Types of Grants Offered	 Education with an emphasis on math, science and engineering. Culture and the arts, with an emphasis on youth educational programs.
Grant Due Dates	Applications accepted on a rolling basis

Name of Grant Resource (e.g. government agency, private foundation, corporate foun- dation, etc.)	Martha Ellen Tye Foundation, private foundation
Website	http://marthaellentyefounda- tion.org/grantMaking.php
Types of Grants Offered	The Martha Ellen Tye Foundation, in collaboration with Marshalltown leaders and organizations, will focus its resources to attract, develop, and retain people who will help build and sustain an innovative, civic-minded, healthy and caring community.
Grant Due Dates	March 1, June 1, September, and December 1

	1
Name of Grant Resource (e.g. government agency, private foundation, corporate foun- dation, etc.) Website	Alliant Energy Charitable Foundation, corporate foundation dation http://www.alliantenergy.
,,,,,,,,,,,,,,,,,,,,,,,,,,,,,,,,,,,,,,,	com/CommunityInvolve- ment/CharitableFounda- tion/Programs/Communi- tyGrants/030180
Types of Grants Offered	Helping Families: The Helping Families category covers programs that offer families tools for meeting their basic needs, such as food and housing support, as well as parenting skills classes and similar programs. Education: The Education category will concentrate on various areas: job training, mentoring, public library support, financial literacy and STEM (science, technology, engineering and math.) Education, which align with our business and help develop the Alliant Energy employees of tomorrow. Environment: We help protect the environment by supporting organizations that seek to educate, inform, and advance environmental issues that have the potential to impact our communities.
Grant Due Dates	September 1

Name of Grant Resource (e.g. government agency, private foundation, corporate foun- dation, etc.)	DuPont Pioneer Community Giving, corporate foundation
Website	http://www.pioneer.com/ home/site/about/business/ pioneer-giving/communi- ty-giving
Types of Grants Offered	PreK to 12 educations (e.g. support of literacy programs, science fairs, supplies for science classrooms, teaching gardens and greenhouses, support of local FFA and 4-H programs) Food Security (e.g., support of school to home backpack meal programs, food banks, rural meal delivery, congregate meal programs, meals on wheels programs, community gardens) Community betterment (e.g. programs and projects that create sustainable infrastructure to benefit communities in which our employees and customers live and work
Grant Due Dates	Applications accepted on a rolling basis-contact local Pioneer rep for details/

Name of Grant Resource (e.g. government agency, private foundation, corporate foun- dation, etc.)	John Deere Foundation, corporate foundation
Website	http://www.deere/com/ en_US/corporate/our_com- pany/citizenship/philanthro- py_community_enrichment/ working_with_us/working_ with_us/page?
Types of Grants Offered	John Deere Foundation Grants- Support for initiatives that create lasting impacts for communities and constituencies served by the requesting organization. Community Relations Contributions. Monetary donations, John Deere branded merchandise, and local sponsorships that improve the quality of life in communities where John Deere has a major presence.
Grant Due Dates	Application accepted on a rolling basis; on-line application





Name of Grant Resource (e.g. government agency, private foundation, corporate foun- dation, etc.)	Principal Financial Group Foundation, corporate foun- dation
Website	https://www.principal.com/ about-us/corporate-citizen- ship/community-involvement/ giving-back
Types of Grants Offered	Community Grants The Principal® and the Principal Financial Group Foundation, Inc., have embraced corporate responsibility by awarding more than \$100 million to nonprofit organizations that are making a difference in the communities where our employees work and live. Art and Culture Our contributions in arts and culture focus on promoting the arts as a key component of viable communities. Special consideration is given to programs that celebrate cultural diversity and make the arts more accessible to all audiences. Civic, Community, and Environment Organization and programs funded through this focus area include quality-of-life attractions, civic betterment programs that promote the vitality of communities, and organizations that work to protect and enhance the environment
Grant Due Dates	May

Appendix A: List of Planners, Administrators, & Engineers

Table 1: Regional and Area Planning Organizations Table 2: County Engineers

County	City	First Name	Last Name	Organization
Linn	Cedar Rapids	Jennifer	Pratt	
Johnson	lowa City	Kent	Ralson	Metropoli- tan Planner
Story (City of Ames)	Ames	John	Joiner	Ames Area Metropoli- tan Planner
	Sioux City	Michelle	Bostinelos	
	Omaha	Gregg	Youell	Metropol- itan Area Planning
Clinton	Dubuque	Kelly	Deutmeyer	East Central Metropoli- tan Office
Cedar, Linn, Benton	Cedar Rapids	Mary	Rump	Trans- portation Director, East Central lowa Council of Governments
Marshall, Tama	Marshall- town	Marty	Wymore	
Story, Boone	Des Moines	R. Todd	Ashby	Des Moines Area Met- ropolitan Planner
Greene, Carroll, Crawford	Carroll	Rick	Hunsaker	Region XII Planner
Harrison, Pottawat- tamie	Omaha	Gregg	Youell	Metropol- itan Area Planning

County	First Name	Last Name
Benton	Myron	Parizek
Boone	Scott	Kruse
Carroll	David	Paulson
Cedar	Robert	Fangman
Clinton	Todd	Kinney
Crawford	Paul	Assman
Greene	Wade	Weiss
Harrison	Steve	Struble
Linn	Steve	Gannon
Marshall	Paul	Geilenfeldt
Pottawattamie	John	Rasmussen
Story	Darren	Moon
Tama	Lyle	Brehm

Table 3: City Administrators/Planners/Engineers Table 4: Iowa DOT Officials

County	City	First Name	Last Name	Position
Clinton	Clinton	Jessica	Kinser	City Admin.
Clinton	DeWitt	Steve	Lindner	City Admin.
Linn	Lisbon	Connie	Meier	City Clerk/ Admin.
Linn	Mt. Vernon	Michael R.	Beimer	City Admin.
Linn	Marion	Lon	Pluckhahn	City Manager
Linn	Marion	Dan	Whitlow	City Engineer
Linn	Cedar Rapids	Jeff	Pomerantz	City Manager
Linn	Cedar Rapids	Nate	Kampman	City Engineer
Tama	Tama	Judy	Welch	City Clerk
Benton	Belle Plaine	Jeff	Horne	City Admin.
Marshall	Marshall- town	Randy	Wetmore	City Admin.
Story	Nevada	Liz	Hansen	City Admin.
Story	Ames	Steve	Schainker	City Admin.
Story	Ames	Kelly	Diekmann	City Planner
Boone	Boone	Luke	Nelson	City Admin.
Boone	Ogden	Donovan Jane	Olson Zahasky	City Admins.
Greene	Jefferson	Michael	Palmer	City Admin.
Carroll	Carroll	Gerald	Clausen	City Manager
Crawford	Denison	Terry	Crawford	City Admin.
Harrison	Missouri Valley	Rita	Miller	City Clerk/ Admin.
Harrison	Logan	Angela	Winther	City Clerk/ Admin
Pottawat- tamie	Council Bluffs	Marcy	Worden	City Clerk
Pottawat- tamie	Council Bluffs	Matt	Cox	City Engineer

County	City	First Name	Last Name	Position
District 5 (Harrison, Pottawatta- mie)	Fairfield	Jim	Armstrong	District Engineer
District 3 (Crawford, Carroll)	Sioux City	Tony	Lazarowicz	District Engineer
District 1 (Greene, Boone, Story, Marshall Tama)	Ames	Scott	Dockstader	District Engineer
District 6 (Benton, Linn, Cedar, Clinton)	Cedar Rapids	Jim	Schnobelen	District Engineer
District 3 (Harrison, Pottawatta- mie)	Atlantic	Scott	Suhr	DOT Plan- ner
District 8 (Crawford, Carroll, Greene)	Sioux City	Dakin	Schultz	DOT Plan- ner
District 1 (Boone, Story, Marshall, Tama)	Ames	Phil Garrett	Meascher Pedersen	DOT Plan- ners
District 5 (Benton, Linn, Cedar)	Cedar Rapids	Catherine	Cutler	DOT Plan- ner
District 6 (Clinton)	Cedar Rapids	Sam	Shea	DOT Plan- ner
District 4 (Harrison, Pottawatta- mie)	Atlantic	Vince	Ehlert	Local Systems Engineer
District 3 (Crawford, Carroll)	Sioux City	Brian	Catus	Local Systems Engineer
District 1 (Greene, Boone, Story, Marshall, Tama)	Ames	Gregg	Durbin	Local Systems Engineer
District 6 (Benton, Tama, Cedar, Clinton)	Cedar Rapids	Kent	Ellis	Local Systems Engineer

Appendix B: List of Plans Consulted

NAME OF PLAN	DATE OF PLAN	LINK TO PLAN
City of Clinton 2030 Comprehensive Plan	2014	http://www.cityofclintoniowa.us
Clinton County website	2016	www.clintoncounty-ia.gov
DeWitt Strategic Plan	2014	http://www.cityofdewittiowa.org/
2030 Long Range Transportation Plan (East Central Intergovernmental Agency)	2008	http://www.ecia.org/
Wheatland Betterment Org Plans	2016	www.cityofwheatland.org
Cedar County Land Use Plan	2006	www.cedarcounty.org/offices
Cedar County Multi-Jurisdictional Hazard Mitigation Plan	2010	www.cedarcounty.org/office/ema
Lowden Garden Club Webpage	2016	http://www.cityoflowden.org/garden- club.html
City of Stanwood Webpage	2016	http://cityofstanwood.net/
2002-2022 Comprehensive Plan	2002	http://www.cityoflisbon-ia.gov
Linn County Strategic Plan FY2017-2021	2016	www.linncounty.org
Linn County Multi-Jurisdictional Hazard Mitigation Plan	2014	www.linncounty.org
Linn County Comprehensive Plan	2013	www.linncounty.org/documentcenter
Mt. Vernon Comprehensive Plan	2016	http://www.cityofmtvernon-ia.gov
Marion Comprehensive Plan	2010	http://www.cityofmarion.org/depart- ments/planning-development/compre- hensive-plan
EnvisionCR	2015	http://www.cedar-rapids.org
Belle Plaine Zoning Ordinance (Belle Plaine discussing creating a Comp Plan in 2015-16)	1994	http://www.belleplaineiowa.us
Tama County Economic Development	2016	http://tamacountyiowa.org/
A Guide to Country Living in Tama County	1999	www.tamacounty.org/documents
Otter Creek Lake Watershed Plan	2015	www.tamacounty.org/documents
Marshalltown Comprehensive Plan 2030	2012	https://ci.marshalltown.ia.us/
2004 Marshall County, Iowa Development Plan	2004	www.co.marshall.ia.us/departments/ zoning
State Center Development Assoc	2016	http://www.statecenteriowa.org
Story County Cornerstone to Capstone (C2C) Comprehensive	2016	www.storycountyiowa.gov
Nevada Comprehensive Plan	2003	http://www.cityofnevadaiowa.org/pdf/ comprehensive-plan.pdf
Ames Land Use Plan (Comprehensive Plan)	2011	http://www.cityofames.org/government/ departments-divisions-i-z/planning/land- use-policy-plan
City of Ames Lincoln Way Corridor Plan	2016+	http://www.hlplanning.com/portals/ ames/
Boone Comprehensive Plan 2005-2030	2005	http://boonegov.com/pdf_files/Boone_ Comprehensive_Plan_2005-2030_sm.pdf
Parks To People- Boone County	2016	Planning phase- not online
Grand Junction website	2016	http://grandjunctioniowa.org/

Appendix B: List of Plans Consulted cont.

NAME OF PLAN	DATE OF PLAN	LINK TO PLAN
Boone County Comprehensive Develop- ment Plan	2007	www.co.boone.ia.us
Greene County Comprehensive Plan	2008	www.co.greene.ia.us
Downtown Jefferson 2015 Market Study	2015	http://www.cityofjeffersoniowa.org/jef- ferson-historic-district.php
City of Scranton 1/26/16 Council Minutes	2016	http://www.scrantoniowa.com/city_gov- ernment.html
City of Glidden website	2016	http://www.cityofglidden.org
Comprehensive Plan	2008	www.co.carroll.ia.us/zoning
Carroll Area Development 3 Year Strate- gic Plan	2013-2015	www.carrollareadev.com
Crawford County Website	2015	www.crawfordcounty.org
Chamber and Development Council of Crawford County	2016	http://www.cdcia.org/
Dunlap Iowa website	2016	http://www.dunlapia.com/
Woodbine lowa website		http://www.woodbineia.org/
BlueZone project	2012	http://www.woodbineia.org/green-initia- tives/projects
Cross the Rail Art Trail/Main St District	2013	http://www.woodbineia.org/green-initia- tives/projects
Green Initiatives	2016	http://www.woodbineia.org/green-initia- tives/projects
Woodbine Façade Master Plan	2011	http://www.woodbineia.org/main-street
Logan, Iowa website	2016	http://www.loganiowa.com/
Willow Creek/Boyer River Section 205 Flood Management	2015	http://www.nwo.usace.army.mil/Mis- sions/CivilWorks/Planning/Planning Projects/MoValleyIA.aspx
Pottawattamie County Comprehensive Plan	2005	http://www.pottcounty.com/wp-content/ uploads/2012/10/Pott-Cty-Comp-Plan-fi- nal-V.2.pdf
Pottawattamie County Multi-Jurisdictional Pre-Disaster Mitigation Plan	2013	http://mapacog.org/re- ports/2013-potttawattamie-coun- ty-multi-jurisdictional-pre-disaster-miti- gation-plan/
Bluffs Tomorrow: 2030 Comprehensive Plan	2014	http://www.councilbluffs-ia.gov
Council Bluff West Broadway Corridor Plan	2015	http://www.councilbluffs-ia.gov
Council Bluff Mid-City Neighborhood Area-Wide Plan	2015	http://www.councilbluffs-ia.gov
Council Bluff Park and Recreation Master Plan	2011	http://www.councilbluffs-ia.gov
Council Bluff Public Art Master Plan	2015	http://www.councilbluffs-ia.gov


Appendix C: Signage Documentation



Appendix C: Signage Documentation cont.



Lincoln Highway Heritage Byway Policy and Procedures Manual



Last Updated: June 2012

Introduction

This manual is a document outlining the business practices of the Lincoln Highway Heritage Byway, as described by the Iowa's Byways Sustainability Project – Phase 2 Task #2.

This manual is intended to be updated as necessary to include pertinent resources and policies for the operation of the byway.

Lincoln Highway Heritage Byway

The Lincoln Highway Heritage Byway is currently run as a program of Prairie Rivers of Iowa, a 501(c)(3) nonprofit organization located at 2402 S. Duff Avenue, Ames, IA 50010.

Logo/Signage Guidelines

The use of the logo for the Lincoln Highway Heritage Byway is governed by the lowa Byways Brand Guidelines developed by the lowa Department of Transportation Office of Media and Marketing Services. This document contains specific information on logo usage and specifications.



Lincoln Highway Heritage Byway

Managed by Prairie Rivers of Iowa 2402 South Duff Avenue

Ames, IA 50010

(515) 232-0048

www.prrcd.org/lincolnhighway

Lincoln Highway Heritage Byway Logo Use Agreement

The Lincoln Highway Heritage Byway is an lowa Byway reflecting the route of the historic Lincoln Highway, America's first coast-to-coast improved highway. Established in 1913, the Lincoln Highway passes through thirteen states, from New York City to San Francisco. In Iowa, the Lincoln Highway Heritage Byway spans more than 460 miles through thirteen counties and over forty communities.

Requests for Use:

Requests for using the Lincoln Highway Heritage Byway logo should explain:

- Where the logo will be used (on flyers, brochures, posters, etc.) and how it will be used.
- The primary audience for the materials using the logo.
- How long the logo will be used for this purpose.

Logo Use Terms and Conditions:

The Lincoln Highway Heritage Byway, managed by Prairie Rivers of Iowa, grants permission to use and display

the Lincoln Highway Heritage Byway logo, subject to the following terms and conditions:

- The user will use the logo in its entirety with no revisions or alterations.
- The user will use the logo according to the explanations submitted in the request for use.
- Any use of the lowa Byways graphic identity and the Lincoln Highway Heritage Byway logo must meet the standards and requirements described in the "lowa Byways Brand Guidelines" for the Lincoln Highway Heritage Byway.
- The word mark "Lincoln Highway" is a registered trademark of the National Lincoln Highway Association.
 Use of the Lincoln Highway Heritage Byway word mark and byway logo for profit is prohibited.
- The user agrees to send a copy of all materials using the logo to the Lincoln Highway Heritage Byway.

User Information:

Name:	Organization:
Address:	City/State/ZIP:
Phone:	Email:
Where and how will the logo be used?	
Who is the primary audience/recipient of the materials?	
How long (or during what date range) will the logo be us	ed for this purpose?
Additional Notes:	

Agreement:	
(user) agrees to use the (LHHB) and the lowa Byways Logo in its entirety with no revisions, for the the lowa Byways program according to the terms in this document. I have terms of the "lowa Byways Brand Guidelines" for the lowa Byways Identity Byways System, which includes Word and Design Marks & Specifications request a new use agreement.	also received, read, and agree to the and Member Byways of the lowa
User Signature	Date
Lincoln Highway Heritage Byway/Prairie Rivers of Iowa Representative	Date

Please return this agreement to the Lincoln Highway Heritage Byway by fax to (515) 233-1131 or by email to jgammon@prod.org.

IOWA BYWAYS BRAND GUIDELINES

for the Iowa Byways Identity and

Member Byways of the Iowa Byways System


Word and Design Marks

& Specifications for Proper Use



Prepared for

LINCOLN HIGHWAY HERITAGE BYWAY



MARCH 2010



800 Lincoln Way
Ames, Towa 50010

Introduction

This document describes the components developed to create a recognizable, consistent, and memorable graphic identity for the Iowa Department of Transportation's Scenic Byway Program, the Iowa Byways brand. The brand is ultimately the program's public identity intended to create awareness of the program and its benefits and to encourage and enhance the visitor's experience on Iowa's scenic byways. This document also outlines rules for the brand's proper use and application.

Definitions and Terms in this Document

WORD MARK

The word mark consists of the exact wording chosen to identify the subject. In this case, the words Iowa Byways is the official designation identifying the Iowa Department of Transportation's scenic byway program. This wording is legally and exclusively affiliated with this program irrespective of punctuation, associated graphics, or typographic style. This is also true of the names of the 11 individual byways which make up the Iowa Byways program; for example; Lincoln Highway Heritage Byway is the official word mark of the Lincoln Highway Heritage Byway and is likewise protected under state law.

IOWA BYWAYS BRAND

The Iowa Byways brand consists of the word mark, graphic design, and color palette developed to identify and create recognition for the Iowa Department of Transportation's scenic byway program. The brand is designed to consistently identify the program across a range of media such as signage, brochures, and websites.

SYSTEM-WIDE IDENTITY GRAPHIC

The system-wide identity graphic is a stand-alone graphic that incorporates the word mark, graphic design and color palette and is the identity for the Iowa Byways program.

INDIVIDUAL BYWAY LOGO

Each of the 11 byways in the Iowa Byways program is identified with a unique graphic, in combination with a name, to create a logo. While unique logos have been developed for each byway, they share graphic and typographic characteristics designed to unite them as a family of logos within the Iowa Byways brand.

WAYSHOWING SIGNAGE

(Byway Guide Signs)

Wayshowing signage describes byway guide signs designed to assist visitors in safely and efficiently finding their way along Iowa's scenic byways. Wayshowing signage consists of a combination the system-wide identity individual graphic and byway logo.



System-Wide Identity Graphic

The Iowa Byways brand System-wide identity graphic was designed to represent the comprehensive family of Iowa Byways.




It is designed to be a stand-alone graphic for use in identifying and promoting the Iowa Byways program.

It is also designed to be used in combination with individual byway logos on roadway wayshowing signage.

The system-wide identity graphic was developed in an intentionally simple graphic style so as to appear as a recognizable and memorable graphic theme without compet- ing with or dominating the individual byway logo when displayed on wayshowing signage.

The colors and curves in the logo are an abstraction of the undulating Iowa landscape. These colors serve as the primary color palette for the Iowa Byways brand.

System-Wide Identity Graphic



System-Wide Identity Graphic in combination with individual byway logo on wayshowing signage

2



System-Wide Identity Graphic

FOR PRINT, DIGITAL, & PROMOTIONAL APPLICATIONS:

> Light Blue C100 M60 Y50

(Spot: PMS7477c)

White

Green!

C40 M20 Y80 (Spot: PMS5777c)

Dark Blue C100 M90 Y70

(Spot: PMS546c)

System-Wide Identity Graphic Grayscale version



30% Black

100% Black

The typeface for "IOWA" is a derivation of Cheltenham BT set in all caps. The original typeface has been manipulated to blend with abstract graphic representations of hills and valleys. Typeface for "BYWAYS" is Gill Sans set in all caps.

Colors for the brand identity are Light blue (C100 M60 Y50) or PMS equivalent, Dark blue (C100 M90 Y70) or PMS equivalent, and green (C40 M20 Y80)or PMS equivalent.

A black and white version consists of 70% black = light blue, 100% black dark blue, and 30% black = green.

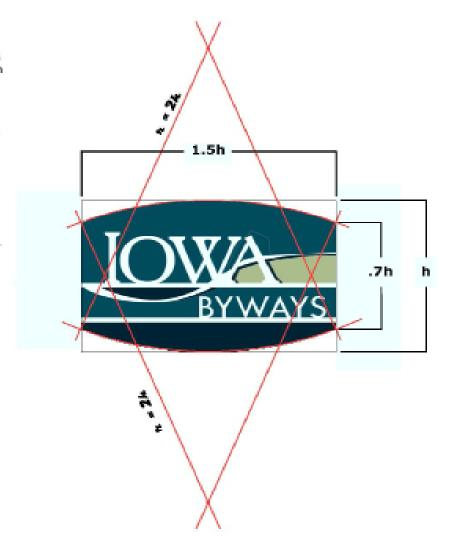
System-Wide Identity Graphic

The proportion of the system-wide identity graphic is created in a ratio of 1h:1.5h Any enlargement or reduction of the logo must maintain the ratio. At a ratio of 1:1.5, the radii of the arcs comprising the top and bottom of the mark = 2h.

FOR PRINT, DIGITAL, & PROMOTIONAL APPLICATIONS:

For printed media, the minimum size of the logo must not be less than 1/2" high.





Individual Byway Logos

















Logos for the individual byways in the Iowa Byways program were developed in an intentionally simple graphic style so as to appear as a recognizable and memorable graphic theme, descriptive of the character and experience of the byway, and as a safe and effective wayshowing tool when displayed on signage.








Individual Byway Logos


The individual byway logos were developed in an intentionally simple graphic style so as to appear as a recognizable and memorable graphic theme and a safe and effective wayshowing tool when displayed on signage.

The Lincoln Highway Heritage Byway logo consists of three parts; 1. the black background; 2. the historic red, white, and blue logo including the Lincoln Highway 'L'; 3. the designation of the byway as a "HERITAGE BYWAY" in the Iowa Byways program.


All three parts comprise the entirety of the logo, the graphic and/or text may not be separated from the black background.

The proportion of each logo is created in a ratio of width – 1w, height – 1.25w. Any enlargement or reduction of the logo must maintain the ratio.






1.w



Lincoln Highway Heritage Byway logo (stand-alone)



Lincoln Highway Heritage Byway Logo in combination with Iowa Byways System-Wide Identity Graphic

on wayshowing signage.

Individual Byway Logos

Lincoln Highway Heritage Ryway

THE WORD MARK

The word mark, LINCOLN HIGHWAY HERITAGE BYWAY, consists of standard characters, without claim to any particular font, style, size or color.

LOGO

The Lincoln Highway Heritage Byway logo reflects the historic Lincoln Highway design that includes a red, white, and blue background and the large "L". Heritage Byway is an additional designation within the Iowa Byways program and refers to the intinsic historic qualities of the Lincoln Highway in Iowa.

It is designed to be a stand-alone graphic for use in identifying and promoting the Lincoln Highway Heritage Byway and the entirety of the Iowa Byways program.

It is also designed to be used in combination with the Iowa Byways systemwide identity graphic on roadway wayshowing signage.

Individual Byway Logos

Lincoln Highway Scenic Byway

FOR PRINT, DIGITAL, & PROMOTIONAL APPLICATIONS:

For printed media, the minimum size of the logo must not be less than 1" high. Requests for exceptions to the minimum size must include a sample/mockup at the proposed size, be submitted to IDOT, and obtain written approval before proceeding.


The typeface for "HERITAGE BYWAY" is Gill Sans set in all caps.

Colors for the Lincoln Highway logo are;

Red: C20 M90 Y100 Blue: C100 M90 Y60 Black

White:

A black and white/grayscale version is available for use in non-color applications.



Iowa Byways Brand System-Wide Identity

PROPER NOTICE:

A trademark symbol is required for all prominent uses of the mark (e.g., titles of documents, headlines, labels, packaging, marketing collateral, signage, Web site promotion, brochures, data sheets, news releases, advertising, etc.) except where space of style criteria prevent compliance with this requirement. A trademark symbol is required on the first use of the mark in any text or body copy, even though the symbol may have already been used in the headline or other prominent use: Iowa Byways. The & indicates the trademark is registered in the United States. Wherever possible, the trademark notice should appear in superscript in a size smaller than the mark itself and without parentheses. Where such formatting is not available, however, place the appropriate letters in parentheses next to the mark.

PROPER USE:

The Iowa Byways® trademark is an adjective (brand name) and should be followed by the generic term it describes (highway, route, corridor, roadway, etc.). Please follow these guidelines in using the trademark:

- Do not use the mark as a noun or verb.
- . Do not pluralize the mark.
- . Do not hyphenate the words in the mark.
- Keep the trademark distinct from other text, images or material.
- Do not alter, stretch, skew, edit, modify or combine the trademark with other marks.
- Adhere to the color schemes in attachments A and B.
- Do not render the trademark possessive through use of an apostrophe.
- Provide a proper trademark notice and attribution.

PROPER ATTRIBUTION:

When you use the Iowa DOT's trademark in any materials, please include a brief statement attributing ownership of the mark to the Iowa Department of Transportation. For example: The word mark Iowa Byways and Iowa Byways design mark are registered trademarks.

The word mark 'Lincoln Highway' is a registered trademark with the National Lincoln Highway Association.

OUESTIONS:

Questions about proper useage of the Byways mark should be directed to:

Iowa Department of Transportation Office of Media and Marketing Services 800 Lincoln Way Ames, IA 50010


Iowa Byways Brand System-Wide Identity

ORIGINAL ARTWORK

Original artwork should be obtained directly from the Iowa DOT.

YOU MAY NOT USE THE IOWA BYWAYS BRAND WORD MARK, SYSTEM-WIDE IDENTITY GRAPHIC, OR ANY OF THE INDIVIDUAL BYWAY WORD MARKS OR LOGOS:

- In, as or part of your own business name, product name, domain name or in the name of your service.
- To identify products or services that are not associated closely with the Iowa Byways program or any Individual Byway.
- In a manner likely to cause confusion.
- In a manner that directly or indirectly expresses or implies Iowa DOT sponsorship, affiliation, certification, approval, or endorsement in relation to your own activities, products and services that are separate from or unrelated to Iowa Byways or participating members of the Iowa Byways program.
- In connection with any obscene or pornographic materials; and your use of the mark may not be disparaging, defamatory or libelous to the Iowa DOT, any of its products or services, or any person or entity.
- In any manner that shortens or abbreviates the mark.
- · As a slang term.



System-Wide Identity Graphic in combination with Individual Byway Logo on roadway wayshowing signage

Iowa Byways Brand

FOR ROADWAY WAYSHOWING SIGNAGE:

The mark consists of a variation of the system-wide identity graphic with a straight horizontal bottom in contrast to the arched bottom. The straight bottom is designed to accommodate the straight top of the individual byway logos that will appear below the system-wide identity graphic on roadway wayshowing signage.

The Iowa Department of Transportation will supply art to the signage fabricator.

Colors for roadway wayshowing signage are printed using 3M inkjet process on to SP4000 Provisional Spec Diamond Grade DG Cubed Series 4000 to be attached to die-cut aluminum substrate. (See page 3 of this document for colors assigned to the system-wide identity graphic on roadway wayshowing signage.)

The largest specified size for the individual byway logo is designed for roadway wayshowing signage and is 22.5" wide X 28.5" high. Use of the logo at sizes larger than the roadway sign dimension must be approved by IDOT.

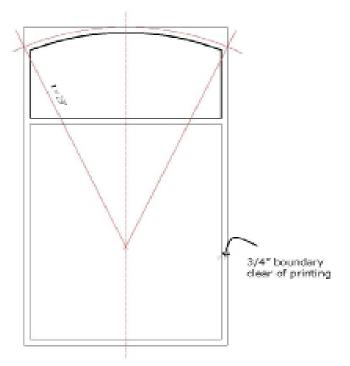
Iowa Byways Brand

FOR ROADWAY WAYSIIOWING SIGNAGE:

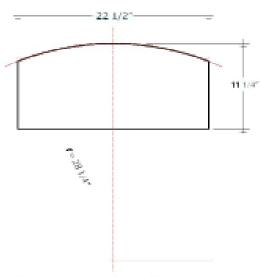
Substrate sign blank dimension is rectangular 42" tall x 24" wide die-cut with an arc at the top. The radius of the arc = 29".

Substrate is aluminum blank (.080).

There is a consistent 3/4" border around the sign blank clear of any printing. The arc of the system-wide identity graphic is consequently 3/4" shorter than the arc of the sign blade, r = 28 1/4".



Arc on wayshowing signage sign blank



Arc on system-wide identity graphic on wayshowing signage

AGREEMENT FOR USE OF IOWA BYWAYS GRAPHIC IDENTITY

AND THE LINCOLN HIGHWAY HERITAGE BYWAY LOGO

The Iowa Department of Transportation (IDOT) has registered the Iowa Byways word mark and graphic identity and the Lincoln Highway Heritage Byway word mark and logo with the State of Iowa and maintains exclusive rights to their use.

This agreement extends the use of the Iowa Byways graphic identity and the Lincoln Highway Heritage Byway logo to the signee for the purposes of promotional use related to the byway. This agreement between IDOT and the signee exists in perpetuity with the following provisions:

- Any use of the Iowa Byways graphic identity and the Lincoln Highway Heritage Byway logo must meet the standards and requirements described in the Brand Guidelines.
- Any use not included in the Brand Guidelines must first be submitted to IDOT and written approval obtained.
- Any unauthorized use deemed inappropriate by IDOT may result in suspension of this agreement.
- The word mark Lincoln Highway is a registered trademark of the National Lincoln Highway Association. Use of the Lincoln Highway Heritage Byway word mark and byway logo for profit is prohibited.

The IDOT Office of Systems Planning reserves the right to modify, suspend, or revoke this agreement if the above provisions are not met. Written notification of any change to this agreement will be provided to the signee(s).

Iowa Lincoln Highway Association	Iowa Department of Transportation
Date	Deater
Prairie Rivers RC&D	_
Date	_

	1	<u> </u>								<u> </u>			.5.				2.	<u> </u>			<u> </u>
Comments				≥	≥														≥	ΛΙ	2
Ameri- cas_b																					
Loop Number																					
apo) doo7	LIH-L- M6-1(L)	LIH-L- M6-1(R)	LIH-L- M6-1(R)	T-HI-T	LIH-L- M6-1(S)											LIH-L- M6-1(L)	LIH-L- M6-1(L)	T-HI-T	LIH-L- M6-1(R)		
Spine Code						S-HI7	LIH-S- M6-1(L)	LIH-S- M6-6(R)	CIH-S	S-HI7	S-HI7	S-HIT	S-HI7	S-HI7	CIH-S					LIH-S- M6-1(L)	LIH- S-M6-4
Spine or Loop	Loop	Loop	Loop	Loop	Loop	Spine	Loop	Loop	Loop	Loop	Spine	Spine									
City	Belle Plaine	Belle Plaine	Belle Plaine			Belle Plaine										Belle Plaine	Belle Plaine	Belle Plaine			Belle Plaine
County	BENTON																				
Direction	Е	Ш	ы	ш	ш	ш	П	Ш	П	ш	ш	Ы	ш	ш	ш	z	z	z	z	z	z
Route	13TH ST	19TH ST	21ST ST	77ТН ЅТ	E66	13TH ST	77 ST DR	08 30	0S 30	US 30	US 30	08 30	US 30	US 30	US 30	7TH AVE	8TH AVE	8TH AVE	IA 21	IA 21	IA 21 / 7TH AVE
Object ID	160438	160422	160421	160413	160416	160673	160644	160648	160650	160654	160656	160658	160660	160664	160666	160419	160424	160426	160441	160414	160670
Longitude	-92.27701516	-92.27720951	-92.28021137	-92.29431401	-92.2974559	-92.27592306	-92.24032908	-92.24248828	-92.23928703	-92.20038286	-91.96700359	-91.92829608	-91.89038059	-92.08346997	-92.14161003	-92.27813295	-92.27628608	-92.2762941	-92.29481372	-92.29481638	-92.27798812
Latitude	41.8968387	41.903332	41.90622993	41.90610357	41.9060102	41.89682986	41.89863337	41.96379866	41.9637371	41.96368634	41.96299759	41.96287916	41.96295781	41.963191	41.96341962	41.90591763	41.90327044	41.89769585	41.90486825	41.90487107	41.89653832
Status	Field Veri- fied																				

	, , P	<u> </u>								<u> </u>			.5.				<u> </u>	<u> </u>	, -		
Comments						≥	≥								<u>\</u>		۸۱	≥			
Ameri- cas_B																					
Loop Number																					
apo)				LIH-L- M6-1(L)	LIH- L-M4-6	LIH-L- M6-1(L)						LIH-L- M6-1(R)	LIH-L- M6-1(R)	LIH-L	LIH- L-M4-6						
Spine Code	LIH-S- M6-1(R)	S-HI7	S-HI7				CIH-S	LIH- S-M6-4	S-HI7	CIH-S	LIH-S- M6-1(R)					S-HI7	LIH-S- M6-6(L)	CIH-S	LIH-S- M6-1(R)	CIH-S	LIH-S- M6-1(L)
Spine or Loop	Spine	Spine	Spine	Loop	Loop	Loop	Spine	Spine	Spine	Spine	Spine	Loop	Loop	Loop	Loop	Spine	Spine	Spine	Spine	Spine	Spine
City				Belle Plaine	Belle Plaine							Belle Plaine	Belle Plaine					Belle Plaine	Belle Plaine		
County	BENTON																				
Direction	z	z	z	s	s	S	s	S	S	s	S	*	*	*	М	Μ	М	*	*	*	*
Route	۸40	۸40	Y40	7TH AVE	8TH AVE	IA 21	IA 21	US 218	٧40	۸40	Y40	13TH ST	19TH ST	21ST ST	77 ST	77 ST DR	77ТН ЅТ	IA 21 / 13TH ST	IA 21 / 13TH ST	US 30	US 30
Object ID	160646	160651	160643	160420	160425	160675	160417	160667	160647	160652	160642	160439	160423	160418	160636	160645	160415	160671	160672	160626	160649
Longitude	-92.24017969	-92.23981879	-92.2390684	-92.27896644	-92.2769293	-92.29739971	-92.29646847	-92.0281379	-92.24108487	-92.24071309	-92.24005897	-92.27572694	-92.27800983	-92.28004503	-92.29587971	-92.24138241	-92.29586942	-92.27876555	-92.27708921	-91.83515445	-92.23970799
Latitude	41.96300998	41.93608864	41.9002933	41.90437693	41.89770718	41.90729084	41.90619022	41.96617029	41.96296064	41.93388015	41.90019063	41.89722688	41.90437857	41.90689868	41.9069445	41.89927883	41.90693245	41.89738864	41.89731576	41.96447148	41.9644657
Status	Field Veri- fied																				

	, , P				`				<u> </u>			<u> </u>				-3-		<u> </u>	<i>///.</i>	
Comments								gravel	Rarrow			Rarrow	Rarrow		Larrow					
Ameri- cas_B																				
Loop																				
doo7																				
Spine Code	CIH-S	CIH-S	S-HI7	CIH-S		CIH-S	CIH-S	S-HI7	LIH-S- M6-1(R)	S-HI7	S-HI7	LIH-S- M6-1(R)	LIH-S- M6-1(R)	S-HI7	LIH-S- M6-1(L)	S-HI7	S-HI7	S-HI7	S-HI7	LIH-S
Spine or Loop	Spine	Spine	Spine	Spine	Spine	Spine	Spine	Spine	Spine	Spine	Spine	Spine	Spine	Spine						
City										Boone									Beaver	Boone
County	BENTON	BOONE	BOONE																	
Direction	М	W	М	*	×	*	W	Ш	ш	ш	ш	ш	ш	ш	ш	П	ш	ш	Е	ш
Route	US 30	205TH ST	205TH ST	210TH ST	210TH ST	210TH ST	217ТН ST	219ТН ST	219TH ST	220TH ST	220TH ST	220ТН ST	3RD ST	7TH ST						
Object ID	160653	160655	160657	160659	160661	160663	160665	160034	160035	160027	160041	160043	160104	160108	160109	160049	160052	160055	160307	160010
Longitude	-92.20256234	-91.97213173	-91.93268563	-91.8939908	-92.02977831	-92.08683101	-92.14518412	-93.83367146	-93.79785257	-93.85323292	-93.79409697	-93.77790399	-94.12671623	-94.04467292	-94.03839493	-93.77472013	-93.75518673	-93.71643609	-94.14312463	-93.90202818
Latitude	41.96441059	41.96359945	41.96359986	41.96352206	41.9638582	41.9639756	41.96412852	42.05617405	42.05606115	42.05613636	42.04972911	42.04893711	42.03624099	42.03420498	42.03424115	42.03442829	42.03438963	42.03431562	42.03616534	42.06244833
Status	Field Veri- fied	Replace damaged/ missing sign	Field veri- fied	Replace damaged/ missing sign	Field veri- fied															

												<u> </u>			<u> </u>		<u> </u>	
Comments										Larrow	Move above interstate signs			L arrow			R arrow	L arrow
Ameri- cas_b																		
Loop Number																		
apo) doo7																		
Spine Code	S-HI7	LIH-S- M6-1(R)	CIH-S	CIH-S	S-HI7	CIH-S	S-HI7	S-HI7	CIH-S	LIH-S- M6-1(L)	S-HI7	CIH-S	CIH-S	LIH-S- M6-1(L)	LIH-S	S-HI7	LIH-S- M6-1(R)	LIH-S- M6-1(L)
Spine or Loop	Spine	Spine	Spine	Spine	Spine	Spine	Spine	Spine	Spine	Spine	Spine	Spine	Spine	Spine	Spine	Spine	Spine	Spine
City	Boone	Boone	0gden					Boone	Boone						Boone	0gden	Beaver	
County	BOONE	BOONE	BOONE	BOONE	BOONE	BOONE	BOONE	BOONE	BOONE	BOONE	BOONE	BOONE	BOONE	BOONE	BOONE	BOONE	BOONE	BOONE
Direction	Е	Е	Е	Е	Е	Е	Е	ш	Е	Е	Э	ш	Ш	ш	В	В	z	z
Route	ти вт	7ТН ST	E WALNUT ST	E41 / 210ТН ST	E41 / 216TH DR	E41 / 216TH DR	E41 / 216TH DR	EISENHOW- ER AVE	EISENHOW- ER AVE	US 30	US 30	US 30	US 30	US 30 / US 169	W MAMIE EISENHOW- ER AVE	W WALNUT ST	B AVE	C AVE
Object ID	160014	160017	160287	160029	160001	160282	160285	160022	160024	160102	160290	160305	160846	160308	160005	160112	160103	160099
Longitude	-93.89239351	-93.88140321	-94.02689264	-93.83656528	-93.91796603	-93.94942029	-93.98326907	-93.87901333	-93.86514316	-94.14618224	-94.10390336	-94.12435613	-94.16416302	-94.04881139	-93.90351903	-94.03661244	-94.1443798	-94.12508064
Latitude	42.06239301	42.06261986	42.03864789	42.05575849	42.05546187	42.03728405	42.03791795	42.05930237	42.05934006	42.03431508	42.03426213	42.03428096	42.03423489	42.03262115	42.05926816	42.03871861	42.03563722	42.03605071
Status	Field veri- fied	Replace damaged/ missing sign	Field veri- fied	Field verified	Field veri- fied	Field veri- fied	Field veri- fied	Field veri- fied	Field veri- fied	Field veri- fied	Field veri- fied							

	<u> </u>	<u> </u>								<u> </u>			<u>.5.</u>				<u>. D.</u>	- 45		<u> </u>	
Comments	L arrow		L arrow				Up and r arrow	R arrow	Dbl arrow	Dbl arrow	Dbl arrow	Dbl arrow			Up and r arrow		R arrow		No post or sign	Dbl arrow	Rarrow
Ameri- cas_b																					
Loop Number																					
Loop Code																					
Spine Code	LIH-S- M6-1(L)	LIH-S	LIH-S- M6-1(L)	S-HI7	S-HI7	LIH-S- M6-1(R)	LIH-S- M6-6(R)	LIH-S- M6-1(R)	LIH- S-M6-4	LIH- S-M6-4	LIH- S-M6-4	LIH- S-M6-4	S-HI7	S-HI7	LIH-S- M6-6(R)	S-HI7	LIH-S- M6-1(R)	CIH-S	LIH-S- M6-1(L)	LIH- S-M6-4	LIH-S- M6-1(R)
Spine or Loop	Spine	Spine	Spine	Spine	Spine	Spine	Spine	Spine	Spine	Spine	Spine	Spine	Spine	Spine	Spine	Spine	Spine	Spine	Spine	Spine	Spine
City					Boone	Boone				Ogden	Boone		Boone	Boone	Boone	Ogden	0gden				
County	BOONE	BOONE	BOONE	BOONE	BOONE	BOONE	BOONE	BOONE	BOONE	BOONE	BOONE	BOONE	BOONE	BOONE	BOONE	BOONE	BOONE	BOONE	BOONE	BOONE	BOONE
Direction	z	z	z	z	z	z	z	z	z	z	z	z	z	z	z	z	z	z	z	z	S
Route	C AVE	G AVE	IA 17	IA 17	MARION ST	MARION ST	P54 / C AVE	R AVE	R18 / L AVE	S 1ST ST	S DIVISION ST	SNEDDEN DR	STORY ST	STORY ST	STORY ST	SW 8TH ST	SW 8TH ST	U AVE	U AVE	X AVE	B AVE
Object ID	160100	160107	160038	160040	160006	160009	161142	160030	160283	160286	160013	160026	160015	160020	160023	160110	160111	160048	160045	160054	160106
Longitude	-94.12598676	-94.04670986	-93.79532652	-93.79517876	-93.90247577	-93.90256811	-94.12505715	-93.83453835	-93.95053405	-94.02779722	-93.89273273	-93.85398673	-93.87961501	-93.87961638	-93.87980483	-94.03728373	-94.03721017	-93.7758758	-93.77574091	-93.7177897	-94.14526831
Latitude	42.03541108	42.0329237	42.05564329	42.05109838	42.05971697	42.06194627	42.03313139	42.05606098	42.03612149	42.03838406	42.06194072	42.05560869	42.06220431	42.06054616	42.05892547	42.03529693	42.03827557	42.03639999	42.04837208	42.03324971	42.03544127
Status	Field veri- fied	Field verified	Field veri- fied	Field veri- fied	Field veri- fied	Field verified	Field veri- fied	Field veri- fied	Field verified	Field veri- fied	Field verified	Field verified	Field veri- fied	Replace damaged/ missing sign	Field veri- fied	Field veri- fied					

		PCI					V C				150		53	uii		<u> </u>)	.5		iul	
Comments	Rarrow	Up and right arrow	Lnarrow		Rarrow		Dbl arrow	L arrow	Dbl arrow		L arr			Rarrow		L arrow	Dbl arrow	Rarrow		R arriw	
Ameri- cas_b																					
Loop Number																					
apo) doo7																					
Spine Code	LIH-S- M6-1(R)	LIH-S- M6-6(R)	LIH-S- M6-1(L)	S-HI7	LIH-S- M6-1(R)	CIH-S	LIH- S-M6-4	LIH-S- M6-1(L)	LIH- S-M6-4	CIH-S	LIH-S- M6-1(L)	CIH-S	S-HIT	LIH-S- M6-1(R)	S-HI7	LIH-S- M6-1(L)	LIH- S-M6-4	LIH-S- M6-1(R)	S-HI7	LIH-S- M6-1(R)	CIH-S
Spine or Loop	Spine	Spine	Spine	Spine	Spine	Spine	Spine	Spine	Spine	Spine	Spine	Spine	Spine	Spine	Spine	Spine	Spine	Spine	Spine	Spine	Spine
City					Boone	Boone	Ogden		Boone	Boone	Boone	Boone	0gden	Ogden							
County	BOONE	BOONE	BOONE	BOONE	BOONE	BOONE	BOONE	BOONE	BOONE	BOONE	BOONE	BOONE	BOONE	BOONE	BOONE	BOONE	BOONE	BOONE	BOONE	BOONE	BOONE
Direction	S	S	S	S	S	S	S	S	S	S	S	S	S	S	S	S	S	*	*	*	*
Route	G AVE	IA 17	IA 17	IA 17	MARION ST	MARION ST	N 1ST ST	R AVE	S DIVISION ST	STORY ST	STORY ST	STORY ST	SW 8TH ST	SW 8TH ST	U AVE	U AVE	US 169	205TH ST	205TH ST	210TH ST	210ТН ST
Object ID	160309	160036	160039	160082	160003	160008	160289	160032	160012	160016	160019	160280	160114	160115	160044	160047	160434	160031	160037	160042	160046
Longitude	-94.04744813	-93.79619245	-93.7961397	-93.79628434	-93.90341803	-93.90341803	-94.02811535	-93.83544292	-93.89346916	-93.88044557	-93.88044557	-93.88025712	-94.03815329	-94.03817549	-93.77668318	-93.7767827	-94.10636535	-93.83388447	-93.79783093	-93.79440137	-93.77797726
Latitude	42.03333822	42.05836119	42.05114345	42.05536307	42.06005619	42.0624307	42.03949359	42.05658865	42.06355914	42.06212917	42.06028233	42.0636368	42.03835191	42.03537427	42.04814594	42.03641913	42.03661324	42.05692797	42.05677391	42.05039833	42.04961567
Status	Field veri- fied	Field veri- fied	Field veri- fied	Field veri- fied	Field veri- fied	Field veri- fied	Field veri- fied	Field veri- fied	Field veri- fied	Field veri- fied	Field veri- fied	Field veri- fied	Field veri- fied	Field veri- fied	Field veri- fied	Field veri- fied	Field veri- fied	Field veri- fied	Field veri- fied	Field veri- fied	Field veri- fied

Status Langlatude Langlatude Dipercit County City County County <th< th=""><th><u> </u></th><th>P</th><th></th><th></th><th></th><th></th><th></th><th></th><th></th><th><u> </u></th><th></th><th> <u>ə</u></th><th></th><th></th><th></th><th><u>.s.</u></th><th></th><th>5-</th><th></th><th></th><th></th></th<>	<u> </u>	P								<u> </u>		<u>ə</u>				<u>.s.</u>		5-			
Lostitude Longitude Object 1D Route Direction County City Spine or Spine Code Spine Code Code Number of American 42.03-031-959 -94,1265-3299 16.0304 2.77H-ST W BOONE Spine LH-S Code Number of American 42.03-031-027 9-4,1265-3299 16.001 2.77H-ST W BOONE Spine LH-S Code Number of American 42.03-03-027 9-7,7479-04 160073 2.20TH-ST W BOONE Spine LH+S M-FIRS 42.03-04-052 9-7,7479-07 160073 2.20TH-ST W BOONE Spine LH+S M-FIRS 42.03-04-052 9-7,1440-33-37 160070 7.7H-ST W BOONE Boone Spine LH+S M-FIRS 42.03-05-05-05 9-7,1440-33-37 160070 7.7H-ST W BOONE Boone Spine LH+S M-FIRS 42.03-05-05-05 9-7,1440-33-37 160070 7.7H-ST W BOONE Boone Spine LH+S M-FIRS	Comments		Rarrow			L arrow	L arrow		Poor visi- bility	Up and r arrow	Bent corner upper r				Rarrow				Rarrow		
Lactitude Lorgitude Object 10 Route Direction Compt Spine Code 42.03480289 94,10453509 160304 217TH ST W BOONE Spine LIH-5. Code 42.03480289 94,10453509 160316 217TH ST W BOONE Spine LIH-5. Code 42.03480289 94,10453500 160010 220TH ST W BOONE Spine LIH-5. Code 42.03490231 93,7797917 160030 220TH ST W BOONE Beaver Spine LIH-5. Code 42.03490231 93,7797917 160001 7TH ST W BOONE Beaver Spine LIH-5. DEAG DEAG DEAG DEAG DEAG DEAG DEAG DEAG DEAG	Ameri- cas_b																				
Latifude Longlude Object ID Route Direction Control Spine LiH-5 42.03641993 -94.1265330 160304 217TH ST W BOONE Spine LiH-5 42.03462829 94.044382A 160116 219TH ST W BOONE Spine LiH-5 42.0346231 -93.74479841 160305 220TH ST W BOONE Spine LiH-5 42.0356421 -93.74479841 160305 220TH ST W BOONE Spine LiH-5 42.0364623 -94.146293 160306 38D ST W BOONE Boone Spine LiH-5 42.0364639 -94.146293 160007 7TH ST W BOONE Boone Spine LiH-5 42.0364639 -93.9021462 160007 7TH ST W BOONE Boone Spine LiH-5 42.0364965 -93.9021462 160008 241.710TH W BOONE Spine LiH-5 42.0367965 <td< td=""><td>Loop Number</td><td></td><td></td><td></td><td></td><td></td><td></td><td></td><td></td><td></td><td></td><td></td><td></td><td></td><td></td><td></td><td></td><td></td><td></td><td></td><td></td></td<>	Loop Number																				
Latifude Longitude Object ID Route Direction County City Spine or Longitude 42.03691595 -94.12653309 160304 217TH ST W BOONE Spine 42.03468289 -94.04438204 160116 219TH ST W BOONE Spine 42.03468289 -94.04438204 160116 219TH ST W BOONE Spine 42.03510427 -93.7497817 160050 220TH ST W BOONE Spine 42.0356453 -94.1456337 160030 220TH ST W BOONE Spine 42.036453 -94.1456337 160030 220TH ST W BOONE Spine 42.0364951 -93.9021462 160007 7TH ST W BOONE Spine 42.0364957 -93.8039540 160018 7TH ST W BOONE Spine 42.036549957 -93.8039554 160002 E41 / 210TH W BOONE Spine 42.03572635 -93.91883819 160003<	oop Ooop																				
Latitude Longitude Object ID Route Direction County City 42.03691595 -94,12655309 160304 217TH ST W BOONE 42.03510427 -94,12655309 16016 219TH ST W BOONE 42.03510411 -93,74479841 160050 220TH ST W BOONE 42.03510411 -93,74979172 160051 220TH ST W BOONE 42.03510411 -93,7979172 160053 220TH ST W BOONE Boone 42.0350457 -93,8074629 160017 7TH ST W BOONE Boone 42.0630318 -93,8074629 160017 7TH ST W BOONE Boone 42.0630318 -93,8074629 160017 7TH ST W BOONE Boone 42.065031 -93,8074634 160020 E41 / 210TH W BOONE Boone 42.06504957 -93,8074634 160020 E41 / 216TH W BOONE Boone 42	Spine Code LIH-S	LIH-S- M6-2(L)	LIH-S- M6-1(R)	S-HI7	CIH-S	LIH-S- M6-1(L)	LIH-S- M6-1(L)	S-HI7	S-HI7	LIH-S- M6-6(R)	S-HI7	S-HI7	S-HI7	S-HI7	LIH-S- M6-1(R)	S-HI7	S-HI7	S-HI7	LIH-S- M6-1(R)	S-HI7	CIH-S
Latitude Longitude Object ID Route Direction County 42.03691595 -94.12655309 160304 217TH ST W BOONE 42.03482829 -94.0438204 160116 219TH ST W BOONE 42.03510427 -93.77479841 160050 220TH ST W BOONE 42.03510411 -93.7880202 160051 220TH ST W BOONE 42.0358453 -94.1436337 160060 3RD ST W BOONE 42.0358453 -94.1436337 160001 7TH ST W BOONE 42.0550465 -93.89392515 160011 7TH ST W BOONE 42.055731 -93.8933654 160026 E41 / 210TH W BOONE 42.05573635 -93.89339574 160028 E41 / 210TH W BOONE 42.05573635 -93.89339574 160028 E17 / 210TH W BOONE 42.0559059 -93.8953854 160228 E17 / 210TH W BOONE <tr< td=""><td>Spine or Loop Spine</td><td>Spine</td><td>Spine</td><td>Spine</td><td>Spine</td><td>Spine</td><td>Spine</td><td>Spine</td><td>Spine</td><td>Spine</td><td>Spine</td><td>Spine</td><td>Spine</td><td>Spine</td><td>Spine</td><td>Spine</td><td>Spine</td><td>Spine</td><td>Spine</td><td>Spine</td><td>Spine</td></tr<>	Spine or Loop Spine	Spine	Spine	Spine	Spine	Spine	Spine	Spine	Spine	Spine	Spine	Spine	Spine	Spine	Spine	Spine	Spine	Spine	Spine	Spine	Spine
Latitude Longitude Object ID Route Direction 42.03491595 -94.12655309 160304 217TH ST W 42.03498289 -94.04438204 160116 219TH ST W 42.03510427 -93.77479841 160050 220TH ST W 42.03540411 -93.7582029 160051 220TH ST W 42.03540411 -93.7582029 160053 220TH ST W 42.0354657 -94.1436337 160053 220TH ST W 42.0364657 -94.1436337 160018 7TH ST W 42.0550319 -93.89392515 160018 7TH ST W 42.055571 -93.83340763 160026 E41 / 210TH W 42.05573635 -93.91885819 160002 E41 / 216TH W 42.05573635 -93.91885819 160002 E41 / 216TH W 42.0559059 -93.9853854 160026 E41 / 216TH W 42.0599059 -93.14612087 160025 EISENHOW- W <td>City</td> <td></td> <td></td> <td></td> <td></td> <td>Beaver</td> <td>Boone</td> <td>Boone</td> <td>Boone</td> <td></td> <td></td> <td></td> <td></td> <td></td> <td>Boone</td> <td>Boone</td> <td>Boone</td> <td></td> <td></td> <td></td> <td></td>	City					Beaver	Boone	Boone	Boone						Boone	Boone	Boone				
Latitude Longitude Object ID Route 42.03691595 -94.12655309 160304 217TH ST 42.0348289 -94.04438204 160116 219TH ST 42.03510417 -93.77479841 160050 220TH ST 42.03510417 -93.77479841 160050 220TH ST 42.03510417 -93.77479841 160050 220TH ST 42.0354657 -93.77479841 160050 220TH ST 42.03304657 -93.77479841 160050 220TH ST 42.06304657 -93.90214629 160011 7TH ST 42.06304657 -93.90214629 160010 7TH ST 42.06304657 -93.89392515 160011 7TH ST 42.06304657 -93.89392545 160020 E41 / 210TH 42.05573635 -93.91885819 160020 E41 / 210TH 42.05573635 -93.98538354 160028 EISENHOW- 42.05509059 -93.86521855 160025 EAVE 42.0549966 -93.85510521 160028 EISENHOW- <tr< td=""><td>County</td><td>BOONE</td><td>BOONE</td><td>BOONE</td><td>BOONE</td><td>BOONE</td><td>BOONE</td><td>BOONE</td><td>BOONE</td><td>BOONE</td><td>BOONE</td><td>BOONE</td><td>BOONE</td><td>BOONE</td><td>BOONE</td><td>BOONE</td><td>BOONE</td><td>BOONE</td><td>BOONE</td><td>BOONE</td><td>BOONE</td></tr<>	County	BOONE	BOONE	BOONE	BOONE	BOONE	BOONE	BOONE	BOONE	BOONE	BOONE	BOONE	BOONE	BOONE	BOONE	BOONE	BOONE	BOONE	BOONE	BOONE	BOONE
Latitude Longitude Object ID 42.03691595 -94.12655309 160304 42.03488289 -94.04438204 16016 42.03488289 -94.04438204 16016 42.03510427 -93.77479841 160050 42.03510411 -93.7582029 160051 42.03510411 -93.7582029 160051 42.03496251 -93.71979172 160053 42.03496251 -93.8979659 160011 42.0630319 -93.8979659 160018 42.05573635 -93.91885819 160020 42.05573635 -93.91885819 160028 42.05573635 -93.91885819 160028 42.05572899 -93.98538354 16028 42.05722899 -93.85510521 160025 42.05722899 -93.85510521 160101 42.0349966 -94.12431395 160105 42.0349822 -94.04851162 160117	Direction W	>	>	*	*	*	*	*	*	>	*	%	>	>	*	*	*	*	*	>	*
Latitude Longitude 42.03691595 -94.12655309 42.03488289 -94.04438204 42.03510427 -93.77479841 42.03510411 -93.7582029 42.03684539 -94.14363337 42.03684539 -94.14363337 42.0630319 -93.89392515 42.0630319 -93.89392515 42.06303338 -93.88079659 42.063034957 -93.83639574 42.05573635 -93.91885819 42.05573635 -93.95208366 42.059059 -93.87903581 42.059059 -93.87903581 42.059059 -93.87903581 42.0549966 -94.12431395 42.0349966 -94.12431395 42.03498822 -94.10804304	Route 217TH ST	219TH ST	220ТН ST	220TH ST	220ТН ST	3RD ST	7TH ST	7TH ST	7TH ST	E41 / 210TH ST	E41 / 210TH ST	E41 / 216TH DR	E41 / 216TH DR	E41 / 216TH DR	EISENHOW- ER AVE	EISENHOW- ER AVE	EISENHOW- ER AVE	US 30	US 30	US 30	US 30 / US 169
Latitude 42.03691595 42.03488289 42.03488289 42.03510411 42.03510427 42.03684539 42.03684539 42.06303338 42.06303338 42.06573635 42.05573635 42.059059 42.05722899 42.05722899 42.03499757 42.0349822 42.0349822	<i>Object ID</i> 160304	160116	160050	160051	160053	160306	160007	160011	160018	160250	160033	160002	160281	160284	160021	160025	160028	160101	160105	160435	160117
	Longitude -94.12655309	-94.04438204	-93.77479841	-93.7582029	-93.71979172	-94.14363337	-93.90214629	-93.89392515	-93.88079659	-93.83340763	-93.83639574	-93.91885819	-93.95208366	-93.98538354	-93.87903581	-93.86521855	-93.85510521	-94.14612087	-94.12431395	-94.10804304	-94.04851162
Field verified	Latitude 42.03691595	42.03488289	42.03510427	42.03510411	42.03496251	42.03684539	42.06304657	42.0630319	42.06303338	42.055571	42.05619957	42.05573635	42.03746344	42.03844397	42.0599059	42.0600185	42.05722899	42.03499757	42.0349966	42.0349822	42.03318836
	Status Field veri-	Field veri- fied	Field veri- fied	Field verified	Field veri- fied	Field verified	Field verified	Field verified	Field verified	Field verified	Replace damaged/ missing sign	Field veri- fied	Field verified	Field verified	Field verified	Field verified	Field verified	Field verified	Field verified	Field verified	Field veri- fied

1.000 1.00	<u> </u>								ر . ح				<u> </u>			<u> </u>	450	· ··ap	
Latitude Langtrude Object ID Route Direction County City Spine Spine Clode Number 6.059401233 93.9034795 160004 Number Direction Spine Liht Code Number 6.059401233 93.9034795 160013 WALNUT W BOONE Opene Spine Liht Code 6.05930932 94.02701638 16013 WALNUT W BOONE Opene Spine Liht Code 42.05930245 94.02701638 160722 2107H ST E CARROLL Raiston Lopp Liht Liht 42.0693726 94.62016271 160722 2107H ST E CARROLL Grade Spine Liht Liht 42.0693726 94.62016271 160722 2107H ST E CARROLL Grade Spine Liht Liht 42.0693726 94.62016271 160722 2107H ST E CARROLL Grade Spine Lih	Comments	Larrow						Rarrow				Larrow			Up arrow				Dbl arrow
Latitude Longitude Object 10 Route Direction Country City Spine Code 42.05940233 -93-40795 160004 WAAAME W BOONE BOONE Spine LiH-5 42.05940233 -93-407916634 160113 WAAAMIT W BOONE Ogden Spine LiH-5 42.03936929 -94-07916634 160113 WAAAMIT W BOONE Ogden Spine LiH-5 42.04937276 160782 210TH ST E CARROLL Ralston LiH-5 LiH-1 42.0497276 161137 210TH ST E CARROLL Ralston Spine LiH-5 42.0497276 161137 210TH ST E CARROLL Ralston Spine LiH-1 42.0497276 161137 210TH ST E CARROLL Ralston Spine LiH-5 42.0497276 161138 WAAAMIT W E CARROLL Ralston LiH-5 42.0497276	Ameri- cas_b																		
Latitude Longitude Object 1D Route Direction County City Spine Spine 42.0594023 43.9344795 160004 W.MAMIT W BOONE Boone Spine LIH-S 42.03936925 94.02715654 160113 W.MAMUT W BOONE Ogden Spine LIH-S 42.03936925 94.02715654 160113 W.MAMUT W BOONE Ogden Spine LIH-S 42.049765 160113 W.MAMUT W BOONE Ogden Spine LIH-S 42.049765 160178 2017H ST E CARROLL Raiston Loop 42.0497756 160782 2107H ST E CARROLL Goden Spine LIH-S 42.0497736 94.505649 160782 2107H ST E CARROLL Goden Spine LIH-S 42.0497786 94.650649 160768 3RD ST E CARROLL Garroll Spine LIH-S	Loop																		
Latitude Langitude Object ID Route Direction Control GFV pp 42.05940233 -93.90344795 160004 W.MAMIE W BOONE Boone Spine 42.03936932 -94.03715654 160004 W.MAMINT W BOONE Ogden Spine 42.03936932 -94.03016271 160288 W.WALNUT W BOONE Ogden Spine 42.048765 -94.63016271 160788 V.WALNUT W BOONE Ogden Spine 42.048765 -94.63016271 160788 W.WALNUT W BOONE Ogden Spine 42.0487659 -94.63016271 160788 V.WALNUT W BOONE Ogden Spine 42.0487696 -94.63016271 160788 V.WALNUT W BOONE Ogden Spine 42.0487696 -94.6301779 160762 210TH ST E CARROLL Raiston Spine 42.06877607 -94.8772978 160768 3RD ST	apo)			LIH-L- M6-6(L)	LIH-L	LIH-L	LIH-L												
Lotitude Longitude Object ID Route Direction County City 42.05940233 -93.90347995 160004 WAAMIE WAAMIE W BOONE Boone 42.03936292 -94.03715654 160113 WALNUT W BOONE Ogden 42.03936295 -94.03016271 160782 210TH ST E CARROLL Raiston 42.0497696 -94.72786467 161137 210TH ST E CARROLL Raiston 42.0497696 -94.63016271 160762 200TH ST E CARROLL Garoll 42.06379641 -94.63013729 160766 3RD ST E CARROLL Garoll 42.06379641 -94.63013729 160866 3RD ST E CARROLL Garoll 42.06410113 -94.87953268 160868 3RD ST E CARROLL Garoll 42.0641014 -94.87953268 160868 3RD ST E CARROLL Garoll 42.0647626 -94.99415446 1	Spine Code LIH-S	LIH-S- M6-1(L)	S-HI7					LIH-S- M6-1(R)	LIH-S- M6-6(L)	CIH-S	S-HI7	LIH-S- M6-1(L)	S-HI7	S-HI7	LIH-S- M6-1(S)	CIH-S	CIH-S	CIH-S	LIH- S-M6-4
Latitude Longitude Object ID Route Direction County 42.05940233 -93.90344795 160004 W.MAMIE W. MAMIE W. MAMIE W. MAMIE BOONE 42.03936295 -94.03715654 160113 W. WALNUT W. BOONE BOONE 42.03936295 -94.02901638 160288 W. WALNUT W. BOONE BOONE 42.048765 -94.63016271 160782 210TH ST E CARROLL 42.0487659 -94.63016271 160782 210TH ST E CARROLL 42.04972736 -94.63013729 160762 200TH ST E CARROLL 42.06379641 -94.63013729 160768 3RD ST E CARROLL 42.06379641 -94.87753268 160866 3RD ST E CARROLL 42.06416326 -94.9941544 160868 BS J RD E CARROLL 42.06480628 -94.9941548 160865 E35.730TH E CARROLL 42.06480628 -95.09075224 160885	Spine or Loop Spine	Spine	Spine	Loop	Loop	Loop	Loop	Spine	Spine	Spine	Spine	Spine	Spine	Spine	Spine	Spine	Spine	Spine	Spine
Latitude Longitude Object ID Route Direction 42.05940233 -93.90344795 160004 W MAMIR W 42.03936932 -94.03715654 160113 W MALNUT W 42.03936295 -94.02901638 160288 W WALNUT W 42.048765 -94.02901638 160782 210TH ST E 42.048765 -94.63013729 160762 200TH ST E 42.06379641 -94.6305491 160762 200TH ST E 42.06379641 -94.6305491 160866 3RD ST E 42.06379641 -94.877593268 160868 3RD ST E 42.06416326 -94.99163589 160865 E35.73RDT E 42.06480628 -95.09075224 160848 E35/200TH E <th>City Boone</th> <td>Ogden</td> <td>Ogden</td> <td>Ralston</td> <td></td> <td></td> <td>Glidden</td> <td></td> <td>Ralston</td> <td>Carroll</td> <td>Carroll</td> <td>Carroll</td> <td></td> <td></td> <td>Carroll</td> <td></td> <td></td> <td></td> <td></td>	City Boone	Ogden	Ogden	Ralston			Glidden		Ralston	Carroll	Carroll	Carroll			Carroll				
Latitude Longitude Object ID Route 42.05940233 -93.90344795 160004 W MAMIE 42.05940233 -93.90344795 160004 W MAMIE 42.03936295 -94.02901638 160288 W WALNUT 5T 42.048765 -94.02901638 160288 W WALNUT 42.048765 -94.02901638 160782 210TH ST 42.048765 -94.63016271 160782 210TH ST 42.04912736 -94.63013729 160762 200TH ST 42.06379641 -94.63013729 160768 210TH ST 42.06379641 -94.63013729 160768 210TH ST 42.06378647 -94.87719932 160866 3RD ST 42.06378647 -94.87729781 160868 3RD ST 42.06378652 -94.91635859 160865 E35.720TH 42.06445184 -95.03286481 160865 E35.720TH 42.06445184 -95.03286481 160856 E35.720TH 42.06414917 -94.95523095 160859 E35.720TH	County	BOONE	BOONE	CARROLL	CARROLL	CARROLL	CARROLL	CARROLL	CARROLL	CARROLL	CARROLL	CARROLL	CARROLL	CARROLL	CARROLL	CARROLL	CARROLL	CARROLL	CARROLL
Latitude Longitude Object ID 42.05940233 -93.90344795 160004 42.03936932 -94.03715654 160113 42.03936295 -94.02901638 160288 42.048765 -94.03715654 160113 42.048765 -94.03016271 160782 42.048765 -94.63016271 160782 42.048769 -94.6301372 160866 42.06313464 -94.6305491 160762 42.06379641 -94.6305491 160868 42.06379641 -94.87719932 160866 42.06410113 -94.87553268 160865 42.06416326 -94.99415446 160865 42.06416326 -94.91635859 160865 42.06445862 -94.91635859 160865 42.06480628 -95.09075224 160856 42.06445184 -95.03286481 160859 42.06414917 -94.95523095 160859 42.05403081 -94.63048287 160773	Direction W	*	*	ш	ш	ш	ш	ш	ш	ш	ш	ш	ш	ш	ш	П	ш	ш	ш
Latitude Longitude 42.05940233 -93.90344795 42.03936932 -94.02901638 42.03936295 -94.02901638 42.048765 -94.63016271 42.048765 -94.63016271 42.048765 -94.63016271 42.048765 -94.63013729 42.0487596 -94.63013729 42.06379641 -94.87729781 42.06378622 -94.9487553268 42.06378622 -94.949755328 42.06378622 -94.948755328 42.06378622 -94.948755328 42.06416326 -94.948755328 42.06480628 -95.09075224 42.06445184 -95.03286481 42.06444917 -94.63048287	Route W MAMIE EISENHOW- ER AVE	W WALNUT ST	W WALNUT ST	210TH ST	210TH ST	210TH ST	N33	200ТН ST	210TH ST	3RD ST	3RD ST	3RD ST	E35	E35	E35 / 3RD ST	E35/200TH ST	E35/200TH ST	E35/200TH ST	US 30
Latitude 42.05940233 42.03936932 42.03936295 42.048765 42.04978604 42.04978604 42.04978604 42.06379641 42.06379674 42.06378622 42.06378622 42.06416326 42.06416326 42.06416326 42.06416327 42.06416326 42.06416327 42.06416327 42.06416327 42.064163767 42.06416378 42.06416378 42.06416378 42.06416378	<i>Object ID</i> 160004	160113	160288	160782	161137	161141		160762	160768	160866	160868	160869	160858	160862	160865	160848	160856	160859	160773
	Longitude -93.90344795	-94.03715654	-94.02901638	-94.63016271	-94.72786467	-94.68200656	-94.72994685	-94.6305491	-94.63013729	-94.87719932	-94.87553268	-94.87229781	-94.99415446	-94.91635859	-94.87955985	-95.09075224	-95.03286481	-94.95523095	-94.63048287
Field verified Mesplace damaged/ missing sign Field verified	Latitude 42.05940233	42.03936932	42.03936295	42.048765	42.04928604	42.04912736	42.06387039	42.06313464	42.04875996	42.06379641	42.06410113	42.06328457	42.06416326	42.06378622	42.06379674	42.06480628	42.06445184	42.06414917	42.05403081
	Status Field verified	Field veri- fied	Field verified	Field veri- fied	Field veri- fied	Field verified	Field veri- fied	Field verified	Field veri- fied	Field verified	Replace damaged/ missing sign	Replace damaged/ missing sign	Replace damaged/ missing sign	Field veri- fied					

	<u> </u>	<u> </u>							٠,			55			2		2-		чРЭ
Comments				Diagram arrow		Up and r arrow						Damaged, bends	L arrow		Rarrow	Rarrow	Dbl arrow	Dbl arrow	
Ameri- cas_b																			
Loop Number																			
Loop											LIH-L	LIH-L	LIH-L- M6-1(L)						
Spine Code	LIH-S	S-HI7	S-HI7	LIH-S- M6-2(R)	S-HI7	LIH-S- M6-6(R)	S-HI7	CIH-S	S-HI7	CIH-S				CIH-S	LIH-S- M6-1(R)	LIH-S- M6-1(R)	LIH- S-M6-4	LIH- S-M6-4	CIH-S
Spine or Loop	Spine	Spine	Spine	Loop	Loop	Loop	Spine	Spine	Spine	Spine	Spine	Spine							
City					Carroll	Carroll	Carroll	Carroll	Glidden	Glidden	Glidden	Glidden	Glidden			Carroll		Carroll	Carroll
County	CARROLL	CARROLL	CARROLL	CARROLL	CARROLL	CARROLL	CARROLL	CARROLL	CARROLL	CARROLL	CARROLL	CARROLL							
Direction	П	Е	Е	Е	П	П	ш	ш	П	ш	z	z	z	z	z	z	z	z	NE
Route	US 30	US 30	US 30	US 30	US 30 / 6TH ST	US 30 / 9TH ST	US 30 / 9ТН ST	IDAHO ST	N44 / IDA- HO ST	US 30 / 9TH ST	ASPEN AVE	ASPEN AVE	CARROLL ST	N33	US 71	N CARROLL ST			
Object ID	160883	160891	160893	160895	160874	160877	160881	160878	160886	160888		161139	160887	160850	160851	160873	160882	160863	160870
Longitude	-94.82158981	-94.78305135	-94.68622643	-94.64610826	-94.86925296	-94.87110026	-94.8460814	-94.86105859	-94.72821365	-94.72511354	-94.72920656	-94.72845152	-94.72825325	-95.09151525	-95.09135096	-94.87007818	-94.82263404	-94.87830394	-94.87104177
Latitude	42.06363377	42.06357318	42.06350679	42.06330997	42.06580063	42.06645303	42.06394503	42.06401775	42.06377147	42.06374335	42.06349603	42.05055631	42.06441111	42.06581983	42.07238723	42.06554878	42.06276426	42.06359387	42.06398987
Status	Field veri- fied	Replace damaged/ missing sign	Field veri- fied	Field veri- fied	Field veri- fied	Replace damaged/ missing sign	Field veri- fied	Replace damaged/ missing sign											

Comments		Larrow		Rarrow		Dbl arrow					Dbl arrow	Rarrow								
Ameri- cas_b																				
Loop Number																				
ooo Goob	LIH-L	LIH-L- M6-1(L)										LIH-L- M6-1(R)	LIH-L							
Spine Code				LIH-S- M6-1(R)	S-HI7	LIH- S-M6-4	S-HI7	S-HI7	S-HI7	S-HI7	LIH- S-M6-4			CIH-S	S-HI7	S-HI7	S-HI7	S-HI7	S-HI7	LIH-S- M6-1(R)
Spine or Loop	Loop	Loop	Loop	Spine	Spine	Spine	Spine	Spine	Spine	Spine	Spine	Loop	Loop	Spine	Spine	Spine	Spine	Spine	Spine	Spine
City	Glidden	Glidden		Carroll	Carroll						Carroll	Glidden		Westside		Carroll	Carroll			
County	CARROLL	CARROLL	CARROLL	CARROLL	CARROLL	CARROLL	CARROLL	CARROLL	CARROLL	CARROLL	CARROLL	CARROLL	CARROLL	CARROLL	CARROLL	CARROLL	CARROLL	CARROLL	CARROLL	CARROLL
Direction	S	S	S	S	S	S	S	s	S	S	s	*	>	>	>	*	>	>	>	>
Route	IDAHO ST	N44 / COL- ORADO ST	N58	CARROLL ST	CARROLL ST	N41	N58	N58	N58	N58	US 71	210TH ST	210TH ST	1ST ST	200ТН ST	3RD ST	3RD ST	E 35	E35	E35/200TH ST
Object ID		161136	160766	160871	160876	160885	160764	160765	160772	160774	160864	161138	161140		160761	160867	160872	160857	160860	160849
Longitude	-94.72950697	-94.72929096	-94.62949138	-94.87151683	-94.8708041	-94.72648873	-94.62943616	-94.62948163	-94.62943957	-94.62938954	-94.87891194	-94.72782549	-94.68275778	-95.10148443	-94.63068339	-94.87601512	-94.87220178	-94.99588228	-94.9567322	-95.09090781
Latitude	42.0634801	42.05058851	42.05004951	42.064259	42.06581648	42.06550323	42.06227263	42.05004495	42.05474924	42.05232606	42.06493232	42.04994407	42.04965146	42.07574072	42.06384074	42.06470418	42.06395503	42.06474632	42.06456446	42.06502532
Status	Field veri- fied	Field veri- fied	Field veri- fied	Field veri- fied	Field veri- fied	Field veri- fied	Field veri- fied	Field veri- fied	Field veri- fied	Field verified	Field verified	Field verified	Field verified	Replace damaged/ missing sign	Field verified	Field verified	Field verified	Field verified	Field verified	Replace damaged/ missing sign

Comments							Larrow		Slightly bent							Bent	INSTALL ON UTILI- TY POLE	
Ameri- cas_b																		
Loop																		
Loop																		
Spine Code	S-HI7	S-HI7	S-HI7	CIH-S	S-HI7	CIH-S	LIH-S- M6-1(L)	CIH-S	CIH-S	CIH-S	S-HI7	LIH-S- M6-1(R)	CIH-S	CIH-S	S-HI7	LIH-S- M6-1(R)	CIH-S	CIH-S
Spine or Loop	Spine	Spine	Spine	Spine	Spine	Spine	Spine	Spine	Spine	Spine	Spine	Spine	Spine	Spine	Spine	Spine	Spine	Spine
City							Carroll	Carroll	Carroll	Glidden	Carroll					Lowden	Lowden	Lowden
County	CARROLL	CARROLL	CARROLL	CARROLL	CARROLL	CARROLL	CARROLL	CARROLL	CARROLL	CARROLL	CARROLL	CEDAR	CEDAR	CEDAR	CEDAR	CEDAR	CEDAR	CEDAR
Direction	*	*	*	*	*	*	М	Ж	W	×	W	ш	Е	Е	ш	Е	Е	Е
Route	E35/200TH ST	E35/200TH ST	US 30	US 30	US 30	US 30	US 30 / 6TH ST	US 30 / 6ТН ST	US 30 / 6TH ST	US 30 / 9TH ST	W 3RD ST	150ТН	150ТН	150ТН	155TH	155ТН	MAIN ST	MAIN ST
Object ID	160855	160861	160884	160890	160892	160894	160875	160879	160880	160889		160458	160463	160464	160457	160447	160449	160443
Longitude	-95.03529707	-94.91815209	-94.82422721	-94.78468355	-94.68790857	-94.64614585	-94.86902243	-94.86102932	-94.84613397	-94.72988226	-94.87791896	-90.97553167	-91.01332362	-91.05224196	-90.94969525	-90.92851639	-90.92625327	-90.91661811
Latitude	42.06487252	42.06422882	42.06441685	42.0642068	42.06419243	42.06391933	42.06643825	42.06437251	42.06452327	42.06433236	42.06424475	41.87344136	41.87349267	41.87370664	41.86602207	41.86613328	41.85749619	41.85528217
Status	Replace damaged/ missing sign	Replace damaged/ missing sign	Field verified	Replace damaged/ missing sign	Field verified	Replace damaged/ missing sign												

							1001				<u> </u>)	150 /	na	1
Comments							INSTALL ON EX LIGHT POLE									INSTALL NORTH OF R/R LINE		INSTALL SOUTH OF 3RD ST
Ameri- cas_b																		
Loop Number																		
apo)																		
Spine Code	LIH-S- M6-1(L)	LIH-S- M6-1(L)	CIH-S	S-HI7	LIH-S- M6-1(L)	S-HI7	S-HI7	S-HI7	S-HI1	LIH-S- M6-6(L)	LIH-S- M6-1(L)	CIH-S	S-HI7	LIH-S- M6-1(L)	LIH- S-M6-4	CIH-S	S-HI7	LIH-S- M6-6(R)
Spine or Loop	Spine	Spine	Spine	Spine	Spine	Spine	Spine	Spine	Spine	Spine	Spine	Spine	Spine	Spine	Spine	Spine	Spine	Spine
City							Clarence		Stanwood					Clarence			Lowden	Lowden
County	CEDAR	CEDAR	CEDAR	CEDAR	CEDAR	CEDAR	CEDAR	CEDAR	CEDAR	CEDAR	CEDAR	CEDAR	CEDAR	CEDAR	CEDAR	CEDAR	CEDAR	CEDAR
Direction	Е	Е	В	Ш	В	В	Э	Ы	ш	Е	Е	Е	Е	z	z	z	z	z
Route	OLD LINCOLN HIGHWAY	AWAX FINCOLN OLD	YAWHƏLI LINCOLN OLD	OLD LINCOLN HIGHWAY	US 30	0E SN	0E SN	0E SN	08 SU	0E SN	08 30	0E SN	0E SN	7TH AVE / X64	IA38	VERMONT / OLD LINCOLN HIGHWAY	WASHING- TON AVE	WASHING- TON AVE
Object ID	160456	160478	160479	160483	160454	160459	160469	160472	160474	160476	160482	160486	160669	160467	160488	160455	160492	160493
Longitude	-90.95316709	-91.2227082	-91.26497417	-91.3104179	-90.95859559	-90.97372725	-91.05594697	-91.13107358	-91.15821868	-91.22292905	-91.3132173	-91.21918596	-91.08324611	-91.05426627	-91.13204765	-90.95589064	-90.92659995	-90.92660531
Latitude	41.86626873	41.89517781	41.90711415	41.91763309	41.86769619	41.87334285	41.88841577	41.88813372	41.88816963	41.894488	41.91733962	41.89241638	41.8883729	41.88798624	41.88739079	41.86717658	41.85816742	41.85692034
Status	Field verified	Field verified	Field verified	Field verified	Field verified	Field verified	Field verified	Field verified	Field verified	Field verified	Field verified	Field verified	Field verified	Field verified	Field verified	Field	Field verified	Field verified

	<u> </u>						٠ ر		5	, ,			.2		<u> </u>		<u> </u>
Comments					INSTALL W/EX ASSEMBLY AT SOUTH SIDE OF US 30-IA												
Ameri- cas_b																	
Loop Number																	
apo) doo7																	
Spine Code	LIH-S	LIH-S- M6-1(L)	LIH-S	S-HI7	LIH- S-M6-4	CIH-S	LIH-S- M6-1(L)	LIH-S- M6-1(L)	S-HI7	CIH-S	S-HI7	LIH-S- M6-1(R)	S-HI7	LIH-S- M6-1(R)	S-HI7	LIH-S- M6-1(R)	LIH-S- M6-1(L)
Spine or Loop	Spine	Spine	Spine	Spine	Spine	Spine	Spine	Spine	Spine	Spine	Spine	Spine	Spine	Spine	Spine	Spine	Spine
City		Lowden		Clarence	Stanwood		Lowden		Lowden						Lowden	Lowden	
County	CEDAR	CEDAR	CEDAR	CEDAR	CEDAR	CEDAR	CEDAR	CEDAR	CEDAR	CEDAR	CEDAR	CEDAR	CEDAR	CEDAR	CEDAR	CEDAR	CEDAR
Direction	z	z	WN	S	s	S	S	S	S	*	М	*	W	*	*	*	*
Route	X64	Y24 / WASH- INGTON AVE	OLD LINCOLN HIGHWAY	7TH AVE / X64	US 30 -IA38	VERMONT / OLD LINCOLN HIGHWAY	WASHING- TON AVE	X64	Y24 / WASH- INGTON AVE	150ТН	150ТН	150ТН	155TH	155ТН	MAIN ST	MAIN ST	OLD LINCOLN HIGHWAY
Object ID	160490	160448	160477	160470	160487	160452	160445	160466	160491	160461	160462	160465	160446	160450	160442	160444	160451
Longitude	-91.0541504	-90.92675108	-91.22244207	-91.05513595	-91.15165361	-90.95675887	-90.92690304	-91.05494721	-90.92761359	-90.97766976	-91.01624056	-91.05260765	-90.92836153	-90.95172621	-90.91766626	-90.92633642	-90.95550957
Latitude	41.87562851	41.86544471	41.89595683	41.88768754	41.88774436	41.86791228	41.85823235	41.87567105	41.86495247	41.87400528	41.87422265	41.87433099	41.86656395	41.86660892	41.85612328	41.85771444	41.86787058
Status	Field verified	Field verified	Field verified	Field verified	Replace damaged/ missing sign	Replace damaged/ missing sign	Field verified	Replace damaged/ missing sign	Field verified	Field verified	Field verified	Field verified	Field verified	Field verified	Field verified	Field verified	Field verified

Comments				INSTALL ON EX LIGHT POLE															
Ameri- cas_b																			
Loop Number																			
apo) doo7														т-нп	7-НП	T-HIT	T-HI-T	T-HI7	LIH-L- M6-1(R)
Spine Code	LIH-S	LIH-S- M6-1(R)	LIH-S- M6-1(L)	S-HI7	LIH-S	CIH-S	LIH-S- M6-1(R)	S-HI7	LIH-S- M6-6(R)	LIH-S- M6-6(L)	CIH-S	LIH-S- M6-1(R)	LIH-S						
Spine or Loop	Spine	Spine	Spine	Spine	Spine	Spine	Spine	Spine	Spine	Spine	Spine	Spine	Spine	Соор	Соор	Loop	Loop	Loop	Loop
City				Clarence						Clarence				Clinton	Clinton			Clinton	Clinton
County	CEDAR	CEDAR	CEDAR	CEDAR	CEDAR	CEDAR	CEDAR	CEDAR	CEDAR	CEDAR	CEDAR	CEDAR	CEDAR	CLINTON	CLINTON	CLINTON	CLINTON	CLINTON	CLINTON
Direction	М	М	М	М	W	М	W	М	*	W	М	М	W	Е	ш	ш	ш	П	В
Route	OLD LINCOLN HIGHWAY	OLD LINCOLN HIGHWAY	US 30	US 30	US 30	US 30	US 30	US 30	US 30	US 30	US 30	US 30	US 30	13TH AVE N	13TH AVE N	220TH ST	220TH ST	23RD AVE N	24TH AVE N
Object ID	160480	160484	160460	160468	160471	160473	160475	160481	160485	160489	160494	160497	160668	160140	160163	160185	160189	160400	160083
Longitude	-91.26495983	-91.3112573	-90.95851112	-91.05600391	-91.13337631	-91.15835624	-91.21922385	-91.31358258	-91.31082055	-91.05296621	-91.36447098	-91.36453929	-91.08515543	-90.20556852	-90.22692258	-90.35212314	-90.27196137	-90.17463326	-90.1752724
Latitude	41.90782701	41.91830233	41.86852182	41.88910308	41.8887028	41.88877191	41.89320527	41.91809248	41.91721878	41.88899444	41.91798823	41.9186468	41.88901042	41.85918824	41.85898194	41.85880041	41.85886268	41.87022794	41.87142268
Status	Field verified	Field verified	Field verified	Field verified	Field verified	Field verified	Field verified	Field verified	Field verified	Field verified	Field verified	Field verified	Field verified	Field verified	Field verified	Field verified	Field verified	Replace damaged/ missing sign	Field verified

Comments	GRR - IN- STALL ON EX UTILTIY POLE					GRR				GRR									
Ameri- cas_b																			
Loop Number																			
Loop	LIH-L- M6-1(R)	LIH-L- M6-2(R)	LIH-L- M6-1(L)																
Spine Code				S-HI7	LIH-S- M6-1(L)	S-HI7	CIH-S	CIH-S	CIH-S	LIH- S-M6-4	LIH- S-M4-6	LIH-S- M6-1(R)	S-HI7	LIH-S- M6-1(L)	S-HI7	LIH-S- M6-1(L)	CIH-S	S-HI7	LIH-S- M6-1(R)
Spine or Loop	Loop	Loop	Loop	Spine	Spine	Spine	Spine	Spine	Spine	Spine	Spine	Spine	Spine	Spine	Spine	Spine	Spine	Spine	Spine
City	Clinton			De Witt	De Witt	Clinton	De Witt	De Witt	De Witt	Clinton	Clinton	Wheatland							
County	CLINTON	CLINTON	CLINTON	CLINTON	CLINTON	CLINTON	CLINTON	CLINTON	CLINTON	CLINTON	CLINTON	CLINTON	CLINTON	CLINTON	CLINTON	CLINTON	CLINTON	CLINTON	CLINTON
Direction	Е	ш	ш	П	ш	Ш	ш	ш	Е	ш	ш	ш	ш	ш	ш	ш	ш	ш	E
Route	24TH AVE N	US 30	US 30 EXIT RAMP	10TH ST	10TH ST	11TH AVE S	11TH ST	11TH ST	11TH ST	13TH AVE N	19TH AVE N	233RD ST	233RD ST	235ТН ST	235ТН ST	243RD ST	245TH ST	245TH ST	245TH ST
Object ID	160085	160196	160197	160222	160223	160133	160225	160353	160220	160098		160227	160257	160256	160260	160328	160218	160277	160321
Longitude	-90.17937315	-90.36027805	-90.35563128	-90.54555344	-90.5383562	-90.19409489	-90.53623138	-90.56486075	-90.54801822	-90.18592356	-90.17823815	-90.84579017	-90.85358523	-90.85552422	-90.89463111	-90.63180482	-90.51038824	-90.75148949	-90.72535302
Latitude	41.8722971	41.81527601	41.81400146	41.82497695	41.82492404	41.83384212	41.82590975	41.8253076	41.82568796	41.8585099	41.86539821	41.83636386	41.83653927	41.8369552	41.84770815	41.82409391	41.82421751	41.82173343	41.82161034
Status	Field verified	Field verified	Field verified	Field verified	Field verified	Field verified	Field verified	Field verified	Replace damaged/ missing sign	Field verified	Replace damaged/ missing sign								

		PCIII						-			<u> </u>								up	
Comments		Shot & crooked	GRR									GRR					Up & l			
Ameri- cas_b																				
Loop																				
apo)																				
Spine Code	CIH-S	LIH-S- M6-1(L)	LIH-S- M6-1(L)	LIH-S- M6-1(L)	LIH-S- M6-1(L)	LIH-S- M6-1(R)	S-HI7	LIH-S- M6-1(R)	LIH-S- M6-1(L)	CIH-S	S-HI7	CIH-S	LIH-S- M6-1(L)	LIH-S- M6-1(R)	S-HI7	CIH-S	LIH-S- M6-6(L)	CIH-S	LIH-S- M6-1(R)	LIH-S- M6-1(L)
Spine or Loop	Spine	Spine	Spine	Spine	Spine	Spine	Spine	Spine	Spine	Spine	Spine	Spine	Spine	Spine	Spine	Spine	Spine	Spine	Spine	Spine
City			Clinton	Grand Mound	Grand Mound	Calamus	Clinton	Calamus	Grand Mound		Camanche	Clinton		Calamus					Wheatland	Wheatland
County	CLINTON	CLINTON	CLINTON	CLINTON	CLINTON	CLINTON	CLINTON	CLINTON	CLINTON	CLINTON	CLINTON	CLINTON	CLINTON	CLINTON	CLINTON	CLINTON	CLINTON	CLINTON	CLINTON	CLINTON
Direction	Е	П	П	ш	Е	Е	Е	ш	ш	ш	ш	ш	ш	ш	Е	Е	ш	В	ш	П
Route	250TH ST	250ТН ST	7TH AVE S	CLINTON ST	FULTON ST	GROVE ST	IA 136	SPRING ST	SUNNYSIDE ST	US 30	0S 30	US 30	US 30	VINE ST W	WASHING- TON ST E					
Object ID	160314	160315	160135	160326	160324	160274	160091	160269	160322	160199	160200	160203	160216	160266	160329	160352	160500	160262	160230	160251
Longitude	-90.72121926	-90.6669692	-90.18878706	-90.64331174	-90.64529655	-90.75341361	-90.18161175	-90.75971927	-90.65468681	-90.34952573	-90.29452398	-90.24088787	-90.45201659	-90.76373605	-90.62991377	-90.57718962	-90.79409578	-90.78769976	-90.84376383	-90.83664728
Latitude	41.81427195	41.81432977	41.8386589	41.82410895	41.82278699	41.8240788	41.86571636	41.82723337	41.82151716	41.81524317	41.81493744	41.81524234	41.81504189	41.82895435	41.82444811	41.82525004	41.82918698	41.82912623	41.83423612	41.83206488
Status	Field verified	Replace damaged/ missing sign	Field verified	Replace damaged/ missing sign	Field verified	Field verified														

	<u> </u>			<u> </u>	111011				<u> </u>	, ,	aria i		,	.5		<u>up</u>	
Comments			GRR	GRR	GRR - IN- STALL ON EX TRAF- FIC ARM ASSEMBLY												
Ameri- cas_b																	
Loop Number																	
ooo Goob	LIH-L- M6-1(L)	LIH- L-M6-4	LIH-L	LIH-L	LIH-L- M6-1(L)	LIH-L	LIH-L- M6-1(R)										
Spine Code								LIH-S- M6-1(L)	LIH-S- M6-1(L)	LIH-S- M6-1(R)	S-HI7	LIH-S- M6-1(L)	LIH-S- M6-1(R)	LIH-S- M6-1(R)	LIH-S- M6-1(R)	LIH-S- M6-1(R)	LIH-S- M6-1(R)
Spine or Loop	Loop	Loop	Loop	Loop	Loop	Loop	Loop	Spine	Spine	Spine	Spine	Spine	Spine	Spine	Spine	Spine	Spine
City	Clinton	Clinton	Clinton	Clinton	Clinton					Grand Mound	Grand Mound	Calamus	De Witt	Wheatland	Calamus	Grand Mound	Grand Mound
County	CLINTON	CLINTON	CLINTON	CLINTON	CLINTON	CLINTON	CLINTON	CLINTON	CLINTON	CLINTON	CLINTON	CLINTON	CLINTON	CLINTON	CLINTON	CLINTON	CLINTON
Direction	z	z	z	z	z	z	z	z	z	z	z	z	z	z	z	Z	Z
Route	LEVEE ROAD	MILL CREEK PKWY	N 2ND ST	N 2ND ST	US 67724TH AVE N/MAIN AVE	9EZ	9EZ	175TH AVE/ Y44	190ТН АУЕ	220TH AVE	220ТН АУЕ	2ND ST	5ТН АVЕ	BENNETT ST N	DAVENPORT ST	EAST ST	JENSEN ST
Object ID	160399	160162	160093	160124	160084	160192	160164	160276	160311	160317	160316	160271	160224	160252	160268	160325	160323
Longitude	-90.1739037	-90.22881489	-90.18143083	-90.18497586	-90.17963827	-90.35445731	-90.35424207	-90.75216354	-90.72296094	-90.66468297	-90.66474129	-90.7583383	-90.53698519	-90.83573905	-90.76201895	-90.64468796	-90.65393329
Latitude	41.87125855	41.85747946	41.86704307	41.8579232	41.87298819	41.81849943	41.85671806	41.82359726	41.82078825	41.82074582	41.81654595	41.82719946	41.82554792	41.83301348	41.82868922	41.82368536	41.8225339
Status	Replace damaged/ missing sign	Field verified	Field verified	Replace damaged/ missing sign	Replace damaged/ missing sign	Field verified	Field verified	Field verified	Replace damaged/ missing sign	Field verified	Replace damaged/ missing sign	Field verified	Field verified	Field verified	Field verified	Field verified	Remove sign

S	'P	P •						<u> </u>			<u> </u>			91911	<u> </u>		i
Comments			GRR	GRR	GRR - MOUNT ON LIGHT POLE		GRR	GRR					GRR	GRR			GRR
Ameri- cas_b																	
Loop Number																	
apo) doo7															LIH-L- M6-1(L)	LIH- L-M6-4	LIH-L- M6-1(R)
Spine Code	LIH-S- M6-1(R)	LIH-S- M6-1(R)	S-HI7	CIH-S	CIH-S	LIH-S- M6-1(L)	LIH- S-M6-4	LIH- S-M6-4	LIH-S- M6-1(R)	LIH-S- M6-1(L)	LIH-S- M6-1(L)	S-HI7	CIH-S	CIH-S			
Spine or Loop	Spine	Spine	Spine	Spine	Spine	Spine	Spine	Spine	Spine	Spine	Spine	Spine	Spine	Spine	Соор	Loop	Loop
City	Grand Mound	Clinton		Clinton	Clinton			Clinton	Grand Mound	Wheatland	Wheatland			Clinton	Clinton	Clinton	Clinton
County	CLINTON	CLINTON	CLINTON	CLINTON	CLINTON	CLINTON	CLINTON	CLINTON	CLINTON	CLINTON	CLINTON	CLINTON	CLINTON	CLINTON	CLINTON	CLINTON	CLINTON
Direction	z	z	z	z	z	z	z	z	z	z	z	z	NE	NE	S	S	S
Route	JENSEN ST	N 2ND ST	N 2ND ST	N 2ND ST	N 2ND ST	ROAD CON- NECTING US 30 AND 235TH ST	S 3RD ST	29 SN	WASHING- TON ST	WILLIAMS ST N	WRIGHT ST N	224	CAMANCHE AVE	CAMANCHE AVE	GRANT	MILL CREEK PKWY	N 2ND ST
Object ID	160351	160092	160126	160141	160136	160498	160134	160436	160327	160232	160228	160214	160138	160204	160398	160161	160096
Longitude	-90.65448808	-90.18203388	-90.18782317	-90.18428778	-90.1881355	-90.7918939	-90.19056559	-90.24250489	-90.64218585	-90.84246456	-90.84456846	-90.45165583	-90.20484567	-90.21824598	-90.17543745	-90.22887122	-90.18509112
Latitude	41.8226088	41.86523392	41.8473203	41.85902627	41.83946166	41.83011106	41.83825868	41.81397738	41.82420689	41.83397931	41.8362005	41.81592971	41.82757073	41.81889595	41.87070964	41.86094118	41.8592608
Status	Field verified	Field verified	Field verified	Field verified	Replace damaged/ missing sign	Field	Field verified	Field verified	Field verified	Field verified	Field verified	Field verified	Replace damaged/ missing sign	Replace damaged/ missing sign	Field verified	Field verified	Field verified

											~						<u> </u>	
Comments	GRR - IN- STALL ON EX UTILITY POLE WITH EX ASSEM- BLY														GRR	GRR	GRR	GRR - MOUNT ON LIGHT POLE
Ameri- cas_b																		
Loop Number																		
apo) doo7	UH·L	LIH-L	LIH-L															
Spine Code				LIH-S- M6-6(R)	LIH-S- M6-1(L)	LIH-S- M6-6(R)	LIH-S- M6-1(L)	LIH-S- M6-1(R)	LIH-S- M6-1(L)	LIH-S- M6-1(R)	LIH-S- M6-1(R)	LIH-S- M6-1(L)	LIH-S- M6-1(R)	LIH-S- M6-6(L)	S-HI7	CIH-S	CIH-S	LIH-S- M6-1(R)
Spine or Loop	Loop	Loop	Loop	Spine														
City				Calamus	Calamus				Calamus	De Witt	Wheatland	Calamus	Grand Mound	Clinton	Clinton	Clinton	Clinton	Clinton
County	CLINTON	CLINTON	CLINTON	CLINTON	CLINTON	CLINTON	CLINTON	CLINTON	CLINTON	CLINTON	CLINTON	CLINTON	CLINTON	CLINTON	CLINTON	CLINTON	CLINTON	CLINTON
Direction	S	S	S	S	S	S	S	S	S	S	S	S	S	S	S	S	S	S
Route	US 67/N 2ND ST	9EZ	Z36	170TH AVE/ Y44	175TH AVE/ Y44	190th AVE	190TH AVE/ Y52	220 ST	2ND ST	5ТН ST	BENNETT ST N	DAVENPORT ST	EAST ST	N 2ND ST	N 2ND ST	N 2ND ST	N 2ND ST	N 2ND ST
Object ID	160087	160193	160187	160501	160275		160313	160319	160272	160504	160254	160267	160349	160094	160095	160123	160125	160127
Longitude	-90.18034268	-90.35521238	-90.35501044	-90.76242026	-90.75306003	-90.72359126	-90.7239625	-90.66540241	-90.75900212	-90.53801251	-90.83658673	-90.76270731	-90.64387351	-90.18247182	-90.18278967	-90.18547127	-90.18866744	-90.18860713
Latitude	41.87171618	41.81847583	41.85666938	41.83045198	41.8225172	41.82276127	41.81554237	41.81549967	41.82485774	41.82567933	41.83301348	41.82820742	41.82348231	41.86662696	41.86591988	41.85802746	41.84756152	41.83975202
Status	Replace damaged/ missing sign	Field verified	Field verified	Field verified	Field verified	Install sign	Field verified	Field										

	'PP'								<u> </u>						15.10	<u>.,</u>			
Comments		GRR	GRR												GRR - IN- STALL ON EX UTILITY POLE				
Ameri- cas_b																			
Loop Number																			
ooo Jooo										LIH-L	THIT.	LIH-L	LIH-L	LIH-L- M6-1(L)	LIH-L- M6-1(L)	LIH-L	LIH-L- M6-2(R)	LIH-L- M6-1(R)	
Spine Code	LIH-S- M6-1(L)	S-HI7	LIH- S-M6-4	LIH-S- M6-1(R)	LIH-S- M6-1(L)	LIH-S- M6-1(L)	LIH-S- M6-1(L)	LIH-S- M6-1(R)	LIH-S- M6-1(L)										LIH-S- M6-1(L)
Spine or Loop	Spine	Spine	Spine	Spine	Spine	Spine	Spine	Spine	Spine	Тоор	Гоор	Loop	Loop	Loop	Loop	Loop	Гоор	Гоор	Spine
City		Clinton	Clinton	Grand Mound	Wheatland	Wheatland				Clinton	Clinton	Clinton			Clinton	Clinton			De Witt
County	CLINTON	CLINTON	CLINTON	CLINTON	CLINTON	CLINTON	CLINTON	CLINTON	CLINTON	CLINTON	CLINTON	CLINTON	CLINTON	CLINTON	CLINTON	CLINTON	CLINTON	CLINTON	CLINTON
Direction	S	S	S	S	S	S	S	S	S	×	Ж	*	*	M	*	W	W	М	×
Route	ROAD CON- NECTING US 30 AND 235TH ST	S 4TH ST	S 4TH ST	WASHING- TON ST	WILLIAMS ST N	WRIGHT ST N	Z24	Z36/US 30	0ESN/9EZ	13TH AVE N	13TH AVE N	13TH AVE N	220ТН ST	220ТН ST	24TH AVE N	MAIN AVE	08 SU	US30 EXIT RAMP	10ТН ST
Object ID	160499	160130	160131	160347	160233	160229	160215	160194	160198	160097	160139	160160	160188	160186	160086		160190	160191	160503
Longitude	-90.79287174	-90.19367276	-90.19361245	-90.64324119	-90.84334706	-90.84547805	-90.45218367	-90.35509876	-90.35509735	-90.18580295	-90.20650786	-90.2302782	-90.27890754	-90.35238955	-90.17895101	-90.17444249	-90.34952573	-90.35417791	-90.54671523
Latitude	41.83016423	41.83848561	41.83507837	41.82447826	41.83297354	41.83491021	41.81640366	41.81677223	41.81483462	41.85917326	41.85966906	41.85966292	41.85954871	41.859468	41.87274939	41.87158761	41.81602184	41.81726781	41.82579193
Status	Field	Field verified	Field verified	Field verified	Field verified	Field verified	Field verified	Field verified	Field verified	Field verified	Field verified	Field verified	Field verified	Replace damaged/ missing sign	Field verified	Install sign	Field verified	Field verified	Field verified

	<u> </u>	<u> </u>					14611	-	<u> </u>			<u> </u>		••••		.2.	;	5		
Comments	GRR						Needs Right Ar- row Sign												GRR	GRR
Ameri- cas_b																				
Loop Number																				
apo) doo7																				
Spine Code	LIH-S	LIH-S- M6-1(L)	CIH-S	CIH-S	LIH- S-M4-14	S-HI7	LIH-S- M6-1(R)	LIH-S- M6-1(L)	S-HI7	S-HI7	LIH-S- M6-1(R)	S-HI7	S-HI7	S-HI7	LIH-S- M6-1(R)	CIH-S	S-HI7	LIH-S- M6-1(R)	S-HI7	LIH-S- M6-1(L)
Spine or Loop	Spine	Spine	Spine	Spine	Spine	Spine	Spine	Spine	Spine	Spine	Spine	Spine	Spine	Spine						
City	Clinton	De Witt	De Witt	De Witt	Clinton			Wheatland											Clinton	Clinton
County	CLINTON	CLINTON	CLINTON	CLINTON	CLINTON	CLINTON	CLINTON	CLINTON	CLINTON	CLINTON	CLINTON	CLINTON	CLINTON	CLINTON						
Direction	М	W	W	*	М	W	W	*	×	*	*	М	*	*	*	*	*	*	≯	М
Route	11TH AVE S	11TH ST	11TH ST	11TH ST	19TH AVE N	233RD ST	233RD ST	235TH ST	235TH ST	235TH ST	235ТН ST	235TH ST	243RD ST	245TH ST	245TH ST	245TH ST	250TH ST	250ТН ST	7TH AVE S	7TH AVE S
Object ID	160132	160219	160221	160355		160226	160255	160253	160258	160259	160263	160264	160331	160217	160278	160310	160320	160312	160128	160129
Longitude	-90.19440431	-90.53667441	-90.54828093	-90.56497726	-90.17876387	-90.84572058	-90.85406767	-90.8349559	-90.85509286	-90.8939268	-90.79339113	-90.79280228	-90.63196414	-90.5131149	-90.75154641	-90.72506491	-90.66765341	-90.72138548	-90.18921018	-90.19280228
Latitude	41.83456573	41.82657261	41.82602142	41.82590854	41.86571781	41.83710665	41.83720263	41.83391279	41.83765491	41.84825102	41.83104628	41.83166084	41.82468933	41.82555783	41.82235381	41.8222177	41.81495854	41.81461809	41.83926957	41.83925448
Status	Field verified	Field verified	Field verified	Field verified	Field verified	Field verified	Replace damaged/ missing sign	Field verified	Replace damaged/ missing sign	Field verified	Field verified									

4	$\neg P$	Pem	GIX L	- •		CI		'' y			5	uii	u .	915	, , , ,	15		ups
Comments	GRR				GRR	GRR												
Ameri- cas_b																		
Loop Number																		
apo) doo7																		
Spine Code	S-HI7	LIH-S- M6-1(L)	S-HI7	LIH-S- M6-1(R)	LIH-S- M6-1(L)	S-HI7	LIH-S- M6-1(L)	LIH-S- M6-1(R)	S-HI7	S-HI7	S-HI7	LIH-S- M6-1(R)	LIH-S- M6-1(R)	S-HI7	LIH-S- M6-1(L)	S-HI7	S-HI7	CIH-S
Spine or Loop	Spine	Spine	Spine	Spine	Spine	Spine	Spine	Spine	Spine	Spine	Spine	Spine	Spine	Spine	Spine	Spine	Spine	Spine
City	Clinton	Grand Mound	Grand Mound	Calamus	Clinton	Clinton	Grand Mound	Calamus	Grand Mound		Clinton			Calamus			Clinton	Calamus
County	CLINTON	CLINTON	CLINTON	CLINTON	CLINTON	CLINTON	CLINTON	CLINTON	CLINTON	CLINTON	CLINTON	CLINTON	CLINTON	CLINTON	CLINTON	CLINTON	CLINTON	CLINTON
Direction	*	*	*	*	*	*	*	*	*	*	*	*	*	*	*	*	*	×
Route	CAMANCHE AVE	CLINTON ST	FULTON ST	GROVE ST	IA 136	LINCOLN	PRAIRIE LN	SPRING ST	SUNNYSIDE ST	US 30								
Object ID	160137	160348	160350	160273	160090	160202	160332	160270	160318	160195	160201	160213	160261	160265	160330	160354	160437	160502
Longitude	-90.20512376	-90.64392328	-90.65324664	-90.75781424	-90.18143083	-90.21920223	-90.64226934	-90.76141335	-90.66388965	-90.36023835	-90.29793175	-90.44952611	-90.79045006	-90.76420241	-90.63025572	-90.57711318	-90.24351135	-90.76125602
Latitude	41.82797903	41.82431682	41.82295765	41.82446223	41.86647017	41.81901833	41.82497319	41.82794961	41.82173437	41.81602184	41.81583942	41.81569456	41.82978468	41.82962486	41.82512643	41.82595184	41.81590331	41.82948838
Status	Field verified	Replace damaged/ missing sign	Replace damaged/ missing sign	Field verified	Field verified	Field verified	Field verified	Field verified	Replace damaged/ missing sign	Field verified	Replace damaged/ missing sign							

	<u> </u>					11761		<u>- </u>				, ,	a i i		-5		<u> </u>		<u>up</u>	
Comments			R arrow										L arrow			R arrow				
Ameri- cas_b																				
Loop																				
doo7																				
Spine Code	CIH-S	LIH-S- M6-1(R)	LIH-S- M6-1(R)	CIH-S	S-HI7	LIH-S- M6-1(R)	S-HI7	S-HI7	CIH-S	S-HIT	S-HI7	S-HI7	LIH-S- M6-1(L)	S-HI7	S-HI7	LIH-S- M6-1(R)	CIH-S	S-HI7	S-HI7	CIH-S
Spine or Loop	Spine	Spine	Spine	Spine	Spine	Spine	Spine	Spine	Spine	Spine	Spine	Spine	Spine	Spine	Spine	Spine	Spine	Spine	Spine	Spine
City	Wheatland	Wheatland	Westside	Arion	Arion	Westside	Arion		Arion	Arion		Dow City	Dow City			Dow City				Denison
County	CLINTON	CLINTON	CRAWFORD	CRAWFORD	CRAWFORD	CRAWFORD	CRAWFORD	CRAWFORD	CRAWFORD	CRAWFORD	CRAWFORD	CRAWFORD	CRAWFORD	CRAWFORD	CRAWFORD	CRAWFORD	CRAWFORD	CRAWFORD	CRAWFORD	CRAWFORD
Direction	M	Ж	ш	ш	ш	Э	В	ш	Е	Е	ш	ш	ш	ш	ш	ш	ш	П	В	П
Route	VINE ST W	WASHING- TON ST W	1ST ST	2ND ST	3RD ST	3RD ST	6ТН ST	ARION AVE	ARION AVE	CATHERINE ST	LINCOLN	PEARL ST	PEARL ST	US 30						
Object ID	160231	160234		161086	161087	160853	161089	161082	161085	161088	161098	161072	161074	161062	161064	161071	161095	161099	161101	161103
Longitude	-90.84424675	-90.84201602	-95.10081053	-95.46522824	-95.46396266	-95.0926888	-95.45929679	-95.49274601	-95.46697709	-95.46277694	-95.43174172	-95.49822166	-95.49324022	-95.57556986	-95.52682499	-95.49940895	-95.4308613	-95.42824864	-95.39667752	-95.3687038
Latitude	41.83463361	41.83282946	42.07566955	41.94821263	41.94908443	42.07309327	41.95218607	41.94656036	41.9472176	41.94995798	41.96732767	41.92856171	41.92853023	41.88931324	41.91882737	41.92855725	41.96663312	41.96844344	41.98886921	42.0042699
Status	Replace damaged/ missing sign	Field verified	Field verified	Field verified	Field verified	Replace damaged/ missing sign	Field verified	Field verified	Field verified	Field verified	Field verified	Field verified	Field verified	Field verified	Field verified	Field verified	Field verified	Field verified	Field verified	Field verified

	<u> </u>	PC	110	117			1 4 (<u> </u>		<u>JLI</u>	<u> </u>	3 air	<u>u </u>	<u> </u>	ı ıa	<u>5</u>	map	<i></i>
Comments			L arrow							Poor visi- bility		L arrow		R arrow			L arrow		Larrow
Ameri- cas_b																			
Loop Number																			
apo) doo7																			
Spine Code	LIH-S	LIH-S	LIH-S- M6-1(L)	CIH-S	S-HI7	S-HI7	S-HI7	CIH-S	S-HI7	CIH-S	CIH-S	LIH-S- M6-1(L)	CIH-S	LIH-S- M6-1(R)	LIH-S	CIH-S	LIH-S- M6-1(L)	LIH-S- M6-1(L)	LIH-S- M6-1(L)
Spine or Loop	Spine	Spine	Spine	Spine	Spine	Spine	Spine	Spine	Spine	Spine	Spine	Spine							
City	Denison				Vail				Westside		Dow City	Westside	Westside		Dow City		Westside	Westside	Dow City
County	CRAWFORD	CRAWFORD	CRAWFORD	CRAWFORD	CRAWFORD	CRAWFORD	CRAWFORD	CRAWFORD	CRAWFORD	CRAWFORD	CRAWFORD	CRAWFORD							
Direction	В	Е	В	В	ш	ш	ш	В	ш	z	z	z	z	z	Z	Z	Z	z	z
Route	US 30	US 30 / 1ST ST	CLARK ST	CLARK ST	CLINTON ST	CLINTON ST	DUNLAP ST	M14	M14 / KEN- WOOD RD	W60	PARK ST	PEARL ST / LOGAN ST							
Object ID	161107	161112	161114	161115	161120	161122	161125	161117	161133	161075	161079		161134	161061	161080	161081	161131	161127	161073
Longitude	-95.36380575	-95.33385503	-95.24933424	-95.29473268	-95.19673076	-95.14830789	-95.1119009	-95.23293798	-95.0964025	-95.4919465	-95.49267359	-95.10053158	-95.10063887	-95.57594417	-95.49228161	-95.49358641	-95.1106345	-95.09560704	-95.49795028
Latitude	42.01209605	42.0124772	42.03303021	42.02300673	42.06120772	42.07915227	42.07813988	42.03616725	42.07449143	41.92951348	41.93070254	42.0754824	42.07549037	41.88789352	41.93239108	41.94687997	42.07786851	42.07429581	41.92916476
Status	Field verified	Replace damaged/ missing sign	Field verified	Field verified	Field verified	Field verified	Replace damaged/ missing sign	Field verified	Field verified	Field verified	Field verified	Replace damaged/ missing sign	Field verified						

	<u> </u>	<u> </u>							. J		2011.5	, ,			<u> </u>		<u> </u>	77104	
Comments					L arrow		R arrow	R arrow			Shot								Trim trees
Ameri- cas_b																			
Loop Number																			
Toop Code																			
Spine Code	LIH-S	LIH-S	S-HIT	S-HI7	LIH-S- M6-1(L)	S-HI7	LIH-S- M6-1(R)	LIH-S- M6-1(R)	CIH-S	S-HI7	CIH-S	CIH-S	CIH-S	CIH-S	S-HI7	S-HI7	LIH-S- M6-1(R)	CIH-S	CIH-S
Spine or Loop	Spine	Spine	Spine	Spine	Spine	Spine	Spine	Spine	Spine	Spine	Spine	Spine	Spine	Spine	Spine	Spine	Spine	Spine	Spine
City		Denison	Denison	Denison	Westside	Westside	Dow City	Westside		Arion		Arion	Arion	Denison	Denison	Denison	Westside	Westside	
County	CRAWFORD	CRAWFORD	CRAWFORD	CRAWFORD	CRAWFORD	CRAWFORD	CRAWFORD	CRAWFORD	CRAWFORD	CRAWFORD	CRAWFORD	CRAWFORD	CRAWFORD	CRAWFORD	CRAWFORD	CRAWFORD	CRAWFORD	CRAWFORD	CRAWFORD
Direction	z	z	z	z	S	S	S	S	S	S	S	S	S	S	S	S	>	W	*
Route	Q AVE	US 30 / US 59 / IA 141	US 30 / US 59 / IA 141	US 59 / IA 141	400TH ST	400TH ST	CLARK ST	CLINTON ST	DUNLAP ST	GRACE ST	M14 / KEN- WOOD RD	MAIN ST	STATE ST	US 30 / US 59 / IA 141	US 30 / US 59 / IA 141	US 59 / IA 141	3RD ST	3RD ST	6ТН ST
Object ID	161100	161105	161106	161110	160847	160854	161076	161130	161056	161091	161084	161093	161092	161109	161135	161111	161126	160852	161090
Longitude	-95.43020765	-95.36644394	-95.36500431	-95.36723253	-95.09227574	-95.09221766	-95.49267954	-95.10114899	-95.57662368	-95.4626917	-95.49412966	-95.46511401	-95.46381602	-95.36586075	-95.36713433	-95.36579183	-95.09677783	-95.09275317	-95.4616263
Latitude	41.96842633	42.00583231	42.0115506	42.00345399	42.06581253	42.07228606	41.92950413	42.07611294	41.88790186	41.95084026	41.94705892	41.94899021	41.94993755	42.01169031	42.00634522	42.01341574	42.0748269	42.07331626	41.95287552
Status	Field verified	Field verified	Field verified	Field verified	Field verified	Field verified	Field verified	Field verified	Replace damaged/ missing sign	Field verified	Replace damaged/ missing sign	Field verified	Field verified	Field verified	Field verified	Field verified	Field verified	Replace damaged/ missing sign	Field verified

| | | | | | | | | | <u> </u> |

 | | -5
 |
 |
 | | <u> </u>
 | | , | | <u> </u> |
 |
|-------------------|---|---|--|--|--|--|--|--|---
--
---|---
--

--
--

--|--|---
---|--|---|---|
| | | | | L arrow | | | | | |

 | |
 | R arrow
 |
 | |
 | | | | Dbl arrow | R arrow
 |
| | | | | | | | | | |

 | |
 |
 |
 | |
 | | | | |
 |
| | | | | | | | | | |

 | |
 |
 |
 | |
 | | | | |
 |
| | | | | | | | | | |

 | |
 |
 |
 | |
 | | | | |
 |
| LIH-S | LIH-S | CIH-S | CIH-S | LIH-S-
M6-1(L) | S-HI7 | CIH-S | CIH-S | S-HI7 | S-HI7 | S-HI7

 | S-HI7 | CIH-S
 | LIH-S-
M6-1(R)
 | CIH-S
 | S-HI7 | S-HI7
 | S-HI7 | CIH-S | LIH-S-
M6-1(L) | LIH-
S-M6-4 | LIH-S-
M6-1(R)
 |
| Spine | Spine | Spine | Spine | Spine | Spine | Spine | Spine | Spine | Spine | Spine

 | Spine | Spine
 | Spine
 | Spine
 | Spine | Spine
 | Spine | Spine | Spine | Spine | Spine
 |
| | Arion | | Dow City | | | | | | Denison | Denison

 | Denison |
 |
 |
 | Vail |
 | | Westside | Westside | Dow City |
 |
| CRAWFORD | CRAWFORD | CRAWFORD | CRAWFORD | CRAWFORD | CRAWFORD | CRAWFORD | CRAWFORD | CRAWFORD | CRAWFORD | CRAWFORD

 | CRAWFORD | CRAWFORD
 | CRAWFORD
 | CRAWFORD
 | CRAWFORD | CRAWFORD
 | CRAWFORD | CRAWFORD | CRAWFORD | CRAWFORD | GREENE
 |
| W | W | М | W | Ж | * | * | * | * | ≯ | *

 | * | *
 | *
 | *
 | * | *
 | * | * | Ж | М | Е
 |
| ARION AVE | ARION AVE | LINCOLN | PEARL ST | 08 SU | 0E SN | US 30 | US 30 | US 30 | US 30 | US 30

 | US 30 | US 30
 | US 30
 | US 30
 | US 30 | 0S 30
 | US 30 | US 30 / 1ST
ST | US 30 / 1ST
ST | US 30 /
FULTON ST | 222ND ST
 |
| 161083 | 161094 | 161097 | 161077 | 161063 | 161069 | 161070 | 161096 | 161102 | 161104 | 161108

 | 161113 | 161116
 | 161118
 | 161119
 | 161121 | 161123
 | 161124 | 161128 | 161129 | 161078 | 160842
 |
| -95.49323435 | -95.4677779 | -95.43230733 | -95.49309573 | -95.57612927 | -95.52854199 | -95.49945432 | -95.42869597 | -95.39844759 | -95.36874507 | -95.36421163

 | -95.33528457 | -95.29722059
 | -95.23342153
 | -95.2496306
 | -95.19849728 | -95.15104194
 | -95.11181044 | -95.09622972 | -95.1001237 | -95.49153442 | -94.2086983
 |
| 41.9479884 | 41.94746539 | 41.96782821 | 41.92898385 | 41.88974151 | 41.91893471 | 41.92923252 | 41.96914002 | 41.9887114 | 42.00493834 | 42.01269926

 | 42.0131803 | 42.0230302
 | 42.03675949
 | 42.03358978
 | 42.06105594 | 42.07978493
 | 42.0788937 | 42.07509078 | 42.07637933 | 41.93186691 | 42.03290818
 |
| Field
verified | Field
verified | Field
verified | Field
verified | Field
verified | Field
verified | Field
verified | Field
verified | Field
verified | Field
verified | Field
verified

 | Field
verified | Field
verified
 | Field
verified
 | Field
verified
 | Field
verified | Field
verified
 | Field
verified | Field
verified | Field
verified | Field
verified | Field
verified
 |
| | 41.9479884 -95.49323435 161083 ARION AVE W CRAWFORD Spine LIH-S | 41.9479884 -95.49323435 161083 ARION AVE W CRAWFORD Arion Spine LIH-S | 41.9479884 -95.49323435 161083 ARION AVE W CRAWFORD Arion Spine LIH-S 41.94746539 -95.4677779 161094 ARION AVE W CRAWFORD Arion Spine LIH-S 41.96782821 -95.43230733 161097 LINCOLN W CRAWFORD Spine LIH-S | 41.9479884 -95.49323435 161083 ARION AVE W CRAWFORD Arion Spine LIH-S 41.94786539 -95.4677779 161094 ARION AVE W CRAWFORD Arion Spine LIH-S 41.96782821 -95.49309573 161077 PEARL ST W CRAWFORD Dow City Spine LIH-S | 41.9479884 -95.49323435 161083 ARION AVE W CRAWFORD Arion Spine LIH-S Parior LIH-S Parior | 41.9479884 -95.49323435 161083 ARION AVE W CRAWFORD Arion Spine LIH-S LIH-S 41.94746539 -95.4677779 161094 ARION AVE W CRAWFORD Arion Spine LIH-S LIH-S 41.96782821 -95.43230733 161097 LINCOLN W CRAWFORD Dow City Spine LIH-S LIH-S 41.92898385 -95.49309573 161067 PEARL ST W CRAWFORD Dow City Spine LIH-S LIH-S 41.88974151 -95.57612927 161063 US 30 W CRAWFORD Spine LIH-S LIH-S 41.91893471 -95.52854199 161069 US 30 W CRAWFORD Spine LIH-S LIH-S | 41.9479884 -95.49323435 161083 ARION AVE W CRAWFORD Arion Spine LIH-S LIH-S 41.94746539 -95.4677779 161094 ARION AVE W CRAWFORD Arion Spine LIH-S LIH-S 41.96782821 -95.43230733 161097 LINCOLN W CRAWFORD Dow City Spine LIH-S LIH-S 41.92898385 -95.49309573 161067 PEARL ST W CRAWFORD Dow City Spine LIH-S LIH-S 41.98974151 -95.57612927 161069 US 30 W CRAWFORD Spine LIH-S LIH-S 41.91893471 -95.52854199 161069 US 30 W CRAWFORD Spine LIH-S LIH-S | 41.9479884 -95.49323435 161083 ARION AVE W CRAWFORD Arion Spine LIH-5 LIH-5 41.9478639 -95.4677779 161094 ARION AVE W CRAWFORD Arion Spine LIH-5 LIH-5 41.92782831 -95.43230733 161097 LINCOLN W CRAWFORD Dow City Spine LIH-5 LIH-5 41.92898385 -95.49309573 161067 PEARL ST W CRAWFORD Dow City Spine LIH-5 LIH-5 41.98974151 -95.57612927 161069 US 30 W CRAWFORD Spine LIH-5 LIH-5 41.92923252 -95.49945432 161070 US 30 W CRAWFORD Spine LIH-5 LIH-5 41.96914002 -95.42869597 161096 US 30 W CRAWFORD Spine LIH-5 LIH-5 | 41.9479884 -95.49323435 161083 ARION AVE W CRAWFORD Arion Spine LIH-5 Property 41.9478539 -95.4677779 161094 ARION AVE W CRAWFORD Arion Spine LIH-5 Property 41.96782821 -95.43230733 161097 LINCOLN W CRAWFORD Dow City Spine LIH-5 Property 41.92893385 -95.49309573 161067 PEARL ST W CRAWFORD Spine LIH-5 LIH-5 41.91893471 -95.52854199 161069 US 30 W CRAWFORD Spine LIH-5 LIH-5 41.92923252 -95.49945432 161070 US 30 W CRAWFORD Spine LIH-5 Property 41.9897144 -95.39844759 161102 US 30 W CRAWFORD Spine LIH-5 Property | 41.9479884 -95.49323435 161083 ARION AVE W CRAWFORD Arion Spine LIH-S LIH-S 41.94786539 -95.4677779 161094 ARION AVE W CRAWFORD Arion Spine LIH-S LIH-S 41.96782821 -95.49309573 161097 LINCOLN W CRAWFORD Dow City Spine LIH-S LIH-S 41.92898385 -95.49309573 161067 De ARL ST W CRAWFORD Dow City Spine LIH-S Larrow 41.98974151 -95.57612927 161063 US 30 W CRAWFORD Spine LIH-S Larrow 41.98974154 -95.549945432 161070 US 30 W CRAWFORD Spine LIH-S Larrow 41.96914002 -95.42869597 161096 US 30 W CRAWFORD Spine LIH-S R R 41.96914002 -95.42869597 161096 US 30 W CRAWFORD Spine LIH-S R R <td>41.9479884 -95.49323435 161083 ARION AVE W CRAWFORD Arion Spine LIH-S LIH-S 41.94746539 -95.4677779 161094 ARION AVE W CRAWFORD Arion Spine LIH-S LIH-S 41.92898385 -95.49309573 161097 LINCOLN W CRAWFORD Dow City Spine LIH-S LIH-S 41.9289385 -95.49309573 161067 LINCOLN W CRAWFORD Dow City Spine LIH-S LIH-S 41.98974151 -95.57612927 161069 US 30 W CRAWFORD Spine LIH-S Larrow 41.98974154 -95.52854199 161069 US 30 W CRAWFORD Spine LIH-S Larrow 41.989741002 -95.49945432 161070 US 30 W CRAWFORD Spine LIH-S LIH-S 41.9897114 -95.39844759 161102 US 30 W CRAWFORD Spine LIH-S LIH-S 42</td> <td>41.9479884 -95.49723435 161083 ARION AVE W CRAWFORD Arion Spine LIH-S 41.9476839 -95.4677779 161094 ARION AVE W CRAWFORD Arion Spine LIH-S 41.92898385 -95.4377779 161097 LINCOLN W CRAWFORD Dow City Spine LIH-S 41.92898385 -95.49309573 161077 PEARLST W CRAWFORD Dow City Spine LIH-S 41.9289385 -95.49309573 161069 US 30 W CRAWFORD Spine LIH-S 41.91893471 -95.52854199 161069 US 30 W CRAWFORD Spine LIH-S 41.9694002 -95.42869597 161096 US 30 W CRAWFORD Spine LIH-S 42.01269926 -95.36874507 161104 US 30 W CRAWFORD Spine LIH-S 42.01269926 -95.36674507 161108 US 30 W CRAWFORD Spine LIH-S <!--</td--><td>41.9479884 -95.49723435 161094 ARION AVE W CRAWFORD Arion Spine LIH-S 41.96782821 -95.4677779 161094 ARION AVE W CRAWFORD Arion Spine LIH-S 41.96782821 -95.4677779 161097 LINCUM W CRAWFORD Spine LIH-S 41.92898385 -95.49309573 161077 PEARL ST W CRAWFORD Spine LIH-S 41.92894415 -95.37612927 161069 US 30 W CRAWFORD Spine LIH-S 41.9894475 -95.32654199 161069 US 30 W CRAWFORD Spine LIH-S 41.9894475 -95.32664190 161096 US 30 W CRAWFORD Spine LIH-S 41.96944002 -95.49946432 161096 US 30 W CRAWFORD Spine LIH-S 41.96944002 -95.49946432 161102 US 30 W CRAWFORD Spine LIH-S 42.0043834
 <t< td=""><td>41.9479884 -95.4677779 161094 ARION AVE W CRAWFORD Arion Spine LIH-5 Print LIH-5 Print<!--</td--><td>41.9479884 -95.49233435 161083 ARION AVE W CRAWFORD Arion Spine LIH-5 41.94746539 -95.4677779 161094 ARION AVE W CRAWFORD Arion Spine LIH-5 41.96788281 -95.49309373 161097 LINCOLN W CRAWFORD Dow CIty Spine LIH-5 41.88974151 -95.57612927 161063 US 30 W CRAWFORD Spine LIH-5 41.9893471 -95.5286499 161066 US 30 W CRAWFORD Spine LIH-5 41.9893471 -95.3864959 161006 US 30 W CRAWFORD Spine LIH-5 41.9893714 -95.3864959 161109 US 30 W CRAWFORD Spine LIH-5 42.0239302 -95.43269597 161109 US 30 W CRAWFORD Spine LIH-5 42.0239302 -95.432642163 161109 US 30 W CRAWFORD Denison Spine LIH-5</td><td>41.9479884 95.4922435 161094 ARION AVE W CRAWFORD Arion Spine LIH-S 41.9672881 -95.4922435 161094 ARION AVE W CRAWFORD Arion Spine LIH-S 41.9672821 -95.49209573 161097 LINCOLM W CRAWFORD Dow City Spine LIH-S 41.9872821 -95.49209573 161097 PEARLST W CRAWFORD Dow City Spine LIH-S 41.9893471 -95.4320972 161007 US 30 W CRAWFORD Spine LIH-S 41.9893471 -95.436094532 161006 US 30 W CRAWFORD Spine LIH-S 41.9893474 -95.436094632 161006 US 30 W CRAWFORD Spine LIH-S 41.9893474 -95.43609597 161102 US 30 W CRAWFORD Spine LIH-S 42.004938 -95.43609597 161103 US 30 W CRAWFORD Denison Spine <t< td=""><td>41.9479824 95.4922435 161083 ARION AVE W CRAWFORD Arion Spine LIH-5 41.94798284 -95.43224773 161094 ARION AVE W CRAWFORD Arion Spine LIH-5 41.96728281 -95.4329773 161097 LINCOLN W CRAWFORD Dow City Spine LIH-5 41.9874151 -95.4329773 161097 Listant W CRAWFORD Dow City Spine LIH-5 41.9897415 -95.4326479 161090 US 30 W CRAWFORD Spine LIH-5 41.9897415 -95.4964740 161090 US 30 W CRAWFORD Spine LIH-5 41.9897416 -95.306479 161000 US 30 W CRAWFORD Spine LIH-5 41.9897416 -95.306479 161100 US 30 W CRAWFORD Spine LIH-5 42.0136932 -95.406479 161100 US 30 W CRAWFORD Spine LIH-5</td><td>41.9679824 -95,4922435 161083 ARION ME W CRAWFORD Arion Spine LIH-5 41.96728281 -95,4922435 161097 LINCOLM W CRAWFORD Arion Spine LIH-5 41.96728281 -95,4923073 161097 LINCOLM W CRAWFORD Spine LIH-5 41.96728281 -95,4926973 161097 LINCOLM W CRAWFORD Spine LIH-5 41.9693471 -95,5261297 161097 UK CRAWFORD Spine LIH-5 41.9693471 -95,5284799 161090 US 30 W CRAWFORD Spine LIH-5 41.96914002 -95,4945425 161070 US 30 W CRAWFORD Spine LIH-5 41.96914002 -95,4945427 161044 US 30 W CRAWFORD Spine LIH-5 41.96914002 -95,4945427 161104 US 30 W CRAWFORD Spine LIH-5 42.0204908 -95,4946400 U</td><td>41.9478084 495.4932435 1401083 ARRON ANE W CRAWFORD Arrion Spine LIH5 41.9478084 495.4932437 1401097 LAROUN ANE W CRAWFORD Arrion Spine LIH5 41.947808281 495.49309573 1401097 LRKOUN W CRAWFORD Dow City Spine LIH5 41.94874181 495.7512227 1401097 PEARLS T W CRAWFORD Spine LIH5 41.948974181 495.7512227 1401097 LRS 30 W CRAWFORD Spine LIH5 41.94897418 495.7512227 1401096 LS 30 W CRAWFORD Spine LIH5 41.94897418 495.7512227 1401096 LS 30 W CRAWFORD Spine LIH5 41.94897419 141.0497 LS 30 W CRAWFORD Denison Spine LIH5 42.013803 495.33864479 140109 LS 30 W CRAWFORD Denison Spine LIH5</td><td>41.9479884 -95,4923435 161093 ARON AVE W CRAWFORD Aron Spine LH+5 Print LH+5 41.94738281 -95,4920777 161094 ARON AVE W CRAWFORD Aron Spine LH+5 LH+5 41.98794281 -95,4920777 161077 PE-ALL ST W CRAWFORD Spine LH+5 LBmrow 41.98974151 -95,27617927 161007 LHCOLN W CRAWFORD Spine LH+5 LBmrow 41.98974161 -95,27617927 161007 LHCOLN W CRAWFORD Spine LH+5 LBmrow 41.98974161 -95,27617927 161007 US 30 W CRAWFORD Spine LH+5 LBmrow 41.98974162 -95,2864190 161007 US 30 W CRAWFORD Spine LH+5 LBmrow 41.98974162 -95,2864190 161007 US 30 W CRAWFORD Spine LH+5 LBmrow 42.00498384 -95,3984479<!--</td--><td>41.972828. 95,492243 161093 ARION AVE W CRAWTORD Arion Spine LH+5 41.947282A 95,4677779 161094 ARION AVE W CRAWTORD Arion Spine LH+5 LH+5 41.94782B2 95,4677779 161097 LHCOLN W CRAWTORD Dow CIty Spine LH+5 LB+5 41.9678A151 95,761297 161099 US 30 W CRAWTORD Spine LH+5 LB+5 41.9874151 95,761297 161099 US 30 W CRAWTORD Spine LH+5 LB+5 41.9874154 95,761297 161009 US 30 W CRAWTORD Spine LH+5 LB+5 41.9874164 95,761297 161009 US 30 W CRAWTORD Spine LH+5 LB+6 41.9874169 95,1622162 161009 US 30 W CRAWTORD Spine LH+5 LB+6 41.9887146 95,162176 US 30 W <td< td=""></td<></td></td></t<></td></td></t<></td></td> | 41.9479884 -95.49323435 161083 ARION AVE W CRAWFORD Arion Spine LIH-S LIH-S 41.94746539 -95.4677779 161094 ARION AVE W CRAWFORD Arion Spine LIH-S LIH-S 41.92898385 -95.49309573 161097 LINCOLN W CRAWFORD Dow City Spine LIH-S LIH-S 41.9289385 -95.49309573 161067 LINCOLN W CRAWFORD Dow City Spine LIH-S LIH-S 41.98974151 -95.57612927 161069 US 30 W CRAWFORD Spine LIH-S Larrow 41.98974154 -95.52854199 161069 US 30 W CRAWFORD Spine LIH-S Larrow 41.989741002 -95.49945432 161070 US 30 W CRAWFORD Spine LIH-S LIH-S 41.9897114 -95.39844759 161102 US 30 W CRAWFORD Spine LIH-S LIH-S 42 | 41.9479884 -95.49723435 161083 ARION AVE W CRAWFORD
 Arion Spine LIH-S 41.9476839 -95.4677779 161094 ARION AVE W CRAWFORD Arion Spine LIH-S 41.92898385 -95.4377779 161097 LINCOLN W CRAWFORD Dow City Spine LIH-S 41.92898385 -95.49309573 161077 PEARLST W CRAWFORD Dow City Spine LIH-S 41.9289385 -95.49309573 161069 US 30 W CRAWFORD Spine LIH-S 41.91893471 -95.52854199 161069 US 30 W CRAWFORD Spine LIH-S 41.9694002 -95.42869597 161096 US 30 W CRAWFORD Spine LIH-S 42.01269926 -95.36874507 161104 US 30 W CRAWFORD Spine LIH-S 42.01269926 -95.36674507 161108 US 30 W CRAWFORD Spine LIH-S </td <td>41.9479884 -95.49723435 161094 ARION AVE W CRAWFORD Arion Spine LIH-S 41.96782821 -95.4677779 161094 ARION AVE W CRAWFORD Arion Spine LIH-S 41.96782821 -95.4677779 161097 LINCUM W CRAWFORD Spine LIH-S 41.92898385 -95.49309573 161077 PEARL ST W CRAWFORD Spine LIH-S 41.92894415 -95.37612927 161069 US 30 W CRAWFORD Spine LIH-S 41.9894475 -95.32654199 161069 US 30 W CRAWFORD Spine LIH-S 41.9894475 -95.32664190 161096 US 30 W CRAWFORD Spine LIH-S 41.96944002 -95.49946432 161096 US 30 W CRAWFORD Spine LIH-S 41.96944002 -95.49946432 161102 US 30 W CRAWFORD Spine LIH-S 42.0043834 <t< td=""><td>41.9479884 -95.4677779 161094 ARION AVE W CRAWFORD Arion Spine LIH-5 Print LIH-5 Print<!--</td--><td>41.9479884 -95.49233435 161083 ARION AVE W CRAWFORD Arion Spine LIH-5 41.94746539 -95.4677779 161094 ARION AVE W CRAWFORD Arion Spine LIH-5 41.96788281 -95.49309373 161097 LINCOLN W CRAWFORD Dow CIty Spine LIH-5 41.88974151 -95.57612927 161063 US 30 W CRAWFORD Spine LIH-5 41.9893471 -95.5286499 161066 US 30 W CRAWFORD Spine LIH-5 41.9893471 -95.3864959 161006 US 30 W CRAWFORD Spine LIH-5 41.9893714 -95.3864959 161109 US 30 W CRAWFORD Spine LIH-5 42.0239302 -95.43269597 161109 US 30 W CRAWFORD Spine LIH-5 42.0239302 -95.432642163 161109 US 30 W CRAWFORD Denison Spine LIH-5</td><td>41.9479884 95.4922435 161094 ARION AVE W CRAWFORD Arion Spine LIH-S 41.9672881 -95.4922435 161094 ARION AVE W CRAWFORD Arion Spine LIH-S 41.9672821 -95.49209573 161097 LINCOLM W CRAWFORD Dow City Spine LIH-S 41.9872821 -95.49209573 161097 PEARLST W CRAWFORD Dow City Spine LIH-S 41.9893471 -95.4320972 161007 US 30 W CRAWFORD Spine LIH-S 41.9893471 -95.436094532 161006 US 30 W CRAWFORD Spine LIH-S 41.9893474 -95.436094632 161006 US 30 W CRAWFORD Spine LIH-S 41.9893474 -95.43609597 161102 US 30 W CRAWFORD Spine LIH-S 42.004938 -95.43609597 161103 US 30 W CRAWFORD Denison Spine <t< td=""><td>41.9479824 95.4922435 161083 ARION AVE W CRAWFORD Arion Spine LIH-5 41.94798284 -95.43224773 161094 ARION AVE W CRAWFORD Arion Spine LIH-5 41.96728281 -95.4329773 161097 LINCOLN W CRAWFORD Dow City Spine LIH-5 41.9874151 -95.4329773 161097 Listant W CRAWFORD Dow City Spine LIH-5 41.9897415 -95.4326479 161090 US 30 W CRAWFORD Spine LIH-5 41.9897415 -95.4964740 161090 US 30 W CRAWFORD Spine LIH-5 41.9897416 -95.306479 161000 US 30 W CRAWFORD Spine LIH-5 41.9897416 -95.306479 161100 US 30 W CRAWFORD Spine LIH-5 42.0136932 -95.406479 161100 US 30 W CRAWFORD Spine LIH-5</td><td>41.9679824 -95,4922435 161083 ARION ME W CRAWFORD Arion Spine LIH-5 41.96728281 -95,4922435 161097 LINCOLM W CRAWFORD Arion Spine LIH-5 41.96728281 -95,4923073 161097 LINCOLM W CRAWFORD Spine LIH-5 41.96728281 -95,4926973 161097 LINCOLM W CRAWFORD Spine LIH-5 41.9693471 -95,5261297 161097 UK CRAWFORD Spine LIH-5 41.9693471 -95,5284799 161090 US 30 W CRAWFORD Spine LIH-5 41.96914002 -95,4945425 161070 US 30 W CRAWFORD Spine LIH-5 41.96914002 -95,4945427 161044 US 30 W CRAWFORD Spine LIH-5 41.96914002 -95,4945427 161104 US 30 W CRAWFORD Spine LIH-5 42.0204908 -95,4946400 U</td><td>41.9478084 495.4932435 1401083 ARRON ANE W CRAWFORD Arrion Spine LIH5 41.9478084 495.4932437 1401097 LAROUN ANE W CRAWFORD Arrion Spine LIH5 41.947808281 495.49309573 1401097 LRKOUN W CRAWFORD Dow City Spine LIH5 41.94874181 495.7512227 1401097 PEARLS T W CRAWFORD Spine LIH5 41.948974181 495.7512227 1401097 LRS 30 W CRAWFORD Spine LIH5 41.94897418 495.7512227 1401096 LS 30 W CRAWFORD Spine LIH5 41.94897418 495.7512227 1401096 LS 30 W CRAWFORD Spine LIH5 41.94897419 141.0497 LS 30 W CRAWFORD Denison Spine LIH5 42.013803 495.33864479 140109 LS 30 W CRAWFORD Denison Spine LIH5</td><td>41.9479884 -95,4923435 161093 ARON AVE W CRAWFORD Aron Spine LH+5 Print LH+5 41.94738281 -95,4920777 161094 ARON AVE W CRAWFORD Aron Spine LH+5 LH+5 41.98794281 -95,4920777 161077 PE-ALL ST W CRAWFORD Spine LH+5 LBmrow 41.98974151 -95,27617927 161007 LHCOLN W CRAWFORD Spine LH+5 LBmrow 41.98974161 -95,27617927 161007 LHCOLN W CRAWFORD Spine LH+5 LBmrow 41.98974161 -95,27617927 161007 US 30 W CRAWFORD Spine LH+5 LBmrow 41.98974162 -95,2864190 161007 US 30 W CRAWFORD Spine LH+5 LBmrow 41.98974162 -95,2864190 161007 US 30 W CRAWFORD Spine LH+5 LBmrow 42.00498384 -95,3984479<!--</td--><td>41.972828. 95,492243 161093 ARION AVE W CRAWTORD Arion Spine LH+5 41.947282A 95,4677779 161094 ARION AVE W CRAWTORD Arion
 Spine LH+5 LH+5 41.94782B2 95,4677779 161097 LHCOLN W CRAWTORD Dow CIty Spine LH+5 LB+5 41.9678A151 95,761297 161099 US 30 W CRAWTORD Spine LH+5 LB+5 41.9874151 95,761297 161099 US 30 W CRAWTORD Spine LH+5 LB+5 41.9874154 95,761297 161009 US 30 W CRAWTORD Spine LH+5 LB+5 41.9874164 95,761297 161009 US 30 W CRAWTORD Spine LH+5 LB+6 41.9874169 95,1622162 161009 US 30 W CRAWTORD Spine LH+5 LB+6 41.9887146 95,162176 US 30 W <td< td=""></td<></td></td></t<></td></td></t<></td> | 41.9479884 -95.49723435 161094 ARION AVE W CRAWFORD Arion Spine LIH-S 41.96782821 -95.4677779 161094 ARION AVE W CRAWFORD Arion Spine LIH-S 41.96782821 -95.4677779 161097 LINCUM W CRAWFORD Spine LIH-S 41.92898385 -95.49309573 161077 PEARL ST W CRAWFORD Spine LIH-S 41.92894415 -95.37612927 161069 US 30 W CRAWFORD Spine LIH-S 41.9894475 -95.32654199 161069 US 30 W CRAWFORD Spine LIH-S 41.9894475 -95.32664190 161096 US 30 W CRAWFORD Spine LIH-S 41.96944002 -95.49946432 161096 US 30 W CRAWFORD Spine LIH-S 41.96944002 -95.49946432 161102 US 30 W CRAWFORD Spine LIH-S 42.0043834 <t< td=""><td>41.9479884 -95.4677779 161094 ARION AVE W CRAWFORD Arion Spine LIH-5 Print LIH-5 Print<!--</td--><td>41.9479884 -95.49233435 161083 ARION AVE W CRAWFORD Arion Spine LIH-5 41.94746539 -95.4677779 161094 ARION AVE W CRAWFORD Arion Spine LIH-5 41.96788281 -95.49309373 161097 LINCOLN W CRAWFORD Dow CIty Spine LIH-5 41.88974151 -95.57612927 161063 US 30 W CRAWFORD Spine LIH-5 41.9893471 -95.5286499 161066 US 30 W CRAWFORD Spine LIH-5 41.9893471 -95.3864959 161006 US 30 W CRAWFORD Spine LIH-5 41.9893714 -95.3864959 161109 US 30 W CRAWFORD Spine LIH-5 42.0239302 -95.43269597 161109 US 30 W CRAWFORD Spine LIH-5 42.0239302 -95.432642163 161109 US 30 W CRAWFORD Denison Spine LIH-5</td><td>41.9479884 95.4922435 161094 ARION AVE W CRAWFORD Arion Spine LIH-S 41.9672881 -95.4922435 161094 ARION AVE W CRAWFORD Arion Spine LIH-S 41.9672821 -95.49209573 161097 LINCOLM W CRAWFORD Dow City Spine LIH-S 41.9872821 -95.49209573 161097 PEARLST W CRAWFORD Dow City Spine LIH-S 41.9893471 -95.4320972 161007 US 30 W CRAWFORD Spine LIH-S 41.9893471 -95.436094532 161006 US 30 W CRAWFORD Spine LIH-S 41.9893474 -95.436094632 161006 US 30 W CRAWFORD Spine LIH-S 41.9893474 -95.43609597 161102 US 30 W CRAWFORD Spine LIH-S 42.004938 -95.43609597 161103 US 30 W CRAWFORD Denison Spine <t< td=""><td>41.9479824 95.4922435 161083 ARION AVE W CRAWFORD Arion Spine LIH-5 41.94798284 -95.43224773 161094 ARION AVE W CRAWFORD Arion Spine LIH-5 41.96728281 -95.4329773 161097 LINCOLN W CRAWFORD Dow City Spine LIH-5 41.9874151 -95.4329773 161097 Listant W CRAWFORD Dow City Spine LIH-5 41.9897415 -95.4326479 161090 US 30 W CRAWFORD Spine LIH-5 41.9897415 -95.4964740 161090 US 30 W CRAWFORD Spine LIH-5 41.9897416 -95.306479 161000 US 30 W CRAWFORD Spine LIH-5 41.9897416 -95.306479 161100 US 30 W CRAWFORD Spine LIH-5 42.0136932 -95.406479 161100 US 30 W CRAWFORD Spine LIH-5</td><td>41.9679824 -95,4922435 161083 ARION ME W CRAWFORD Arion Spine LIH-5 41.96728281 -95,4922435 161097 LINCOLM W CRAWFORD Arion Spine LIH-5 41.96728281 -95,4923073 161097 LINCOLM W CRAWFORD Spine LIH-5 41.96728281 -95,4926973 161097 LINCOLM W CRAWFORD Spine LIH-5 41.9693471 -95,5261297 161097 UK CRAWFORD Spine LIH-5 41.9693471 -95,5284799 161090 US 30 W CRAWFORD Spine LIH-5 41.96914002 -95,4945425 161070 US 30 W CRAWFORD Spine LIH-5 41.96914002 -95,4945427 161044 US 30 W CRAWFORD Spine LIH-5 41.96914002 -95,4945427 161104 US 30 W CRAWFORD Spine LIH-5 42.0204908 -95,4946400 U</td><td>41.9478084 495.4932435 1401083 ARRON ANE W CRAWFORD Arrion Spine LIH5 41.9478084 495.4932437 1401097 LAROUN ANE W CRAWFORD Arrion Spine LIH5 41.947808281 495.49309573 1401097 LRKOUN W CRAWFORD Dow City Spine LIH5 41.94874181 495.7512227 1401097 PEARLS T W CRAWFORD Spine LIH5 41.948974181 495.7512227 1401097 LRS 30 W CRAWFORD Spine LIH5 41.94897418 495.7512227 1401096 LS 30 W CRAWFORD Spine LIH5 41.94897418 495.7512227 1401096 LS 30 W CRAWFORD Spine LIH5 41.94897419 141.0497 LS 30 W CRAWFORD Denison Spine LIH5 42.013803 495.33864479 140109 LS 30 W CRAWFORD Denison Spine LIH5</td><td>41.9479884 -95,4923435 161093 ARON AVE W CRAWFORD Aron Spine LH+5 Print LH+5 41.94738281 -95,4920777 161094 ARON AVE W CRAWFORD Aron Spine LH+5 LH+5 41.98794281 -95,4920777 161077 PE-ALL ST W CRAWFORD Spine LH+5 LBmrow 41.98974151 -95,27617927 161007 LHCOLN W CRAWFORD Spine LH+5 LBmrow 41.98974161 -95,27617927 161007 LHCOLN W CRAWFORD Spine LH+5 LBmrow 41.98974161 -95,27617927 161007 US 30 W CRAWFORD Spine LH+5 LBmrow 41.98974162 -95,2864190 161007 US 30 W CRAWFORD Spine LH+5 LBmrow 41.98974162 -95,2864190 161007 US 30 W CRAWFORD Spine LH+5 LBmrow 42.00498384 -95,3984479<!--</td--><td>41.972828. 95,492243 161093 ARION AVE W CRAWTORD Arion Spine LH+5 41.947282A 95,4677779 161094 ARION AVE W CRAWTORD Arion Spine LH+5 LH+5 41.94782B2 95,4677779 161097 LHCOLN W
 CRAWTORD Dow CIty Spine LH+5 LB+5 41.9678A151 95,761297 161099 US 30 W CRAWTORD Spine LH+5 LB+5 41.9874151 95,761297 161099 US 30 W CRAWTORD Spine LH+5 LB+5 41.9874154 95,761297 161009 US 30 W CRAWTORD Spine LH+5 LB+5 41.9874164 95,761297 161009 US 30 W CRAWTORD Spine LH+5 LB+6 41.9874169 95,1622162 161009 US 30 W CRAWTORD Spine LH+5 LB+6 41.9887146 95,162176 US 30 W <td< td=""></td<></td></td></t<></td></td></t<> | 41.9479884 -95.4677779 161094 ARION AVE W CRAWFORD Arion Spine LIH-5 Print LIH-5 Print </td <td>41.9479884 -95.49233435 161083 ARION AVE W CRAWFORD Arion Spine LIH-5 41.94746539 -95.4677779 161094 ARION AVE W CRAWFORD Arion Spine LIH-5 41.96788281 -95.49309373 161097 LINCOLN W CRAWFORD Dow CIty Spine LIH-5 41.88974151 -95.57612927 161063 US 30 W CRAWFORD Spine LIH-5 41.9893471 -95.5286499 161066 US 30 W CRAWFORD Spine LIH-5 41.9893471 -95.3864959 161006 US 30 W CRAWFORD Spine LIH-5 41.9893714 -95.3864959 161109 US 30 W CRAWFORD Spine LIH-5 42.0239302 -95.43269597 161109 US 30 W CRAWFORD Spine LIH-5 42.0239302 -95.432642163 161109 US 30 W CRAWFORD Denison Spine LIH-5</td> <td>41.9479884 95.4922435 161094 ARION AVE W CRAWFORD Arion Spine LIH-S 41.9672881 -95.4922435 161094 ARION AVE W CRAWFORD Arion Spine LIH-S 41.9672821 -95.49209573 161097 LINCOLM W CRAWFORD Dow City Spine LIH-S 41.9872821 -95.49209573 161097 PEARLST W CRAWFORD Dow City Spine LIH-S 41.9893471 -95.4320972 161007 US 30 W CRAWFORD Spine LIH-S 41.9893471 -95.436094532 161006 US 30 W CRAWFORD Spine LIH-S 41.9893474 -95.436094632 161006 US 30 W CRAWFORD Spine LIH-S 41.9893474 -95.43609597 161102 US 30 W CRAWFORD Spine LIH-S 42.004938 -95.43609597 161103 US 30 W CRAWFORD Denison Spine <t< td=""><td>41.9479824 95.4922435 161083 ARION AVE W CRAWFORD Arion Spine LIH-5 41.94798284 -95.43224773 161094 ARION AVE W CRAWFORD Arion Spine LIH-5 41.96728281 -95.4329773 161097 LINCOLN W CRAWFORD Dow City Spine LIH-5 41.9874151 -95.4329773 161097 Listant W CRAWFORD Dow City Spine LIH-5 41.9897415 -95.4326479 161090 US 30 W CRAWFORD Spine LIH-5 41.9897415 -95.4964740 161090 US 30 W CRAWFORD Spine LIH-5 41.9897416 -95.306479 161000 US 30 W CRAWFORD Spine LIH-5 41.9897416 -95.306479 161100 US 30 W CRAWFORD Spine LIH-5 42.0136932 -95.406479 161100 US 30 W CRAWFORD Spine LIH-5</td><td>41.9679824 -95,4922435 161083 ARION ME W CRAWFORD Arion Spine LIH-5 41.96728281 -95,4922435 161097 LINCOLM W CRAWFORD Arion Spine LIH-5 41.96728281 -95,4923073 161097 LINCOLM W CRAWFORD Spine LIH-5 41.96728281 -95,4926973 161097 LINCOLM W CRAWFORD Spine LIH-5 41.9693471 -95,5261297 161097 UK CRAWFORD Spine LIH-5 41.9693471 -95,5284799 161090 US 30 W CRAWFORD Spine LIH-5 41.96914002 -95,4945425 161070 US 30 W CRAWFORD Spine LIH-5 41.96914002 -95,4945427 161044 US 30 W CRAWFORD Spine LIH-5 41.96914002 -95,4945427 161104 US 30 W CRAWFORD Spine LIH-5 42.0204908 -95,4946400 U</td><td>41.9478084 495.4932435 1401083 ARRON ANE W CRAWFORD Arrion Spine LIH5 41.9478084 495.4932437 1401097 LAROUN ANE W CRAWFORD Arrion Spine LIH5 41.947808281 495.49309573 1401097 LRKOUN W CRAWFORD Dow City Spine LIH5 41.94874181 495.7512227 1401097 PEARLS T W CRAWFORD Spine LIH5 41.948974181 495.7512227 1401097 LRS 30 W CRAWFORD Spine LIH5 41.94897418 495.7512227 1401096 LS 30 W CRAWFORD Spine LIH5 41.94897418 495.7512227 1401096 LS 30 W CRAWFORD Spine LIH5 41.94897419 141.0497 LS 30 W CRAWFORD Denison Spine LIH5 42.013803 495.33864479 140109 LS 30 W CRAWFORD Denison Spine LIH5</td><td>41.9479884 -95,4923435 161093 ARON AVE W CRAWFORD Aron Spine LH+5 Print LH+5 41.94738281 -95,4920777 161094 ARON AVE W CRAWFORD Aron Spine LH+5 LH+5 41.98794281 -95,4920777 161077 PE-ALL ST W CRAWFORD Spine LH+5 LBmrow 41.98974151 -95,27617927 161007 LHCOLN W CRAWFORD Spine LH+5 LBmrow 41.98974161 -95,27617927 161007 LHCOLN W CRAWFORD Spine LH+5 LBmrow 41.98974161 -95,27617927 161007 US 30 W CRAWFORD Spine LH+5 LBmrow 41.98974162 -95,2864190 161007 US 30 W CRAWFORD Spine LH+5 LBmrow 41.98974162 -95,2864190 161007 US 30 W CRAWFORD Spine LH+5 LBmrow 42.00498384 -95,3984479<!--</td--><td>41.972828. 95,492243 161093 ARION AVE W CRAWTORD Arion Spine LH+5 41.947282A 95,4677779 161094 ARION AVE W CRAWTORD Arion Spine LH+5 LH+5 41.94782B2 95,4677779 161097 LHCOLN W CRAWTORD Dow CIty Spine LH+5 LB+5 41.9678A151 95,761297 161099 US 30 W CRAWTORD Spine LH+5 LB+5 41.9874151 95,761297 161099 US 30 W CRAWTORD Spine LH+5 LB+5 41.9874154 95,761297 161009 US 30 W CRAWTORD Spine LH+5 LB+5 41.9874164 95,761297 161009 US 30 W CRAWTORD Spine LH+5 LB+6 41.9874169 95,1622162 161009 US 30 W CRAWTORD Spine LH+5 LB+6 41.9887146 95,162176 US 30 W <td< td=""></td<></td></td></t<></td> | 41.9479884 -95.49233435 161083 ARION AVE W CRAWFORD Arion Spine LIH-5 41.94746539 -95.4677779 161094 ARION AVE W CRAWFORD Arion Spine LIH-5 41.96788281 -95.49309373 161097 LINCOLN W CRAWFORD Dow CIty Spine LIH-5 41.88974151 -95.57612927
161063 US 30 W CRAWFORD Spine LIH-5 41.9893471 -95.5286499 161066 US 30 W CRAWFORD Spine LIH-5 41.9893471 -95.3864959 161006 US 30 W CRAWFORD Spine LIH-5 41.9893714 -95.3864959 161109 US 30 W CRAWFORD Spine LIH-5 42.0239302 -95.43269597 161109 US 30 W CRAWFORD Spine LIH-5 42.0239302 -95.432642163 161109 US 30 W CRAWFORD Denison Spine LIH-5 | 41.9479884 95.4922435 161094 ARION AVE W CRAWFORD Arion Spine LIH-S 41.9672881 -95.4922435 161094 ARION AVE W CRAWFORD Arion Spine LIH-S 41.9672821 -95.49209573 161097 LINCOLM W CRAWFORD Dow City Spine LIH-S 41.9872821 -95.49209573 161097 PEARLST W CRAWFORD Dow City Spine LIH-S 41.9893471 -95.4320972 161007 US 30 W CRAWFORD Spine LIH-S 41.9893471 -95.436094532 161006 US 30 W CRAWFORD Spine LIH-S 41.9893474 -95.436094632 161006 US 30 W CRAWFORD Spine LIH-S 41.9893474 -95.43609597 161102 US 30 W CRAWFORD Spine LIH-S 42.004938 -95.43609597 161103 US 30 W CRAWFORD Denison Spine <t< td=""><td>41.9479824 95.4922435 161083 ARION AVE W CRAWFORD Arion Spine LIH-5 41.94798284 -95.43224773 161094 ARION AVE W CRAWFORD Arion Spine LIH-5 41.96728281 -95.4329773 161097 LINCOLN W CRAWFORD Dow City Spine LIH-5 41.9874151 -95.4329773 161097 Listant W CRAWFORD Dow City Spine LIH-5 41.9897415 -95.4326479 161090 US 30 W CRAWFORD Spine LIH-5 41.9897415 -95.4964740 161090 US 30 W CRAWFORD Spine LIH-5 41.9897416 -95.306479 161000 US 30 W CRAWFORD Spine LIH-5 41.9897416 -95.306479 161100 US 30 W CRAWFORD Spine LIH-5 42.0136932 -95.406479 161100 US 30 W CRAWFORD Spine LIH-5</td><td>41.9679824 -95,4922435 161083 ARION ME W CRAWFORD Arion Spine LIH-5 41.96728281 -95,4922435 161097 LINCOLM W CRAWFORD Arion Spine LIH-5 41.96728281 -95,4923073 161097 LINCOLM W CRAWFORD Spine LIH-5 41.96728281 -95,4926973 161097 LINCOLM W CRAWFORD Spine LIH-5 41.9693471 -95,5261297 161097 UK CRAWFORD Spine LIH-5 41.9693471 -95,5284799 161090 US 30 W CRAWFORD Spine LIH-5 41.96914002 -95,4945425 161070 US 30 W CRAWFORD Spine LIH-5 41.96914002 -95,4945427 161044 US 30 W CRAWFORD Spine LIH-5 41.96914002 -95,4945427 161104 US 30 W CRAWFORD Spine LIH-5 42.0204908 -95,4946400 U</td><td>41.9478084 495.4932435 1401083 ARRON ANE W CRAWFORD Arrion Spine LIH5 41.9478084 495.4932437 1401097 LAROUN ANE W CRAWFORD Arrion Spine LIH5 41.947808281 495.49309573 1401097 LRKOUN W CRAWFORD Dow City Spine LIH5 41.94874181 495.7512227 1401097 PEARLS T W CRAWFORD Spine LIH5 41.948974181 495.7512227 1401097 LRS 30 W CRAWFORD Spine LIH5 41.94897418 495.7512227 1401096 LS 30 W CRAWFORD Spine LIH5 41.94897418 495.7512227 1401096 LS 30 W CRAWFORD Spine LIH5 41.94897419 141.0497 LS 30 W CRAWFORD Denison Spine LIH5 42.013803 495.33864479 140109 LS 30 W CRAWFORD Denison Spine LIH5</td><td>41.9479884 -95,4923435 161093 ARON AVE W CRAWFORD Aron Spine LH+5 Print LH+5 41.94738281 -95,4920777 161094 ARON AVE W CRAWFORD Aron Spine LH+5 LH+5 41.98794281 -95,4920777 161077 PE-ALL ST W CRAWFORD Spine LH+5 LBmrow 41.98974151 -95,27617927 161007 LHCOLN W CRAWFORD Spine LH+5 LBmrow 41.98974161 -95,27617927 161007 LHCOLN W CRAWFORD Spine LH+5 LBmrow 41.98974161 -95,27617927 161007 US 30 W CRAWFORD Spine LH+5 LBmrow 41.98974162 -95,2864190 161007 US 30 W CRAWFORD Spine LH+5 LBmrow 41.98974162 -95,2864190 161007 US 30 W CRAWFORD Spine LH+5 LBmrow 42.00498384 -95,3984479<!--</td--><td>41.972828. 95,492243 161093 ARION AVE W CRAWTORD Arion Spine LH+5 41.947282A 95,4677779 161094 ARION AVE W CRAWTORD Arion Spine LH+5 LH+5 41.94782B2 95,4677779 161097 LHCOLN W CRAWTORD Dow CIty Spine LH+5 LB+5 41.9678A151 95,761297 161099 US 30 W CRAWTORD Spine LH+5 LB+5 41.9874151 95,761297 161099 US 30 W CRAWTORD Spine LH+5 LB+5 41.9874154 95,761297 161009 US 30 W CRAWTORD Spine LH+5 LB+5 41.9874164 95,761297 161009 US 30 W CRAWTORD Spine LH+5 LB+6 41.9874169 95,1622162 161009 US 30 W CRAWTORD Spine LH+5 LB+6 41.9887146 95,162176 US 30 W <td< td=""></td<></td></td></t<> | 41.9479824 95.4922435 161083 ARION AVE W CRAWFORD Arion Spine LIH-5 41.94798284 -95.43224773 161094 ARION AVE W CRAWFORD Arion Spine LIH-5 41.96728281 -95.4329773 161097 LINCOLN W CRAWFORD Dow City Spine LIH-5 41.9874151 -95.4329773 161097 Listant W CRAWFORD Dow City Spine LIH-5 41.9897415 -95.4326479 161090 US 30 W CRAWFORD Spine LIH-5 41.9897415 -95.4964740 161090 US 30 W CRAWFORD Spine LIH-5 41.9897416 -95.306479 161000 US 30 W CRAWFORD Spine LIH-5 41.9897416 -95.306479 161100 US 30 W CRAWFORD Spine LIH-5 42.0136932 -95.406479 161100 US 30 W CRAWFORD Spine LIH-5 | 41.9679824 -95,4922435 161083 ARION ME W CRAWFORD Arion Spine LIH-5 41.96728281 -95,4922435 161097 LINCOLM W CRAWFORD Arion Spine LIH-5 41.96728281 -95,4923073 161097 LINCOLM W CRAWFORD Spine LIH-5 41.96728281 -95,4926973 161097 LINCOLM W CRAWFORD Spine LIH-5 41.9693471 -95,5261297 161097 UK CRAWFORD Spine LIH-5 41.9693471 -95,5284799 161090 US 30 W CRAWFORD Spine LIH-5 41.96914002 -95,4945425 161070 US
30 W CRAWFORD Spine LIH-5 41.96914002 -95,4945427 161044 US 30 W CRAWFORD Spine LIH-5 41.96914002 -95,4945427 161104 US 30 W CRAWFORD Spine LIH-5 42.0204908 -95,4946400 U | 41.9478084 495.4932435 1401083 ARRON ANE W CRAWFORD Arrion Spine LIH5 41.9478084 495.4932437 1401097 LAROUN ANE W CRAWFORD Arrion Spine LIH5 41.947808281 495.49309573 1401097 LRKOUN W CRAWFORD Dow City Spine LIH5 41.94874181 495.7512227 1401097 PEARLS T W CRAWFORD Spine LIH5 41.948974181 495.7512227 1401097 LRS 30 W CRAWFORD Spine LIH5 41.94897418 495.7512227 1401096 LS 30 W CRAWFORD Spine LIH5 41.94897418 495.7512227 1401096 LS 30 W CRAWFORD Spine LIH5 41.94897419 141.0497 LS 30 W CRAWFORD Denison Spine LIH5 42.013803 495.33864479 140109 LS 30 W CRAWFORD Denison Spine LIH5 | 41.9479884 -95,4923435 161093 ARON AVE W CRAWFORD Aron Spine LH+5 Print LH+5 41.94738281 -95,4920777 161094 ARON AVE W CRAWFORD Aron Spine LH+5 LH+5 41.98794281 -95,4920777 161077 PE-ALL ST W CRAWFORD Spine LH+5 LBmrow 41.98974151 -95,27617927 161007 LHCOLN W CRAWFORD Spine LH+5 LBmrow 41.98974161 -95,27617927 161007 LHCOLN W CRAWFORD Spine LH+5 LBmrow 41.98974161 -95,27617927 161007 US 30 W CRAWFORD Spine LH+5 LBmrow 41.98974162 -95,2864190 161007 US 30 W CRAWFORD Spine LH+5 LBmrow 41.98974162 -95,2864190 161007 US 30 W CRAWFORD Spine LH+5 LBmrow 42.00498384 -95,3984479 </td <td>41.972828. 95,492243 161093 ARION AVE W CRAWTORD Arion Spine LH+5 41.947282A 95,4677779 161094 ARION AVE W CRAWTORD Arion Spine LH+5 LH+5 41.94782B2 95,4677779 161097 LHCOLN W CRAWTORD Dow CIty Spine LH+5 LB+5 41.9678A151 95,761297 161099 US 30 W CRAWTORD Spine LH+5 LB+5 41.9874151 95,761297 161099 US 30 W CRAWTORD Spine LH+5 LB+5 41.9874154 95,761297 161009 US 30 W CRAWTORD Spine LH+5 LB+5 41.9874164 95,761297 161009 US 30 W CRAWTORD Spine LH+5 LB+6 41.9874169 95,1622162 161009 US 30 W CRAWTORD Spine LH+5 LB+6 41.9887146 95,162176 US 30 W <td< td=""></td<></td> | 41.972828. 95,492243 161093 ARION AVE W CRAWTORD Arion Spine LH+5 41.947282A 95,4677779 161094 ARION AVE W CRAWTORD Arion Spine LH+5 LH+5 41.94782B2 95,4677779 161097 LHCOLN W CRAWTORD Dow CIty Spine LH+5 LB+5 41.9678A151 95,761297 161099 US 30 W CRAWTORD Spine LH+5 LB+5 41.9874151 95,761297 161099 US 30 W CRAWTORD Spine LH+5 LB+5 41.9874154 95,761297 161009 US 30 W CRAWTORD Spine LH+5 LB+5 41.9874164 95,761297 161009 US 30 W CRAWTORD Spine LH+5 LB+6 41.9874169 95,1622162 161009 US 30 W CRAWTORD Spine LH+5 LB+6 41.9887146 95,162176 US 30 W <td< td=""></td<> |

	<u> </u>											<u> </u>		iiid s	-5		<u> </u>		<u>ч</u> Р	
Comments							Slightly bent				L arrow		L arrow					R arrow	Dbl arrow	
Ameri- cas_b																				
Loop Number																				
ooo Jooo																				
Spine Code	CIH-S	S-HI7	CIH-S	CIH-S	S-HI7	S-HI7	S-HI7	S-HI7	S-HI7	CIH-S	LIH-S- M6-1(L)	S-HI7	LIH-S- M6-1(L)	LIH-S- M6-1(R)	S-HI7	CIH-S	CIH-S	LIH-S- M6-1(R)	LIH- S-M6-4	LIH-S
Spine or Loop	Spine	Spine	Spine	Spine	Spine	Spine	Spine	Spine	Spine	Spine	Spine	Spine	Spine	Spine	Spine	Spine	Spine	Spine	Spine	Spine
City	Jefferson		Ralston	Ralston	Ralston								Jefferson	Scranton	Grand Junction	Grand Junction	Scranton	Scranton		
County	GREENE	GREENE	GREENE	GREENE	GREENE	GREENE	GREENE	GREENE	GREENE	GREENE	GREENE	GREENE	GREENE	GREENE	GREENE	GREENE	GREENE	GREENE	GREENE	GREENE
Direction	В	ш	П	П	ш	ш	П	ш	ш	ш	Е	П	В	Э	ш	ш	ш	ш	П	П
Route	E LINCOLN WAY	E39	E39 / 210ТН ST	E39 / 210ТН ST	E39 / 210ТН ST	E52	E23	E53	E53	E53	E23	E53 / 240ТН ST	E53 / WEST- WOOD DR	ELM ST	MAIN ST	MAIN ST	STATE ST	STATE ST	0E SN	US 30
Object ID	160820	160784	160769	160775	160776	160809	160812	160824	160826	160828	160833	160801	160815	160796	160837	160840	160790	160793	160804	160843
Longitude	-94.37661409	-94.57044152	-94.62766804	-94.62471765	-94.62217614	-94.45389917	-94.49272159	-94.35778205	-94.31843804	-94.27988639	-94.24371147	-94.54086574	-94.3972042	-94.54448499	-94.24065998	-94.23170468	-94.55078637	-94.54620755	-94.5536017	-94.20710948
Latitude	42.0151453	42.0487715	42.04877393	42.04871925	42.04878579	42.00788256	42.00790229	42.01498581	42.01472461	42.02206638	42.02219485	42.0080399	42.01105036	42.01525704	42.03149101	42.03149101	42.02237009	42.02244134	42.03439121	42.03257887
Status	Replace damaged/ missing sign	Field verified	Replace damaged/ missing sign	Field verified	Field verified	Field verified	Field verified	Field verified	Field verified											

				41/									-5				<u> </u>		, -		
Comments		Up and l arrow		R arrow		Up an r arrow	Dbl arrow		Larrow		Larrow					DNA arrow		Dbl arrow	R arrow		Larrow
Ameri- cas_b																					
Loop Number																					
Loop																					
Spine Code	LIH-S	LIH-S- M6-6(L)	LIH-S	LIH-S- M6-1(R)	LIH-S	LIH-S- M6-6(R)	LIH- S-M6-4	LIH-S	LIH-S- M6-1(L)	S-HI7	LIH-S- M6-1(L)	CIH-S	LIH-S	S-HI7	CIH-S	LIH- S-M6-4	S-HI7	LIH- S-M6-4	LIH-S- M6-1(R)	S-HI7	LIH-S- M6-1(L)
Spine or Loop	Spine	Spine	Spine	Spine	Spine	Spine	Spine	Spine	Spine	Spine	Spine	Spine	Spine	Spine	Spine	Spine	Spine	Spine	Spine	Spine	Spine
City	Jefferson		Grand Junction	Grand Junction	Scranton	Scranton	Jefferson	Scranton	Scranton	Scranton							Jefferson	Grand Junction		Grand Junction	Scranton
County	GREENE	GREENE	GREENE	GREENE	GREENE	GREENE	GREENE	GREENE	GREENE	GREENE	GREENE	GREENE	GREENE	GREENE	GREENE	GREENE	GREENE	GREENE	GREENE	GREENE	GREENE
Direction	Е	z	z	z	z	z	z	z	z	z	z	z	z	z	z	z	z	S	S	S	S
Route	W LINCOLN WAY	IA 144	IA 144 / 8TH ST	IA 144 / 8TH ST	IA 25 / LO- CUST ST	IA 25 / LOCUST ST	IA 4 / N ELM ST	KENDRICK ST	MAIN ST	MAIN ST	N58	N58	N58	N58	59N	P14	W LINCOLN WAY	IA 144	IA 144 / 8TH ST	IA 144 / 8TH ST	IA 25 / LO- CUST ST
Object ID	160818	160830	160832	160836	160788	160806	160822	160800	160792	160798	160763	160767	160780	160781	160786	160810	160816	160838	160831	160835	160787
Longitude	-94.38680108	-94.24183667	-94.24168932	-94.24186608	-94.55130251	-94.55124516	-94.37709652	-94.54156324	-94.54486324	-94.54503064	-94.62854978	-94.62864671	-94.62860274	-94.62861133	-94.55134279	-94.45456052	-94.39649395	-94.24114242	-94.24263797	-94.2426199	-94.55206958
Latitude	42.01497765	42.02150088	42.02368832	42.03112918	42.02330357	42.02207204	42.01457178	42.0089389	42.02206934	42.01633804	42.06236963	42.05001653	42.05465137	42.0522942	42.0355219	42.00639312	42.01255443	42.03245589	42.02385542	42.03109902	42.02330278
Status	Field verified	Field verified	Field verified	Field verified	Field verified	Field verified	Field verified	Field verified	Field verified	Field verified	Field verified	Field verified	Field verified	Field verified	Field verified	Field verified	Field verified	Field verified	Field verified	Field verified	Field verified

	' 'P	<u> </u>								<u> </u>			.5.				2.	- 45			
Comments		Dbl arrow	L arrow		L arrow	Dbl arrow	Dbl arrow	Trim tree or move												R arrow	
Ameri- cas_b																					
Loop Number																					
doo7									LIH-L- M6-6(R)												
Spine Code	CIH-S	LIH- S-M6-4	LIH-S- M6-1(L)	S-HI7	LIH-S- M6-1(L)	LIH- S-M6-4	LIH- S-M6-4	S-HI7		S-HI7	S-HI7	LIH-S- M6-1(L)	S-HI7	LIH-S- M6-1(R)	S-HI7						
Spine or Loop	Spine	Spine	Spine	Spine	Spine	Spine	Spine	Spine	Соор	Spine											
City		Jefferson	Scranton	Scranton	Scranton			Jefferson												Scranton	Jefferson
County	GREENE	GREENE	GREENE	GREENE	GREENE	GREENE	GREENE	GREENE	GREENE	GREENE	GREENE	GREENE	GREENE	GREENE	GREENE	GREENE	GREENE	GREENE	GREENE	GREENE	GREENE
Direction	S	S	S	S	S	S	S	S	*	*	>	*	*	*	*	*	*	*	>	>	*
Route	IA 25 / N65	IA 4 / N ELM ST	KENDRICK ST	MAIN ST	MAIN ST	N65	P14	W LINCOLN WAY	E39 / 210ТН ST	222ND ST	E39	E39 / 210ТН ST	E39 / 210ТН ST	E39 / 210ТН ST	E53	E23	E23	E53	E53	E53 / 240ТН ST	E53 / WEST- WOOD DR
Object ID	160785	160821	160799	160794	160795	160803	160807	160814	160770	160841	160783	160771	160777	160778	160808	160811	160825	160827	160829	160802	160813
Longitude	-94.55227709	-94.37757896	-94.5422869	-94.54560368	-94.54577143	-94.57181481	-94.45522529	-94.39728776	-94.62761235	-94.20809525	-94.57273756	-94.62762041	-94.62285334	-94.62538846	-94.45621553	-94.49441098	-94.31999756	-94.28128187	-94.24368375	-94.54075684	-94.39795744
Latitude	42.03405341	42.0159588	42.00890875	42.02215777	42.01635285	42.05065684	42.00971699	42.01251265	42.049386	42.03339062	42.04946672	42.04939538	42.04938357	42.04934334	42.00852391	42.00853033	42.01544242	42.02273931	42.02287406	42.00867078	42.01180849
Status	Field verified	Field verified	Field verified	Field verified	Field verified	Field verified	Field verified	Field verified	Field verified	Field verified	Field verified	Field verified	Field verified	Field verified	Field verified	Field verified	Field verified	Field verified	Field verified	Field verified	Field verified

	<u> </u>						<u> </u>					1153	arra	<u> </u>		50 ///		
Comments		R arrow	L arrow		R arrow		Dbl arrow	Dbl arrow	L arrow			Bent bot- tom right corner		Erosion around sign	L arrow			
Ameri- cas_b																		
Loop Number																		
apo) doo7													LIH- L-M6-4	LIH-L	LIH-L- M6-1(L)	T-HI-T	LIH-L	T-H-I
Spine Code	LIH-S	LIH-S- M6-1(R)	LIH-S- M6-1(L)	S-HI7	LIH-S- M6-1(R)	S-HI7	LIH- S-M6-4	LIH- S-M6-4	LIH-S- M6-1(L)	S-HI7	S-HI7	S-HI7						
Spine or Loop	Spine	Spine	Spine	Spine	Spine	Spine	Spine	Spine	Spine	Spine	Spine	Spine	Loop	Loop	Loop	Loop	Loop	Гоор
City		Scranton	Grand Junction	Grand Junction	Scranton	Scranton	Ralston				Jefferson	Jefferson						
County	GREENE	GREENE	GREENE	GREENE	GREENE	GREENE	GREENE	GREENE	GREENE	GREENE	GREENE	GREENE	HARRISON	HARRISON	HARRISON	HARRISON	HARRISON	HARRISON
Direction	W	Ж	Ж	М	W	W	М	Ж	М	×	*	*	ш	ш	ш	ш	ш	Э
Route	E53/235ТН ST	ELM ST	IA 144 / 8TH ST	MAIN ST	STATE ST	STATE ST	0E SN	0E SN	0E SN	08 SU	W LINCOLN WAY	W LINCOLN WAY	215TH ST	231ST ST	240TH ST	NIAGARA TRAIL	US 30	US 30
Object ID	160823	160797	160834	160839	160789	160791	160779	160805	160844	160845	160817	160819	161065	160986	160983	160970	160947	160950
Longitude	-94.3576655	-94.54458719	-94.24156456	-94.23230773	-94.55062927	-94.54616049	-94.62200555	-94.5501306	-94.20709851	-94.16521716	-94.3860605	-94.37827706	-95.71064902	-95.73391622	-95.74246218	-95.82489967	-96.09544706	-96.02565857
Latitude	42.01565666	42.01588791	42.03203375	42.03209406	42.02305727	42.02307376	42.0477971	42.03493805	42.03327948	42.03493581	42.01544098	42.01540038	41.69626835	41.67369067	41.66001455	41.60979524	41.55079821	41.55096387
Status	Replace damaged/ missing sign	Field verified	Field verified	Field verified	Field verified	Field verified	Field verified	Field verified	Field verified	Field verified	Field verified	Replace damaged/ missing sign	Replace damaged/ missing sign	Field verified	Field verified	Replace damaged/ missing sign	Field verified	Field verified

	50 //10	
Missouri Spine or Spine Loop Code Number Missouri Loop Code Code Number Loop Code Number Loop Code Number LIH-L LIH-L Spine LIH-S- M6-1(L) Woodbine Spine LIH-S- Bunlap Spine LIH-S- Dunlap Spine LIH-S- LIH-S- Dunlap Spine LIH-S- LIH-S- LIH-S- M6-1(L) M6-1(L) M6-1(L) M6-1(L) LIH-S- Missouri Spine		R arrow
Missouri Loop Code Code Missouri Loop Code Code Missouri Loop Code Adiley Loop Code Co		
Missouri Loop Code Missouri Loop Code Waltey Loop Code Valley Loop Code Nassouri Spine LIH-S- Spine LIH-S- Spine LIH-S- M6-1(L) Woodbine Spine LIH-S- M6-1(L) Dunlap Spine LIH-S- M6-1(L) Dunlap Spine LIH-S- M6-1(L) Moodbine Spine LIH-S- M6-1(L) Dunlap Spine LIH-S- M6-1(L) Dunlap Spine LIH-S- M6-1(R) Missouri Spine LIH-S- Valley Spine LIH-S- M6-1(R)		
Missouri City Spine or Loop Walley Loop Valley Loop Spine Spine Spine Spine Woodbine Spine Dunlap Spine Dunlap Spine Dunlap Spine Dunlap Spine Dunlap Spine Missouri Spine Spine Spine Spine Spine Missouri Spine	LIH-L	LIH-L- M6.1(R)
Missouri Woodbine Woodbine Duntap Duntap Duntap Duntap Duntap Missouri Valley Missouri		
	Loop	Loop
ISON ISON ISON ISON ISON ISON ISON ISON	Valley	
HARRISON	HARRISON	HARRISON
Direction E E E E E E E E E E E E E	z	zz
US 30 US 30 US 30 US 30 128TH TRL 166TH ST 180TH	ST	NIAGARA TRL NIAGARA TRI
160955 160951 161028 161023 161005 161041 161043 161043 161043 161057 160979 160979	160971	161029
-95.91473015 -95.97434163 -95.62354593 -95.64573622 -95.64573622 -95.69306624 -95.69727262 -95.69727262 -95.69727262 -95.69727262 -95.70220246 -95.70220246 -95.70250246 -95.7089123	-95.81459647	-95.80715812
41.5501819 41.5501819 41.5501819 41.81969309 41.81960645 41.74375876 41.74345614 41.74345614 41.8540586 41.85402728 41.64279324 41.55630788	41.62388128	41.63459187
Field verified sign Field verified sign Field verified verified verified sign Field verified Field Field verified Field	damaged/ missing sign Field	rieta verified Field

							<u> </u>		1115			213						
COULD NOT AC- CESS.			WS	WS AND LOH	WS AND LOH		WS	R arrow		Dir is north. Diag arrow	R arrow			R arrow		Some damage	WS	
	LIH-L- M6-1(S)	LIH-L- M6-1(R)	LIH-L- M6-1(L)	LIH-L	LIH-L- M6-1(L)	LIH-L- M6-1(L)	LIH-L- M6-1(R)											
								LIH-S- M6-1(R)	S-HI7	LIH-S- M6-2(R)	LIH-S- M6-1(R)	S-HI7	S-HI7	LIH-S- M6-1(R)	S-HI7	S-HI7	LIH- S-M6-4	
	Loop	Loop	Loop	Гоор	Loop	Гоор	Loop	Spine	Spine	Spine	Spine	Spine	Spine	Spine	Spine	Spine	Spine	
								Dunlap	Dunlap	Dunlap	Dunlap		Dunlap	Woodbine	Woodbine		Missouri Valley	
	HARRISON	HARRISON	HARRISON	HARRISON	HARRISON	HARRISON	HARRISON	HARRISON	HARRISON	HARRISON	HARRISON	HARRISON	HARRISON	HARRISON	HARRISON	HARRISON	HARRISON	
	z	z	z	z	z	z	z	z	z	z	z	z	z	z	z	z	z	
	PARKER TRL	QUINCY TRL	5 6ТН ST	US 30	US 30	0S 30	US 30	12TH ST	ZND ST	IA 37 / IOWA AVE	L 66 / TOLE- DO AVE	997	LINCOLN LINCOLN	LINCOLN	LINCOLN	LOESS HILLS TRL	5 6ТН ST	
	160990	160996	160957	160967	160975	160994	160982	161044	161040	161060	161037	161034	161045	161010	161014	160965	160960	
	-95.74153662	-95.72208524	-95.88736244	-95.8238661	-95.79790622	-95.72333815	-95.74769592	-95.59326344	-95.60288787	-95.59466316	-95.60527746	-95.6099253	-95.59253653	-95.70277535	-95.70252388	-95.88431742	-95.88760972	
	41.66416001	41.69593173	41.55564382	41.60845002	41.63550757	41.6821878	41.6596999	41.8545227	41.85284881	41.85465623	41.84725036	41.82134566	41.85572626	41.74303401	41.73338716	41.52867687	41.55613126	
	Replace damaged/ missing sign	Field verified	Field verified	Field verified	Field verified	Field verified	Field verified	Field verified	Replace damaged/ missing sign	Field verified	Field verified	Field verified	Field verified	Field verified	Field verified	Field verified	Field verified	dasd
		41.66416001 -95.74153662 160990 PARKER TRL N HARRISON Loop M6-1(S)	41.66416001 -95.74153662 160990 PARKER TRL N HARRISON Loop M6-1(S) M6-1(S) A1.69593173 -95.72208524 160996 QUINCY TRL N HARRISON Loop M6-1(R) M6-1(R)	41.66416001 -95.74153662 160990 PARKER TRL N HARRISON Loop LIH-L- 41.69593173 -95.72208524 160996 QUINCY TRL N HARRISON Loop LIH-L- 41.55564382 -95.88736244 160957 S 6TH ST N HARRISON Loop LIH-L- M6-1(L) M6-1(L) M6-1(L) M6-1(L) M6-1(L)	41.66416001 -95.74153662 160990 PARKER TRL N HARRISON Loop LIH-L-M6-1(S) 41.69593173 -95.72208524 160996 QUINCY TRL N HARRISON Loop LIH-L-M6-1(R) 41.55564382 -95.88736244 160957 S 6TH ST N HARRISON Loop LIH-L-M6-1(L) 41.60845002 -95.8238661 160967 US 30 N HARRISON Loop LIH-L-M6-1(L)	41.66416001 -95.74153662 160996 PARKET TRL N HARRISON LOOP LIH-L-M6-1(S) 41.69593173 -95.72208524 160996 QUINCY TRL N HARRISON Loop LIH-L-M6-1(R) 41.60845002 -95.8238661 160967 US 30 N HARRISON LOop LIH-L-M6-1(R) 41.63550757 -95.79790622 160975 US 30 N HARRISON LOop LIH-L-M6-1(L) 41.63550757 -95.79790622 160975 US 30 N HARRISON LOop LIH-L-M6-1(L)	41.66416001 -95.74153662 160990 PARKER TRL N HARRISON Loop LIH-L-M6-1(S) 41.69593173 -95.72208524 160996 QUINCY TRL N HARRISON Loop LIH-L-M6-1(R) 41.69593264382 -95.8238661 160957 S 6TH ST N HARRISON Loop LIH-L-M6-1(L) 41.60845002 -95.8238661 160967 US 30 N HARRISON Loop LIH-L-M6-1(L) 41.6821878 -95.72333815 160994 US 30 N HARRISON Loop LIH-L-M6-1(L) 41.6821878 -95.72333815 160994 US 30 N HARRISON Loop LIH-L-M6-1(L)	41.66416001 -95.74133662 160990 PARKER TRL N HARRISON Loop LIH-L-M6-1(S) 41.69593173 -95.72208524 160996 QUINCY TRL N HARRISON LOop LIH-L-M6-1(R) 41.55564382 -95.8238661 160967 S 6TH ST N HARRISON LOop LIH-L-M6-1(R) 41.68560757 -95.79790622 160975 US 30 N HARRISON LOop LIH-L-M6-1(L) 41.6821878 -95.72333815 160994 US 30 N HARRISON LOop LIH-L-M6-1(L) 41.6596999 -95.74769592 160975 US 30 N HARRISON LOop LIH-L-M6-1(L) 41.6596999 -95.74769592 160976 US 30 N HARRISON Loop LIH-L-M6-1(L)	41.66416001 -95.74153662 160990 PARKER TRL N HARRISON LOOP LIH-L-M6-1(S) 41.69593173 -95.72208524 160996 QUINCY TRL N HARRISON Loop LIH-L-M6-1(R) 41.69593173 -95.82736244 160967 S 6TH ST N HARRISON Loop LIH-L-M6-1(L) 41.63550757 -95.8233661 160967 US 30 N HARRISON Loop LIH-L-M6-1(L) 41.63550757 -95.79790622 160975 US 30 N HARRISON Loop LIH-L-M6-1(L) 41.6596999 -95.74769592 160982 US 30 N HARRISON Loop LIH-L-M6-1(L) 41.8545227 -95.59326344 161044 12TH ST N HARRISON Dunlap Spine LIH-L-M6-1(R) A1.8545227 -95.59326344 161044 12TH ST N HARRISON Dunlap Spine LIH-L-M6-1(R)	41.66416001 -95.74153662 160990 PARKER TRL N HARRISON Loop LIH-L-Mo-1(s) 41.66593173 -95.72208524 160996 QUINCY TRL N HARRISON Loop LIH-L-Mo-1(s) 41.55564382 -95.88736244 160957 5 6TH 5T N HARRISON Loop LIH-L-Mo-1(s) 41.6556020 -95.7233815 160975 US 30 N HARRISON Loop LIH-L-Mo-1(s) 41.6526999 -95.7233815 160994 US 30 N HARRISON Loop LIH-L-Mo-1(s) 41.6526999 -95.74769592 160982 US 30 N HARRISON Loop LIH-L-Mo-1(s) 41.85284881 -95.50288787 161044 12TH 5T N HARRISON Dunlap Spine LIH-S-Mo-1(s) 41.85284881 -95.60288787 161040 ZND 5T N HARRISON Dunlap Spine LIH-S-Mo-1(s)	41.66416001 -95.7453662 160990 PARKER TRL N HARRISON Loop LIH-L-M6-1(S) 41.69593173 -95.72208524 160996 QUINCY TRL N HARRISON Loop LIH-L-M6-1(L) 41.50564382 -95.82736544 160957 S 6TH ST N HARRISON Loop LIH-L-M6-1(L) 41.60845002 -95.8238661 160967 US 30 N HARRISON Loop LIH-L-M6-1(L) 41.63550757 -95.77333815 160994 US 30 N HARRISON Loop LIH-L-M6-1(L) 41.6356099 -95.74769592 160982 US 30 N HARRISON Loop LIH-L-M6-1(R) 41.635260757 -95.73233815 160994 US 30 N HARRISON Loop LIH-L-M6-1(R) 41.659699 -95.74769592 160982 US 30 N HARRISON Dunlap Spine LIH-L-M6-1(R) 41.85284688 -95.69266316 161040 2ND 5T N HARRISON Dunlap Spine LIH-S<	41.6546001 -95.7415362 160990 PARKER TRL N HARRISON LOOP LIH-L-MG-1(R) 41.69593173 -95.72208524 160996 QUINCY TRL N HARRISON LOOP LIH-L-MG-1(R) 41.63564382 -95.88736244 160957 5 6TH ST N HARRISON LOOP LIH-L-MG-1(R) 41.63564382 -95.87730622 160975 US 30 N HARRISON LOOP LIH-L-MG-1(R) 41.63560757 -95.774769592 160982 US 30 N HARRISON LOOP LIH-L-MG-1(R) 41.6556999 -95.74769592 160982 US 30 N HARRISON Dunlap Spine LIH-S-MG-1(R) 41.8528488 -95.60288787 161040 2ND ST N HARRISON Dunlap Spine LIH-S-MG-1(R) 41.8545227 -95.9946316 161040 LA3.7 IOWA N HARRISON Dunlap Spine LIH-S-MG-1(R) 41.84725036 -95.60227746 161037 L66.70LE N HARRISON	41.65416001 -95.74153662 160990 PARKER TRL N HARRISON LIPH-L 41.6593173 -95.72208524 160996 QUINCY TRL N HARRISON Loop LIPH-L 41.659450173 -95.72208524 160997 S 6TH ST N HARRISON Loop LIPH-L 41.60845002 -95.8238641 160967 LG 30 N HARRISON Loop LIPH-L 41.68520757 -95.79790622 160975 US 30 N HARRISON Loop LIPH-L 41.685465623 -95.79790622 160994 US 30 N HARRISON Loop LIPH-L 41.6854687 -95.79766892 161044 12TH ST N HARRISON Loop LIPH-L 41.85465623 -95.60268787 161040 LA ATT LOWA N HARRISON Dunlap Spine LIH-S 41.85465623 -95.60268787 161040 LA ATT LOWA N HARRISON Dunlap Spine LIH-S 41.82726062 <t< td=""><td>41.66416001 -95,74153662 160990 PARKER TRL N HARRISON Luht. Luht. 41.66416001 -95,7415362 160996 QUINCY TRL N HARRISON Loop Luht. 41.69573173 -95,72208524 160996 QUINCY TRL N HARRISON Loop Luht. 41.63564382 -95,88736244 160997 S 6TH ST N HARRISON Loop Luht. 41.6356073 -95,7373062 160975 US 30 N HARRISON Loop Luht. 41.6356073 -95,74769592 160997 US 30 N HARRISON Loop Luht. 41.6356999 -95,74769592 16094 US 30 N HARRISON Loop Luht. 41.8545227 -95,7946316 161044 12TH ST N HARRISON Dunlap Spine Luhts. 41.85465623 -95,5946316 161040 12TH ST N HARRISON Dunlap Spine Luhts. 41.82465623</td><td> 1.66416001 95.74153662 160990 PARKER TRL N HARRISON LOOP LIH-L. 41.6593173 95.72208524 160996 QUINCY TRL N HARRISON LOOP LIH-L. 41.65864382 95.8238641 160957 LOOP LIH-L. 41.62845022 95.72208524 160967 LOOP LIH-L. 41.62845022 95.72730815 160994 LOS 30 N HARRISON LOOP LIH-L. 41.62850795 95.72790622 160994 LOS 30 N HARRISON LOOP LIH-L. 41.62850795 95.72790622 160994 LOS 30 N HARRISON LOOP LIH-L. 41.62850797 95.72790622 160994 LOS 30 N HARRISON LOOP LIH-L. 41.8545022 95.7276932 161040 LAT ST / LOWA N HARRISON Duniap Spine LIH-S 41.8545023 95.6022774 161040 LOOP LOOP LIH-S 41.8545026 95.6022774 161041 LOOP LOOP LIH-S 41.8545026 95.6022774 161040 LOOP LOOP LIH-S 41.8545026 95.602774 161040 LOOP LOOP LIH-S 41.854600 10.854000 10.854000 10.854000 10.85400 10.85400 10.854000 10.854000 10.854000 10.854000 10.854000 10.854000 10.854000 10.854000 10.854000 10.854000 10.854000 10.854000 10.854000 10.854000 10.854000 10</td><td> 1.69563173 -95.74733662 160996 PARRER TRL N HARRISON Loop LIH-L- 41.69593173 -95.72208224 160996 QUINCY TRL N HARRISON Loop LIH-L- 41.69593173 -95.72208224 160996 QUINCY TRL N HARRISON Loop LIH-L- 41.608-6302 -95.82738615 160994 Li 30 N HARRISON Loop LIH-L- 41.608-6302 -95.7270822 160995 Li 30 N HARRISON Loop LIH-L- 41.6258075 -95.7270820 160996 Li 30 N HARRISON Loop LIH-L- 41.6258075 -95.7270820 160996 Li 30 N HARRISON Loop LIH-L- 41.8546252 -95.6028776 161090 Li 47 / LOWA N HARRISON Dunlap Spine LIH-S 41.8546262 -95.60527746 161090 LIM-CUIA N HARRISON Dunlap Spine LIH-S 41.8575026 -95.6052736 161090 LIM-CUIA N HARRISON Dunlap Spine LIH-S 41.8575026 -95.60527365 161090 LIM-CUIA N HARRISON Dunlap Spine LIH-S 41.8575026 -95.60527365 161010 LIM-CUIA N HARRISON Dunlap Spine LIH-S 41.8575026 -95.60527365 161010 LIM-CUIA N HARRISON Dunlap Spine LIH-S 41.85738176 -95.9025385 161010 LIM-CUIA N HARRISON Woodbine Spine LIH-S 41.73338716 -95.70273238 161010 LIM-CUIA N HARRISON Woodbine Spine LIH-S 41.73338716 -95.70273238 161010 LIM-CUIA N HARRISON Woodbine Spine LIH-S 41.73387716 -95.70273238 161010 LIM-CUIA N HARRISON Woodbine Spine LIH-S 41.73387716 -95.70273238 161010 LIM-CUIA N HARRISON Woodbine Spine LIH-S 41.73387716 -95.70273238 161010 LIM-CUIA N HARRISON Woodbine Spine LIH-S 41.73387716 -95.70273238 161010 LIM-CUIA N HARRISON Woodbine Spine LIH-S 41.73387716 -95.70273238 161010 LIM-CUIA N HARRISON Woodbine Spine LIH-S 41.73387716 -95.702773238 161010 LIM-CUIA N HARRISON Woodbine Spine LIH-S 41.73387716 -95.702773238 161010 LIM-CUIA N HARRISON Woodbine Spine LIH-S 41.73387716 -95.7027328 161010 LIM-CUIA N HARRI</td><td> 14.6546001 99.74753662 160996 PARRETRL N HARRISON LOOP LUH-L. LUH-L. LOOP LUH-L. LUH-L. LUG956 LUH-L. LUG966 QUINCYTRL N HARRISON LOOP LUH-L. LUH-L. LUG966 LUH-L. LUH-L. LUH-L. LUH-L. LUH-L. LUH-L. LUH-L. LUH-L. LUG966 LUH-L. LUH-L. </td><td> 14.6956327 160990 PARKER TRL N HARRISON Loop LIH-L LIH</td></t<>	41.66416001 -95,74153662 160990 PARKER TRL N HARRISON Luht. Luht. 41.66416001 -95,7415362 160996 QUINCY TRL N HARRISON Loop Luht. 41.69573173 -95,72208524 160996 QUINCY TRL N HARRISON Loop Luht. 41.63564382 -95,88736244 160997 S 6TH ST N HARRISON Loop Luht. 41.6356073 -95,7373062 160975 US 30 N HARRISON Loop Luht. 41.6356073 -95,74769592 160997 US 30 N HARRISON Loop Luht. 41.6356999 -95,74769592 16094 US 30 N HARRISON Loop Luht. 41.8545227 -95,7946316 161044 12TH ST N HARRISON Dunlap Spine Luhts. 41.85465623 -95,5946316 161040 12TH ST N HARRISON Dunlap Spine Luhts. 41.82465623	1.66416001 95.74153662 160990 PARKER TRL N HARRISON LOOP LIH-L. 41.6593173 95.72208524 160996 QUINCY TRL N HARRISON LOOP LIH-L. 41.65864382 95.8238641 160957 LOOP LIH-L. 41.62845022 95.72208524 160967 LOOP LIH-L. 41.62845022 95.72730815 160994 LOS 30 N HARRISON LOOP LIH-L. 41.62850795 95.72790622 160994 LOS 30 N HARRISON LOOP LIH-L. 41.62850795 95.72790622 160994 LOS 30 N HARRISON LOOP LIH-L. 41.62850797 95.72790622 160994 LOS 30 N HARRISON LOOP LIH-L. 41.8545022 95.7276932 161040 LAT ST / LOWA N HARRISON Duniap Spine LIH-S 41.8545023 95.6022774 161040 LOOP LOOP LIH-S 41.8545026 95.6022774 161041 LOOP LOOP LIH-S 41.8545026 95.6022774 161040 LOOP LOOP LIH-S 41.8545026 95.602774 161040 LOOP LOOP LIH-S 41.854600 10.854000 10.854000 10.854000 10.85400 10.85400 10.854000 10.854000 10.854000 10.854000 10.854000 10.854000 10.854000 10.854000 10.854000 10.854000 10.854000 10.854000 10.854000 10.854000 10.854000 10	1.69563173 -95.74733662 160996 PARRER TRL N HARRISON Loop LIH-L- 41.69593173 -95.72208224 160996 QUINCY TRL N HARRISON Loop LIH-L- 41.69593173 -95.72208224 160996 QUINCY TRL N HARRISON Loop LIH-L- 41.608-6302 -95.82738615 160994 Li 30 N HARRISON Loop LIH-L- 41.608-6302 -95.7270822 160995 Li 30 N HARRISON Loop LIH-L- 41.6258075 -95.7270820 160996 Li 30 N HARRISON Loop LIH-L- 41.6258075 -95.7270820 160996 Li 30 N HARRISON Loop LIH-L- 41.8546252 -95.6028776 161090 Li 47 / LOWA N HARRISON Dunlap Spine LIH-S 41.8546262 -95.60527746 161090 LIM-CUIA N HARRISON Dunlap Spine LIH-S 41.8575026 -95.6052736 161090 LIM-CUIA N HARRISON Dunlap Spine LIH-S 41.8575026 -95.60527365 161090 LIM-CUIA N HARRISON Dunlap Spine LIH-S 41.8575026 -95.60527365 161010 LIM-CUIA N HARRISON Dunlap Spine LIH-S 41.8575026 -95.60527365 161010 LIM-CUIA N HARRISON Dunlap Spine LIH-S 41.85738176 -95.9025385 161010 LIM-CUIA N HARRISON Woodbine Spine LIH-S 41.73338716 -95.70273238 161010 LIM-CUIA N HARRISON Woodbine Spine LIH-S 41.73338716 -95.70273238 161010 LIM-CUIA N HARRISON Woodbine Spine LIH-S 41.73387716 -95.70273238 161010 LIM-CUIA N HARRISON Woodbine Spine LIH-S 41.73387716 -95.70273238 161010 LIM-CUIA N HARRISON Woodbine Spine LIH-S 41.73387716 -95.70273238 161010 LIM-CUIA N HARRISON Woodbine Spine LIH-S 41.73387716 -95.70273238 161010 LIM-CUIA N HARRISON Woodbine Spine LIH-S 41.73387716 -95.70273238 161010 LIM-CUIA N HARRISON Woodbine Spine LIH-S 41.73387716 -95.702773238 161010 LIM-CUIA N HARRISON Woodbine Spine LIH-S 41.73387716 -95.702773238 161010 LIM-CUIA N HARRISON Woodbine Spine LIH-S 41.73387716 -95.7027328 161010 LIM-CUIA N HARRI	14.6546001 99.74753662 160996 PARRETRL N HARRISON LOOP LUH-L. LUH-L. LOOP LUH-L. LUH-L. LUG956 LUH-L. LUG966 QUINCYTRL N HARRISON LOOP LUH-L. LUH-L. LUG966 LUH-L. LUH-L. LUH-L. LUH-L. LUH-L. LUH-L. LUH-L. LUH-L. LUG966 LUH-L. LUH-L.	14.6956327 160990 PARKER TRL N HARRISON Loop LIH-L LIH

			Hair									<u> </u>		4117		15114	<u> </u>		<u>ч</u> Р	
Comments	R arrow				R arrow	WS AND LOH	WS AND LOH	WS	WS	R arrow		SM		LOH AND WS	٦	WS AND LOH	WS AND LOH			
Ameri- cas_b																				
Loop Number																				
apo) doo7																			LIH-L	LIH-L
Spine Code	LIH-S- M6-1(R)	LIH-S	LIH-S- M6-1(R)	LIH-S	LIH-S- M6-1(R)	CIH-S	S-HI7	S-HI7	CIH-S	LIH-S- M6-1(R)	S-HI7	S-HI7	CIH-S	LIH-S	LIH-S- M6-1(L)	LIH-S- M6-1(R)	CIH-S	LIH- S-M6-4		
Spine or Loop	Spine	Spine	Spine	Spine	Spine	Spine	Spine	Spine	Spine	Spine	Spine	Spine	Spine	Spine	Spine	Spine	Spine	Spine	Loop	Loop
City	Missouri Valley						Logan						Dunlap		Dunlap	Logan			Missouri Valley	
County	HARRISON	HARRISON	HARRISON	HARRISON	HARRISON	HARRISON	HARRISON	HARRISON	HARRISON	HARRISON	HARRISON	HARRISON	HARRISON	HARRISON	HARRISON	HARRISON	HARRISON	HARRISON	HARRISON	HARRISON
Direction	z	z	z	z	z	z	z	z	z	z	z	z	z	z	z	z	z	χ	S	S
Route	S 6ТН ST	SAWYER TRL	SAWYER TRL	SPOKANE AVE	SPOKANE AVE	US 30	0E SN	US 30	US 30	US 30	US 30	08 SU	US 30	US 30	US 30 / 3RD ST	US 30 / MAPLE AVE	WS AND LOH	296ТН ST	I 29 EXIT RAMP	NIAGARA TRL
Object ID		161018	161021	161024	161027	160968	160976	160988	160998	161004	161007	161016	161058	161143	161038	160977	160963		160953	160972
Longitude	-95.88765264	-95.67311702	-95.65366179	-95.64399701	-95.62456073	-95.82252068	-95.79582549	-95.73096127	-95.70756028	-95.69391051	-95.69579285	-95.70086645	-95.60626731	-95.85031715	-95.60434471	-95.79169393	-95.84924868	-95.8493185	-95.91960188	-95.81532596
Latitude	41.55601083	41.74825447	41.76635732	41.76912202	41.81885212	41.61036134	41.63684105	41.67477616	41.69628692	41.74861223	41.74452465	41.73081855	41.84729795	41.57486908	41.84843057	41.64254789	41.57760376	41.57603073	41.55032301	41.62425781
Status	Field verified	Field verified	Replace damaged/ missing sign	Field verified	Replace damaged/ missing sign	Field verified	Field verified	Field verified	Field verified											

				41/					coi y			<u>''5</u>		4117		<u>. D.</u>		<u> </u>	7710	- T	
Comments	R arrow		WS AND LOH	SM	SM		L arrow	SM		R arrow			WS	Slightly bent	R arrow	R arrow	R arrow		SM	MS	MS
Ameri- cas_b																					
Loop Number																					
apo) doo7	LIH-L- M6-1(R)	LIH-L	TIH-L	LIH-L	LIH-L- M6-1(R)																
Spine Code						S-HI7	LIH-S- M6-1(L)	LIH- S-M6-4	CIH-S	LIH-S- M6-1(R)	S-HI7	CIH-S	CIH-S	CIH-S	LIH-S- M6-1(R)	LIH-S- M6-1(R)	LIH-S- M6-1(R)	CIH-S	CIH-S	S-HI7	CIH-S
Spine or Loop	Loop	Loop	Loop	Loop	Loop	Spine	Spine	Spine	Spine	Spine	Spine	Spine	Spine	Spine	Spine	Spine	Spine	Spine	Spine	Spine	Spine
City			Logan			Dunlap	Dunlap		Dunlap		Dunlap	Woodbine	Woodbine								
County	HARRISON	HARRISON	HARRISON	HARRISON	HARRISON	HARRISON	HARRISON	HARRISON	HARRISON	HARRISON	HARRISON	HARRISON	HARRISON	HARRISON							
Direction	S	S	S	S	S	S	S	S	S	S	S	S	S	S	S	S	S	S	S	S	S
Route	PARKER TRL	PARKER TRL	0S SU	US 30	US 30	ZND ST	ZND ST	IA 127 / 2ND AVE	L 66 / TOLE- DO AVE	997	HWY	LINCOLN	LINCOLN	LOESS HILLS TRL	SAWYER TRL	SAWYER TRL	SPOKANE AVE	SPOKANE AVE	0S 30	US 30	US 30
Object ID	160992	160984	160973	160989	160997	161051	161052	160980	161055	161035	161046	161009	161012	160966	161019	161022	161025	161032	160964	160993	160999
Longitude	-95.7421177	-95.74224248	-95.79635732	-95.73194599	-95.70788155	-95.60323375	-95.60575172	-95.78948	-95.60572028	-95.61079405	-95.59330401	-95.70337841	-95.70307658	-95.88528553	-95.67397316	-95.65453611	-95.64486918	-95.625481	-95.85094037	-95.74860672	-95.71009667
Latitude	41.66108692	41.66667221	41.63744635	41.67499221	41.69716627	41.8531472	41.85002723	41.64400917	41.84651524	41.82134679	41.85594967	41.7429737	41.73242327	41.52773349	41.74831635	41.76633233	41.76919741	41.81887396	41.57564939	41.6600167	41.69524081
Status	Field verified	Replace damaged/ missing sign	Field verified	Field verified	Field verified	Field verified	Field verified	Field verified	Field verified	Field verified	Field verified	Field verified	Field verified	Field verified							

	<u> </u>															<u>ч</u> Р	
Shot	R arrow	WS	Γ	WS AND LOH	R arrow	WS AND LOH		LEVEL B ROAD. COULD NOT AC- CESS.	L arrow						WS	WS	L arrow
							LIH-L- M6-1(L)	LIH-L- M6-1(L)	LIH-L- M6-1(L)	LIH-L	1.HI-L	TIH-L	LIH-L	LIH-L	LIH-L	LIH-L	
LIH-S	LIH-S- M6-1(R)	S-HI7	LIH-S- M6-1(L)	S-HI7	LIH-S- M6-1(R)	LIH-S											LIH-S- M6-1(L)
Spine	Spine	Spine	Spine	Spine	Spine	Spine	Loop	Loop	Loop	Loop	Loop	Loop	Loop	Loop	Loop	Loop	Spine
	Woodbine	Woodbine	Dunlap		Dunlap	Logan				Logan					Missouri Valley	Missouri Valley	
HARRISON	HARRISON	HARRISON	HARRISON	HARRISON	HARRISON	HARRISON	HARRISON	HARRISON	HARRISON	HARRISON	HARRISON	HARRISON	HARRISON	HARRISON	HARRISON	HARRISON	HARRISON
S	S	S	S	S	S	S	M	>	>	>	*	W	%	W	W	>	*
US 30	US 30	08 SU	0S 30	US 30	US 30 / 6TH ST	US 30 / MAPLE AVE	215ТН ST	231ST ST	F50 / 260ТН ST	F50 / CAL- HOUN RD	NIAGARA TRL	08 SU	0S SU	US 30	US 30 / E ERIE ST	US 30 / E ERIE ST	128TH TRL
161001	161002	161015	161054	161067	161049	160978	160995	160991	161030	160974	160969	160948	160949	160952	161068	160958	161031
-95.69454581	-95.69644332	-95.70199139	-95.60563913	-95.82501613	-95.60234394	-95.79199433	-95.72143307	-95.74094176	-95.80639253	-95.79935387	-95.82481855	-96.09544862	-96.02764973	-95.97627344	-95.88737357	-95.8885859	-95.6238733
41.74920101	41.74484316	41.73055086	41.84820215	41.60841991	41.85417431	41.64270824	41.69699556	41.67438418	41.63574026	41.63651714	41.61028778	41.55142102	41.55164329	41.55068976	41.55670863	41.55673236	41.82040806
Field verified	Field verified	Field verified	Field verified	Field verified	Field verified	Replace damaged/ missing sign	Replace damaged/ missing sign	Not field verified	Field verified	Field verified	Replace damaged/ missing sign	Field verified	Field verified	Field verified	Field verified	Field verified	Field verified
	41.74920101 -95.69454581 161001 US 30 S HARRISON Spine LIH-S Shot	41.74920101 -95.69454581 161002 US 30 S HARRISON Woodbine Woodbine Woodbine Woodbine We-1(R) Spine Me-1(R) LIH-S- Me-1(R) R arrow	41.74920101 -95.69454581 161001 US 30 S HARRISON Woodbine Spine LIH-S-M6-1(R) R arrow 41.73055086 -95.70199139 161015 US 30 S HARRISON Woodbine Spine LIH-S-M6-1(R) R arrow	41.74920101 -95.69454581 161001 US 30 S HARRISON Woodbine Spine LIH-S-M6-1(R) R arrow 41.7484316 -95.69644332 161015 US 30 S HARRISON Woodbine Spine LIH-S-M6-1(R) WS 41.73055086 -95.60563913 161054 US 30 S HARRISON Dunlap Spine LIH-S-M6-1(L) WS	41.74920101 -95.69454581 161001 US 30 S HARRISON Woodbine Spine LIH-S-M6-1(R) R arrow 41.74484316 -95.69644332 161002 US 30 S HARRISON Woodbine Spine LIH-S-M6-1(R) WS 41.73055086 -95.70199139 161054 US 30 S HARRISON Duntap Spine LIH-S-M6-1(L) WS AND 41.60841991 -95.82501613 161067 US 30 S HARRISON Spine LIH-S-M6-1(L) WG-1(L)	41.74920101 -95.69454581 161001 US 30 S HARRISON Woodbine Spine LIH-S-M6-1(R) Rarrow 41.74484316 -95.69644332 161002 US 30 S HARRISON Woodbine Spine LIH-S-M6-1(R) WS arrow 41.73055086 -95.70199139 161015 US 30 S HARRISON Dunlap Spine LIH-S-M6-1(L) WS AND 41.84820215 -95.60563913 161067 US 30 S HARRISON Dunlap Spine LIH-S-M6-1(L) WS AND 41.85417431 -95.60234394 161049 US 30 / 6TH S HARRISON Dunlap Spine LIH-S-M6-1(R) Rearrow	41.74920101 -95.69454581 161001 US 30 S HARRISON Woodbine Spine LIH-5- Spine LIH-5- 41.7484316 -95.69644332 161002 US 30 S HARRISON Woodbine Spine LIH-5- NS 41.748620215 -95.60563913 161054 US 30 S HARRISON Dunlap Spine LIH-5- NS LU-5- 41.60841991 -95.82501613 161067 US 30 / 6TH S HARRISON Dunlap Spine LIH-5- NS NS LOH 41.60841991 -95.82501613 161067 US 30 / 6TH S HARRISON Dunlap Spine LIH-5- NS NS LOH 41.64470824 -95.79199433 160978 WAPLE AVE NS HARRISON LOGan Spine LIH-5- NS NS LOH	41.74920101 -95.69454581 161001 US 30 S HARRISON Woodbine Spine LIH-S-LIH-S	41,74920101 -55,69434581 161001 US 30 S HARRISON Woodbine Spine LIH-S S Rarrow Mood bine Rarrow Mood bine Spine LIH-S S Rarrow Mood bine Spine LIH-S S LIH-S NS Rarrow Mood bine Spine LIH-S S LIH-S NS Rarrow Mood bine Spine LIH-S S LIH-S NS Rarrow Mood bine Spine LIH-S NS Rarrow Mood bine Rarrow Mood bine Rarrow Mood bine Rarrow Mood bine Spine LIH-S NS Rarrow Mood bine Rarrow Mood bine	41,74920101 05,69454581 161001 US 30 S HARRISON Woodbine Spine LH+5- S Parrow 41,74484315 -95,6964332 161002 US 30 S HARRISON Woodbine Spine LH+5- S NS 41,74484316 -95,6964332 161015 US 30 S HARRISON Woodbine Spine LH+5- S NS 41,84820215 -95,6964333 161054 US 30 S HARRISON Dunlap Spine LH+5- S LH-5- 41,6641991 -95,6024394 161049 US 30 6TH S HARRISON Dunlap Spine LH+5- S R-6-1(R) 41,6647084 -95,7214330 160993 161049 US 30 6TH S HARRISON LH+5- S R-6-1(R) R-	41.7484316 95.6964432 161002 US 30 S HARRISON Woodbine Spine LIH-5- M6-1(R) S R arrow M6-1(R) M6-1(R	41.74920101 -95.69454SB1 161001 US 30 S HARRISON Woodbine Spine LIH-S-LIRS S process 41.74620101 -95.69454SB1 161001 US 30 S HARRISON Woodbine Spine LIH-S-LIRS N N 41.74620101 -95.6054913 161015 US 30 S HARRISON Woodbine Spine LIH-S-LIRS N N 41.60641991 -95.6054913 161067 US 30 S HARRISON Dunlap Spine LIH-S-LIRS N <td> 41.7492010 95.69454581 161001 US 30 S HARRISON Woodbine Spine LIH-5 Spine Spine Spine Spine LIH-5 Spine Spine</td> <td>41.74052010 95.69.6494381 161001 US 30 5 HARRISON Woodbine Spine LIH-5 P Shore LIH-5 P Shore Shore LIH-5 P Shore NA-1(R) Shore LIH-5 P Shore NA-1(R) P Shore NA-1(R) P NA-1(R) NA-1(</td> <td> 41.74920101 55.69454581 161001 153.00 5 HARRISON Woodbine Spine LiH-5. Figh Spine Figh Spine LiH-5. Figh Spine Figh S</td> <td> 41.7052068 55.6954581 161001 153.0 5 HARRIGON Woodbine Spine Liht-5 File Spine Liht-5 File Fi</td> <td> 11.74861010 195,6946183 161001 105.30 5 HARREON Woodbine Spine LH-5. </td>	41.7492010 95.69454581 161001 US 30 S HARRISON Woodbine Spine LIH-5 Spine Spine Spine Spine LIH-5 Spine Spine	41.74052010 95.69.6494381 161001 US 30 5 HARRISON Woodbine Spine LIH-5 P Shore LIH-5 P Shore Shore LIH-5 P Shore NA-1(R) Shore LIH-5 P Shore NA-1(R) P Shore NA-1(R) P NA-1(R) NA-1(41.74920101 55.69454581 161001 153.00 5 HARRISON Woodbine Spine LiH-5. Figh Spine Figh Spine LiH-5. Figh Spine Figh S	41.7052068 55.6954581 161001 153.0 5 HARRIGON Woodbine Spine Liht-5 File Spine Liht-5 File Fi	11.74861010 195,6946183 161001 105.30 5 HARREON Woodbine Spine LH-5.

								<u> </u>		<u>y </u>		<u>''5</u>		4117		- 3-			7710	<u> </u>	
Comments			L arrow		Dbl arrow		L arrow		Dir is west. L arrow	S/M		Dia arrow	WS	R arrow	WS AND LOH	SM					
Ameri- cas_b																					
Loop Number																					
doo7																	LIH-L- M6-1(R)	LIH-L	LIH-L- M6-1(R)	LIH-L	LIH-L
Spine Code	LIH-S	CIH-S	LIH-S- M6-1(L)	CIH-S	LIH- S-M6-4	S-HI7	LIH-S- M6-1(L)	CIH-S	LIH-S- M6-1(L)	LIH- S-M6-4	S-HI7	LIH- S-M6-7	CIH-S	LIH-S- M6-1(R)	CIH-S	LIH-S- M6-1(L)					
Spine or Loop	Spine	Spine	Spine	Spine	Spine	Spine	Spine	Spine	Гоор	Гоор	Loop	Гоор	Loop								
City						Woodbine	Woodbine	Dunlap	Dunlap	Woodbine	Dunlap	Dunlap		Dunlap	Logan		Marion	Marion	Marion	Marion	Marion
County	HARRISON	HARRISON	HARRISON	HARRISON	HARRISON	HARRISON	HARRISON	HARRISON	LINN	LINN	LINN	LINN	LINN								
Direction	*	W	W	W	W	W	*	*	*	%	*	>	*	>	*	*	ш	Ш	П	ш	Е
Route	128TH TRL	166TH ST	180ТН ST	180ТН ST	240TH ST	BUS BROWN DR	BUS BROWN DR	EATON ST	EATON ST	F32 / 194TH ST	IA 37 / IOWA AVE	IA 37 / IOWA AVE	IA 44	PIERREPONT ST	US 30 / 7TH ST	US 30 / E ERIE ST	3RD AVE	3RD AVE	5TH AVE	5TH AVE	5ТН АУЕ
Object ID	161036	161026	161000	161020	161066	161003	161008	161050		161013	161048	161059	160166	161039	160981	160961	160545	160550	160549	160553	160559
Longitude	-95.61172677	-95.64602056	-95.69290162	-95.67509128	-95.74589154	-95.69756531	-95.70244105	-95.60247921	-95.5947876	-95.70132803	-95.60147948	-95.59235283	-95.72993875	-95.6049056	-95.79004405	-95.88733613	-91.57516811	-91.57818567	-91.58011543	-91.58840737	-91.59489017
Latitude	41.82024334	41.76741351	41.74973435	41.7475657	41.66080928	41.74427576	41.74407422	41.8537225	41.85356804	41.73208864	41.85463644	41.8545565	41.67354492	41.84949998	41.64338224	41.55647648	42.02917809	42.02925341	42.03103241	42.03103241	42.03112286
Status	Field verified	Replace damaged/ missing sign	Field verified	Field verified	Field verified	Field verified	Field verified	Field verified	Field verified	Field verified	Field verified	Field verified	Field verified								

160557		, , P L								<u> </u>			<u> </u>				22		
160557 TH AVE E LINN Marion Loop Code Loop Lith-L. 160550 TTH AVE E LINN Marion Loop Code Lith-L. 160520 ATH AVE E LINN Marion Loop LITH-L. 160521 ATH AVE E LINN Marion Loop LITH-L. 160522 IA 100 E LINN Marion Loop LITH-L. 160523 IA 100 E LINN Marion Loop LITH-L. 160524 IA 100 E LINN Marion Loop LITH-L. 160525 IA 100 E LINN Rapids LIOP LITH-L. 160526 ATH AVE E LINN Codar Loop LITH-L. 160527 IA 922 / 15T E LINN Codar Loop LITH-L. 160528 ATH AVE E LINN Codar Spine LITH-S LITH-L. 160529 IST ST E LINN Mount Spine LITH-S LITH-L. 160520 STH AVE E LINN Mount Spine LITH-S LITH-S 160521 AAVENW E LINN Codar Spine LITH-S LITH-S 160522 AAVENW E LINN Codar Spine LITH-S LITH-S 160523 AAVENW E LINN Codar Spine LITH-S LITH-S 160524 AAVENW E LINN Codar Spine LITH-S LITH-S 160525 AAVENW E LINN Codar Spine LITH-S 160526 STH AVE SE E LINN Codar Spine LITH-S 160527 AAVENW E LINN Codar Spine LITH-S 160528 EAAIN ST E LINN Codar Spine LITH-S 160529 EAAIN ST E LINN Codar Spine LITH-S 160520 ATH AVENW Codar Codar Spine LITH-S 160520 ATH AVENW Codar Codar Spine LITH-S	Comments	INSTALL ON UTILITY POLE													INSTALL ON UTILITY POLE				
160557 TTH ANE E LINN Marion Loop Code Cod	Ameri- cas_b																		
160557 TTH AVE E LINN Marrion Loop Code	Loop Number																		
160557 7TH AVE E LINN Marion Loop Loo	аро) doo7	LIH-L- M6-1(R)	T-HI-T	LIH-L- M6-1(L)	T-HIT	LIH-L- M6-6(L)	T-HIT	T-HI-T	T-HI-T	LIH-L- M6-1(R)									
160557 7TH AVE E LINN Marion 160561 7TH AVE E LINN Marion 160520 E48 / WEST E LINN Marion 160529 IA 100 E LINN Marion 160573 IA 100 E LINN Marion 160573 IA 100 E LINN Marion 160573 IA 922 / 15T E LINN Rapids 160537 IA 72 / 15T E LINN Cedar AVE E Rapids 160615 16TH AVE E LINN Cedar SW 160623 15T ST E LINN Wount Vernon 160508 15T ST E LINN Mount Vernon 160512 15T ST E LINN Cedar MARTIN E LINN Mount Vernon 160508 STH AVE SE E LINN Rapids 160531 AAVE NW E LINN Rapids 160531 AAVE NW E LINN Rapids 160531 AAVE NW E LINN Rapids 160533 E48 / WEST E LINN Rapids 160593 E48 / WEST E LINN E LINN Rapids 160593 E48 / WEST E E LINN	Spine Code										LIH-S- M6-1(L)	S-HI7	LIH-S- M6-1(L)	S-HI7	S-HIП	LIH-S- M6-1(R)	S-HI7	S-HI7	CIH-S
Object ID Route Direction County	Spine or Loop	Loop	Loop	Loop	Loop	Loop	Loop	Loop	Loop	Loop	Spine	Spine	Spine	Spine	Spine	Spine	Spine	Spine	Spine
Object ID Route Direction 160557 7TH AVE E 160561 7TH AVE E 160520 E48 / WEST E 160529 IA 100 E 160537 IA 100 E 160537 IA 922 / 15T E 160533 IA 922 / 15T E 160534 IA 922 / 15T E 160535 IA 100 E 160536 IA TH AVE E 160537 16TH AVE E 160538 16TH AVE E 160508 15T 5T E 160531 AAVE NW E 160532 16TH AVE SE E 160533 16TH AVE SE E 160534 AAVE NW E 160535 AAVE NW E 160543 EAAIN ST E 160593 EAAIN ST E	City	Marion	Marion			Marion	Marion	Cedar Rapids	Cedar Rapids		Cedar Rapids		Mount Vernon	Mount Vernon	Cedar Rapids	Cedar Rapids	Lisbon		
160557 7TH AVE 160561 7TH AVE 160561 7TH AVE 160520 E48 / WEST MT VERNON RD 160529 IA 100 160537 IA 100 160531 AVE E 160531 ANE E 160531 ANE E 160531 IA 922 / 15T AVE E 160531 ANARTIN 160503 IA 100 160615 IA 100 160512 IA 100 160512 IA 100 160513 IA 100 160513 IA 100 160513 IA 100 160513 IA 100 I	County	LINN	LINN	LINN	LINN	LINN	LINN	LINN	LINN	LINN	LINN	LINN	LINN	LINN	LINN	LINN	LINN	LINN	LINN
160557 160557 160561 160520 160537 160531 160615 160531 160615 160508 160508 160508 160508 160593	Direction	ш	ш	ш	ш	ш	ш	ш	ш	ш	П	ш	В	ш	П	П	В	ш	ш
	Route	7TH AVE	7ТН АVЕ	E48 / WEST MT VERNON RD	IA 100	IA 100	IA 100	IA 922 / 1ST AVE E	IA 922 / 1ST AVE E	MARTIN CREEK RD	16TH AVE SW	16TH AVE SW	1ST ST	1ST ST	8TH AVE SE / MT VER- NON RD SE	A AVE NW	E MAIN ST	E48 / WEST MT VERNON RD	E48 / WEST MT VERNON RD
Longitude -91.59657871 -91.60821947 -91.60821947 -91.56459259 -91.56471997 -91.56471418 -91.54671418 -91.7732291 -91.74208412 -91.41642831 -91.41642831 -91.65292093	Object ID	160557	160561	160520	160529	160542	160537	160571	160573	160531	160615	160623	160508	160512	160580	160631	160403	160593	160515
 	Longitude	-91.59657871	-91.60821947	-91.50884304	-91.55223152	-91.56659259	-91.56471997	-91.64162437	-91.65851201	-91.54671418	-91.74208412	-91.7732291	-91.41163219	-91.41642831	-91.65292093	-91.69244153	-91.3842988	-91.55025331	-91.50456776
42.03290186 42.03290186 42.03279314 41.97556318 42.0197062 42.0197062 42.0197062 41.98374887 41.98374887 41.96365619 41.9635619 41.97761561 41.97761561 41.97761561 41.97761561	Latitude	42.03290186	42.03279314	41.97556318	42.01966024	42.0197062	42.01991966	41.99374887	41.98408492	42.01208477	41.96365619	41.96376511	41.91973529	41.92183606	41.97761561	41.97155091	41.92114354	41.97581815	41.97555096
Field verified	Status	Field	Field verified	Field verified	Field verified	Field verified	Field verified	Field verified	Field verified	Field verified	Field verified	Field verified	Field verified	Field verified	Field verified	Field verified	Replace damaged/ missing sign	Field	Field verified

	<u> </u>	CIII	UIX L	• •	117	CI	100	<u>יו ע</u>		36	1115	53 (arr	<u>u -</u>	<u> </u>	ı ıa	<u>50 11</u>	iaps
Comments		INSTALL ADJ TO LOOP SIGN	INSTALL ON EX STREET LIGHT POLE														Move sign	
Ameri- cas_b																		
Loop Number																		
apo) doo7																		
Spine Code	CIH-S	LIH-S	CIH-S	CIH-S	LIH-S	S-HI7	LIH-S- M6-6(L)	S-HI7	CIH-S	CIH-S	S-HI7	S-HI7	LIH-S- M6-2(L)	CIH-S	S-HI7	S-HI7	CIH-S	CIH-S
Spine or Loop	Spine	Spine	Spine	Spine	Spine	Spine	Spine	Spine	Spine	Spine	Spine	Spine	Spine	Spine	Spine	Spine	Spine	Spine
City		Cedar Rapids	Cedar Rapids	Cedar Rapids	Cedar Rapids	Cedar Rapids	Cedar Rapids	Cedar Rapids	Cedar Rapids	Cedar Rapids	Cedar Rapids	Mount Vernon		Cedar Rapids	Cedar Rapids			Cedar Rapids
County	LINN	LINN	LINN	LINN	LINN	LINN	LINN	LINN	LINN	LINN	LINN	LINN	LINN	LINN	LINN	LINN	LINN	LINN
Direction	П	Е	Ш	ш	Е	Е	П	ш	ш	ш	ш	ш	ш	Е	П	Е	Е	Е
Route	E48 / WEST MT VERNON RD	IA 922 / 1ST AVE E	IA 922 / 1ST AVE E	IA 922 / 1ST AVE W	JOHNSON AVE NW	JOHNSON AVE NW	JOHNSON AVE SW	LISBON RD	MAIN ST	MT VERNON RD SE	MT VERNON RD SE	MT VERNON RD SE	MT VERNON RD SE	MT VERNON RD SE				
Object ID	160522	160572	160597	160600	160601	160605	160632	160633	160608	160614	160620	160505	160496	160583	160585	160591	160586	160589
Longitude	-91.47142583	-91.66056552	-91.66788944	-91.68893591	-91.68953142	-91.6909712	-91.69235108	-91.67775725	-91.69637604	-91.71643976	-91.73013732	-91.40944068	-91.3686154	-91.63726729	-91.61772088	-91.57911994	-91.59831762	-91.60517335
Latitude	41.95749294	41.98292342	41.97865369	41.97131909	41.97043713	41.97045974	41.97052572	41.9744757	41.97421373	41.97421158	41.96913614	41.91994251	41.91978488	41.97671115	41.97648577	41.97617893	41.97672058	41.97673653
Status	Field verified	Field verified	Field verified	Field verified	Field verified	Field verified	Field verified	Field verified	Field verified	Field verified	Field verified	Field verified	Field verified	Field verified	Field verified	Field verified	Replace damaged/ missing sign	Replace damaged/ missing sign

	<u> </u>		<u> </u>		17611		<u> </u>		2	,			<u> </u>	~5		7.00	<u> </u>
Comments	INSTALL ON EX GREEN DEST. PANEL									INSTALL ON UTILITY POLE							
Ameri- cas_b																	
Loop Number																	
doo7				TH-L	TH:L	LIH-L	T-HI-T	LIH- L-M6-4	LIH-L	TIH-L	LIH-L	LIH-L- M6-1(R)	LIH-L	LIH-L- M6-2(L)	LIH-L- M6-1(L)	LIH-L	LIH-L
Spine Code	LIH-S- M6-2(R)	S-HI7	CIH-S														
Spine or Loop	Spine	Spine	Spine	Loop	Loop	Loop	Loop	Loop	Loop	Гоор	Loop	Loop	Loop	Loop	Loop	Loop	Loop
City			Mount Vernon	Cedar Rapids	Marion			Cedar Rapids	Cedar Rapids	Cedar Rapids	Cedar Rapids	Marion			Marion	Marion	Marion
County	LINN	LINN	LINN	LINN	LINN	LINN	LINN	LINN	LINN	LINN	LINN	LINN	LINN	LINN	LINN	LINN	LINN
Direction	ш	П	ш	z	z	z	z	z	z	z	z	z	z	z	z	z	z
Route	US 30	US 30	WEST MT VERNON RD / 1ST ST	10TH ST SE	13TH ST	BLOOMING- TON RD	BLOOMING- TON RD	IA 100	IA 922 / 1ST AVE E	IA 922 / 1ST AVE E	IA 922 / 1ST AVE E	MUNER RD	MUNER RD	O'CONNOR RD	S 31ST ST	S 35TH ST	S 35TH ST
Object ID	160621	160627	160514	160635	160555	160532	160523	160562	160634	160566	160569	160538	160535	160518	160547	160539	160543
Longitude	-91.79238873	-91.83231028	-91.43118605	-91.65928423	-91.59565687	-91.52502575	-91.54337065	-91.62024211	-91.6605616	-91.63375678	-91.63429952	-91.57351203	-91.56606435	-91.50601661	-91.57863796	-91.57381355	-91.57413483
Latitude	41.96326396	41.96378912	41.92981722	41.98344798	42.03305402	41.99601137	42.00888081	42.0251911	41.98294518	42.01734316	42.00380467	42.0250622	42.02132329	41.97765233	42.03103241	42.02596678	42.02908537
Status	Field	Field verified	Field verified	Replace damaged/ missing sign	Replace damaged/ missing sign	Field verified	Replace damaged/ missing sign	Field verified	Field verified	Field verified	Field verified	Field verified	Field verified	Field verified	Field verified	Field verified	Replace damaged/ missing sign

	<u> </u>	<u> </u>						<u> </u>		5				<u> </u>	<u>~5</u>		щрэ
Comments				INSTALL ADJ TO LOOP SIGN			INSTALL ON UTILITY POLE										
Ameri- cas_b																	
Loop																	
apo) doo7	LIH-L- M6-1(L)	LIH-L- M6-1(L)	LIH-L														LIH-L
Spine Code				LIH-S	LIH-S- M6-1(L)	LIH-S- M6-1(L)	CIH-S	LIH- S-M6-4	CIH-S	LIH-S	LIH- S-M6-4	LIH- S-M6-4	LIH- S-M6-4	LIH- S-M6-4	CIH-S	LIH-S- M6-1(R)	
Spine or Loop	Loop	Loop	Loop	Spine	Spine	Spine	Spine	Spine	Spine	Spine	Spine	Spine	Spine	Spine	Spine	Spine	Loop
City		Marion		Cedar Rapids	Cedar Rapids	Cedar Rapids	Cedar Rapids			Cedar Rapids	Mount Vernon		Lisbon		Cedar Rapids	Cedar Rapids	Cedar Rapids
County	LINN	LINN	LINN	LINN	LINN	LINN	LINN	LINN	LINN	LINN	LINN	LINN	LINN	LINN	LINN	LINN	LINN
Direction	z	z	z	z	z	z	z	z	z	z	z	z	z	z	z	z	ZE
Route	TRAVIS RD	US 151 / IA 13	US 151 / IA 13	10TH ST SE	15TH ST NW	15TH ST NW	10TH ST SE	80ТН ST SW	E48 / WEST MT VERNON RD	EDGEWOOD RD NW	IA1	O'CONNOR RD	S WASHING- TON ST	US 151 / IA 13	WEST POST RD SW	WEST POST RD SW	IA 922 / 1ST AVE E
Object ID	160525	160527	160639	160577	160606	160603	160578	160625	160521	160629	160510	160519	160401	160595	160616	160618	160564
Longitude	-91.54457943	-91.54975482	-91.54978081	-91.65918231	-91.69210192	-91.69160485	-91.65414793	-91.77430526	-91.47099172	-91.71563979	-91.41709048	-91.50692936	-91.38507063	-91.55113885	-91.7400173	-91.74001651	-91.6201508
Latitude	42.01159851	42.01875308	42.01072048	41.98346791	41.9711834	41.97148811	41.97887525	41.96272939	41.95815785	41.97349158	41.92200595	41.97740101	41.91991127	41.97470748	41.96448641	41.96532195	42.02613661
Status	Field verified	Field verified	Field verified	Replace damaged/ missing sign	Field verified	Replace damaged/ missing sign	Field verified	Field verified	Field verified	Replace damaged/ missing sign	Field verified	Field verified	Field verified	Field verified	Field verified	Field verified	Replace damaged/ missing sign

Cedar Spine or Spine Pop Code Rapids Marion Loop Rapids Cedar Loop Rapids	7 1 1 3 1 5		-5	<u>ə.</u>		5				ر . ح							<u> </u>	<u> </u>	
City Spine or Code Code Code Number Code Code Number Code Code Number Code Code Number LIH-5 Rapids Marion Loop LOOP LOOP Rapids Rapids Codar Loop Rapids Marion Loop Rapids Marion Loop LIH-L Rapids Marion Loop LIH-L Marion Loop LIH-L Marion Loop LIH-L Marion Loop LIH-L Modelin Loop LIH-L Modelin Loop LIH-L Modelin Loop LIH-L Modelin Loop LIH-L LIH-L Modelin Loop LIH-L Modelin Loop LIH-L LIH-L LIH-L LOOP LIH-L LIH-L LOOP LIH-L LIH-L LIH-L LOOP LIH-L LIH-L LOOP LIH-L LIH-L LIH-L LIH-L LOOP LIH-L	UTILITY POLE											INSTALL ON UTILITY POLE							Comments
City Spine or Spine Loop Code Code Cedar Spine LIH-5 Rapids LIH-5 M6-1(L) Marion Loop LIH-L-M6-1(L) Cedar Loop LIH-L-M6-1(L) Rapids Loop LIH-L-M6-1(L) Rapids Loop LIH-L-M6-1(L) Rapids Loop LIH-L-M6-1(L) Marion Loop LIH-L-M6-1(L) Loop LIH-L-M6-1(L) M6-1(L) Loop LIH-L-M6-1(L) M6-1(L) Loop LIH-L-M6-1(L) M6-1(L) Loop LIH-L-M6-1(L) M1H-L-M6-1(L) Loop LIH-L-M6-1(L) M1H-L-M6-1(L) Loop LIH-L-M6-1(L) M1H-L-M6-1(L) Loop LIH-L-M6-1(L)																			Ameri- cas_b
Cedar Spine or Spine Code Cedar Spine LlH-S Rapids Cedar Loop Rapids Aarion Loop Doop Marion Loop Loop Loop Doop Marion Loop Loop Loop Loop Loop Loop Loop Loop																			Loop Number
Cedar Spine or Loop Rapids Marion Loop Rapids Cedar Loop Rapids Cedar Loop Rapids Cedar Loop Rapids Hapids Cedar Loop Rapids Loop Marion Loop Marion Loop Marion Loop Marion Loop Loop Loop Loop Loop Loop Loop Loop		т-ніп	TIH-L	1-HI1	T-HIT	TIH-L	LIH-L- M6-1(L)	7-НІ7	LIH-L- M6-1(L)	7-НП	T-HI-L	T-HI-T	LIH- L-M6-4	T-HIT	T-HI-T	LIH-L- M6-2(R)	LIH-L- M6-1(L)		doo7
Cedar Rapids Marion Marion Marion Marion Marion Marion Marion Marion Marion	CIH-S																	S-HI7	Spine Code
	Spine	Гоор	Loop	Loop	Loop	Loop	Гоор	Гоор	Гоор	Соор	Loop	Loop	Loop	Гоор	Loop	Гоор	соор	Spine	Spine or Loop
County County Linn Linn Linn Linn Linn Linn Linn Lin	Cedar Rapids				Marion	Marion	Marion		Marion	Cedar Rapids	Cedar Rapids	Cedar Rapids	Cedar Rapids				Marion	Cedar Rapids	City
	LINN	LINN	LINN	LINN	LINN	LINN	LINN	LINN	LINN	LINN	LINN	LINN	LINN	LINN	LINN	LINN	LINN	LINN	County
Direction Direction S S S S S S S S S S S S S S S S S S	S	S	S	S	s	S	S	S	S	S	S	s	s	S	s	S	S	NE	Direction
BLOOMING- TON RD BLOOMING- TON RD BLOOMING- TON RD IA 100 IA 100 IA 922 / 1ST AVE E IA 922 / 1ST AVE E MUNER RD S 31ST ST S 31ST ST S 35TH ST S 35TH ST S 35TH ST	10TH ST SE	US 151 / IA 13	US 151 / IA 13	TRAVIS RD				MUNER RD	MUNER RD	IA 922 / 1ST AVE E	IA 922 / 1ST AVE E	IA 922 / 1 ST AVE E	IA 100	BLOOMING- TON RD	BLOOMING- TON RD	BLOOMING- TON RD	13TH ST	JOHNSON AVE SW	Route
160609 160609 160558 160524 160553 160563 160550 160551 160540 160640 160630 160630	160576	160638	160530	160640	160637	160540	160551	160541	160536	160570	160568	160567	160563	160533	160524	160641	160558	160609	Object ID
-91.59618673 -91.59618673 -91.50823703 -91.5258747 -91.62257019 -91.63522577 -91.64220504 -91.57393416 -91.57393416 -91.5746742 -91.5746742	-91.65918231	-91.55057264	-91.55055269	-91.5454836	-91.57446742	-91.57445669	-91.57963299	-91.57393416	-91.56637575	-91.64220504	-91.6352041	-91.63522577	-91.62257019	-91.5258747	-91.54353432	-91.50823703	-91.59618673	-91.73900035	Longitude
41.96597803 42.03172591 42.00813538 42.00813538 42.02644922 42.02644922 42.02049815 42.02049815 42.020421793 42.020421793 42.02043208 42.020322793 42.02322793	41.98302928	42.02322793	42.01348852	42.01003403	42.02872674	42.02608082	42.03000722	42.02421793	42.02049815	41.99432908	42.00374437	42.01651224	42.02644922	41.99563152	42.00813538	41.97942317	42.03172591	41.96597803	Latitude
Field verified Field Field verified Field	Replace damaged/ missing sign	Field verified	Field verified	Field verified	Replace damaged/ missing sign	Replace damaged/ missing sign	Field verified	Field verified	Field verified	Field verified	Field	Field	Field	Field verified	Field	Field verified	Field verified	Field verified	Status

Lutitode Lungitude Object 10 Route Direction County City Spine or Code		· · PP ·							<u> </u>			<u>.5.</u>) ;				
Linthide Longitude Object D Route Direction County City Spine Lipp Code Code Number Code Co	Comments	INSTALL ON UTILITY POLE OR SINGLE POLE	SINGLE POST OR UTILTITY POLE	Poor visi- bility										INSTALL ON UTILITY POLE						
Lostinude Longitude Object ID Rouse Direction County City Spine LLDG 41,97842742 91,65450454 160579 10TH ST SE LINN Cedar Spine LLHS 41,97843742 91,65450454 160530 EDCEWOOD S LINN Cedar Spine LLHS 41,9784372 91,7162464 160530 EDCEWOOD S LINN Cedar Spine LLHS 41,9724373 91,7162464 160509 IA 1 S LINN Robust LIN Nakeling S 41,9724323 91,7162464 160402 IA 1 S LINN Nakeling LIN Libra Smine LIH- 41,9724323 91,7162464 160402 IA 13 S LINN Robust LIH- Smine LIH- 41,9724323 91,7162464 160402 IA 13 S LINN Robust LIH- Smine LIH- 41,9724323 91,7464604	Ameri- cas_b																			
Latitude Longlade Object ID Route Direction Conference Spine or Code 41,97842742 -91,65450454 160579 10TH ST SE SE LINN Cedar Spine or Code 41,97843742 -91,65450454 160579 10TH ST SE LINN Rapids Spine or Code 41,97843032 -91,7162464 160500 IA 1 S LINN Rapids Spine or LIH-Spine or Code 41,972433 -91,41694196 160502 IA 13 1 S LINN Nount or Spine or LIH-Spine o	Loop Number																			
Latitude Longitude Object ID Route Direction County City Spine or Long 41.9788332 -91.65460454 166579 10TH 5T SE \$ LINN Cedar Spine Long 41.97283032 -91.71624464 166630 EDGEWOOD \$ LINN Rapids 41.92250263 -91.41694196 1660509 IA 1 \$ LINN Rapids 41.9724932 -91.51694196 166050 IA 1 \$ LINN Rapids 41.9724932 -91.51694196 166051 WEST POST \$ LINN Rapids 41.9643231 -91.66611 WEST POST \$ LINN Rapids Rapids 42.029890236 -91.5168499002	Loop								LIH-L- M6-1(R)	LIH-L	LIH-L- M6-1(R)	LIH-L	T-HI-	T-H-L	LIH-L	LIH-L- M6-1(R)	LIH-L- M6-1(R)	LIH-L	T-HIT	LIH-L- M6-1(R)
Latitude Object ID Route Direction County City 41.97842742 -91.65450454 160579 10TH ST SE 5 LINN Cedar 41.97842742 -91.65450454 160539 10TH ST SE 5 LINN Cedar 41.97583032 -91.71624464 160509 IA 1 5 LINN Rapids 41.97250263 -91.74694196 160509 IA 1 5 LINN Rapids 41.97250263 -91.74064015 160507 IA 131 5 LINN LINN Rapids 41.96226565 -91.74064015 160507 IA 13 5 LINN LINN Rapids 41.96240231 -91.74064015 160504 UA 13 5 LINN Rapids 42.02960236 -91.57813124 160514 WEST POST 5 LINN Rapids 42.02990236 -91.57816762 160540 STH AVE W LINN Marion 42.02990236 -91.57819766 160594 STH A	Spine Code	CIH-S	LIH- S-M6-4	LIH- S-M6-4	LIH- S-M6-4	LIH- S-M6-4	CIH-S	LIH-S- M6-1(R)												
Littitude Longitude Object ID Route Direction County 41,97842742 -91,68450454 160530 10TH STSE S LINN 41,97843742 -91,7162464 160630 EDGEWOOD S LINN 41,97250263 -91,41694196 160509 IA1 S LINN 41,92250263 -91,41694196 160509 IA1 S LINN 41,92250263 -91,41694196 160509 IA1 S LINN 41,97749392 -91,5168303 160594 US 151 / S LINN 41,9626565 -91,74064015 160612 WEST POST S LINN 42,02389893 -91,57813124 160540 3RD AVE W LINN 42,03390236 -91,57813124 160540 3RD AVE W LINN 42,03190683 -91,57813124 160540 3RD AVE W LINN 42,03190683 -91,57813124 160540 3RD AVE W LINN 42,03190683 <t< td=""><td>Spine or Loop</td><td>Spine</td><td>Spine</td><td>Spine</td><td>Spine</td><td>Spine</td><td>Spine</td><td>Spine</td><td>Loop</td><td>Loop</td><td>Loop</td><td>Loop</td><td>Loop</td><td>Гоор</td><td>Loop</td><td>Гоор</td><td>Loop</td><td>Loop</td><td>Loop</td><td>Loop</td></t<>	Spine or Loop	Spine	Spine	Spine	Spine	Spine	Spine	Spine	Loop	Loop	Loop	Loop	Loop	Гоор	Loop	Гоор	Loop	Loop	Loop	Loop
Latitude Longitude Object ID Route Direction 41.97842742 -91.65450454 160579 10TH 5T SE 5 41.97842742 -91.65450454 160630 EDGEWOODD 5 41.97250263 -91.71624464 160630 EDGEWOODD 5 41.92250263 -91.41694196 160509 IA.1 5 41.92250263 -91.55168303 160594 US 151 / S 5 41.96249392 -91.57168303 160594 US 151 / S 5 41.96243231 -91.74064015 160611 WEST POST S 42.02999833 -91.57813124 160546 3RD AVE W 42.02999883 -91.57999482 160548 3RD AVE W 42.03190683 -91.57999482 160554 5TH AVE W 42.03190683 -91.57999482 160556 7TH AVE W 42.031807 -91.5962182 160556 7TH AVE W 42.0338933 -91.60841274 160560 7TH AVE W	City	Cedar Rapids	Cedar Rapids	Mount Vernon	Lisbon		Cedar Rapids	Cedar Rapids	Marion	Marion	Marion	Marion	Marion	Marion	Marion		Marion		Cedar Rapids	
Latitude Longitude Object ID Route 41.97842742 -91.65450454 160579 10TH ST SE 41.97842742 -91.71624464 160630 EDGEWOOD 41.92250263 -91.71624464 160630 EDGEWOOD 41.92250263 -91.71624464 160509 IA 1 41.92250263 -91.74064015 160402 N WASHING- 41.96526565 -91.74064015 160611 WEST POST 41.96526565 -91.74068048 160612 WEST POST 41.9643231 -91.74068048 160612 WEST POST 42.02990236 -91.57813124 160544 3RD AVE 42.02990238 -91.57813124 160554 5TH AVE 42.03175607 -91.57999482 160554 5TH AVE 42.0318171 -91.58927667 160555 7TH AVE 42.03369327 -91.50404288 160556 7TH AVE 42.02029891 -91.50404288 160550 7TH AVE 42.02029891 -91.56487376 160553 IA 100	County	LINN	LINN	LINN	LINN	LINN	LINN	LINN	LINN	LINN	LINN	LINN	LINN	LINN	LINN	LINN	LINN	LINN	LINN	LINN
Latitude Longitude Object ID 41.97842742 -91.65450454 160579 11 41.97842742 -91.65450454 160579 11 41.9783032 -91.71624464 160509 160509 41.92250263 -91.41694196 160509 160504 41.922502655 -91.74064015 160504 160504 41.96526565 -91.74064015 160544 160544 41.96443231 -91.57813124 160544 160544 42.02990236 -91.57813124 160548 160548 42.03190683 -91.57813124 160548 160548 42.0318171 -91.5799482 160548 160552 42.0318171 -91.58927667 160556 160556 42.03369327 -91.50404288 160556 160556 42.02044031 -91.56487376 160558 160558 42.02029891 -91.56487376 160558 160558 42.02547593 -91.62264133 160556 160556	Direction	S	S	S	S	S	S	S	*	>	*	*	%	Ж	*	>	>	*	%	*
Latitude Longitude 41.97842742 -91.65450454 41.97583032 -91.71624464 41.92250263 -91.41694196 41.92250263 -91.74064015 41.96526565 -91.74064015 42.02990236 -91.57813124 42.02990236 -91.57813124 42.03190683 -91.5799482 42.03175607 -91.59489017 42.0318171 -91.59927667 42.03389327 -91.59652182 42.03389327 -91.50404288 42.02044031 -91.55222638 42.02029891 -91.55222638 42.02547593 -91.62264133	Route	10TH ST SE	EDGEWOOD RD NW	IA1		US 151 / IA 13	WEST POST RD SW	WEST POST RD SW	3RD AVE	3RD AVE	5ТН АVЕ	5ТН АVЕ	5ТН АVЕ	7TH AVE	7ТН АVЕ	E48 / WEST MT VERNON RD	IA 100	IA 100	IA 922 / 1ST AVE E	MARTIN CREEK RD
Latitude 41.97842742 41.97842742 41.97583032 41.97749392 41.96526565 41.96526565 41.965443231 42.02398983 42.02398983 42.02318171 42.03389327 42.03389327 42.03389327 42.03389327 42.02044031 42.02029891 42.02029891	Object ID	160579	160630	160509	160402	160594	160611	160612	160546	160544	160554	160548	160552	160556	160560	160517	160534	160528	160565	160526
	Longitude	-91.65450454	-91.71624464	-91.41694196	-91.38590085	-91.55168303	-91.74064015	-91.74068048	-91.57813124	-91.57516762	-91.59489017	-91.57999482	-91.58927667	-91.59652182	-91.60841274	-91.50404288	-91.56487376	-91.55222638	-91.62264133	-91.54838602
Replace damaged/ missing sign Field verified	Latitude	41.97842742	41.97583032	41.92250263	41.922153	41.97749392	41.96526565	41.96443231	42.02989893	42.02990236	42.03190683	42.03175607	42.0318171	42.03369327	42.03338333	41.97617595	42.02044031	42.02029891	42.02547593	42.0128397
	Status	Replace damaged/ missing sign	Field verified	Field verified	Field verified	Field verified	Field verified	Field verified	Field	Field	Field verified	Field	Field verified	Field	Field verified	Field	Field	Field	Field verified	Field verified

	, , P	<u> </u>									.2.				<u>ə</u>	450		^P '	
Comments			Poor visi- bility	INSTALL ON UTILITY POLE						INSTALL ON EX STREET LIGHT POLE									
Ameri- cas_b																			
Loop Number																			
oop Goop																			
Spine Code	LIH-S	CIH-S	LIH-S	CIH-S	S-HI7	S-HI7	S-HI7	CIH-S	CIH-S	S-HI7	S-HI7	CIH-S	LIH-S- M6-1(R)	CIH-S	S-HI7	S-HI7	LIH-S- M6-1(L)	LIH-S	CIH-S
Spine or Loop	Spine	Spine	Spine	Spine	Spine	Spine	Spine	Spine	Spine	Spine	Spine	Spine	Spine	Spine	Spine	Spine	Spine	Spine	Spine
City	Cedar Rapids	Mount Vernon	Mount Vernon	Cedar Rapids	Cedar Rapids			Cedar Rapids	Cedar Rapids	Cedar Rapids	Cedar Rapids	Cedar Rapids	Cedar Rapids	Cedar Rapids	Cedar Rapids	Cedar Rapids	Cedar Rapids	Cedar Rapids	Mount Vernon
County	LINN	LINN	LINN	LINN	LINN	LINN	LINN	LINN	LINN	LINN	LINN	LINN	LINN	LINN	LINN	LINN	LINN	LINN	LINN
Direction	М	W	M	М	W	W	W	W	М	*	Ж	М	W	W	W	*	*	M	*
Route	16TH AVE SW	1ST ST	1ST ST	8TH AVE SE / MT VER- NON RD SE	A AVE NW	E48 / WEST MT VERNON RD	E48 / WEST MT VERNON RD	IA 922 / 1ST AVE E	IA 922 / 1ST AVE E	IA 922 / 1ST AVE E	IA 922 / 1ST AVE E	IA 922 / 1ST AVE W	IA 922 / 1ST AVE W	IA 922 / 1ST AVE W	JOHNSON AVE NW	JOHNSON AVE NW	JOHNSON AVE SW	JOHNSON AVE SW	LISBON RD
Object ID	160617	160507	160511	160581	160602	160516	160592	160574	160575	160596	160598	160599	160604	160628	160607	160613	160610	160619	160506
Longitude	-91.74199123	-91.41225379	-91.41765676	-91.65275398	-91.69219238	-91.50875756	-91.55241108	-91.6594048	-91.66107827	-91.66843219	-91.6777644	-91.67395764	-91.69092597	-91.67428343	-91.69705448	-91.7154631	-91.73941702	-91.73062611	-91.41040383
Latitude	41.96421177	41.92027789	41.9227012	41.97834837	41.97222367	41.97625795	41.97644864	41.98451601	41.98351946	41.9792869	41.97527661	41.97597012	41.97111556	41.97649417	41.97482432	41.97483747	41.96644846	41.96978423	41.92032228
Status	Field verified	Field verified	Field verified	Field verified	Field verified	Field verified	Field verified	Field verified	Field verified	Field verified	Field verified	Field verified	Field verified	Field verified	Field verified	Replace damaged/ missing sign	Field verified	Field verified	Field verified

				41/\				<u> </u>		CIII	<u> </u>				,	3		up	
Comments							INSTALL ON EXISTING ASSEMBLY	INSTALL ON COUPLE TO US 30 WEST											
Ameri- cas_b																			
Loop Number																			
аро) доо7											LIH- L-M5-1	LIH-L- M6-1(R)	LIH-L	LIH-L	LIH-L	LIH-L	LIH-L	LIH-L	
Spine Code	CIH-S	S-HIT	S-HI7	CIH-S	CIH-S	CIH-S	CIH-S	S-HI7	CIH-S	LIH-S									LIH-S- M6-6(R)
Spine or Loop	Spine	Spine	Spine	Spine	Spine	Spine	Spine	Spine	Spine	Spine	Loop	Spine							
City		Cedar Rapids	Cedar Rapids			Cedar Rapids			Lisbon	Mount Vernon						State Center			
County	LINN	LINN	LINN	LINN	LINN	LINN	LINN	LINN	LINN	LINN	MARSHALL								
Direction	*	W	*	*	*	*	*	*	>	*	Е	П	ш	ш	ш	П	Е	ш	П
Route	MAIN ST	MT VERNON RD SE	US 30	US 30 COU- PLE WEST	W MAIN ST	WEST MT VERNON RD / 1ST ST	230TH ST	230ТН ST	E49	E49	230ТН ST								
Object ID	160495	160582	160584	160587	160590	160588	160622	160624	160404	160513	160381	160180	160184	160378	160382	160391	160150	160339	160182
Longitude	-91.36799758	-91.63725893	-91.61772014	-91.59960395	-91.58016312	-91.60653591	-91.79243744	-91.77876828	-91.38670017	-91.43037063	-93.14702525	-93.04019545	-93.0575941	-93.03768236	-93.14477463	-93.17337453	-92.76615436	-92.78411056	-93.03014709
Latitude	41.92026124	41.97739093	41.97711956	41.97725948	41.97686491	41.97698379	41.96382484	41.96406633	41.92170536	41.93011729	42.02183943	42.02609813	42.02907419	42.02232783	42.02158486	42.02176769	41.97771037	41.97777698	42.02252325
Status	Field verified	Field verified	Field verified	Field verified	Field verified	Replace damaged/ missing sign	Field verified	Field	Field verified	Field verified	Field verified	Field verified	Field verified	Field verified	Field verified	Field verified	Field verified	Field verified	Field verified

	<u> </u>									<u> </u>			.2.				<u>. 5. </u>	- 5			
Comments																					
Ameri- cas_b																					
Loop Number																					
apo) doo7																					
Spine Code	LIH-S- M6-1(R)	LIH-S- M6-1(R)	S-HI7	LIH-S- M6-1(R)	CIH-S	LIH-S- M6-2(L)	LIH-S- M6-1(L)	CIH-S	S-HI7	CIH-S	LIH-S	LIH-S	CIH-S	LIH-S- M6-1(R)	CIH-S	LIH-S- M6-6(L)	LIH-S- M6-1(L)	CIH-S	CIH-S	CIH-S	CIH-S
Spine or Loop	Spine	Spine	Spine	Spine	Spine	Spine	Spine	Spine	Spine												
City	State Center	Marshall- town	Marshall- town	State Center	Marshall- town										Marshall- town		Marshall- town	Marshall- town	Le Grand	Le Grand	Marshall- town
County	MARSHALL	MARSHALL	MARSHALL	MARSHALL	MARSHALL	MARSHALL	MARSHALL	MARSHALL	MARSHALL												
Direction	ш	Ш	П	ш	ш	П	П	ш	ш	ш	П	Е	П	П	П	В	ш	ш	ш	ш	В
Route	3RD ST NW	ANSON ST	ANSON ST	E MAIN ST	E OLIVE ST	E41	E41	E41	E41	E41	E41	E41 / 230ТН ST	E41 / 4TH ST SE	EXIT RAMP - US 30	IA 14 / ANSON ST	IA 330	LINCOLN	LINCOLN	MAIN ST	MAIN ST	MAIN ST
Object ID	160206	160356	160361	160394	160345	160174	160178	160212	160371	160374	160384	160387	160209	160143	160279	160172	160168	160373	160145	160146	160170
Longitude	-93.16825478	-92.89473011	-92.90685304	-93.15845657	-92.89210218	-93.00572068	-93.03109967	-93.23080763	-92.99894538	-93.02626132	-93.09747139	-93.17616786	-93.15445784	-92.78600184	-92.90871558	-93.00576644	-92.92826126	-92.96031506	-92.78382695	-92.77522344	-92.91743576
Latitude	42.01810749	42.03795285	42.03784938	42.01708956	42.02796259	42.02409929	42.01509372	42.02198842	42.02602064	42.02252859	42.01509091	42.02181758	42.01461696	42.01070142	42.03791608	42.02332621	42.04153317	42.03310776	42.00625125	42.00632815	42.04881923
Status	Field verified	Field verified	Field verified	Field verified	Field verified	Field verified	Field verified	Field verified	Field verified												

											Juli	, ,			-5		<u> </u>		up	
Comments																				
Ameri- cas_b																				
Loop Number																				
Poop Code									LIH-L	LIH-L	LIH-L	LIH-L	LIH-L- M6-1(L)							
Spine Code	LIH-S	LIH-S- M6-1(R)	LIH-S- M6-1(R)	CIH-S	S-HI7	LIH-S- M6-6(R)	S-HI7	CIH-S						LIH-S- M6-1(L)	LIH-S- M6-1(L)	LIH-S- M6-1(R)	CIH-S	S-HI7	LIH-S- M6-1(L)	LIH-S- M6-1(L)
Spine or Loop	Spine	Spine	Spine	Spine	Spine	Spine	Spine	Spine	Loop	Loop	Loop	Loop	Loop	Spine						
City	Marshall- town	Marshall- town	Le Grand			Le Grand			State Center					State Center	State Center	State Center		Marshall- town	Marshall- town	Marshall- town
County	MARSHALL	MARSHALL	MARSHALL	MARSHALL	MARSHALL	MARSHALL	MARSHALL	MARSHALL	MARSHALL	MARSHALL	MARSHALL	MARSHALL	MARSHALL	MARSHALL	MARSHALL	MARSHALL	MARSHALL	MARSHALL	MARSHALL	MARSHALL
Direction	Е	ш	П	П	ш	П	ш	Е	z	z	z	z	z	z	z	z	z	z	z	z
Route	MAIN ST	MAIN ST	MAIN ST / ABBOTT AVE	SHADY OAKS RD	SHADY OAKS RD	0E SN	0E SN	US 30	9TH AVE NW	E41	E41 / KNOLL WAY	IA 146	JESSUP AVE	3RD AVE NW	5TH AVE SE	9TH AVE NW	E41	GOVERNOR RD	GOVERNOR RD	IA 14 / N 3RD AVE
Object ID	160367	160369	160333	160152	160343	160120	160154	160142	160208	160292	160293	160148	160376	160392	160385	160207	160179	160155	160346	160159
Longitude	-92.92662987	-92.90918836	-92.76735942	-92.86097264	-92.87640883	-92.76874064	-92.85060476	-92.79124399	-93.17445289	-93.02666803	-93.02857447	-92.78502868	-93.0383231	-93.16679138	-93.15667343	-93.17446178	-93.02891044	-92.89293137	-92.89296907	-92.90747997
Latitude	42.04875463	42.04888307	42.00662996	42.01357716	42.02800012	42.00776039	42.00662967	42.01047602	42.02118074	42.02310486	42.02085172	41.97926154	42.02571999	42.01821243	42.01708851	42.02116076	42.01608733	42.02988481	42.03772447	42.04854169
Status	Field verified	Field verified	Field verified	Field verified	Field verified	Field verified	Field verified	Replace damaged/ missing sign	Field verified	Field verified	Replace damaged/ missing sign	Field verified								

	<u> </u>	<u> </u>									5				2				<u> </u>
Comments													Trim tree						
Ameri- cas_b																			
Loop Number																			
doo7									LIH-L- M6-1(L)	LIH-L- M6-1(L)	LIH-L- M6-1(S)								
Spine Code	LIH-S	S-HI7	LIH-S- M6-1(R)	LIH- S-M6-4	CIH-S	CIH-S	CIH-S	LIH-S- M6-1(L)				LIH-S- M6-1(L)	LIH-S- M6-1(L)	LIH-S- M6-1(L)	LIH-S- M6-1(R)	LIH-S- M6-1(L)	CIH-S	CIH-S	CIH-S
Spine or Loop	Spine	Spine	Spine	Spine	Spine	Spine	Spine	Spine	Loop	Loop	Loop	Spine	Spine	Spine	Spine	Spine	Spine	Spine	Spine
City	Marshall- town	Marshall- town	Marshall- town				Le Grand	Le Grand			Le Grand	State Center	State Center			Marshall- town	Marshall- town	Marshall- town	Marshall- town
County	MARSHALL	MARSHALL	MARSHALL	MARSHALL	MARSHALL	MARSHALL	MARSHALL	MARSHALL	MARSHALL	MARSHALL	MARSHALL	MARSHALL	MARSHALL	MARSHALL	MARSHALL	MARSHALL	MARSHALL	MARSHALL	MARSHALL
Direction	z	z	z	z	z	z	z	z	S	S	S	S	S	S	S	S	S	S	S
Route	IA 14 / S 3RD AVE	т нте г	т нте г	575	SHADY OAKS RD	SHADY OAKS RD	T37 / BREANE ST	T37 / BREANE ST	IA 146	JESSEP AVE	T37 / BREANE ST	3RD AVE NW	5TH AVE SE	9TH AVE NW	E41 / KNOLL WAY	GOVERNOR RD	GOVERNOR RD	IA 14 / N 3RD AVE	IA 14 / N 3RD AVE
Object ID	160358	160169	160366	160291	160151	160341	160122	160237	160338	160181	160236	160393	160395	160390	160375	160156	160357	160165	160167
Longitude	-92.907517	-92.92681528	-92.92697911	-92.99957216	-92.86168112	-92.85141072	-92.78468379	-92.78476791	-92.78579998	-93.03936443	-92.78574445	-93.16722517	-93.1571127	-93.17535498	-93.02982934	-92.89379575	-92.89387364	-92.90839221	-92.90830916
Latitude	42.03906798	42.04228504	42.04822544	42.02493368	42.01487519	42.00836357	42.0077227	42.01234804	41.97915693	42.02319467	42.00697392	42.01648578	42.0152819	42.01909934	42.01614564	42.02954494	42.03749832	42.04824154	42.05008701
Status	Field verified	Field verified	Field verified	Field verified	Field verified	Replace damaged/ missing sign	Field verified	Field verified	Field verified	Replace damaged/ missing sign	Field verified	Field verified	Field verified	Field verified	Field verified	Field verified	Field verified	Field verified	Replace damaged/ missing sign

	<u> </u>	<u> </u>	<u> </u>	<u> </u>	• 1114	<u> </u>		'' y L	136	1113	52	un	u Di	<u> 5' ''</u>	45		, id	<i></i>
Comments																		
Ameri- cas_b																		
Loop Number																		
doo7									LIH-L- M5-1B	LIH-L- M6-1(R)	LIH-L	T-IH-L	LIH-L	LIH-L- M6-1(R)	LIH-L- M6-1(L)			
Spine Code	S-HI7	LIH- S-M6-4	S-HI7	LIH-S- M6-1(R)	LIH-S	LIH-S- M6-1(L)	S-HI7	CIH-S								LIH-S- M6-1(L)	LIH-S- M6-6(R)	LIH-S- M6-1(R)
Spine or Loop	Spine	Spine	Spine	Spine	Spine	Spine	Spine	Spine	Соор	соор	Loop	Loop	Loop	Loop	Loop	Spine	Spine	Spine
City	Marshall- town		Marshall- town	Marshall- town		Le Grand									Le Grand			State Center
County	MARSHALL	MARSHALL	MARSHALL	MARSHALL	MARSHALL	MARSHALL	MARSHALL	MARSHALL	MARSHALL	MARSHALL	MARSHALL	MARSHALL	MARSHALL	MARSHALL	MARSHALL	MARSHALL	MARSHALL	MARSHALL
Direction	S	S	S	S	S	S	S	SW	*	М	*	*	W	*	*	*	*	*
Route	IA 14 / S 3RD AVE	IA 330	т нте г	з 9тн sт	SHADY OAKS RD	T37 / BREANE ST	T37 / BREANE ST	LINCOLN	230ТН ST	230TH ST	230ТН ST	230ТН ST	230ТН ST	E49	MAIN ST	230TH ST	235ТН ST	3RD ST NW
Object ID	160158	160370	160363	160364	160153	160144	160336	160372	160379	160176	160377	160380	160183	160147	160235	160210	160396	160386
Longitude	-92.9081583	-93.00029128	-92.92790831	-92.92779524	-92.85216158	-92.78573913	-92.78564856	-92.96118443	-93.144659	-93.03753194	-93.03997389	-93.14679704	-93.05871693	-92.78412749	-92.78401553	-93.17349862	-93.0286743	-93.17410999
Latitude	42.03887108	42.02718938	42.04854169	42.04254887	42.00791062	42.00696889	42.00975684	42.03329505	42.02244245	42.02311852	42.02673974	42.02266701	42.03009238	41.97846479	42.00693126	42.02247884	42.01509123	42.01884931
Status	Replace damaged/ missing sign	Field verified	Field verified	Field verified	Replace damaged/ missing sign	Field verified	Field verified	Replace damaged/ missing sign	Field verified	Field verified	Field verified	Field verified	Replace damaged/ missing sign	Field verified	Field verified	Field verified	Field verified	Field verified

		<u> </u>		41/					coi y						-5		<u> </u>		<u>up</u>	
Comments																				
Ameri- cas_b																				
Loop Number																				
Toop Code																				
Spine Code	LIH-S	LIH-S- M6-1(R)	LIH-S- M6-1(R)	CIH-S	S-HI7	S-HI7	CIH-S	LIH-S- M6-1(R)	CIH-S	CIH-S	LIH-S- M6-2(R)	CIH-S	CIH-S	LIH-S- M6-1(R)	S-HI7	S-HI7	LIH-S- M6-1(L)	S-HI7	CIH-S	LIH-S- M6-1(R)
Spine or Loop	Spine	Spine	Spine	Spine	Spine	Spine	Spine	Spine	Spine	Spine	Spine	Spine								
City	Marshall- town	Marshall- town	Marshall- town					State Center				Marshall- town	Le Grand	Le Grand	Le Grand	Marshall- town	Marshall- town	Marshall- town		
County	MARSHALL	MARSHALL	MARSHALL	MARSHALL	MARSHALL	MARSHALL	MARSHALL	MARSHALL	MARSHALL	MARSHALL	MARSHALL	MARSHALL								
Direction	М	W	W	*	*	W	*	W	*	*	*	>	>	*	*	М	*	W	*	*
Route	ANSON ST	ANSON ST	E OLIVE ST	E41	E41	E41	E41	E41	E41	ENT RAMP - US 30	IA 330 / E41	LINCOLN	MAIN ST	SHADY OAKS RD	US 30					
Object ID	160157	160359	160344	160173	160175	160383	160388	160397	160177	160335	160171	160365	160119	160334	160337	160360	160362	160368	160342	160340
Longitude	-92.89469641	-92.90673923	-92.89206667	-93.00640498	-93.0266012	-93.09890744	-93.17620642	-93.1557489	-93.03111315	-92.7864326	-93.00119406	-92.92872887	-92.76847681	-92.78402222	-92.77609032	-92.90897754	-92.92656415	-92.91824976	-92.87644913	-92.8501935
Latitude	42.03866947	42.03853909	42.02867847	42.0247912	42.02311779	42.01584621	42.02255371	42.01518669	42.01576996	42.01303721	42.02586557	42.04221158	42.00708196	42.00693919	42.00704427	42.04944659	42.04948155	42.04944654	42.02867827	42.00730874
Status	Field verified	Replace damaged/ missing sign	Replace damaged/ missing sign	Field verified																

	<u> </u>	P • · · ·						٠ ر			5 -	•	_	_ : =	ilug		na	
Comments		ГОН				ГОН		НОП	ГОН							ноп	НОП	НОП
Ameri- cas_b																		
Loop Number																		
apo) doo7																		
Spine Code	LIH-S- M6-1(R)	LIH- S-M6-4	S-HI7	CIH-S	S-HI7	LIH-S	LIH- S-M6-4	CIH-S	CIH-S	CIH-S	CIH-S	S-HI7	CIH-S	S-HI7	CIH-S	S-HI7	S-HI7	S-HI7
Spine or Loop	Spine	Spine	Spine	Spine	Spine	Spine	Spine	Spine	Spine	Spine	Spine	Spine	Spine	Spine	Spine	Spine	Spine	Spine
City	State Center		Council Bluffs	Council Bluffs	Council Bluffs	Council Bluffs	Crescent	Council Bluffs	Council Bluffs	Council Bluffs	Council Bluffs	Council Bluffs	Council Bluffs	Council Bluffs	Council Bluffs	Council Bluffs		
County	MARSHALL	POTTAWAT- TAMIE	POTTAWAT- TAMIE	POTTAWAT- TAMIE	POTTAWAT- TAMIE	POTTAWAT- TAMIE	POTTAWAT- TAMIE	POTTAWAT- TAMIE	POTTAWAT- TAMIE	POTTAWAT- TAMIE	POTTAWAT- TAMIE	POTTAWAT- TAMIE	POTTAWAT- TAMIE	POTTAWAT- TAMIE	POTTAWAT- TAMIE	POTTAWAT- TAMIE	POTTAWAT- TAMIE	POTTAWAT- TAMIE
Direction	>	ш	ш	ш	ш	Е	Е	ш	ш	ш	ш	ш	ш	ш	Э	z	z	z
Route	W MAIN ST	DESOTA AVE	E BROADWAY	E BROADWAY	E BROADWAY	E BROADWAY	MORMON BRIDGE RD	US 6 / KANESVILLE BLVD	US 6 / KANESVILLE BLVD	US 6 / W BROADWAY	W BROAD- WAY	W BROAD- WAY	IA 192 / S 6TH ST	L20	L20			
Object ID	160205	160896	160925	160927	160944	160946	160899	160920	160921	160929	160935	160938	160941	160932	160931	160943	160906	160909
Longitude	-93.16598138	-95.89455572	-95.84311559	-95.8482577	-95.8510711	-95.83837509	-95.85947456	-95.83744325	-95.83682378	-95.85632951	-95.86697209	-95.90161024	-95.88112119	-95.85344287	-95.85440665	-95.85182387	-95.83458337	-95.85118973
Latitude	42.01663654	41.4988753	41.26334602	41.26070425	41.26080052	41.26717866	41.36206356	41.26777313	41.26841834	41.26158068	41.26157982	41.26159656	41.26156498	41.2612964	41.26176934	41.26051569	41.41034661	41.42235885
Status	Field verified	Replace damaged/ missing sign	Field verified	Field verified	Field verified	Replace damaged/ missing sign	Field verified	Field	Field	Field verified	Field verified	Field verified	Field verified	Field verified	Replace damaged/ missing sign	Field verified	Field verified	Field verified

	<u> </u>							<u> </u>							<u> </u>	5		<u> </u>
Comments	ноп									нот		ГОН	нот					
Ameri- cas_b																		
Loop Number																		
apo) doo7																		
Spine Code	LIH-S	LIH-S	CIH-S	S-HI7	LIH-S	CIH-S	CIH-S	CIH-S	S-HI7	S-HI7	LIH-S	CIH-S	S-HI7	S-HI7	CIH-S	CIH-S	LIH-S	
Spine or Loop	Spine	Spine	Spine	Spine	Spine	Spine	Spine	Spine	Spine	Spine	Spine	Spine	Spine	Spine	Spine	Spine	Spine	Spine
City						Crescent	Crescent	Council Bluffs	Council Bluffs								Crescent	Crescent
County	POTTAWAT- TAMIE	POTTAWAT- TAMIE	POTTAWAT- TAMIE	POTTAWAT- TAMIE	POTTAWAT- TAMIE	POTTAWAT- TAMIE	POTTAWAT- TAMIE	POTTAWAT- TAMIE	POTTAWAT- TAMIE	POTTAWAT- TAMIE	POTTAWAT- TAMIE	POTTAWAT- TAMIE	POTTAWAT- TAMIE	POTTAWAT- TAMIE	POTTAWAT- TAMIE	POTTAWAT- TAMIE	POTTAWAT- TAMIE	POTTAWAT- TAMIE
Direction	z	z	z	z	z	z	z	z	S	S	S	S	S	S	S	S	S	S
Route	L20	L20	L20	L20	Г20	L20 / OLD LINCOLN HWY	L20 / OLD LINCOLN HWY	N BROAD- WAY	IA 192 / N 16TH ST	120	L20	L20	L20	L20	L20	الـ20	L20 / OLD LINCOLN HWY	L20 / OLD LINCOLN HWY
Object ID	160911	160912	160915	160917	160897	160900	160903	160922	160940	160898	160907	160908	160910	160914	160916	160913	160901	160904
Longitude	-95.8776549	-95.84279473	-95.84628049	-95.83425287	-95.89366769	-95.85795402	-95.85791213	-95.8362504	-95.86790338	-95.89357724	-95.83418315	-95.8511001	-95.87852374	-95.84642502	-95.83468645	-95.84392129	-95.85880856	-95.85845947
Latitude	41.46495389	41.38754876	41.32120136	41.29000297	41.49979589	41.36256298	41.36608801	41.26986983	41.26246938	41.49831842	41.40891247	41.42056164	41.46478148	41.32001345	41.29000297	41.38665937	41.36142607	41.36442543
Status	Field verified	Field verified	Field verified	Field verified	Replace damaged/ missing sign	Field verified	Field verified	Field verified	Field verified	Field verified	Field verified	Field verified	Field verified	Field verified	Field verified	Replace damaged/ missing sign	Field verified	Replace damaged/ missing sign

	<u> </u>								<u> </u>			5			<u>ə</u>	~5			
Comments	ГОН					НОП	НОП	нол						ноп					
Ameri- cas_b																			
Loop Number																			
apo) doo7																			
Spine Code	LIH-S	LIH-S	CIH-S	LIH-S	LIH- S-M6-4	LIH- S-M6-4	CIH-S	S-HI7	S-HI7	LIH-S	S-HI7	CIH-S	LIH-S	S-HI7	S-HI7	S-HI7	S-HI7	S-HI7	CIH-S
Spine or Loop	Spine	Spine	Spine	Spine	Spine	Spine	Spine	Spine	Spine	Spine	Spine	Spine	Spine	Spine	Spine	Spine	Spine	Spine	Spine
City	Council Bluffs	Council Bluffs	Council Bluffs	Council Bluffs	Crescent		Council Bluffs	Council Bluffs	Council Bluffs	Council Bluffs	Council Bluffs	Council Bluffs	Council Bluffs	Council Bluffs					
County	POTTAWAT- TAMIE	POTTAWAT- TAMIE	POTTAWAT- TAMIE	POTTAWAT- TAMIE	POTTAWAT- TAMIE	POTTAWAT- TAMIE	POTTAWAT- TAMIE	POTTAWAT- TAMIE	POTTAWAT- TAMIE	POTTAWAT- TAMIE	POTTAWAT- TAMIE	POTTAWAT- TAMIE	POTTAWAT- TAMIE	POTTAWAT- TAMIE	STORY	STORY	STORY	STORY	STORY
Direction	S	W	М	М	Ж	М	*	*	*	W	М	W	W	Ж	ш	ш	ш	Е	П
Route	N BROAD- WAY	E BROADWAY	E BROADWAY	E BROADWAY	G36 / E WELCH ST	987	US 6 / KANESVILLE BLVD	US 6 / KANESVILLE BLVD	US 6 / W BROADWAY	W BROAD- WAY	E41	E41	E41	E41	E41				
Object ID	160918	160919	160924	160926	160902	160905	160945	160923	160928	160930	160939	160942	160934	160933	160238	160248	160406	160409	160411
Longitude	-95.83719656	-95.83939964	-95.84431842	-95.84920494	-95.85728639	-95.83371622	-95.83772098	-95.8382228	-95.85647652	-95.85442341	-95.90262636	-95.88256983	-95.86848021	-95.85104832	-93.30488621	-93.5396565	-93.26996846	-93.35629193	-93.40454909
Latitude	41.26934304	41.26688484	41.2633941	41.26109877	41.36537628	41.4101465	41.26865513	41.26795229	41.26216064	41.26202229	41.26222183	41.2622217	41.26198508	41.26145023	42.02211584	42.02274278	42.0221015	42.02225233	42.02229013
Status	Field verified	Field verified	Field verified	Field verified	Field verified	Field verified	Field verified	Replace damaged/ missing sign	Field verified	Field verified	Field verified	Field verified	Replace damaged/ missing sign	Field verified	Field verified	Field verified	Field verified	Field verified	Field verified

		PCIII										<u>''5</u>			<u> </u>	<u> </u>		<u> </u>	7710	- -	
Comments																					
Ameri- cas_b																					
Loop Number																					
ooo)																					
Spine Code	CIH-S	CIH-S	S-HI7	S-HI7	CIH-S	CIH-S	S-HIT	S-HI7	S-HI7	S-HI7	S-HI7	CIH-S	LIH-S- M6-1(R)	S-HI7	S-HI7	S-HI7	LIH- S-M6-4	CIH-S	LIH-S- M6-1(L)	S-HI7	LIH- S-M6-4
Spine or Loop	Spine	Spine	Spine	Spine	Spine	Spine	Spine	Spine	Spine	Spine	Spine	Spine	Spine	Spine	Spine	Spine	Spine	Spine	Spine	Spine	Spine
City			Nevada	Nevada	Ames	Ames	Ames	Ames	Ames		Ames	Ames	Ames	Ames	Ames	Nevada	Nevada	Ames	Ames	Ames	
County	STORY	STORY	STORY	STORY	STORY	STORY	STORY	STORY	STORY	STORY	STORY	STORY	STORY	STORY	STORY	STORY	STORY	STORY	STORY	STORY	STORY
Direction	ш	Е	Е	Е	Е	Е	Е	Е	Е	Е	П	Е	ш	П	Е	z	z	z	z	z	z
Route	E41	E41	E41 / LIN- COLN HWY	E41 / LIN- COLN HWY	LINCOLN	LINCOLN	LINCOLN	LINCOLN	LINCOLN	ONTARIO ST	ONTARIO ST	ONTARIO ST	ONTARIO ST	SHELDON	US 69 / LIN- COLN WAY	15th St	тя нт9	GRAND- WOOD DR	HYLAND AVE	HYLAND AVE	IA 930 / 500TH AVE
Object ID	160429	160412	160244	160427	160075	160076	160079	160249	160297	160059	160062	160063	160068	160070	160302		160243	160432	160067	160071	160058
Longitude	-93.50092643	-93.43356013	-93.45168114	-93.46241844	-93.65318084	-93.63278023	-93.58039498	-93.60962558	-93.63797262	-93.69723126	-93.67788462	-93.6677999	-93.65689698	-93.65524548	-93.61955081	-93.43992233	-93.4520912	-93.61996541	-93.65520618	-93.65537577	-93.6982866
Latitude	42.02278028	42.02260589	42.02262183	42.0224409	42.02244153	42.0224409	42.02230871	42.02259192	42.02256255	42.0341627	42.03422799	42.0341463	42.03409709	42.02741611	42.02251629	42.0224831	42.02180016	42.02210169	42.03393656	42.02867337	42.03310736
Status	Field verified	Replace damaged/ missing sign	Field verified	Field verified	Field verified	Field verified	Field verified	Field verified	Field verified	Field verified	Field verified	Field verified	Field verified	Field verified	Field verified	Field verified	Field verified	Field verified	Field verified	Field verified	Field verified

			- III					<u> </u>		36111	53				,	3		<u>uq</u>	
Comments			Missing arr sign																
Ameri- cas_b																			
Loop Number																			
аро) доо7																			
Spine Code	LIH- S-M6-4	LIH- S-M6-4	LIH- S-M6-4	LIH-S- M6-2(L)	CIH-S	S-HI7	LIH-S	LIH- S-M6-4	LIH- S-M6-4	CIH-S	S-HI7	LIH-S- M6-2(L)	LIH- S-M6-4	LIH- S-M6-4	LIH- S-M6-4	LIH-S- M6-1(L)	S-HI7	S-HI7	LIH-S- M6-6(L)
Spine or Loop	Spine	Spine	Spine	Spine	Spine	Spine	Spine	Spine	Spine	Spine	Spine	Spine	Spine	Spine	Spine	Spine	Spine	Spine	Spine
City	Ames	Ames		Ames	Ames	Ames	Ames	Nevada	Ames	Ames	Ames	Ames		Nevada		Ames	Ames	Ames	Ames
County	STORY	STORY	STORY	STORY	STORY	STORY	STORY	STORY	STORY	STORY	STORY	STORY	STORY	STORY	STORY	STORY	STORY	STORY	STORY
Direction	z	z	z	z	z	z	z	S	S	S	S	S	S	S	S	S	S	S	*
Route	N DAKOTA AVE	S DAYTON AVE	527	SHELDON AVE	SHELDON AVE	UNIVERSITY BLVD	US 69 / S DUFF AVE	тз нтэ	DAYTON AVE	DUFF AVE	HYLAND AVE	HYLAND AVE	IA 930 / Y AVE	S 14 / W 4TH ST	227	SHELDON AVE	UNIVERSITY BLVD	US 69 / GRAND AVE	13TH ST
Object ID	160061	160303	160240	160073	160074	160299	160078	160242	160081	160431	160066	160072	160057	160246	160410	160295	160433	160300	160065
Longitude	-93.6785367	-93.58093981	-93.4052417	-93.65395684	-93.65385847	-93.63308176	-93.60997627	-93.45256931	-93.58174373	-93.61073119	-93.65599678	-93.65606942	-93.6990129	-93.46302149	-93.40595783	-93.65471543	-93.63368481	-93.62042675	-93.65488921
Latitude	42.03322043	42.02157807	42.02097097	42.02697307	42.02353908	42.02195093	42.02204543	42.02349629	42.0237361	42.0236847	42.03372653	42.02898355	42.03597146	42.02360932	42.02387315	42.02345888	42.02379777	42.02370681	42.03502991
Status	Field verified	Field verified	Replace damaged/ missing sign	Field verified	Field verified	Field verified	Replace damaged/ missing sign	Field verified	Field verified	Replace damaged/ missing sign	Field verified	Field verified	Field verified	Field verified	Field verified	Field verified	Field verified	Field verified	Field verified

	<u> </u>										901119				<u></u>		<u> </u>		
Comments																			
Ameri- cas_b																			
Loop Number																			
apo) doo7																			
Spine Code	CIH-S	S-HI7	S-HI7	CIH-S	CIH-S	CIH-S	S-HI7	S-HI7	S-HI7	CIH-S	CIH-S	S-HI7	S-HI7	LIH-S- M6-1(R)	CIH-S	S-HI7	CIH-S	S-HI7	LIH-S
Spine or Loop	Spine	Spine	Spine	Spine	Spine	Spine	Spine	Spine	Spine	Spine	Spine								
City				Nevada					Nevada	Nevada	Nevada	Nevada	Ames						
County	STORY	STORY	STORY	STORY	STORY	STORY	STORY	STORY	STORY	STORY	STORY								
Direction	М	W	М	≯	*	W	W	М	*	М	M	М	W	W	W	М	*	W	*
Route	220TH ST	E41	E41 / LIN- COLN HWY	E41 / LIN- COLN HWY	Lincoln Hwy	LINCOLN	LINCOLN	LINCOLN	LINCOLN	ONTARIO ST	ONTARIO ST	ONTARIO ST							
Object ID	160056	160211	160239	160247	160405	160407	160408	160430	160241	160428	160245		160080	160296	160298	160301	160060	160064	160069
Longitude	-93.7001928	-93.23254509	-93.40682708	-93.50263541	-93.27145513	-93.31332255	-93.35818149	-93.54177211	-93.43546987	-93.46365252	-93.45327469	-93.44041519	-93.58261647	-93.65332164	-93.63406252	-93.62090767	-93.67943297	-93.66702547	-93.65650262
Latitude	42.03491681	42.02266716	42.02293093	42.02338288	42.02278075	42.02286251	42.02289343	42.02342045	42.02287688	42.02308165	42.02300629	42.02281959	42.0230033	42.02311934	42.02311904	42.02323241	42.03494765	42.03481914	42.03473897
Status	Field verified	Replace damaged/ missing sign	Field verified	Replace damaged/ missing sign	Field verified														

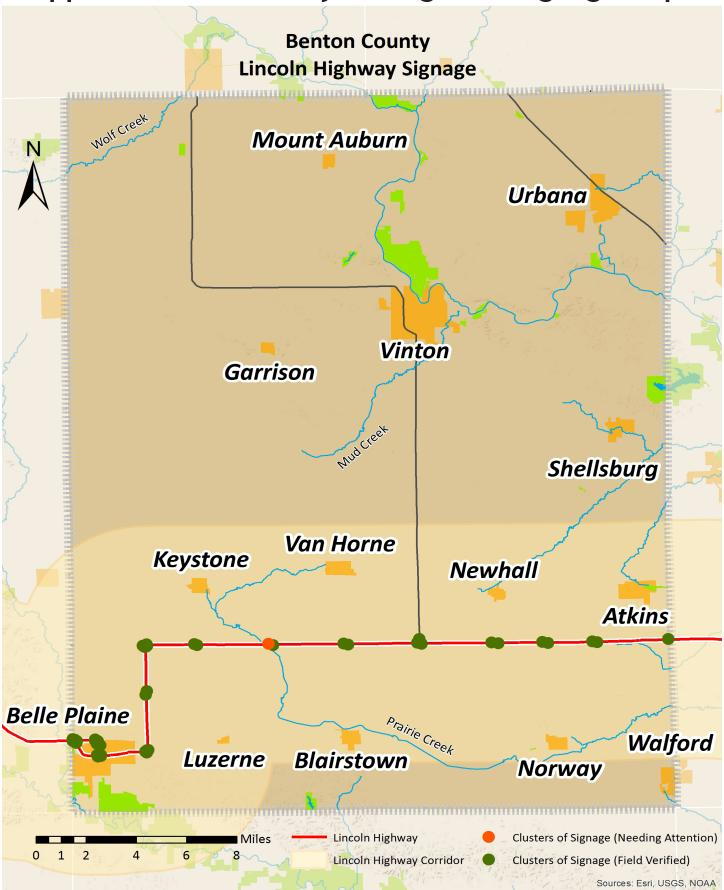
					• •				<u> </u>			<u> </u>				<u>.ə.</u>		<u> </u>	<u> </u>	
Comments			۸۱	۸۱						۸۱		۸۱	۸۱	۸۱	۸۱	۸۱	۸۱	<u> </u>	۸۱	
Ameri- cas_b																				
Loop Number																				
apo) doo7			LIH-L- M6-1(L)	LIH-L- M6-1(L)	т-ніп															
Spine Code		S-HI7				LIH-S	LIH-S- M6-1(S)	LIH-S	S-HI7	LIH-S- M6-1(S)	LIH-S- M6-1(R)	S-HI7	LIH-S- M6-1(R)	LIH-S- M6-1(R)	S-HI7	S-HI7	LIH-S	CIH-S	CIH-S	LIH-S
Spine or Loop	Spine	Spine	Loop	Loop	Loop	Spine	Spine	Spine												
City	Ames	Ames					Тата	Тата	Tama	Тата	Тата	Montour		Tama						
County	STORY	STORY	TAMA	TAMA	ТАМА															
Direction	М	Μ	ш	ш	Е	Э	Э	Е	Э	Э	Е	Е	Э	Ш	Е	Э	Е	Е	Ш	В
Route	SHELDON AVE	US 69 / LIN- COLN WAY	HWY E49	HWY E49	MESKWAKI RD	330ТН STREET	5ТН ST	5ТН ST	5ТН ST	5ТН ST	9ТН ST	E LINCOLN HWY	E66	HWY E49	HWY E66	HWY E66				
Object ID	160294	160077	160727	160737	160732		160708	160710	160721	160722	160718	160751	160440	160716	160728	160738	160745	160740	160685	160700
Longitude	-93.65486729	-93.6111081	-92.60971421	-92.63214769	-92.62644886	-92.53306512	-92.5613194	-92.57645597	-92.56927966	-92.57723993	-92.58021674	-92.7142572	-92.29747084	-92.5825699	-92.60808597	-92.63051945	-92.70752901	-92.66827226	-92.34633821	-92.45560026
Latitude	42.02796637	42.0232701	41.96804968	41.96370772	41.97178859	41.96398538	41.96355695	41.96343634	41.96343634	41.96346649	41.96713917	41.97828533	41.90601759	41.97090065	41.96880349	41.96367756	41.97709544	41.96404546	41.91129475	41.96293155
Status	Replace damaged/ missing sign	Field verified	Field verified	Field verified	Field verified	Field verified	Field verified	Field verified	Field verified	Field verified	Field verified	Field verified	Field verified	Field verified	Field verified	Field verified	Field verified	Replace damaged/ missing sign	Field verified	Field verified

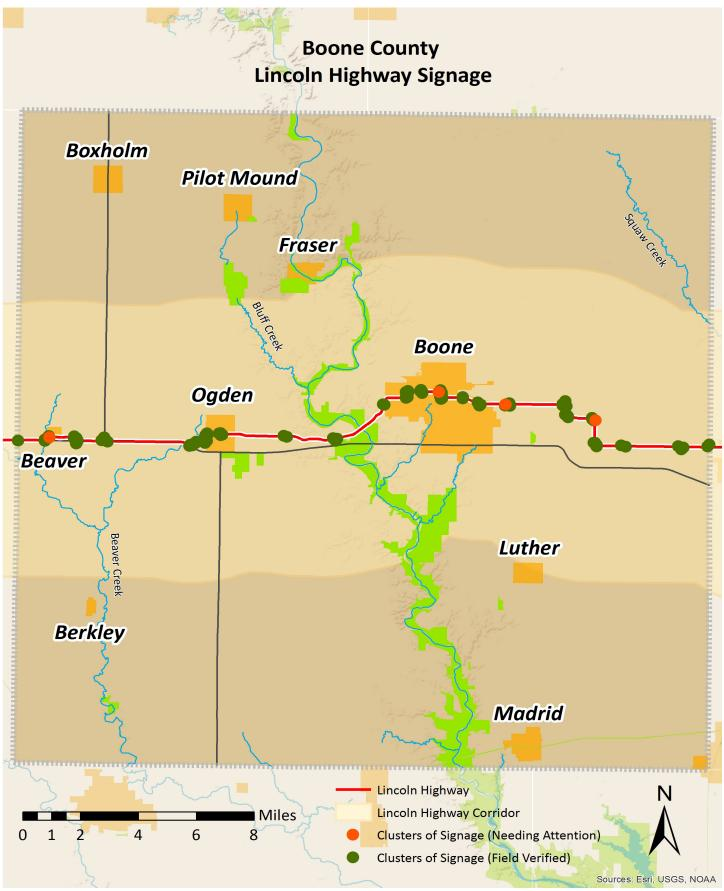
	<u> </u>	PCIII				<u> </u>		<u> </u>			<u>z</u>	, ,	arid	<u> </u>)	<u>.5.</u>		up	
Comments	۸۱	۸۱	۸۱	۸۱						۸۱	۸۱			<u>\</u>		۸۱			>
Ameri- cas_b																			
Loop Number																			
doo7												LIH-L- M6-1(R)	LIH-L						
Spine Code	LIH-S- M6-6(R)	CIH-S	S-HI7	CIH-S	S-HI7	LIH- S-M6-4	LIH-S- M6-2(R)	S-HI7	S-HI7	LIH-S- M6-1(R)	LIH-S- M6-6(L)			LIH-S- M6-1(L)	CIH-S	LIH-S- M6-2(L)	CIH-S	S-HI7	LIH-S
Spine or Loop	Spine	Spine	Spine	Spine	Spine	Spine	Spine	Spine	Spine	Spine	Spine	Loop	Loop	Spine	Spine	Spine	Spine	Spine	Spine
City	Chelsea	Chelsea	Chelsea	Chelsea	Le Grand	Tama			Tama		Montour			Тата	Tama	Chelsea			
County	TAMA	TAMA	TAMA	TAMA	TAMA	TAMA	TAMA	TAMA	TAMA	TAMA	TAMA	TAMA	TAMA	TAMA	TAMA	TAMA	TAMA	TAMA	TAMA
Direction	ы	Е	ш	Э	ш	ш	ы	ш	ш	ы	ш	z	z	z	z	z	z	z	z
Route	HWY E66	HWY E66	IRISH ST	JACOBS ST	0E SN	0S SU	0E SN	0E SN	0S SU	0E SN	AMH M LINCOLN	BATTLE- GROUND RD	BATTLE- GROUND RD	HARDING ST	HARDING ST	HWY E66	1993 HWY	HWY E66	HWY T47
Object ID	160757	160692	160687	160683	160121	160680	160701	160704	160706	160743	160750	160731	160734	160714	160759	160691	160694	160697	160677
Longitude	-92.38811185	-92.38554597	-92.39357761	-92.39559352	-92.76643932	-92.5625858	-92.45946345	-92.50199515	-92.55809308	-92.73175511	-92.7152806	-92.62744389	-92.63103204	-92.58140098	-92.58140889	-92.38562061	-92.39478698	-92.41495902	-92.70754439
Latitude	41.92095662	41.92018558	41.92000172	41.92021752	42.00674294	41.96471782	41.96354481	41.96349599	41.96355695	42.00504133	41.97833813	41.97145692	41.96491382	41.97082371	41.96813069	41.92061975	41.92842926	41.94306831	41.97710946
Status	Field verified	Replace damaged/ missing sign	Field verified	Replace damaged/ missing sign	Field verified	Replace damaged/ missing sign	Field verified	Field verified	Field verified	Field verified	Field verified	Field verified							

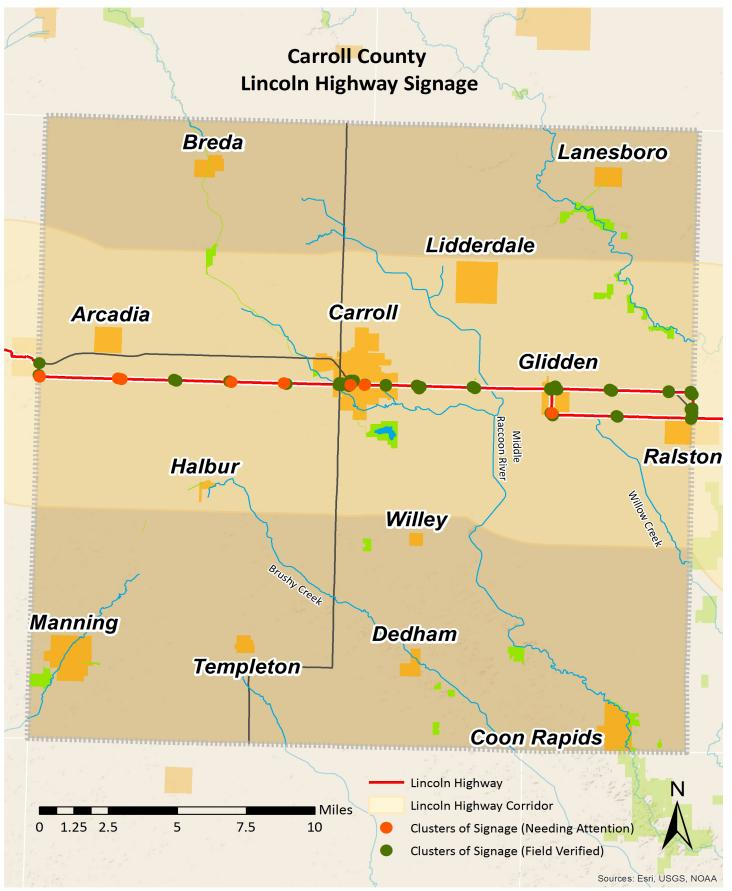
									<u> </u>			<u> </u>				<u>.ə.</u>	101				
Comments	≥	> I	Λ				\	\				≥					≥	≥	\	≥	
Ameri- cas_b																					
Loop Number																					
Poop Coop										T-IH-T	LIH-L- M6-1(R)										
Spine Code	LIH-S- M6-1(L)	CIH-S	LIH-S	LIH-S- M6-1(L)	LIH-S	LIH-S- M6-2(L)	LIH- S-M6-4	LIH-S- M6-6(R)	LIH-S- M6-1(R)			LIH- S-M6-4	LIH-S- M6-1(L)	LIH-S	LIH-S- M6-2(R)	S-HI7	S-HI7	CIH-S	LIH-S- M6-1(L)	LIH-S- M6-1(S)	LIH-S- M6-1(L)
Spine or Loop	Spine	Spine	Spine	Spine	Spine	Spine	Spine	Spine	Spine	Loop	Loop	Spine	Spine	Spine	Spine	Spine	Spine	Spine	Spine	Spine	Spine
City		Montour	Montour	Tama	Chelsea	Chelsea	Тата	Chelsea			Montour		Tama	Tama	Chelsea			Montour	Montour		Tama
County	ТАМА	TAMA	ТАМА	TAMA	TAMA	TAMA	TAMA	TAMA	TAMA	TAMA	TAMA	TAMA	TAMA	TAMA	TAMA	TAMA	TAMA	TAMA	TAMA	TAMA	TAMA
Direction	z	z	z	z	z	z	z	z	NE	S	S	S	S	S	S	S	S	S	S	S	S
Route	HWY T47	HWY T47	HWY T47 / S MAIN ST	SIEGEL ST	STATION ST	STATION ST	£9 SN	V18 / STA- TION ST	BUSINESS 30	BATTLE- GROUND RD	HWY T47 / S MAIN ST	BATTLE- GROUND RD	HARDING ST	HARDING ST	HWY E66	HWY E66	HWY T47	HWY T47	HWY T47 / S MAIN ST	IA 21	SIEGEL ST
Object ID	160741	160753	160752	160712	160689	160693	160679	160684		160730	160748	160733	160717	160758	160695	160698	160744	160754	160755	160674	160719
Longitude	-92.7293968	-92.71653458	-92.71473885	-92.57911069	-92.39436484	-92.39427438	-92.57643569	-92.39433469	-92.54813075	-92.62783588	-92.71509543	-92.6316351	-92.58200403	-92.58202466	-92.39526942	-92.41507963	-92.73031315	-92.7167733	-92.71492124	-92.29738931	-92.57983305
Latitude	42.00359583	41.98507937	41.97939248	41.96687234	41.92098158	41.92686132	41.96299575	41.91960964	41.96580848	41.97193936	41.97903565	41.96479321	41.96792907	41.97059375	41.92791666	41.9418019	42.00341041	41.98399452	41.97903358	41.90729034	41.96412985
Status	Field verified	Field verified	Replace damaged/ missing sign	Field verified	Field verified	Field verified	Field verified	Field verified	Field verified	Field verified	Field verified	Field verified	Field verified	Field verified	Field verified	Field verified	Field verified	Field verified	Field verified	Field verified	Field verified

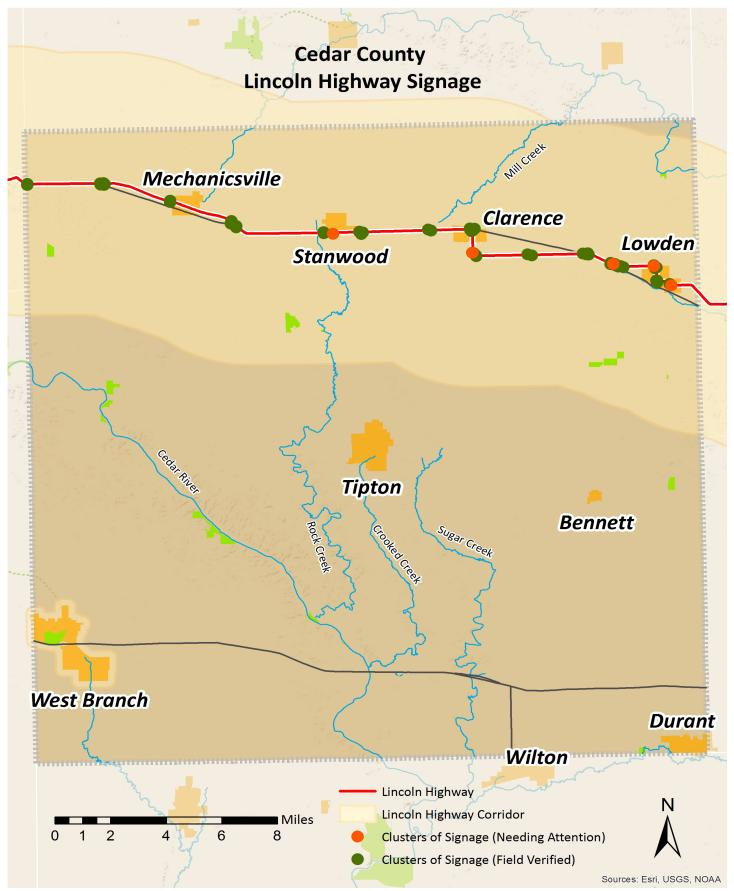
	<u> </u>	<u> </u>							<u> </u>			<u> </u>				.2.		<u> </u>	<i>/</i>	
Comments	>		ΛΙ	۸۱			۸۱		<u>></u>	≥						≥				
Ameri- cas_b																				
Loop Number																				
еро) доо7								LIH-L	LIH-L- M6-1(R)	LIH-L- M6-1(R)	LIH-L	LIH-L- M6-1(L)	LIH-L	LIH-L						
Spine Code	LIH-S- M6-1(L)	CIH-S	LIH-S- M6-6(R)	LIH- S-M6-4	LIH- S-M6-4	LIH-S- M6-6(L)	S-HI7								LIH- S-M6-4	LIH-S- M6-1(S)	CIH-S	CIH-S	CIH-S	LIH-S- M6-1(R)
Spine or Loop	Spine	Spine	Spine	Spine	Spine	Spine	Spine	Loop	Spine	Spine	Spine	Spine	Spine	Spine						
City	Chelsea	Chelsea	Тата	Тата	Chelsea			Montour						Montour	Тата	Tama	Tama	Tama	Tama	Tama
County	TAMA	TAMA	TAMA	TAMA	TAMA	TAMA	ТАМА	TAMA	TAMA											
Direction	S	S	S	S	S	NS	SW	M	*	*	М	*	*	*	Ж	*	*	*	*	*
Route	STATION ST	STATION ST	£9 SN	US 63 / STATE ST	V18	BUSINESS 30	HWY E49	E LINCOLN HWY	HWY E49	HWY E49	HYW E49	MESKWAKI RD	MESQUAKE RD	W LINCOLN	5ТН ST	5ТН ST	5ТН ST	5ТН ST	5TH ST	9ТН ЅТ
Object ID	160690	160696	160678	160723	160682		160725	160747	160724	160736	160149	160729	160726	160749	160707	160709	160720	160760	160711	160713
Longitude	-92.39512474	-92.39496756	-92.58218495	-92.57702886	-92.39348102	-92.54740119	-92.61105537	-92.71425303	-92.6083875	-92.6305496	-92.76533573	-92.62631178	-92.61088371	-92.71585111	-92.56125909	-92.57639566	-92.56973195	-92.57736625	-92.57889032	-92.58134068
Latitude	41.9210145	41.92532548	41.97201474	41.96419016	41.92600693	41.96716462	41.96774695	41.97896489	41.96946685	41.96434092	41.97846078	41.97215017	41.96865634	41.97890459	41.96403939	41.96400924	41.96403939	41.96400772	41.96386198	41.967718
Status	Field verified	Field verified	Field verified	Field verified	Field verified	Field verified	Replace damaged/ missing sign	Field verified	Replace damaged/ missing sign	Field verified										

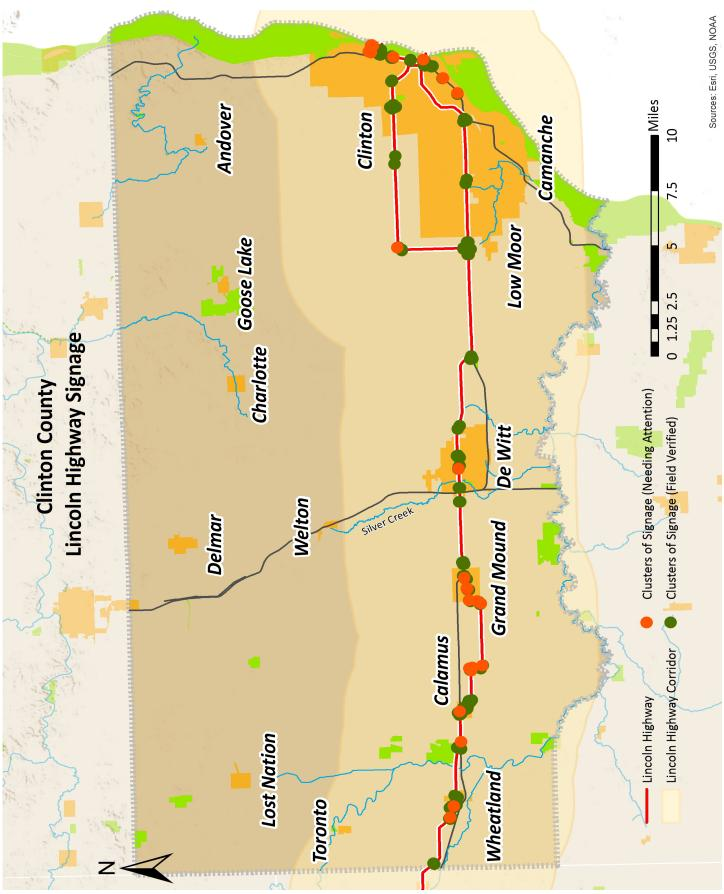
	, , P	<u> </u>								J			.2.				<u>. 5</u>
Comments	≥	\	> 1	\	>	≥		ΛΙ									
Ameri- cas_b																	
Loop Number																	
apo) doo7																	
Spine Code	CIH-S	CIH-S	S-HI7	CIH-S	S-HI7	CIH-S	LIH-S- M6-2(L)	LIH-S- M6-1(R)	LIH-S- M6-1(L)	LIH-S- M6-6(L)	LIH-S- M6-6(L)	CIH-S	CIH-S	LIH-S- M6-2(L)	S-HI7	LIH-S- M6-2(R)	LIH-L- M6-1(R)
Spine or Loop	Spine	Loop															
City	Montour	Montour	Tama					Chelsea	Le Grand					Tama			
County	TAMA																
Direction	*	W	W	W	W	×	W	W	W	W	W	W	W	W	W	М	П
Route	E LINCOLN HWY	E LINCOLN HWY	HWY E49	HWY E49	HWY E49	HWY E66	HWY E66	IRISH ST	US 30	08 SU	US 30	E41					
Object ID	160746	160756	160715	160735	160739	160686	160702	160688	160118	160676	160681	160699	160703	160705	160742		160389
Longitude	-92.70895922	-92.71427751	-92.582788	-92.63211754	-92.67081089	-92.345963	-92.45518249	-92.39412362	-92.7663054	-92.72872794	-92.4556608	-92.45950134	-92.5038833	-92.55812323	-92.73155822	-92.53346376	-93.17618167
Latitude	41.97814375	41.97869859	41.97139661	41.96437107	41.96530874	41.91204172	41.96351172	41.92055945	42.00742135	42.00511984	41.96413751	41.96421669	41.96419126	41.96416	42.00566467	41.96465649	42.02180022
Status	Field verified																

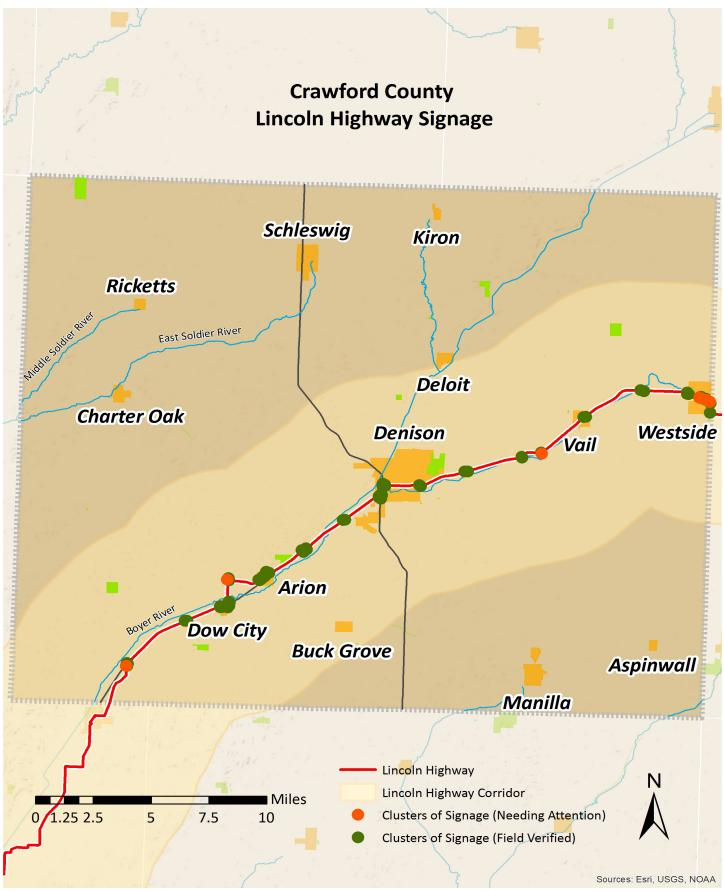


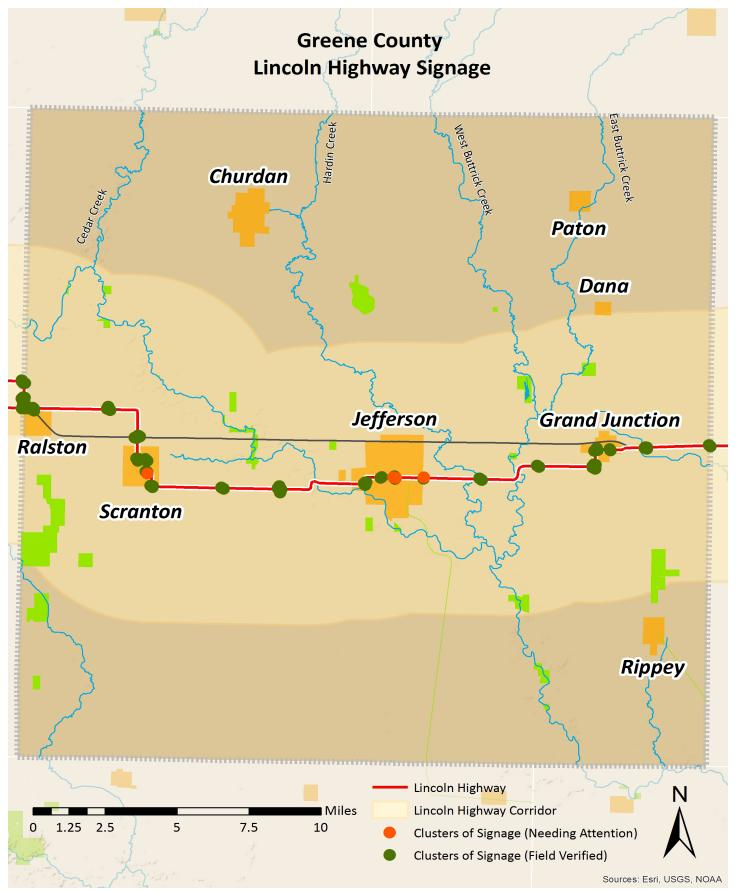


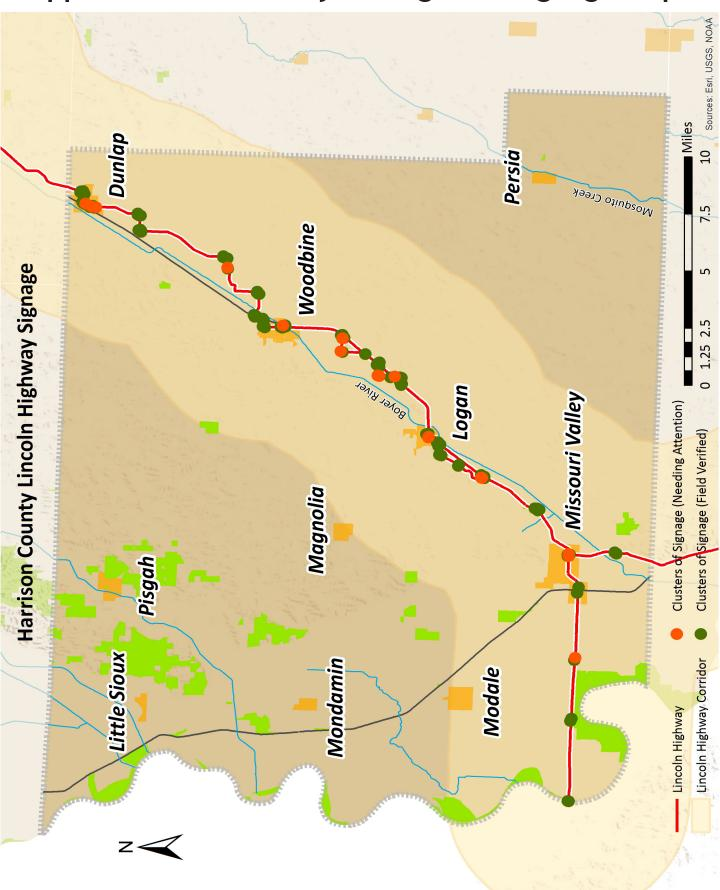


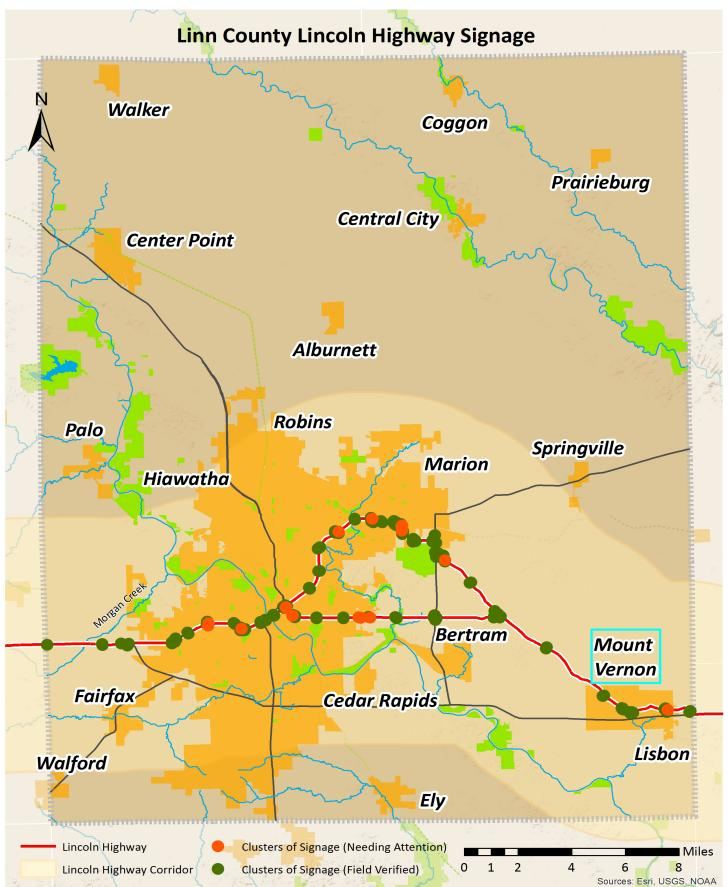


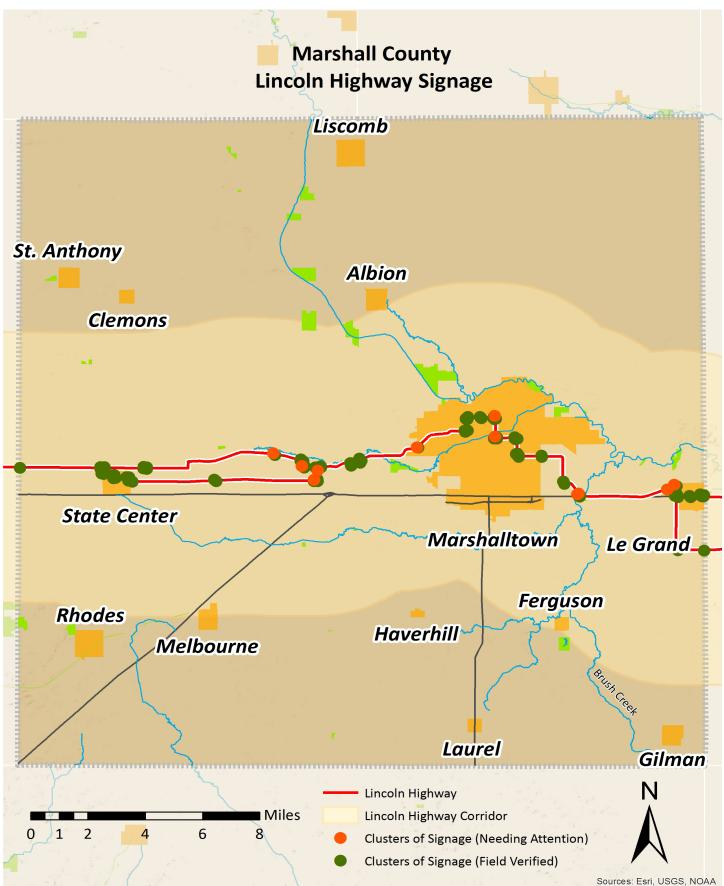


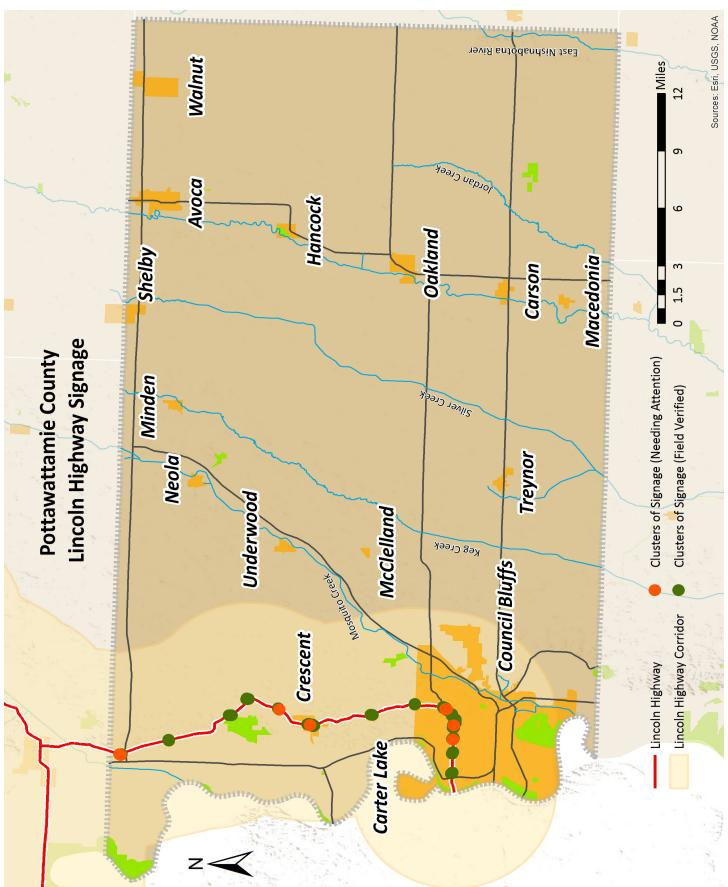


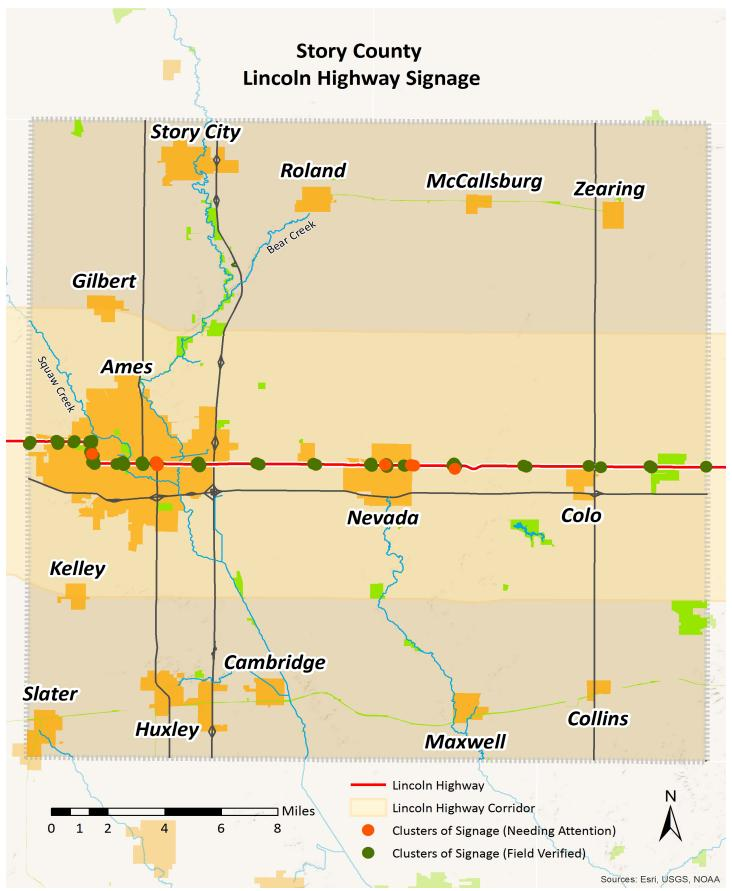


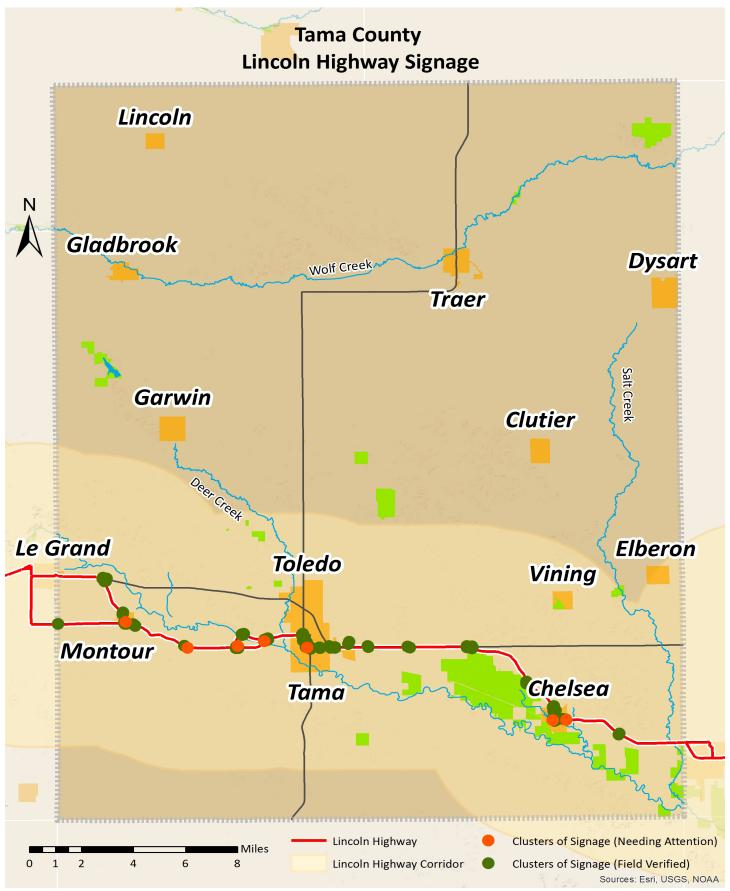












Appendix F: City/Community Contact Information

City	P.O. Box	Address	Phone Number	Email/Website
Clinton	PO Box 2958	611 S. 3rd St. Clinton, IA 52733-2958	(563) 242-2144	www.cityofclintoniowa.
DeWitt	PO Box 407	510 9th St. DeWitt, IA 52742-0407	(563) 659-3811	cdadmin@gmtel.net
Grand Mound	P.O. Box 206	615 Sunnyside St. Grand Mound, IA 52751- 0206	(563) 847-2190	gmcity@gmtel.net
Calamus	PO Box 248	198 2nd St. Calamus, IA 52729-0248	(563) 246-2755	calamusclerk@fbcom. net
Wheatland	PO Box 456	205 E. Jefferson St Wheatland, IA 52777- 0456	(563) 374-1289	whtland@fbcom.net
Lowden	PO Box 310	501 Main St. Lowden, IA 52255-0310	(563) 941-7705	clerk@cityoflowden.org
Clarence	PO Box 418	411 Lombard St. Clarence, IA 52216-0418	(563) 452-3625	cityhall@netins.net
Stanwood	PO Box 146	209 E. Broadway Stanwood, IA 52337- 0146	(563) 942-3340	stanwood@netins.net
Mechanicsville	PO Box 339	100 E. 1st St. Mechanicsville, IA 52306-0339	(563) 432-7756	mechanicsville@netins. net
Lisbon	PO Box 68	115 N. Washington St. Lisbon, IA 52253-0068	(319) 455-2459	cityoflisbon-ia.gov
Mount Vernon		213 1st St. NW Mount Vernon, IA 52314- 9998	(319) 895-8742	cmv@cityofmtvernon-ia. gov
Marion		1225 6th Ave., Ste 110 Marion, IA 52302	(319) 743-6300	www.cityofmarion.org
Cedar Rapids		101 1st St. SE Cedar Rapids, IA 52401	(319) 286-5060	www.cedar-rapids.org
Belle Plaine		1207 8th Ave. Belle Plaine, IA 52208- 1755	(319) 444-2200	bpcityof@netins.net
Chelsea	PO Box 125	Chelsea, IA 52215-0125	(641) 489-2525	
Tama		305 Siegel St. Tama, IA 52339-2317	(641) 484-3822	tamacity@iowatelecom. net
Montour	PO Box 120	102 E. Elm Montour, IA 50173-0120	(641) 492-6006	cityclerk2@iowatele- com.net
LeGrand	PO Box 430	104 W. Main St. Le Grand, IA 50142-0430	(641) 479-2464	clerk@legrandiowa.com
Marshalltown		24 N. Center St. Marshalltown, IA 50158- 4912	(641) 754-5701	clerk@ci.marshalltown. ia.us
LaMoille (no information available)				
State Center	PO Box 668	118 E. Main St. State Center, IA 50247- 0668	(641) 483-2559	sccityclerk@partner- com.net

Appendix F cont.

City	P.O. Box	Address	Phone Number	Email/Website
Colo	PO Box 294	209 Main St. Colo, IA 50056-0294	(641) 377-2238	colocity@netins.net
Nevada	PO Box 530	1209 6th St. Nevada, IA 50201-0530	(515) 382-5466	kwright@midiowa.net
Ames	PO Box 811	515 Clark Ave. Ames, IA 50010-0811	(515) 239-5105	www.cityofames.org
Boone		923 8th St. Boone, IA 50036-0550	(515) 432-4211	clerk@city.boone.ia.us
Ogden	PO Box 694	Ogden, IA 50212-0694	(515) 275-2917	cityofogden@netins.net
Beaver	PO Box 97	121 3rd St. Beaver, IA 50031	(515) 231-4819	
Grand Junction	PO Box 15	Grand Junction, IA 50107-0015	(515) 738-2585	grandjct@iowatelecom. net
Jefferson		220 N. Chestnut Jefferson, IA 50129-1900	(515) 386-3111	cityofjeffersoniowa.org
Scranton	PO Box 428	900 Eagle St. Scranton, IA 51462-0428	(712) 652-3888	scrantn@netins.net
Ralston	PO Box 46	Ralston, IA 51459	(800) 540-8763	
Glidden	PO Box 349	108 Idaho St. Glidden, IA 51443-0349	(712) 659-3010	g.cityhall@mchsi.com
Carroll		112 E 5th Street Carroll, IA 51401-2799	(712) 792-1000	cityofcarroll@cityofcar- roll.com
Arcadia	PO Box 41	205 W. Front St. Arcadia, IA 51430	(712) 689-2442	cityofarcadia@gmail. com
Westside		131 Main St. Westside, IA 51467-0417	(712) 663-4493	wsidecity@yahoo.com
Vail	PO Box 128	Vail, IA 51465-0128	(712) 677-2210	vailcity@iowatelecom. net
Denison	PO Box 668	111 N. Main St. Denison, IA 51442-0668	(712) 263-3143	www.denisonia.com
Arion				
		333 4th St. Dow City, IA 51528	(712) 263-3827	
Dow City	PO Box 315	117 N. Franklin St. Dow City, IA 51528-0315	(712) 674-3350	dowcity@frontiernet.net
Dunlap		716 Iowa Ave. Dunlap, IA 51529-1336	(712) 643-5721	dunlapia@loganet.net
Woodbine		517 Walker St. Woodbine, IA 51579- 1262	(712) 647-2550	www.woodbineia.org
Logan	PO Box 127	108 W. 4th St. Logan, IA 51546-0127	(712) 644-2425	<u>loganiowa.com</u>
Missouri Valley		223 E. Erie St. Missouri Valley, IA 51555-1599	(712) 642-3502	www.cityofmissourival- ley.com
Loveland (no informa- tion available)				

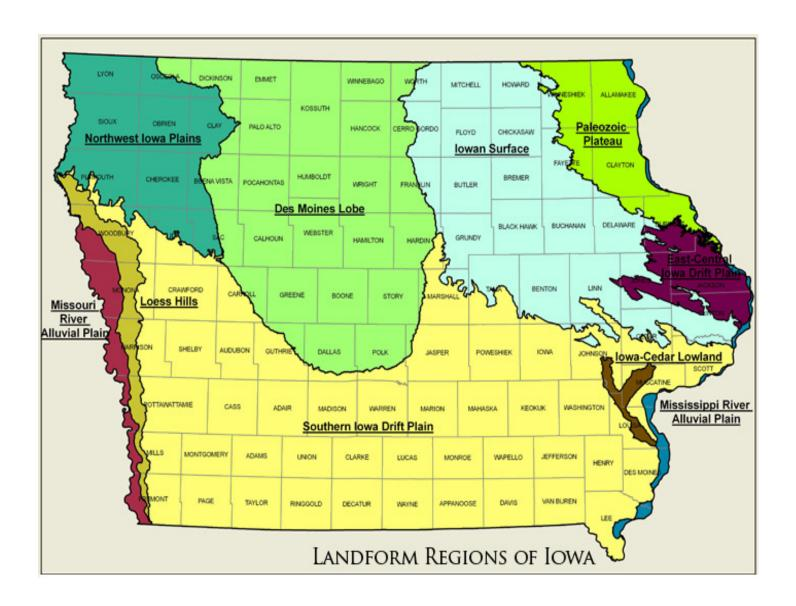
Appendix F cont.

City	P.O. Box	Address	Phone Number	Email/Website
Honey Creek (no infor- mation available)				
Crescent	PO Box 16	Crescent, IA 51526-0016	(712) 545-3981	<u>crescentiowa.com</u>
Council Bluffs		209 Pearl Street Council Bluffs, IA 51503- 4270	(712) 328-4616	www.councilbluffs-ia. gov

County Contacts for Signage within Counties

County	Contact	Street Address	City	State	Zip	Phone	Fax
Benton	Zoning	111 E. 4th, Box 327	Vinton	IA	52349	(319) 472- 3119	(319) 472- 2925
Boone	Zoning	201 State	Boone	IA	50036	(515) 433- 0550	(515) 432- 1636
Carroll	Zoning	114 E. 6th St.	Carroll	IA	51401	(712) 792- 1022	(712) 775- 2145
Cedar	Zoning	400 Cedar St.	Tipton	IA	52772	(563) 886- 2248	(563) 886- 2103
Clinton	Zoning	329 E. 11th	DeWitt	IA	52742	(563) 659- 8149	(563) 659- 2612
Crawford	Engineer	PO Box 458	Denison	IA	51442	(712) 263- 2449	(712) 263- 3423
Greene	Zoning	114 N. Chest- nut	Jefferson	IA	50129	(515) 386- 5669	(515) 386- 2216
Harrison	Zoning	301 N. 6th Ave.	Logan	IA	51546	(712) 644- 2302	(712) 644- 3844
Linn	Zoning	930 1st St. SW	Cedar Rapids	IA	52404	(319) 892- 5151	(319) 892- 5155
Marshall	Zoning	1 E. Main	Marshalltown	IA	50158	(641) 754- 6370	(641) 754- 4706
Pottawattamie	Zoning	223 S. 6th St.	Council Bluffs	IA	51501	(712) 328- 5792	(712) 328- 4731
Story	Zoning	900 6th St.	Nevada	IA	50201	(515) 382- 7245	(515) 382- 7294
Tama	Zoning	129 W. High St.	Toledo	IA	52342	(641) 484- 3788	(641) 484- 5447

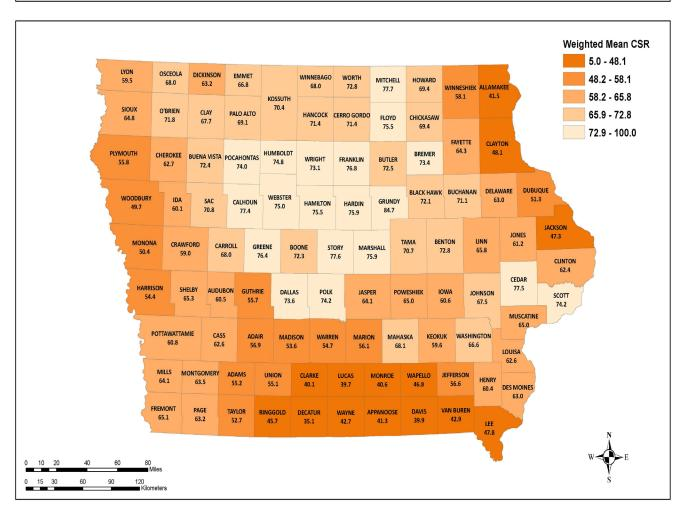
Appendix G: Landform Map



Found at http://www.iowadnr.gov/Conservation/Wildlife-Stewardship/Iowa-Wildlife-Action-Plan/Landform-Regions-of-Iowa

Appendix H: Corn Suitability Ratings

Iowa CSR Weighted Means by County



Prepared by Aaron Sassman and C. Lee Burras, Professor of Agronomy Department of Agronomy Iowa State University Ames, IA 50011 Calculated from ISPAID acreages and CSR values contained in ISPAID (Iowa Soil Properties and Interpretations Database) version 8.0 as of April 2015

Map can be found at http://www.extension.iastate.edu/soils/sites/www.extension.iastate.edu/files/soils/lowa%20 CSR%20Weighted%20Means%20by%20County.pdf

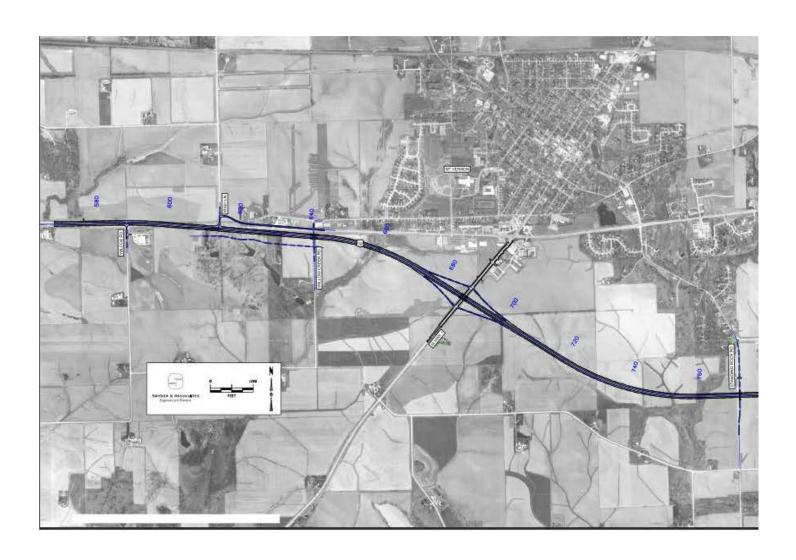
Map 1: Mt. Vernon/Lisbon Bypass

Maps 1, 2, and 3 feature details of the Mt Vernon/Lisbon Bypass. The Lincoln Highway is Highway 30 in Lisbon and continues westerly into Mt Vernon where turns north to the city's main street and then exits the community in the northwestern corner heading on a county road to Marion and Cedar Rapids. The Lincoln Highway route will still be accessible, but will become a county road on the east side of Lisbon.

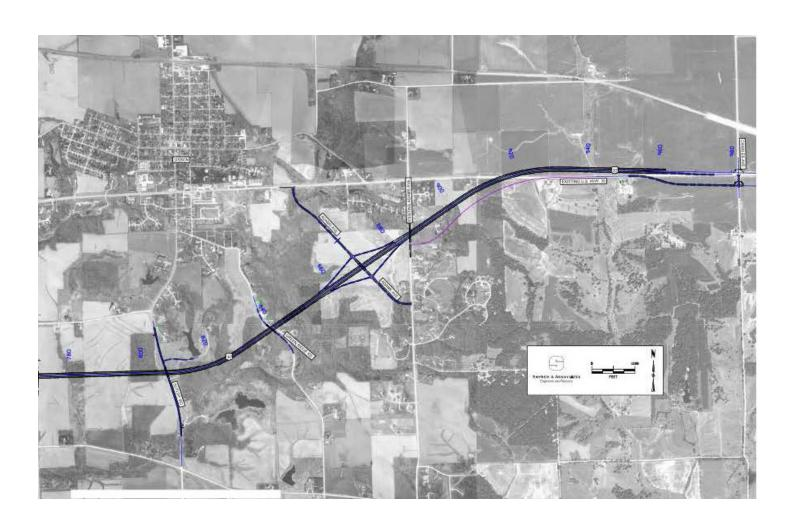
This project will create five overpasses on the new highway.



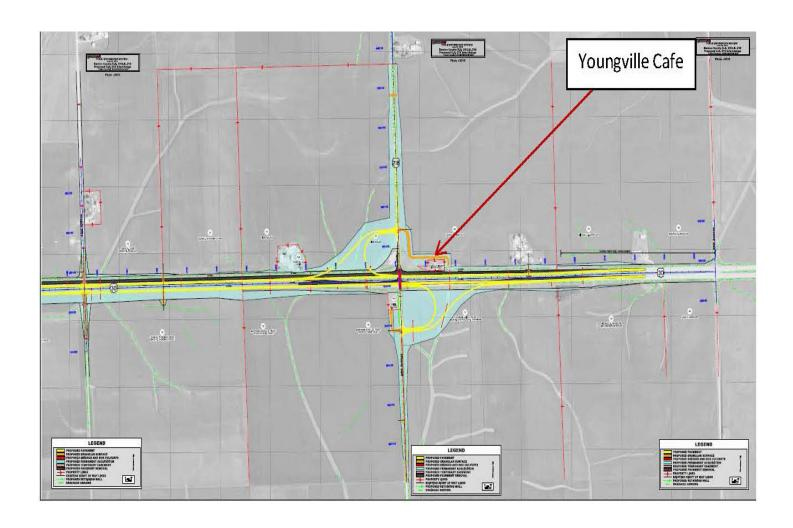
Map 2: Mt. Vernon/Lisbon Bypass



Map 3: Mt. Vernon/Lisbon Bypass



Map 4: Benton/Youngville Cafe Interchange

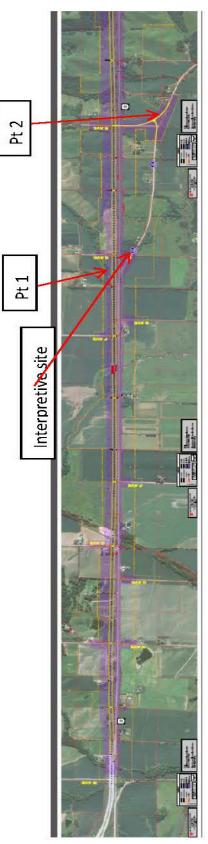


Map 4 shows the new interchange near the Youngville Café in Benton County. The Café is in the Northeastern part of the intersection. Access to the Café will be from the north, and travelers will have to do a partial loop from either the east or the west to get to the Café.

Map 5: Tama County

Maps 5 and 6 show the changes in Tama and Benton County. Although the changes will be made to Highway 30, it will affect the turn-off on E66 to Chelsea (point 1) and create a new intersection at V18 (point 2) before heading on into Chelsea. There is an interpretive site that travelers will need to back track to if they wish to use the binoculars and look out over the lowa Valley.

In Map 5, the new 4-laned Highway 30 will be routed to the north in the "Bohemian Alps", but will cut through them to create a flat road. Scenic views of the Iowa River valley will be lost. The new road will then reconnect with the Lincoln Highway to the east outside of Cedar Rapids.



Map 6: Benton County



Appendix I: Maps of Changes Map 7: Reed-Niland Corner, Colo

Map 7 and 8 are at the intersection of US 65 and the Lincoln Highway at the Reed Niland Corner in Colo, Iowa. The first proposal is to just repair the bridge where the Lincoln Highway goes over US 65. This estimated cost is \$740,000.



Map 8: Reed-Niland Corner, Colo

Proposal 2, shown in Map 8 would raise US 65 up to meet the Lincoln Highway and put stop signs on the Lincoln Highway. The ramps would then be removed. This was one of the first, if not the first designed on-off ramp in the state.

Problems would still occur as US65 travels under the railroad to the south and that bridge is actually a lower height than the current US 65/Lincoln Highway bridge.

The estimated cost would be \$ 2,488,000 for this project.



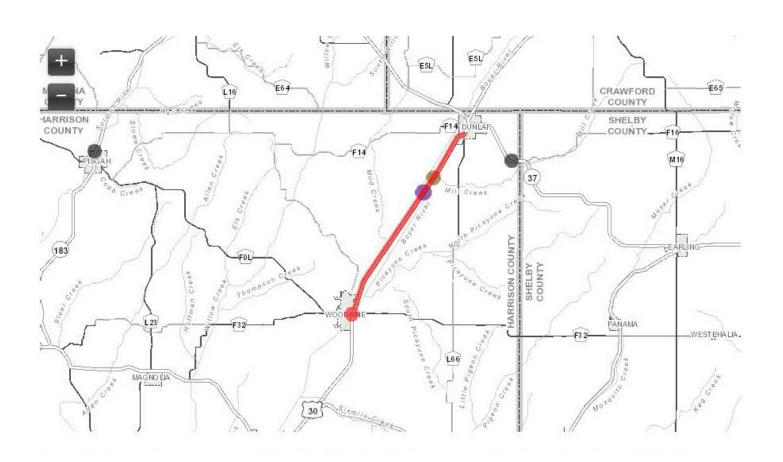
Map 9: Grand Junction

Map 9 shows the proposed Grand Junction changes. The Lincoln Highway travels in a straight line under Highway 30, parallel to the Union Pacific railroad. A bridge on Highway 30 that goes over the West Beaver Creek will be converted into a box culvert and the overpass bridge over the Lincoln Highway.



Map 10: Dunlap to Woodbine

Map 10 shows the project to widen the Lincoln Highway traveling from Dunlap to Woodbine.



County	Area Name	Size	Managed by	Habitat Type	Hunting	Distance from LH	Direction	Map Page
Clinton	Syracuse Wildlife Area	709	DNR	3/4 Timber, 1/4 Upland		Adjacent		15 E
Clinton	Sherman Park	202	Clinton CCB	Forest, Upland		3	S	15 E
Clinton	Ringneck Marsh	264	Clinton CCB	Wetland		3	N	15 E -1
Clinton	Barber Creek Wildlife Area	926	DNR	3/4 Timber, 1/4 Upland		3	S	16 E
Clinton	Wapsi Wildlife Area	99	DNR	3/4 Timber and Lake, 1/4 Grassland		3	S	16 E
Clinton	Walnut Grove Park	24	Clinton CCB	Park/Camp- ground		3	N	
Clinton	Soaring Eagle Nature Center		Private	Nature Center		1	N	
Clinton	Mockridge Wildlife Area	75	Clinton CCB	Forest/Upland		2	N	
Clinton	Killdeer Recreational Area	15	Clinton CCB	Pond/Park		Adjacent		
Clinton	Malone Park	30	Clinton CCB	Pond/Park		Adjacent.		
Clinton	Clinton Coun- ty Conserva- tion Office		Clinton CCB	Office/Shops		1	S	
Clinton	McCauseland Boat Ramp		Clinton CCB	River Access		1	S	
Clinton	Duke Prairie	20	Clinton CCB	Prairie		1	S	
Clinton	Wapsi River Env. Ed. Center	225	Clinton CCB	Nature Cen- ter/Trails		2	S	
		2589						
Clinton	Beaver Island	5146	USFWS	Mississippi				
	-Upper Mis- sissippi River Fish & Wild- life Refuge	6		River Habitat				
								<u> </u>
Crawford	Ahart/Rudd Natural Re- source Area	91	Crawford CCB	Upland	Х	Adjacent		10 W
Crawford	Crawford County Farm	169	DNR	Upland	Х	Adjacent		10 W
Crawford	Schrader Wildlife Area	183	DNR	Upland	Х	3	N	8 W
Crawford	Yellow Smoke Park	359	Crawford CCB	Grassland/ Woodland		1	N	
Crawford	Dow House Historic Site	4		Historic Site		Adjacent		

Area Name	Size	Managed by	Habitat Type	Hunting	Distance from LH	Direction	Map Page
Nelson Park	165	Crawford CCB	Park/Timber/ Prairie Rem- nants		2	N	
	971						
							<u> </u>
Sauk Rail Trail	227	Carroll CCB	Upland - 33 Mi.		Adjacent		7 W
Buttrick Bluff Wildlife Area	164	Carroll CCB	Forest, Upland	Х	3	N	6 W
Bennett Ac- cess Area	149	Carroll CCB	Forest	Х	3	N	6 W
Mid-Prairie Park	17	Carroll CCB	Park	Х	1	N	
Dickson Timber	155	Carroll CCB	Woodland		5	N	
Richey Access	3	Carroll CCB	Park		3	N	
Hazelton Wildlife Area	2	Carroll CCB			1	N	
Swan Lake State Park	510	Carroll CCB	Park/Lake		1	S	
Halbur Ridge Wildlife Area	11	Carroll CCB		X	3	S	
	1238						
Dunbar Slough	1250	DNR	Shallow Marsh, Prairie	Х	3	S	5 W
Bristol Wild- life Area	115	Greene CCB	Forest, Up- land, wetland		3	N	5 W
McMahon Access	256	DNR	River Access, Timber	Х	1	N	5 W
Finn Pond	53	DNR	Natural Marsh, Upland	X	0.5	S	4 W
Pound Pits	153	Greene CCB	Upland, Wet- land		2.5	N	4 W
Spring Lake Park	240	Greene CCB	Park/Lake		3	N	
		6 660	Wildlife Area		1	N	
Waters Area	40	Greene CCB	Witdille Alea				
Waters Area Snake Creek Marsh	40 397	DNR	Upland/Marsh	Х	2	S	
Snake Creek				X	5	S S	
	Nelson Park Sauk Rail Trail Buttrick Bluff Wildlife Area Bennett Access Area Mid-Prairie Park Dickson Timber Richey Access Hazelton Wildlife Area Swan Lake State Park Halbur Ridge Wildlife Area Dunbar Slough Bristol Wildlife Area McMahon Access Finn Pond Pound Pits	Nelson Park 165 971 971 Sauk Rail Trail 227 Buttrick Bluff Wildlife Area 149 Bennett Access Area 149 Dickson 155 Timber Richey Access 3 Hazelton Wildlife Area 510 Swan Lake State Park 11 Halbur Ridge Wildlife Area 11 1238 Dunbar Slough 1250 Bristol Wildlife Area 156 McMahon Access 256 Finn Pond 53 Pound Pits 153	Nelson Park 165 Crawford CCB 971 Sauk Rail Trail 227 Carroll CCB Buttrick Bluff Wildlife Area Bennett Access Area Mid-Prairie Park 17 Carroll CCB Richey Access 3 Carroll CCB Hazelton Wildlife Area Swan Lake State Park 11 Carroll CCB Wildlife Area 11 Carroll CCB Timber 150 Carroll CCB Timber 151 Carroll CCB Carroll CCB Tarroll CC	Nelson Park 165 Crawford CCB Park/Timber/ Prairie Rem- nants 971 Sauk Rail Trail 227 Carroll CCB Upland - 33 Mi. Buttrick Bluff Wildlife Area Bennett Ac- cess Area Mid-Prairie Park Dickson Timber Richey Access Hazelton Wildlife Area Swan Lake State Park Halbur Ridge Wildlife Area Dunbar Slough 1250 Dunbar Slough 155 Craroll CCB Park/Lake Forest Carroll CCB Park Carroll CCB Park/Lake State Park Halbur Ridge Wildlife Area 11 Carroll CCB Park/Lake State Park Halbur Ridge Wildlife Area Dunbar Slough 1250 DNR Shallow Marsh, Prairie Bristol Wild- life Area McMahon Access Finn Pond 53 DNR Natural Marsh, Upland Pound Pits 153 Greene CCB Upland, Wet- land	Nelson Park 165 Crawford CCB Park/Timber/ Prairie Remnants	Nelson Park 165 Crawford CCB Park/Timber/ Prairie Remnants 2 971	Nelson Park

County	Area Name	Size	Managed by	Habitat Type	Hunting	Distance from LH	Direction	Map Page
Boone	Harrier Marsh WPA	385	DNR	1/4 Marsh, 3/4 Grassland	Х	0.5	S	2 W
Boone	Saylorville Wildlife Area	1075 7	DNR	1/2 Timber, 1/4 Upland, 1/4 Reservoir	Х	Adjacent		2W
Boone	Jay Carlson Area	159	Boone CCB	Upland/Wet- land		Adjacent		2 W
Boone	Don Williams	598	Boone CCB	Park/Lake/ Golf		4	N	
Boone	Holst Forest Area	313	DNR	Forest	Х	4	N	
Boone	Ledges State Park	1200	DNR	Forest		4	S	
		1341						
		2						
Story	Jim Ketelson Greenwing Marsh	68	Story CCB	Upland/Wet- land		1	N	1 E
Story	Cooper's Prai- rie Marsh	40	Story CCB	Upland/Wet- land		2.5	N	1 E
Story	Larson Marsh	12	Story CCB	Upland/Wet- land		0.5	N	1 E
Story	Hickory Grove Park	139	Story CCB	Lake/Timber		2.5	S	2 E
Story	Colo Bogs	522	DNR	1/4 Wet- land-3/4 Upland		Adjacent		2 E
Story	Sleepy Hollow	21	Story CCB	Canoe access, River fishing		2	N	
Story	Wakefield Woods	10	Story CCB	Woodland/ Picnic Area		1	N	
Story	Peterson Pits	200	Story CCB	Beach, Hunt- ing, Day use		2	N	
Story	Story Co. Cons. Center	280	Story CCB	Lake , Trails, Timber, Ed. Ctr.		2	N	
		1292						
		1272						
Marshall	Bear Grove Forest Man- agement Area	18	Marshall CCB	Forest		0.5	N	3 E
Marshall	lowa River Wildlife Management Area	484	Marshall CCB	Forest/Up- land/Wetland		1	N	4 E

County	Area Name	Size	Managed by	Habitat Type	Hunting	Distance from LH	Direction	Map Page
Marshall	Mag Holland Access Area	88	Marshall CCB	Forest		1	N	5 E
Marshall	French Grove WL Area	28	Marshall CCB	Woodland		4	N	
Marshall	Marietta Sand Prairie Preserve	230	Marshall CCB	Sand Prairie Remnant		4	N	
Marshall	Grime Farm	23	Marshall CCB	Woodland		1	N	
Marshall	Timmons Grove Park	205	Marshall CCB	Woodland		4	N	
Marshall	Stewart Bird Sanctuary	22	Marshall CCB	Woodland		4	N	
Marshall	Sand Lake Recreation Area	95	Marshall CCB	Lake Bottom- land Hard- woods		2	E/N	
Marshall	Furrow Access	6	Marshall CCB	Woodland/ River Access		2	N	
Marshall	Three Bridge County Park	13	Marshall CCB	Woodland/ River Access		1	E/N	
Marshall	Coppock Park	9	Marshall CCB	Timber		Adjacent		
Marshall	Dillion Park	1	Marshall CCB	City Park		1	S	
Marshall	Wickersham Forest Areas	12	Marshall CCB	Timberland		3	S	
Marshall	Heart of Iowa Trail		Marshall CCB	Bike Trail - 33 mi.				
		1234						
	<u> </u>							<u> </u>
Tama	Otter Creek Marsh	3505	DNR	1/2 Marsh 1/4 Timber1/4 Upland		Adjacent to 1	S	6 E
Tama	Columbia Wildlife Area	159	Tama CCB	Forest Upland		3	S	6 E
Tama	West Salt Creek Wildlife Area	81	DNR	Upland/Wet- land		4	S	7 E
Tama	Salt Creek Wildlife Area	116	DNR	Timber		5	N	7 E
Tama	Duffus Land- ing	1	Tama CCB	River Access		1	S	
Tama	Iowa River Natural Area	100	Tama CCB	River Bottom Timber		1	S	
Tama	Izaak Walton Shooting Facility	17	Tama CCB	Shooting Range		2	N	
Tama	Lohberger Park	5	Tama CCB	Park		3	N	
Tama	Tama County Conservation Office	5	Tama CCB	Office/Shop/ Nature Center		4	N	

County	Area Name	Size	Managed by	Habitat Type	Hunting	Distance from LH	Direction	Map Page
Tama	Long Point Landing	1	Tama CCB	River Access		Adjacent		
Tama	Manatts Landing	5	Tama CCB	River Access		Adjacent		
Tama	Maria Hladik Park		Tama CCB	Roadside Park		7	N	
Tama	McCoy Land- ing	3	Tama CCB	River Access		1	N	
Tama	Reinig Wildlife Refuge & Nat. Area	46	Tama CCB	Timber/Prai- rie		1	N	
		4044						
Tama/Benton	Iowa River Corridor Wild- life Area	9569	DNR	1/2 River Bottom Timber, 1/2 Grassland		0.5 to 5	S	8 E
Benton	Hannen Lake Park	180	Benton CCB	Lake/Wood- land		2	S	
Linn	Otter Creek	37	Linn CCB	Woodland		3	N	
Linn	Cedar Valley Nature Trail		Linn CCB	Trail - 5 Mi.		Adjacent		
Linn	Abbe Creek School Mu- seum	2	Linn CCB	Museum		Adjacent		
Linn	Rock Island Botanical Preserve	120	Linn CCB	Woodland		2	N	
Linn	Morgan Creek Park	230	Linn CCB	Park/Trails/ Woodland		1	N	
Linn	Chain Lakes Natural Area	403	Linn CCB	Woodland & Bridge		3	N	
Linn	Grant Wood Trail	100	Linn CCB	Trail - 6 Mi.		1	N	
Linn	Hoover Nature Trail	18	Linn CCB	Trail		3	S	
Linn	Eastern Iowa Observatory	5	Linn CCB	Observatory		2	S	
Linn	South Cedar Nature Area	162	Linn CCB	River Access/ Timber		1	S	
Linn	Squaw Park	700	Linn CCB	Park/Trails/ Woodland		1	N	
Linn	J. Harold En- nis Preserve	33	Linn CCB	Woodland/ Trail		1	S	

County	Area Name	Size	Managed by	Habitat Type	Hunting	Distance from LH	Direction	Map Page
Linn	Bertran Wild- life Area	139	DNR	4		4	S	
		1949						
Cedar	Massillon Park	20	Cedar CCB	Park/Wood- land		3	N	
Cedar	Townsend Wildlife Area	178	Cedar CCB	Woodland		3	S	
Cedar	Rock Creek Timber	30	Cedar CCB	Woodland		3	S	
Cedar	Red Oak Park	7	Cedar CCB	Woodland		3	S	
Cedar	Rock Creek Timber	154	Cedar CCB	Forest/ Up- land		3	S	13 E
Cedar	Townsend Wildlife Area	179	Cedar CCB	Forest		3	S	14 E
		568						
Pottawatta- mie	Hitchcock Na- ture Center	1268	Pot. CCB	Loess Hills, Grassland, Timber		Adjacent		
Pottawatta- mie	Smith Wildlife Area	206	DNR	Loess Hills, Grassland, Timber	Х	2	Е	
		1474						
Total Acres in		8306						
Byway		8						

PROGRAMMATIC AGREEMENT

· Among

The Federal Highway Administration
The State Historic Preservation Officer, and

The Iowa Department of Transportation

Regarding

Implementation of All Highway Projects Affecting Historically Significant Segments of the

LINCOLN HIGHWAY CORRIDOR IN IOWA

WHEREAS, the lowa Division of the Federal Highway Administration (FHWA), administers ongoing annual appropriations of Federal Highway funding to the lowa Department of Transportation (lowa DOT) and the lowa DOT may choose to use some part of that funding for ongoing programs to reconstruct, rehabilitate and maintain the various segments of the Lincoln Highway in lowa; and

WHEREAS, the FHWA has determined that as a whole the Lincoln Highway in Iowa does not retain a high degree of integrity; however, some segments of the original Lincoln Highway do retain a high degree of integrity regarding original road design, landscape and historic driving experience and are considered eligible for listing on the National Register of Historic Places; and

WHEREAS, the FHWA and the lowa DOT has determined that the reconstruction, rehabilitation and maintenance projects may have an effect upon the historic segments of the Lincoln Highway; and

WHEREAS, the FHWA and I owa DOT have consulted with the Advisory Council of Historic Preservation (Council) and the Iowa State Historic Preservation Office (SHPO) pursuant to 36 CFR 800.14 of Section 106 of the Historic Preservation Act (revised 2001); and

WHEREAS, the Counties and Cities responsible for the maintenance of the historic segments of the Lincoln Highway have been consulted and invited to concur in this Programmatic Agreement;

WHEREAS, the Lincoln Highway Association of Iowa is a recognized interested party in the rehabilitation arid maintenance of the historic segments of the Lincoln Highway have been consulted and invited to concur in this Programmatic Agreement;

NOW, **THEREFORE**, the FHWA, Council, SHPO, and lowa DOT agree that the federally funded undertakings affecting the Lincoln Highway shall be administered in accordance with the following stipulations to satisfy Section 106 responsibility.

Stipulations

FHWA will ensure that the following measures are carried out:

Process

- 1. The FHWA/ Iowa DOT will maintain a list of all the segments of the Lincoln Highway corridor that are considered eligible for the National Register of Historic Places as they retain a high degree of integrity of original road design, landscape and historic driving experience as agreed upon by the Iowa SHPO. [Appendix A]
- 2. Forallfederallyfunded undertakingsonallthesegments of the Lincoln Highway route, FHWA shall follow the normal Section 106 process inaccordance with the existing Programmatic Agreement between FHWA, DOT and SHPO for the normal Section 106 Process; however, for segments of the Lincoln Highway route that are considered not eligible for listing on the National Register of Historic Places, the undertaking's effect on the Lincoln Highway route will not be considered significant.
- Federally funded undertakings that affects egments of the Lincoln Highway, listed as National Register. eligible, shall be administered according to the plantitled "Engineering Strotegies for the Management of Historic Segments of the Lincoln Highway within the State of Towa" developed by the parties of this agreement.

Administration

- Personnel Qualifications- Iowa DOT shallensure that all cultural resource survey work shall be carried out by or under the direct supervision of a person(s) meeting, at a minimum, the Secretary of Interior's Professional Qualifications Standards for archaeologists, architectural historians and historians. (40 FR 44738-9)
- 2. LateDiscoveries-Any unanticipated discoveries of historic properties or archaeological sites encountered during implementation of an undertaking shall be dealt with according to 36CFR 800.13(b).
- 3. .Protection of Human Burials All human burials in the State of Iowa are protected by law. In the event that human remains or burials are encountered during archaeological investigations or construction activities, the FHWA shall cease work in the area, take appropriate steps to secure the site, and notify officials at the Burials Program at the Office of the State Archaeologist or the Iowa Department of Health.

If the remains appear to be ancient (i.e., older than 150 years), the burial is legally protected under Chapters 263B and 716.5 of the lowa Code, and the Office of the State

Programmatic Agreement

2

Archaeologist shall have jurisdiction until the cultural affiliation of the remains can be determined and their disposition can be arranged inconsultation with the American Indian Tribe determined to be lineal descendants, following the provisions of the *Native American Graves Protection and Repatriation Act* (25 U.S.C. 3001 through 3005). If the remains appear to be less than 150 years old, the burial is legally protected under Chapters 144.34,566 and 716.5 of the Iowa Code and would fall under the jurisdiction of the Iowa Department of Public Health.

- Monitoring The Iowa SHPO may monitor activities carried out pursuant to this Programmatic Agreement. The Advisory Council may review such activities if so requested.
- 5. Amendments Any party to this agreement may amend this agreement upon written request; whereupon, the parties will consult to consider the amendment.
- 6. Dispute Should any party object to any action proposed or manner in which this agreement is implemented, FHWA will consult with the objecting party to resolve the objection. If FHWA determines within 30 days that such objection(s) cannot be resolved, FHWA will consult with the Council according to 36 CFR 800.2(b) (2). Within 30 days after receipt of all pertinent documentation, including FHWA's proposed response to the objection, the Council shall exercise one of the following options:
 - a. Advise FHWA that the Council concurs with FHWA's proposed response;
 - b. ProvideFHWAwithrecommendations, which FHWA shall take into account in reaching a final decision regarding the response to the objection; or
 - c. Notify FHWA that the objection will be referred for comment pursuant to 36 CFR Part 800.7, and proceed to refer the objection and comment. The resulting comment shall be taken into account by FHWA in accordance with 36 CFR 800.7(c) (4) and Part 110(1) of NHPA.
- 7. Public Objection Any time during implementation of the measures stipulated in this agreement, should a member of the public object to such measures or manner of implementation, FHWA shall notify the parties of this agreement and take the objection into account, consult with the objector and if requested by the objector, consult with any of the parties of this agreement to resolve the objection.
- 8. Notification-According to 36CFR 800.3(f), the lowa DOT will notify the lowa Lincoln Highway Association of federally funded proposed projects on segments of the Lincoln Highway listed as National Register eligible (see Appendix A), which may include privately owned historical properties, as early in the budgeting, planning or design process as possible. The notification to the Lincoln Highway Association would be to a single, permanent address of the Lincoln Highway Association.
- 9. *Duration* This agreement will be null and void if the terms have not been reviewed and documented by the parties within a five (5) year time period from the date of execution.

3

In such event FHWA shall notify the parties to this agreement and if it chooses to shall re-initiate a review.

10. Termination - Any party may terminate this agreement by providing thirty (30) days written notice to the other parties, provided that the parties will consult during that period prior to actual termination to seek agreement on actions to avoid the termination. In the event of termination, the FHWA/lowa DOT will comply with 36 CFR 800.4 through 800.6 for every individual undertaking covered by this Programmatic Agreement.

Execution and Implementation

The execution and implementation of this Programmatic Agreement evidences that the FHWA has taken into account the effects of undertakings on historic segments of the Lincoln Highway.

Federal Highway Administration		
By: Mike la tielia		Date:
Mike LaPietra, FHWA		
*	-	
Iowa Department of Transportation	ล์ #	*****
By: Mark Kerper		Date: 4-10-06
Mark Kerper, Office of Location & Environmen	t	
	• *	
Iowa State Historic Preservation Officer	5 u	
By: Towell J. Soile	Da	te: April 17,2006
Lowell Solke, Iowa State Historic Preservation Off		
Programmatic Agreement		4
Lincoln Highway Corridor in Iowa		

Programmatic Agreement Lincoln Highway Corridor within Iowa

Historic segments of the Lincoln Highway pass through the listed Counties and Cities. Each of the listed jurisdictions were given the opportunity to concur with this Programmatic Agreement. Their participation or lack of participation does not affect the validity of this agreement.

Clinton County

Cedar County

Lynn County

Benton County

Tama County

Marshall County

Story County

Boone County

Greene County

Carroll County

Crawford County

Harrison County

Pottawattamie County

Wheatland

Lowden

Mechanicville

Mt Vernon

Lisbon

Belle Plane

Chelsea

Tama

State Center

Colo

Ogden

Scranton

Jefferson

Glidden

Denison

Arion

Woodbine

Dunlap

Logan

Programmatic Agreement

6

Engineering Strategies for Management of

Historic Segments of the Lincoln Highway within the State of Iowa

1. Introduction

The FHWA, Iowa DOT and SHPO recognize that the Lincoln Highway corridor ispart of our historic heritage. Much of the route has been modified through the development of modern safe transportation facilities and no longer qualifies for inclusion in the National Register of Historic Places. However, there are a number of segments of the Lincoln Highway route that retain significant integrity to qualify for the National Register of Historic Places. This strategic plan proposes recommendations for maintaining and/or rehabilitating those segments that are historically significant while balancing the need to retain the features that qualify the route for the National Register.

2. Authority

Section 106 of the National Historic Preservation Act requires states to take into account the effects of federally funded or permitted undertakings upon historic properties and allow the Advisory Council on Historic Protection an opportunity to comment.

According to Iowa Code 314.24 cities, counties and the Department of Transportation shall to the extent practicable preserve and protect the historic heritage of the state in the design, construction, maintenance and repair of the roads, streets and highways. Damage and destruction shall be avoided and state agencies shall use reasonable alternatives if available at no significantly greater cost.

According to the Iowa Code 303.2, state agencies that own, manage or administer historic properties must enter into a 28E agreement with the Department of Cultural Affairs to insure proper management, maintenance and development of the historic properties.

3. Goal

This strategic plan is designed to establish appropriate management practices to maintain and rehabilitate segments of the Lincoln Highway that has been determined to retain sufficient integrity to qualify for inclusion on the National Register of Historic Places.

4. Types of resources to be managed

The Lincoln Highway has been evaluated from many perspectives including the original road design geometrics - the traveled road way width, shoulder width, ditch width and depth, and right of way; road way features - bridges, culverts, road markers, fences and signs; landscape and land use; and transportation related buildings - gas stations, garages, cafes, hotel/motels and cabin courts. Historic districts and landscapes of whichthe Lincoln Highway may be an element should also be considered.

The significant routes may be paved, gravel, dirt or abandoned roads. The paved roadways have been divided into categories of rural local or rural collector. The rural collectors have been functionally categorized according to average daily traffic (ADT); less than 400 ADT, greater than 400 and less than 2000 ADT and greater than 2000 ADT.

Private parties may own historically significant structures related to the Lincoln Highway. This strategic plan will not apply to such properties unless a federally funded project would affect them.

5. Activities that will not adversely impact historic resources

It is essential for public transportation facilities 'to be properly maintained for the safety of the motoring public. On non-paved segments of the Lincoln Highway, most contemporary maintenance activities that retain the original roadway geometrics features should not adversely affect the historic nature of the route. Examples of these features include road and shoulder width, cross-slope or roadway crown, and ditch cross section. Applying additional granular material, cleaning ditches, mowing and brush/tree removal should not adversely affect the historic nature of the Lincoln Highway. It is recommended that local/regional quarries be used to obtain the appropriate type of granular material, in order to match existing granular surfacing on roadways where additional material is needed. [See exhibit 1]

6. Activities that are considered an adverse effect

The engineering technology of early twentieth-century roadway is a common thread that links Lincoln Highway resources across the state. Changing design features of that early technology such as the travel width, shoulder width, increasing the right of way beyond 100 ft., replacing original bridges and culverts *could* be considered adverse affects.

Retaining the drivability of the current Lincoln Highway route is a priority. Retain, as much as practical, the alignment that illustrates many elements of the early.20th century driving experience - the engineering and construction techniques, following a Jeffersonian grid and cultural landscapes or landforms, and riparian system. The retention of the horizontal and vertical alignment reveals these relationships to the traveler. If realignment or abandonment is necessary, strive to retain the original features for interpretive value.

When safety issues dictate the need to reconstruct an historic road, context sensitive design practices must be considered. For example, resurfacing PCC pavement with asphalt could constitute an adverse effect, while a preferable context sensitive design could be to overlay the roadway with bonded or un-bonded concrete and white-topping or ultra-thin white-topping.

Other types of context sensitive strategies to consider:

- When widening is necessary, score the new pavement at the original width to give a sense of early 20th century driving experience.
- Use new cable guardrail technology.
- Pave the shoulder with colored concrete.

- Tile the ditch bottom to allow for a shallow gentle slope retaining the visual feel of the original cross section.
- Use snow fence to compensate for lack of deep ditch snow storage.
- Use a 1 1/2: 1 foreslope? where possible. If site-specific safety or hydrologic issues exist, a more contemporary slope may be graded
- Maintain a roadside vegetation program of grasses and forbs. Allow vegetation to grow to the edge of the traveling surface.
- Maintain a 66 foot right of way delineated by fence, mowed edge, crop cultivation or utility poles where possible. If safety issues require wider right of way, retain a perceived relationship of scale and material to delineate a historical visual and driving experience.
- For maintenance and rehabilitation [see Exhibit 1]

Bridges and culverts that retain unique design and symbolism associated with the Lincoln Highway, and those designed by Conde B. McCullough contribute to the historic integrity of the Lincoln Highway. Before considering replacement explore options such as:

- One-lane designation
- Develop alternate routes for oversized/heavy equipment
- Line pavement with edge markings
- Use roadside delineators
- Install object markers
- Use warning signs
- Install guardrails

If avoidance strategies are not feasible, consider minimization through recommended context sensitive rehabilitation strategies. Consider the use of new bridge engineering technologies using state-of-the-art materials such as:

- Arch reinforcement,
- Railing reinforcement with epoxy-grouted rods,
- Barrier curb installation,
- Composite plate reinforcement,
- Fiber reinforced polymer honeycomb
- Cellular fiber reinforcement plastic sections

Managing the resources within the right of way through context sensitive designs that mitigate impacts of improvements solidify the linking thread as a significant, unique resource for the state. Cutting edge engineering strategies that built the first transcontinental highway became the modern equivalent of applying state-of-the-art engineering technologies to improve the roadway while retaining the characteristics that most exemplify the tradition of the Lincoln Highway.

7. How to proceed if adverse impacts cannot be avoid

If minimization or avoidance is not feasible and a historic property must be replaced, follow the Section 106 guidelines (36CFR800.6) of consulting with SHPO, FHWA, DOT and interested parties to resolve the adverse effect through the determination of

appropriate mitigation measures for the specific historic property. Mitigation measures could include documentation of the historic and engineering technologies of the existing structure and the new technologies utilized in the new facility, context sensitive enhancements for the new facility, or measures that heighten public awareness of the Lincoln Highway.

8. Further information

For more detailed discussion of recommendations pertaining to the Lincoln Highway, please refer to the "US Route 30 - Lincoln Highway Corridor Management Plan – lowa" prepared by the Landscape Architecture Department at Iowa State University for FHWA and the Iowa DOT.

Table 1

Unpaved Roads Maintenance

	Dirt road E-MR	Gravel Maintenance G-M	Gravel Rehabilitation G-R
Blade the roadway	Seasonal, Spring/Fall	Shape, drainage, Straight cut edge	Reshape surface & shoulder
Ditch Vegetation	Mow	Mow	Mow
Existing road width	Retain	Retain	Retain
Quarry material		Regional	Regional
Re-gravel	90	Spot or sections	Regional source
Roll compaction	*		Yes

Table 2
Paved Roads Maintenance and 3R

Rural local P-L	Rural Collector P<400 ADT	Rural Collector 400 <p<2000 ADT</p<2000 	Rural Collector P>2000 ADT
Original	Original	Original	Original
PCC	PCC	PCC	PCC
@ existing width	@ existing width	22 ft	24 ft
Earth	4-8 ft stabilized earth	4-8 ft stabilized earth	4-8 ft stabilized earth
	Expanded width allowable	Expanded width allowable	Expanded width allowable
	0 ft	0-10 ft	10 ft or as required by accepted guidelines
	Original PCC @ existing width	Original PCC PCC @ existing width Earth 4-8 ft stabilized earth Expanded width allowable	Original Original Original PCC PCC PCC @ existing

REHABILITATION STRATEGIES

Unpaved Roads Recommendations:

Earthen Roads Maintenance/Rehabilitation

- Blade seasonally (Spring and Fall)
- Mowroadsidevegetationseasonally
- Retain existing width

Gravel Roads Maintenance

∑-5

- Continue the use of materials from regional quarries
- Keep proper shape, drainage, straight cutting edges through
 - seasonal blading and adding gravel
- Maintain by "spot graveling" or re-graveling entire sections

Gravel Roads Rehabilitation

G-R

- Continue the use of materials from regional quarries
- Reshapesurfaceandshoulder
- Roll surface for compaction and improvement of the finished surface, if feasible

Resurfacing/Restoration/Rehabilitation Paved Roads Recommendations:

Rural Local Roads

- Retain original base materials where feasible
 - Pave with Portland Cement Concrete
- Resurface/Restore/Rehabilitate pavements at existing 0

Resurfacing/Restoration/Rehabilitation (cont)

Allow 4-8' stabilized earth shoulders

Rural Collectors (Major and Minor)

P<400

Low Volume Road: ADT Below 400

- **Retainoriginalbase materials where feasible**
 - Pave with Portland Cement Concrete
- Resurface/Restore/Rehabilitate pavements at existing roadway width
 - Allow for 4-8' Stabilized Earth Shoulders
 - Allow for expanded cross section at horizontal curves 0
 - Allow for a clear zone at O'

Rural Collectors (Major and Minor)

400<P<2000

Moderate Volume: ADT 400-2000

Pave with Portland CementConcrete Allow for a 22' Traveled Way

Retainoriginal base materials where feasible

- Allow for 4-8' Stabilized Earth Shoulders
- Allow for expanded width at horizontal curves
 - Allow for clear zone at 0'-IO' where feasible

Sural Collectors (Major and Minor)

P>2000

High Volume: ADT over 2000

Pave with Portland CementConcrete Allow for 24' Traveled Way

Retainoriginal basematerials where feasible

0

- Allow for 4-8' Stabilized Earth Shoulders
- Allow for expanded widthat horizontal curves
- Clear zone at 10', or as required by accepted guidelines

Cedar County Line Diamond intersection Story Marshall Story Boone Cinton 245th St/250th St/220th Ave County Line Cedar County Line County Machanicsville Linn Bloomington Rd, from W Mount Vernon Rd to Squaw Creek park Creek park Lincoln Highway ast of Conly) Marshall Story Cinek Datk Conly) Marshall Story Conly C		D		Ivoan	r c	Kenab
245th St/250th Ave from Grand Mound to Calamus 235th St, from Syracuse Wildlife Area to West County Line East County Line to West of Lowden includes Washington Ave and 155th St Old Lincoln Highway west of Mechanicsville Old Lincoln Highway east of Mechanicsville Bloomington Rd, from W Mount Vernon Rd to Squaw Creek park Lincoln Highway Bridge (only) 1 23th St from intersection with 235th St to State Center Lincoln Highway at Colo (Diamond interchange) Niland's Corner, UP underpass 210th St from West County Line to Ogden 210th St from West County Line to Ogden 210th St	es Include	Exper		Design	Integrity	Strategy
from Grand Mound to Calamus 235 th St, from Syracuse Wildlife Area to West County Line East County Line to West of Lowden includes Washington Ave and 155 th St Old Lincoln Highway west of Mechanicsville Old Lincoln Highway east of Mechanicsville Bloomington Rd, from W Mount Vernon Rd to Squaw Creek park Lincoln Highway Bridge (only) Ill 23th St from intersection with 235 th St to State Center Lincoln Highway at Colo (Diamond interchange) Niland's Corner, UP underpass 210 th St from West County Line to Ogden 210 th St from West County Line to Ogden 210 th St from Star St north to 210 th St E39/N65/E53 from Jefferson to Ralston Lord Ralston		h3	h	h3	ų	G-M
Calamus 235 th St, from Syracuse Wildlife Area to West County Line East County Line to West of Lowden includes Washington Ave and 155 th St Old Lincoln Highway west of Mechanicsville Old Lincoln Highway east of Mechanicsville Bloomington Rd, from W Mount Vernon Rd from W Acek park Lincoln Highway Bridge (only) 11 23th St from intersection with 235 th St to State Center Lincoln Highway at Colo (Diamond interchange) Niland's Corner, UP underpass 210 th St from West County Line to Ogden 210 th St from West County Line to Ogden 210 th St from State St Ave from 222 th St north to 210 th St E39/N65/E53 from Jefferson to Ralston 10 Ralston						
235th St, from Syracuse Wildlife Area to West County Line East County Line to West of Lowden includes Washington Ave and 155th St Old Lincoln Highway west of Mechanicsville Old Lincoln Highway east of Mechanicsville Bloomington Rd, from W A with 235th St from intersection With 235th St from west County Lincoln Highway at Colo (Diamond interchange) Niland's Corner, UP underpass 210th St from West County Line to Ogden 210th St from West County Line to Ogden 210th St from 222th St north to 210th St E39/N65/E53 from Jefferson to Ralston to Ralston						
Wildlife Area to West County Line East County Line to West of Lowden includes Washington Ave and 155th St Old Lincoln highway west of Mechanicsville Bloomington Rd, from W Mechanicsville Bloomington Rd, from W Andunt Vernon Rd to Squaw Creek park Lincoln Highway Bridge (only) 23th St from intersection with 235th St to State Center Lincoln Highway at Colo (Diamond interchange) Niland's Corner, UP underpass 210th St from West County Line to Ogden 210th St from West County Line to Coden 210th St East of Hay 17 to County Line X Ave from 222th St north to 210th St E39NN65/E53 from Jefferson 4 to Ralston	Wheatland	hl	br	h1	h	P<400
East County Line to West of Lowden includes Washington Ave and 155 th St Old Lincoln highway west of Mechanicsville Old Lincoln Highway east of Mechanicsville Bloomington Rd, from W Mount Vernon Rd to Squaw Creek park Lincoln Highway Bridge (only) Ill 23th St from intersection with 235 th St to State Center Lincoln Highway at Colo (Diamond interchange) Niland's Corner, UP underpass 210 th St from West County Line to Ogden 210 th St from West County Line to Ogden 210 th St from Jest County Line to Ogden 210 th St East St or Ave east of Hwy 17 to County Line X Ave from 222 th St north to 210 th St E39/N65/E53 from Jefferson to Ralston						
Lowden includes Washington Ave and 155 th St Old Lincoln highway west of Mechanicsville Old Lincoln Highway east of Mechanicsville Bloomington Rd, from W Mount Vernon Rd to Squaw Creek park Lincoln Highway Bridge (only) Il 23th St from intersection with 235 th St to State Center Lincoln Highway at Colo (Diamond interchange) Niland's Corner, UP underpass 210 th St from West County Line to Ogden 210 th St from West County Line to Ogden 210 th St from Line X Ave from 222 th St north to 210 th St E39/N65/E53 from Jefferson to Ralston		h3		h3	h	G-M
Ave and 125 St Old Lincoln highway west of 3 Mechanicsville Old Lincoln Highway east of 2 Mechanicsville Bloomington Rd, from W Adount Vernon Rd to Squaw Creek park Lincoln Highway Bridge (only) 123th St from intersection with 235 th St to State Center Lincoln Highway at Colo (Diamond interchange) Niland's Corner, UP underpass 210 th St from West County Line to Ogden 210 th St from Vest County Line to County Line X Ave from 222 th St north to 2 210 th St E39/N65/E53 from Jefferson 4 to Ralston						p<400
Mechanics III III III III III III III III III I	Lanc and Lot	27	-4	1.3		7.
Old Lincoln Highway east of Mechanicsville Bloomington Rd, from W Mount Vernon Rd to Squaw Creek park Lincoln Highway Bridge (only) all 23th St from intersection with 235th St to State Center Lincoln Highway at Colo (Diamond interchange) Niland's Corner, UP underpass 210th St from West County Line to Ogden 210th St from West County Line to Ogden 210th St from 222th St north to 210th St E39/N65/E53 from Jefferson 4 to Ralston	Lisbon and Mechanicsville	a a	u	SI	ч	IVI-5
Mechanissville Bloomington Rd, from W Mount Vernon Rd to Squaw Creek park Lincoln Highway Bridge (only) Ill 23th St from intersection with 235th St to State Center Lincoln Highway at Colo (Diamond interchange) Niland's Corner, UP underpass 210th St from West County Line to Ogden 210th St from West County Line to Ogden 210th St from Jest of Hwy 17 to County Line X Ave from 222th St north to 210th St E39/N65/E53 from Jefferson 4 to Ralston		m3		h	m	G-M
Bloomington Rd, from W Mount Vernon Rd to Squaw Creek park Lincoln Highway Bridge (only) 123th St from intersection with 235th St to State Center Lincoln Highway at Colo (Diamond interchange) Niland's Corner, UP underpass 210th St from West County Line to Ogden 210th St from West County Line to Ogden 210th St from Jt to County Line X Ave from 222th St north to 210th St E39/N65/E53 from Jefferson 4 to Ralston 1 Mount Vernon Mest 1 Line to Ogden 2 Line to Ogden 2 Line to Ogden 3 Line to Ogden 4 Line to Ralston 4 Line Ralston						
Mount Vernon Rd to Squaw Creek park Lincoln Highway Bridge (only) 123th St from intersection 8 with 235th St to State Center Lincoln Highway at Colo (Diamond interchange) Niland's Corner, UP underpass 210th St from West County Line to Ogden 210th St from West County Line to Ogden 210th St E30th St & U Ave east of Hwy 17 to County Line X Ave from 222th St north to 210th St E39/N65/E53 from Jefferson to Ralston	Mount Vernon	hl	br/culv	h	h	G-M
Lincoln Highway Bridge (only) (only)	and Lisbon					
Lincoln Highway Bridge (only) 23th St from intersection with 235 th St to State Center Lincoln Highway at Colo (Diamond interchange) Niland's Corner, UP underpass 210 th St from West County Line to Ogden 210 th & 220 th St & U Ave east of Hwy 17 to County Line X Ave from 222 th St north to 210 th St E39/N65/E53 from Jefferson to Ralston		,	1 1 0	,	÷	
(only) 23th St from intersection with 235 th St to State Center Lincoln Highway at Colo (Diamond interchange) Niland's Corner, UP underpass 210 th St from West County Line to Ogden 210 th St from Vest County Line to Ogden 210 th St from 222 th St & U Ave east of Hwy 17 to County Line X Ave from 222 th St north to 210 th St E39/N65/E53 from Jefferson to Ralston 4	Chelsea and	n/a	h-br/café	-	h	
ull 23th St from intersection 8 with 235 th St to State Center Lincoln Highway at Colo (Diamond interchange) Niland's Corner, UP underpass 210 th St from West County Line to Ogden 210 th St 220 th St & U Ave east 9 of Hwy 17 to County Line X Ave from 222 th St north to 2 210 th St E39/N65/E53 from Jefferson 4 to Ralston	Tama				4	
with 235 st . St to State Center Lincoln Highway at Colo (Diamond interchange) Niland's Corner, UP underpass 210 th St from West County Line to Ogden 210 th & 220 th St & U Ave east 9 of Hwy 17 to County Line X Ave from 222 st St north to 210 th St E39/N65/E53 from Jefferson 4 to Ralston	State Center and	hl	culv/br	h	h	G-M
Lincoln Highway at Colo (Diamond interchange) Niland's Corner, UP underpass 210 th St from West County Line to Ogden 210 th & 220 th St & U Ave east 9 of Hwy 17 to County Line X Ave from 222 th St north to 2 210 th St E39/N65/E53 from Jefferson 4 to Ralston	Marshalltown					
(Diamond interchange) Niland's Corner, UP underpass 210 th St from West County Line to Ogden 210 th & 220 th St & U Ave east of Hwy 17 to County Line X Ave from 222 th St north to 210 th St E39/N65/E53 from Jefferson to Ralston	Colo		gas/café/motel	h		
Niland's Corner, UP underpass 210 th St from West County Line to Ogden 210 th & 220 th St & U Ave east of Hwy 17 to County Line X Ave from 222 th St north to 210 th St E39/N65/E53 from Jefferson to Ralston						
underpass 210 th St from West County Line to Ogden 210 th & 220 th St & U Ave east of Hwy 17 to County Line X Ave from 222 th St north to 210 th St E39/N65/E53 from Jefferson to Ralston						
210th St from West County Line to Ogden 210th & 220th St & U Ave east of Hwy 17 to County Line X Ave from 222th St north to 210th St E39/N65/E53 from Jefferson to Ralston						
Line to Ogden 210 th & 220 th St & U Ave east of Hwy 17 to County Line X Ave from 222 th St north to 210 th St E39/N65/E53 from Jefferson to Ralston	Ogden and	hl	br	h	h	G-M
210"& 220" St & U Ave east of Hwy 17 to County Line X Ave from 222" St north to 210th St E39/N65/E53 from Jefferson to Ralston	Beaver					
X Ave from 222nd St north to 210th St E39/N65/E53 from Jefferson to Ralston		hl		h	ш	G-M
A Ave from 222 St north to 210 th St E39/N65/E53 from Jefferson to Ralston		0 1 1		-	-	007
E39/N65/E53 from Jefferson to Ralston		h1/h2		ч	ਧ	p-400
to Kaiston		h2		h	ų	G-M
	100					

R	Rt County	Route Description	Gravel	Paved	Cities to include	Driving	Structures	Road	ST	Rehab
#	g.	Ü	Miles	Miles		Exper		Design	Integrity	Strategy
9	Carroll	200th St from Carroll to	11	-	Glidden	P7	br/c	h	ų	G-M
		Westside								
5	Crawford	Q Ave west of Arion	2			ml		ų	w	G-M
S	Crawford	Lincoln Way from	5	1	Denison and Arion	m]		h	m	G-M
		Denison to Arion								
4	Crawford/Harr		3			m1		ų	ш	G-M
	ison	to US 30								
æ	Harrison	L66 and	8	2		h2		h	Ч	G-M
		Spokane/Toledo Ave								
3	Harrison	Stair Steps	5			H2		ų	ų	G-M
4	Harrison	Woodbine			Woodbine	hl		h	q	
5	Harrison	Lima Trail	1		Dunlap, Woodbine,	m2		ų	w	G-M
					and Logan					
3	Harrison	Niagra Trail	3			m2		h	q	G-M
7	Pottawattamie	Honey Creek Lane	1			m3		h	ų	G-M
		Total Miles Estimated	85	28						

Lincoln Highway- Historic Segments

Ranking h=high, m=med, 1=low

Numbers with a letter is a ranking within the ranking, 1 being the highest

#1 East of Grand Mound, Clinton County



East of Grand Mound, looking north



#2 Calamus



Calamus looking north



#3 Abandoned Section north of Lowden



#4 East of Mechanicsville



East of Mechanicsville looking SW from Highway 30



#5 West of Mechanicsville



West of Mechanicsville, looking north



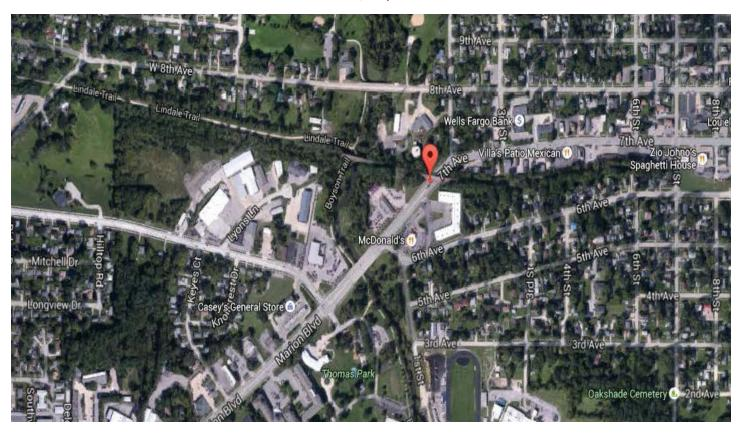
#6 Mount Vernon



Northwest side of Mount Vernon, looking south



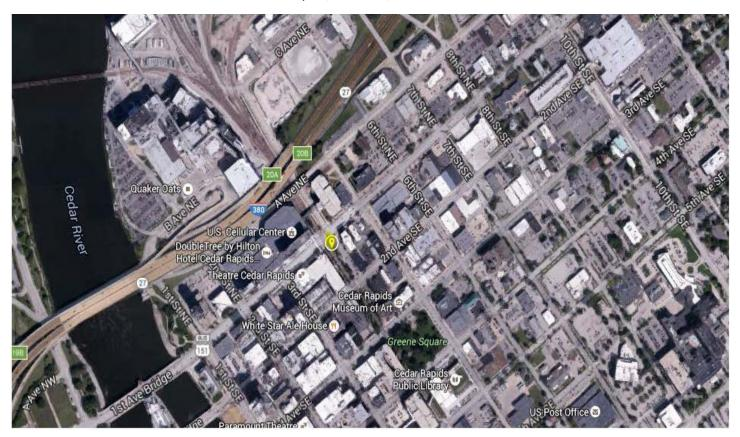
#7 Marion, loop section



Marion, looking south



#8 Cedar Rapids, 1st St SE, east of Cedar River



Cedar Rapids looking west



Cedar Rapids, 1st St SW, west of Cedar Rapids



#9 Cedar Rapids, looking southwesterly



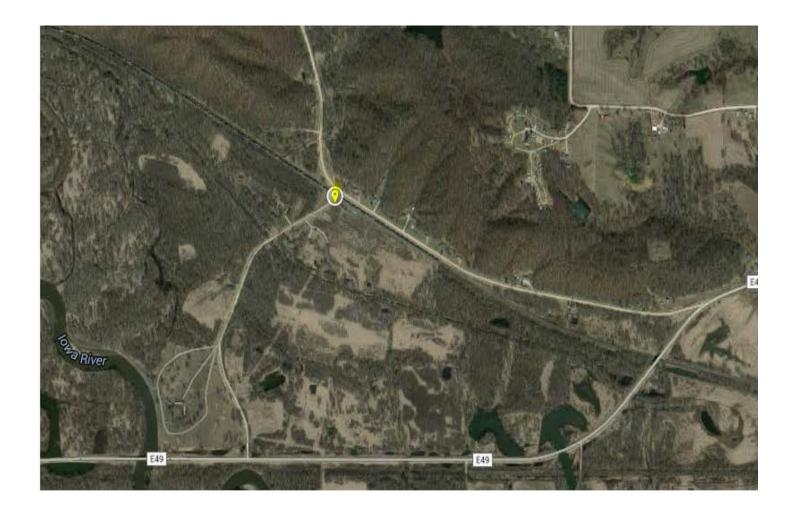
#10 West of Tama



West of Tama, looking southwesterly



#11 Meskwaki Settlement, Battleground Rd loop



#12 Montour



Montour looking south



#13 LeGrand Loop



Montour looking north



#14 West of LeGrand



West of LeGrand, looking west



#15 East of Marshalltown



East of Marshalltown, looking northwest



#16 In Marshalltown



Marshalltown looking north



Marshalltown looking south



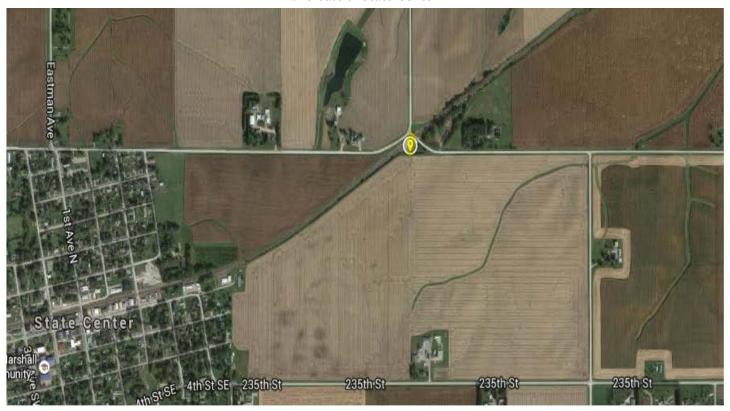
#17 West of Marshalltown



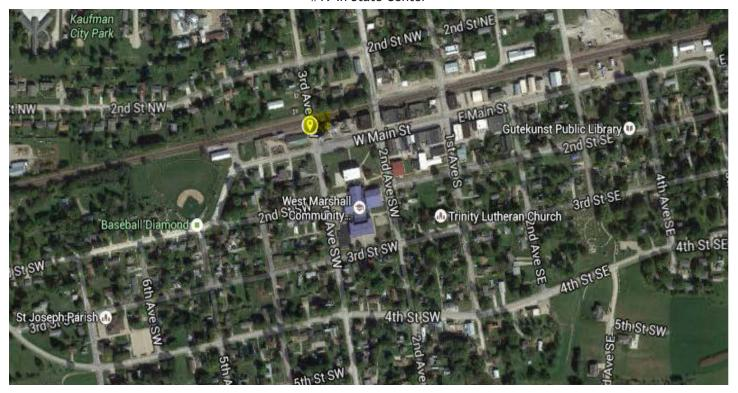
West of Marshalltown, looking east



#18 east of State Center



#19 In State Center



State Center, looking north



#20 and #21 between Colo and Nevada



Under one, looking north



Overpass, looking east



#22 Boone, U Ave and 210th



Boone, looking south



#23 Boone, 205th and Mamie



Boone, looking north/west



Boone, looking east



#23 Beaver, C Ave



Beaver looking north



#25 Beaver, west side of town



Beaver, looking north



#26 Scranton aerial



Scranton looking south



#27 West of Ralston aerial



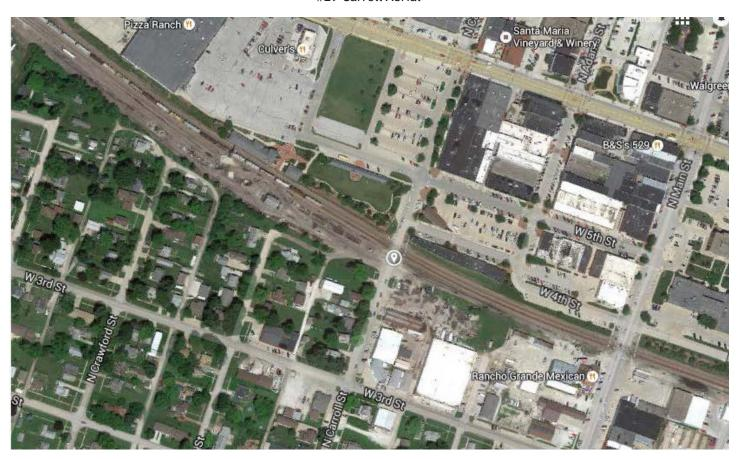
#28 Glidden aerial



Glidden, South Idaho St., looking south



#29 Carroll Aerial



Carroll, north Carroll Street looking north



#30 West of Westside



West of Westside, looking west




#31 Denison aerial



West of Denison, looking south



#32 Dow City aerial



Dow City, east set of tracks (UP), looking south



Dow City, 2nd set of tracks (Chicago Northwestern) looking south



#33 North of Woodbine aerial



North of Woodbine, looking south



#34 south side of Woodbine aerial



South side of Woodbine 1st set of tracks (CN), looking south



#35 south side of Woodbine, set of tracks #2 aerial



South side of Woodbine, track #2 (UP) looking north




#36 Logan 1st set (east set) of tracks aerial. Overpass goes over 2 sets of railroad tracks and the Boyer River.



Logan 1st set of tracks (east set) (UP) looking east



Logan, second set of tracks (west set) aerial



Logan looking south



Logan, 2nd set of tracks aerial - same bridge



Logan 2nd set of tracks (CN) to the west, looking east



#38 Missouri Valley, south side aerial



Missouri Valley south side, looking south



#39 Missouri Valley, Byway loop to Nebraska aerial



Missouri Valley Byway loop looking south



#40 South of Missouri Valley aerial



South of Missouri Valley, looking south. Underpass limits height of bus tours



#41,42 West Broadway, Council Bluffs aerial



#41/42 Council Bluffs over the UP and the CN tracks, looking west



Appendix M: Resident Questionnaire



Lincoln Highway Heritage Byway Resident Questionnaire

The questionnaire below is aimed at understanding how aware you are of the Byway and what effects the presence of the Lincoln Highway Heritage Byway has had on you and/or your community.

The questionnaire will take you 10 minutes or less to complete. This is a **TWO** page survey. Please turn over for page 2.

Part 1- About You						
1. How many years have you lived in the area? Years (if less than 1, put 0)						
2. How many months of the year do you live in the area? Months						
3. How many years have you lived in lowa?Years						
4. How many miles are you from your primary residence? Miles (If doing on-line at home, put 0)						
5. Please characterize your travel party. (if traveling today, please choose one)						
Myself/AloneCoupleFamilyFriendsTour Group Other						
6. How many people in your travel party?						
7. What is your home zip code?						
8. Are you: Male Prefer not to answer						
9. In what year were you born? 10. What is your annual household income? (Estimate in U.S. Dollars)						
Less than \$25,000 \$25,000-49,999 \$50,000-74,999 \$75,000-99,999 \$100,000+ PART 2-Area Byway 11. How aware are you of the presence of the Lincoln Highway Heritage Byway in this region?						
Very much awareSomewhat awareWas aware, but had forgotten						
Learned during the trip Not aware of this byway Not aware of byways in general (Skip to Question 13) (Skip to Question 13)						
(Skip to Question 13) (Skip to Question 13)						
12. If you are aware of the Byway, how did you find out about it? Check all that apply.						
lowa Department of Transportation website (www.iowabyways.org) Word of Mouth						
sign State of Iowa Tourism website (http://www.traveliowa.com) Other, please						
describe Printed material, please list						
riinteu material, piease iist						

Appendix M: Resident Questionnaire

	of visits in		3/							
Number o	of visits in	the past	five year	s						
PART 3-Area Tou	rism									
4.4						•	4.1 53			
14. Are you empl						'es	No			
15. How importa		tnink tol	urism is t	o the loc						
Not at all impor						ely impor	tant			
1	2	SI 107601 1080	3	4	Ę	•				
16. Do you think	Byways c	<u>ontribut</u>	e to local	area to						
Not at all					To a gre	at extent	Do not l	know		
1	2		3	4		5				
	26									
17. Please indicat	te 1 st , how	<i>i</i> importa	nt each	of the ar	eas are to	you then	, 2nd, how	much yoı	<u>ı think the</u>	<u>byway</u>
tourism impacts	these area	<u>as.</u>								
	(A) (A)	10 NOV-1	100 - 100	_				1000		100000000000000000000000000000000000000
17	A. How im	portant is	this to ye	ou?	1 = 1		w much doe	Account to the second	1000	
	Not at				Ex-	Greatly	Decreases	Unsure	Increases	Greatly
	all				tremely	de- creases				Increases
A variety of amenities	1	2	3	4	5	1	2	3	4	5
A diverse	1	2	3	4	5	1	2	3	4	5
economy Proper zoning	1	2	3	4	5	1	2	3	4	5
Traffic Control	1	2	3	4	5	1	2	3	4	5
My property value	1	2	3	4	5	1	2	3	4	5
A sense of area unity	1	2	3	4	5	1	2	3	4	5
Good jobs for residents	1	2	3	4	5	1	2	3	4	5
Feeling safe	1	2	3	4	5	1	2	3	4	5
Quality recreation opportunities	1	2	3	4	5	1	2	3	4	5
Good public transportation	1	2	3	4	5	1	2	3	4	5
Plenty of fairs, festivals &museums	1	2	3	4	5	1	2	3	4	5
Community beauty	1	2	3	4	5	1	2	3	4	5
Natural area preservation	1	2	3	4	5	1	2	3	4	5
Preservation of cultural/historical sites	1	2	3	4	5	1,	2	3	4	5
	omments o	or sugges	tions of	what yo	u would li	ke to see	along the Li	ncoln Hig	ghway Heri	tage

The Questionnaire is now complete. Thank you for your time.

Contact <u>iqammon@prrcd.orq</u> with questions about this survey or for more information about the Lincoln Highway Heritage Byway.

Appendix N: Visitor Questionnaire



Lincoln Highway Heritage Byway Visitor Questionnaire

The questionnaire below is aimed at understanding why you chose to visit our area, what you have done during your visit and what effects the presence of the Lincoln Highway Heritage Byway has had on your travel.

The questionnaire will take you 10 minutes or less to complete. This is a **TWO** page survey. Please turn over for page 2.

Part 1- About You

Where do you live? (check only one) The local region is considered to be inside 20 miles of this location.
Local regionElsewhere in lowa Out of state, within 200 milesMore than 200 miles away
What is your home ZIP/Postal Code?
What year were you born?
Please characterize your travel party
Myself/AloneCoupleFamilyFriendsTour Group Other
PART 2- About Your Visit
5. How did you arrive? Skip if resident of region.
Airplane: Which Airport? Which Airline?
Car/Van/TruckRV/CamperBicycleMotorcycleBus/TrainHiking/On Foot
6. What is the month and year of your visit?
7. How long is your visit to this region?
DaytripOvernight StayWeekend VisitWeek-long VisitMore Than 1 Week
If staying more than one night, how many nights are you staying in the region?

Appendix N: Visitor Questionnaire

8. If you stayed overnight, where did yo	ou stay? Skip if resident of r	egion or a daytripper.
With Friends/Relatives	Hotel/Motel/Inn	National/State/County Park
Campground		
Private Campground /RV Park	B&B	Own Vacation Home
Rented House/Cottage	Other, please descr	ibe
9. How frequently have you visited a co	mmunity along the Lincol	n Highway that lies outside of your region?
Skip if resident of region.		
Number of visits in the past year		
Number of visits in the past five years		
PART 3- VISITING THE BYWAY		
10. How aware are you of the presence	of the Lincoln Highway He	eritage Byway in this region?
Very much aware	Somewhat aware	Was aware, but had forgotten
Learned during the trip	Not aware	
11. If you were aware of the Byway, ho	w did you find out about it	t? Check all that apply.
lowa Department of Transportation	AND	The state of the s
Prairie Rivers of lowa website (http		highway-heritage-byway/)
Lincoln Highway Heritage Byway Fa		
Lincoln Highway Heritage Byway w	A STATE OF THE PROPERTY OF THE	/way.org)
State of lowa Tourism website (htt	p://www.traveliowa.com)	
Other website, please list		
Printed material, please list Word of Mouth		·
Saw on a map Lincoln Highway Association memb	or.	
Saw a highway/wayfinding sign	JCI	
Other, please describe		
	ce of the Lincoln Highway	Heritage Byway have on your visit? Check al
that apply.	ce of the Emedia inghway	Herrage byway have on your visit. Cheek an
Visited the region specifically becau	use of the Byway	
Traveled through the region on the		ifically because of the Byway
Stayed longer in the region in order		
Intend to visit again in order to exp	- 100 A AND AND AND AND AND AND AND AND AND A	
No effects on my travel plans	responsible the file of the	

Appendix N: Visitor Questionnaire

PART 4- SPENDING IN THE REGION

	the following items during your visit to the Byway area? Dining/Drinking out					
e.g. performance tickets, admission fees)						
Food Stores	Gas Stations					
Hotels/Lodging	Other Transportation					
	(e.g. rental cars, excursion tours, transit fares, car repairs)					
Recreation Use Fees	Retail Purchases					
Service Purchases						
(e.g., spa treatments, outfitting, guides)						
14. What is your annual household income? (Estimo	rte in U.S. Dollars)					
Less than \$25,000 \$25,000-49,999 \$100,000+	\$50,000-74,999\$75,000-99,999					
Any additional comments or suggestions of what yo Byway?	ou would like to see along the Lincoln Highway Heritage					

The Questionnaire is now complete. Thank you for your time.

Contact <u>jgammon@prrcd.org</u> with questions about this survey or for more information about the Lincoln Highway Heritage Byway.

Appendix O: Social Media/Technology Policy

To ensure that all employees protect themselves and the RC&D from improper use of social media and technology, a policy has been written and adopted by the Prairie Rivers of Iowa board.

Social Media Policy

Introduction

One of the strategic goals of the Lincoln Highway Heritage Byway is to use technology, including websites, social media, smartphone apps, and other methods to promote and preserve the byway and to contribute to economic development efforts in byway communities.

This policy will aid byway employees and volunteers in using these technologies most effectively and professionally. Remember that electronic communications reflect the Lincoln Highway Heritage Byway and Prairie Rivers of Iowa as much as in-person or written communications. Therefore, hold to the same standards of clarity, courtesy, and confidentiality with electronic communications as you would with any other form of communication.

Social Media Policies

Respect confidentiality and copyrights. When posting on social media sites, do not share confidential information or information that is proprietary. If you are posting another person's work, be sure that you are citing this work appropriately and that you have permission to post. For example, the Lincoln Highway Heritage Byway has many photographs taken by professional photographers; do not post these without attribution and a copyright statement, and if you do not have permission to use them on social media.

Respect other users. The Lincoln Highway Heritage Byway reflects Prairie Rivers of Iowa and, through the Iowa Byways Sustainability Project, the State of Iowa. Therefore, all your interactions with others online should reflect courtesy and professionalism. Users may have questions and comments about the byway or your posts, so respond to these appropriately.

Respect the byway organization. Since your social media behaviors reflect on the byway organization, be sure that your online "persona" reflects your work professionally. Do not post disparaging remarks about the byway organization or byway programs, communities, stakeholders, or others. If you are posting from your personal accounts, be sure to identify your relationship with the byway.

Additionally, if you are posting from your personal accounts, be sure that the image presented is consistent with the image of the organization. Images, text, or videos containing illegal, inappropriate, or questionable activities should not be connected to professional byway

Appendix O: Social Media/Technology Policy

materials. When in doubt, use a professional account for all social media activities related to the byway.

Be accurate. To the best of your ability, ensure that the information you post is correct, free from spelling and grammar errors, and appropriate to your audience. Consider how your posting might be perceived by others.

Prairie Rivers of Iowa

Computer, Email, Network and Internet/Intranet Acceptable Use Policy

I. Introduction

Prairie Rivers of Iowa provides its employees, volunteers, interns, and guests with an email system, a network, an Internet connection, and access to third-party electronic services. This policy covers use of these systems and any electronic communications, including emails, web/bulletin board postings, instant messages, chat rooms, or other messages transmitted using Prairie Rivers of Iowa's resources, either inside or outside of the office.

II. Access to Resources

Prairie Rivers of Iowa's email system, network, and Internet connection are provided to be used for official business. While a reasonable amount of personal usage is allowed, business purposes must always take precedence and employees may not undertake activities that negatively affect job performance or email, network or Internet/Intranet connection capability (including, but not limited to, excessive personal web browsing or uploading or downloading files of a size that affects the speed or quality of network and Internet/Intranet access for others). No use, whether business or personal, may include any activities prohibited by this document.

III. Ownership and Privacy

Prairie Rivers of Iowa owns and reserves the right to access and disclose the contents of any information stored on or transmitted by its computers, laptops, email system, network, Internet connection.

Employees, interns, volunteers, and other users should have no expectation of privacy regarding any files, communications, or other materials created, stored, sent, or received using Prairie Rivers of Iowa equipment or systems.

IV. Passwords and Confidentiality

All Prairie Rivers of Iowa employees with access to electronic resources such as email, network access, Internet access, or other third-party resources will be given a username and password for access to these systems. Employees are not authorized to share their password with others outside the organization.

Appendix O: Social Media/Technology Policy

The security and confidentiality of Prairie Rivers of Iowa's files, emails, and other materials depend on the secrecy of passwords.

V. Email and Communications Etiquette

When emailing, use care to ensure that the correct email address is used for the intended recipient. This is especially important when emailing confidential or sensitive information. Good email and communications etiquette ("netiquette") should be used at all times. In addition to avoiding actions listed in Section VII, users should utilize standard writing styles, avoiding messages in all capital letters or all lowercase letters, and remember that all communications reflect on Prairie Rivers of Iowa.

VI. Software Licensing

Prairie Rivers of Iowa is committed to using legal and licensed copies of software on all agency computers. Since Prairie Rivers of Iowa possesses a limited number of licenses, software programs owned by Prairie Rivers of Iowa may not be copied onto other computers, inside or outside the office, without authorization.

Having a license to use a software program is not the same as "owning" that software. Therefore, employees may not install software programs from home on Prairie Rivers of Iowa computers unless the license expressly permits such installation. Generally, one license permits a user to install a software program on just a single computer.

Protection Against Online Risks

Prairie Rivers of Iowa provides anti-virus and/or other security software on all computers to reduce the risk of infection by viruses, spy-ware, and ad-ware. All files downloaded from the Internet must be scanned by the anti-virus software prior to use on Prairie Rivers of Iowa computers. In addition, all disks, CDs, or USB flash drives brought from home or received from another source must be scanned by the anti-virus software before accessing any files.

While the Internet is an unprecedented resource for detailed and up-to-date information on a wide variety of topics, not all information is reliable or trustworthy. Use caution when accepting facts presented online and always verify important information from a trustworthy, independent source.

VII. Prohibitions

Employees may not use Prairie Rivers of Iowa's email system, network, and Internet/Intranet connection for any of the following activities:

A. Accessing personal and/or confidential information about Prairie Rivers of Iowa staff, clients, partners, or donors without a legitimate business purpose; transmitting personal and/or confidential information about staff, clients,

Appendix O: Social Media/Technology Policy

- partners, or donors without a legitimate purpose and authorization.
- B. Attempting to evade Prairie Rivers of Iowa security measures such as passwords, file permissions, or firewalls; attempting to access files, information, or communications restricted to or intended for others.
- C. Downloading or installing unlicensed software or software for which license safeguards have been overridden.
- D. Operating a personal business or selling personal goods or services.
- E. Using or transmitting inappropriate, offensive, or demeaning language or harassment, in the form of actions, words, jokes, or comments based on an individual's gender, race, ethnicity, age, religion, or other legally protected characteristic, including, but not limited to unwanted, deliberate, or repeated unsolicited comments, slurs, references, gestures, graphic materials, physical contact, solicitation of favors, or advances.
- F. Sending or seeking sexually explicit images or messages.
- G. Visiting online sites or transmitting information featuring pornography, terrorism, espionage, theft, or illegal drugs.
- H. Gambling or participating in any activities which violate federal, state, or local laws.
- Participating in any activities which violate Prairie Rivers of Iowa's policies, professional ethics, or which damage Prairie Rivers of Iowa's reputation or taxexempt status.

VIII. Personal Responsibility

If you have any questions about the above policies, please address them to the Executive Director.

Chapter 1

Federal Highway Administration. U.S. Department of Transportation, n.d. Web.

"Corridor Management Plan." *National Scenic Byway Corridor Management Plan*. The Journey Through Hallowed Ground, 2016. Web.

Eaton, Carroll. Jens Jensen outdoors with students of Frank Lloyd Wright, Taliesin West, 1935. Bentley Historical Library, University of Michigan Library Digital Collections, Ann Arbor. https://quod.lib.umich.edu/. Web. 06 Oct. 2016.

"Freedom Harriet Tubman Underground Railroad Byway." *Prepared By Tran Systems*. Deleware Byways, May 2012. Web.

"Henry B. Joy Commemorative Tour." 2015 Lincoln Highway Henry B. Joy Tour. Lincoln Highway, 2015. Web.

"Nominations - Corridor Management Plan." *Corridor Management Plan*. National Scenic Byway Program - U.S. DOT, 03 Sept. 2013. Web.

"The Loess Hills Scenic Byway Corridor Management Plan." *Iowa DOT*. Iowa Department of Transportation, Dec. 2008. Web.

Thomas MacDonald. N.d. Federal Highway Administration Administrators, Washington D.C. Thomas Harris MacDonald. Web. 06 Oct. 2016.

Chapter 2

"Bentley Historical Library." *University of Michigan*. The Regents of the University of Michigan, n.d. Web.

"Corridor Management Plan Meetings ." Lincoln Highway Heritage Byway. Prairie Rivers of Iowa, n.d. Web.

Department of Landscape Architecture at Iowa State University. *US Route 30 - Lincoln Highway Corridor Management Plan - Iowa*. Ames: Iowa State U, 2015. Print. Prepared for: Iowa Department of Transportation.

Herbert Hoover Presidential Library. N.d. Herbert Hoover Presidential Library and Museum, West Branch, IA. Visitor Information. Web. 13 Oct. 2016.

"Historic Archives Digital Collections." *Iowa Department of Transportation*. State of Iowa, n.d. Web.

"Intrinsic Qualities for Byways Designation." Scenic Amer- 472

ica. Earth Share, n.d. Web.

"Iowa Byways Travel Guide." Iowa Department of Transportation. State of Iowa, n.d. Web.

Iowa Lincoln Highway Association. Iowa Lincoln Highway Association, n.d. Web.

"Iowa Smart Planning." *Iowa Smart Planning Principles - RIO Iowa Project*. Rebuild Iowa, Mar. 2011. Web.

Iowa Department of Transportation. *Guide to Iowa Outdoor Advertising Sign Regulations*. Ames, IA: Iowa DOT. Retrieved 2016.

Loess Hills Lodge Interpretive Facility. N.d. Pottawattamie County Conservation, Honey Creek, IA. Hitchcock Nature Center. Web. 12 Oct. 2016

"The Lincoln Highway in Greene County: Highway Politics, Local Initiative, and the Emerging Federal Highway System," by Rebecca Conrad, *The Annals of Iowa* 52 (Fall 1993), 351-384.

Chapter 3

Anderson, Adrian D. & Tiffany, Joseph A. (Feb 1972). Rummelss-Maske: A Clovis Find-Spot in Iowa. *Plains Anthropologist*, Vol.17, No. 55. Pgs. 55-59 [Abstract]. Boston, MA: Maney Publishing. Retrieved from https://www.jstor.org/stable/25667053?seq=1#page_scan_tab_contents

Benn, David W & Thompson, Dean M. (1977). The Young Site, Linn County, Iowa, and Comments on Woodland Ceramics. *Journal of the Iowa Archaeological Society* 24:1-61.

Hokanson, Drake (1998). The Lincoln Highway: Main Street across America. Iowa City, IA: University Press.

Illustration of Great Oasis Home . N.d. Office of the State Archaeologist, University of Iowa, Iowa City. Great Oasis. Web. 21 Oct. 2016.

Illustration of Woodland Pottery. N.d. Iowa Pathways, Iowa Public Television, Johnston, IA. Woodland Rocker-Stamped Pottery. Web. 21 Oct. 2016.

"lowa's Designated Scenic Byways." *Iowa Byways*. Iowa Department of Transportation, n.d. Web.

Nevada Journal. (Thursday June 16, 2016). *Iowa mowing laws designed to protect roadside habitats*. Ames, IA, Stephens Media, LLC.

"Public Involvement." *Project-Related Public Meetings*. lowa Department of Transportation, n.d. Web.

Rummells-Maske site. N.d. Office of the State Archaeologist, University of Iowa, Iowa Cit. The Rummells-Maske Paleoindian Site. Web. 07 Nov. 2016.

Tourist oriented directional sign (TODS). N.d. lowa Department of Transportation, Ames, IA. Tourist Oriented Directional Signs (TODS). Web. 21 Nov. 2016.

The Office of the State Archaeologist. The Office of the State Archaeologist Educational Series 2: Archaic Period. Retrieved 2016 from https://archaeology.uiowa.edu/printable-archaeology-resources-educators

Whitaker, William E. & Alex, Lynn M. & De La Garza, Mary C. (2015). *The Archaeological Guide to Iowa*. Iowa City, IA. University Press

Wolf, Robert Charles (1983, 2006). Fossils of Iowa: Field Guide to Paleozoic Deposits. Lincoln, NE. iUniverse, Inc.

<u>Clinton</u>

Blue Heron Eco Cruises. N.d. Mycountyparks.com. Blue Heron Eco Cruises. Web. 27 Oct. 2016.

"Clinton County Conservation Board ." Clinton County, Iowa. Clinton County, Iowa, n.d.

Clinton County Historical Society. *Images of America - Clinton Iowa*. Chicago: Arcadia, 2003. *Google Books*. Clinton County Historical Society. Web. ISBN 0-7385-2349-6.

Clinton LumberKings. N.d. Clinton LumberKings Baseball, Clinton, IA. *Photo Galleries*. Web. 28 Oct. 2016.

Curtis Mansion. N.d. George M. Curtis Mansion, Clinton, IA. Curtis Mansion Homepage. Web. 28 Oct. 2016.

"Discover Clinton!" Clinton, Iowa Convention & Visitors Bureau. Travel Iowa, n.d.

Duke Slater. 1919. Special Collections, University of Iowa Librarires, Iowa City. *University Archives: Resource Guide to Athletics*. Web. 28 Oct. 2016.

Eagle Point Park. N.d. City of Clinton Website. Eagle Point Park: The Legend and The Lodge. Web. 27 Oct. 2016.

Hausbarn. N.d. DeWitt Chamber of Commerce, DeWitt, IA. *Photo Galleries*. Web. 28 Oct. 2016.

Home | Clinton County, Iowa. Clinton County, Iowa, n.d.

"Home." The Sawmill Museum. Weebly, n.d. Web.

Lillian Russell. N.d. Des Moines Register Data Central, Des Moines. Lillian Russell. Web. 28 Oct. 2016.

Lyons-Fulton Bridge. N.d. City of Fulton. Web. 27 Oct. 2016.

Shucking Corn Mural. N.d. DeWitt Chamber of Commerce, DeWitt, IA. Photo Galleries. Web. 28 Oct. 2016.

"Upper Mississippi River." U.S. Fish and Wildlife Service. Department of the Interior, n.d. Web.

Upper Mississippi Wildlife Refuge. N.d. U.S. Fish and Wildlife Service. Upper Mississippi River. Web. 27 Oct. 2016.

Cedar

Cedar County Conservation Board, Iowa, Cedar County Environmental Education. Cedar County, Iowa, n.d.

"Cedar County, Iowa History Includes Herbert Hoover, the 31st US President, Born in West Branch, Iowa in 1874 and The Cedar County Cow War of 1931." *Cedar County, Iowa*. Solutions, Inc., n.d. Web.

Old Cedar Jail. N.d. Travel Iowa, Des Moines. Old Cedar County Jail. Web. 31 Oct. 2016.

"City of Tipton." Tipton, IA. N.p., n.d. Web.

"Events and Programs." Herbert Hoover Presidential Library and Museum. U.S. National Archives and Records Administration, n.d. Web.

Herbert Hoover. N.d. Herbert Hoover Presidential Library and Museum, West Branch, IA. Hoover Information. Web. 31 Oct. 2016.

Meier, Josh. "Garden Chores." Web log post. Hardacre Community Garden. Wordpress, n.d. Web.

"Official Cedar County." Welcome to Cedar County Iowa! Solutions, Inc, n.d. Web. 01 Nov. 2016.

West Branch Main Street. N.d. mainstreetwestbranch. org, West Branch, IA. Homepage. Web. 31 Oct. 2016.

Linn

2008 Cedar Rapids Flood. N.d. Des Moines Register, Des Moines. 14 photos: Remembering the 2008 floods in Wa-

terloo, Cedar Rapids. Web. 01 Nov. 2016.

American Gothic Barn. N.d. Travel Iowa, Des Moines. Mount Vernon. Web. 03 Nov. 2016.

Anderson, Raymond R., Bill J. Bunker, Kim S. Bogensh-cutz, William Green, Jim Hansen, John Pearson, Stephanie A. Tasier-Surine, and Brian J. Witzke, eds. *The Natural History of Palisades-Kepler State Park, Linn County, Iowa*. Publication no. 68. N.p.: Geological Society of Iowa, 6 Nov. 1999. Web.

Ashton Kutcher. N.d. Forbes.com, Jersey City, NJ. Ashton Kutcher. Web. 14 Nov. 2016.

"Bridge on Linn Lincoln Loop to Be Replaced." *Iowa Highway Ends Etc.* N.p., 17 Mar. 2015. Web.

Cedar Rapids Kernels. N.d. Cedar Rapids Kernels Baseball, Cedar Rapids, IA. Photo Galleries. Web. 01 Nov. 2016.

Cedar Rapids Roughriders. N.d. Cedar Rapids Roughriders Hockey Facebook Page, Cedar Rapids, IA. Facebook Photo Albums. Web. 01 Nov. 2016.

Chain-O-Lakes. N.d. mycountyparks.com. Chain Lakes Natural Area. Web. 1 Nov. 2016.

Chalk the Walk. N.d. Visit Mount Vernon and Lisbon Facebook Page, Mount Vernon, IA. Facebook Photo Albums. Web. 14 Nov. 2016.

City of Lisbon, Linn County, Iowa, Planning for Preservation Project. By Lisbon Historic Preservation Commission and State Historical Society of Iowa. Iowa City: Tallgrass Historians L.C., 2007. City of Lisbon, Iowa. 2007. Web.

Don DeFore. N.d. Des Moines Register Data Central, Des Moines. *Don DeFore*. Web. 28 Oct. 2016.

East End Art, Gallery on Main. GoDaddy, n.d. Web.

Elijah Wood. N.d. Des Moines Register Data Central, Des Moines. *Elijah Wood.* Web. 14 Nov. 2016.

"Gettysburg Battlefield Boulder in Lisbon, Iowa." 42N Observations. Blogger, 4 Dec. 2010. Web.

Grant Wood. 1941. American Gothic House Center, Eldon, IA. About Grant Wood (The Artist). Image courtesy of the Figge Art Museum, Davenport, IA. Web. 14 Nov. 2016.

"Headlines and Latest News." City of Mount Vernon, Iowa. N.p., n.d. Web.

"Heritage Hall - Lisbon, Iowa." Mount Vernon Lisbon Community Development Center. N.p., n.d. Web.

"Historic Estate in Cedar Rapids, Iowa." *Brucemore*. Metro Studios, n.d. Web.

"History of the Linn County Fair." *The Linn County Fair*. N.p., n.d. Web.

"History of the District." Czech Village New Bohemia - Main Street District. Elegant Themes, n.d. Web.

"Home." Iowa Wine Growers Association. N.p., n.d. Web.

"Home." Indian Creek Nature Center. N.p., n.d. Web.

"Liberty Iron Works | Custom Metal Art Studio & Design." Liberty Iron Works. Liberty Iron Works, Inc., n.d. Web.

Linn County Courthouse. N.d. Iowa Judicial Branch. Linn County Courthouse. 14 Nov. 2016.

"Linn County Trails in Iowa." Linn County Trails. N.p., n.d. Web.

Mount Trashmore. 14 May 2014. Cedar Rapids Gazette. Trail plans for Mount Trashmore take shape. Web. 03 Nov. 2016.

"National Czech and Slovak Museum & Library." NCSML. N.p., n.d. Web.

Peter Paul Luce Gallery. N.d. Cornell College, Mount Vernon, IA. Peter Paul Luce Gallery Schedule. Web. 03 Nov. 2016.

Ron Livingston. 18 Oct. 2012. Huffington Post, New York City. Ron Livingston, "The Conjuring" Star, on "Office Space" and How His Sister Fought Back Against Bullying. Web. 14 Nov. 2016.

"The History Center - Linn County Historical Society." *The History Center Linn County Historical Society*. Think Up Themes Ltd., n.d. Web.

"Welcome to Hawkeye Downs." Hawkeye Downs Speedway and Expo Center. Mantra & Wordpress, n.d. Web.

"Welcome to the City of Five Seasons - Cedar Rapids." City of Cedar Rapids. Revize Login, n.d. Web.

"Welcome - Visit Mount Vernon-Lisbon." Mount Vernon - Lisbon Community Development Group. N.p., n.d. Web.

"Who We Are." NextEra Energy Resources, LLC. N.p., n.d.

Web.

<u>Benton</u>

Adeline deWalt Reynolds. N.d. Des Moines Register Data Central, Des Moines. Adeline deWalt Reynolds. Web. 14 Nov. 2016.

Belle Plaine Mural. N.d. Cedar Rapids Gazette. Iowa All Over: Preston's Station in Belle Plaine still a draw for passing drivers. Web. 14 Nov. 2016.

Bing Miller. 12 Oct. 2012. Philly Sports History, Philadelphia, PA. 1929 Chicago Cubs Starters. Web. 14 Nov. 2016.

Chapman. Portrait and Biographical Album of Benton County, Iowa: Containing Portraits and Biographies of All the Governors of Iowa. Tucson, AZ: W.C. Cox, 1974. Web.

"City of Belle Plaine, Iowa." City of Belle Plaine, Iowa. N.p., n.d. Web.

"Here's the Latest!" Youngville Cafe. N.p., n.d. Web.

"Homepage." *Homepage - Benton County Iowa*. N.p., n.d. Web.

Tama

"Arc GIS - Mapping." Arc GIS. N.p., n.d. Web.

"Conservation Board." *Tama County, Iowa Official Web Site*. Web Works, n.d. Web.

"Home." City of Toledo Iowa. Weebly, n.d. Web.

Periwinkle Bed and Breakfast. N.d. Periwinkle Bed and Breakfast website and Facebook page. Periwinkle Bed and Breakfast. Web. 14 Nov. 2016.

"Sac & Fox Tribe of the Mississippi in Iowa." *Meskwaki Nation*. N.p., n.d. Web.

Tama County Museum. N.d. Travel Tama County. Historic. Web. 14 Nov. 2016.

"Tama IA." Cama Vision Maps. N.p., n.d. Web.

"Welcome to Tama County, Iowa's Official Web Site." *Tama County, Iowa*. Thede Web Works, n.d. Web.

"Welcome to the Official Website of Tama, Iowa." City of Tama, Iowa. Gov Office, n.d. Web.

City of Marshalltown. *Marshalltown Historic Architectural Tour*. N.p.: City of Marshalltown, n.d. Visit Marshalltown. Web.

Christenson, Bob. "Bringing Quality Theater to the Heart of Iowa!" *Marshalltown Community Theatre*. N.p., n.d. Web.

"Home." Historical Society of Marshall County. N.p., n.d. Web.

"Homepage." *Iowa Barn Foundation - 18 Years of Working to Preserve Iowa's Barns*. Iowa Barn Foundation, n.d. Web.

Jean Seberg. N.d. Des Moines Register Data Central, Des Moines. Jean Seberg. Web. 14 Nov. 2016.

Marietta Sand Prairie Preserve. N.d. Marshall County website. Marietta Sand Prairie Preserve. Web. 14 Nov. 2016.

Marshalltown Skate Park. N.d. Travel Iowa, Des Moines. Marshalltown Skate Park. Web. 14 Nov. 2016.

Mary Beth Hurt. N.d. Des Moines Register Data Central, Des Moines. Mary Beth Hurt. Web. 14 Nov. 2016.

"State Historical Society of Iowa." *Iowa Department of Cultural Affairs*. State of Iowa, 2016. Web.

The City of Marshalltown. City of Marshalltown, n.d. Web.

<u>Story</u>

Bandshell Park. N.d. Ames Historical Society, Ames, IA. Ames Bandshell Park. Web. 14 Nov. 2016.

"Conservation & Parks." Story County Conservation. Story County, Iowa, n.d. Web.

"Global Headquarters." DuPont USA. DuPont, n.d. Web.

Furman Aquatic Center. N.d. City of Ames, Ames, IA. Furman Aquatic Center. Web. 14 Nov. 2016.

George Washington Carver. N.d. Des Moines Register Data Central, Des Moines. *George Washington Carver*. Web. 15 Nov. 2016.

Hoggatt School. N.d. Ames Historical Society, Ames, IA. Hoggatt School. Web. 14 Nov. 2016.

"Home." City of Ames, IA. Vision Internet, n.d. Web.

<u>Marshall</u>

"Iowa Energy Center." Iowa Energy Center. N.p., n.d. Web.

John Atanasoff. N.d. Des Moines Register Data Central, Des Moines. John Atanasoff. Web. 15 Nov. 2016.

Navarro, Meghan A. "Evolution of Corn." *Indians at the Post Office*. Smithsonian, n.d. Web.

Neva Patterson. N.d. Des Moines Register Data Central, Des Moines. Neva Patterson. Web. 15 Nov. 2016.

Nevada Wind Turbines. 02 June 2016. Environment 360, Yale University, New Haven, CT. In Iowa, A Bipartisan Push to Become Leader in Wind Energy. Web. 14 Nov. 2016.

"Preserving Nevada's History." Nevada Community Historical Society. Google Sites, n.d. Web.

SCORE Athletic Complex. N.d. City of Nevada, Nevada, IA. Nevada Parks and Recreation Department. Web. 28 Oct. 2016.

"The History and Future of Lincolnway Energy." Lincolnway Energy, LLC. MA Media, n.d. Web.

"Virtual Museum - Women's Head." *Iowa Department of Transportation*. State of Iowa, n.d. Web.

"Welcome to an Engaged Community." Story County, IA. N.p., n.d. Web.

"Welcome to the City of Nevada, Iowa!" City of Nevada, Iowa. N.p., n.d. Web.

Boone

Buehner, Kristin. "On the Trails of the Dragoons." *Globe Gazette*. N.p., 26 June 2010. Web.

"Des Moines Area Community College, Iowa - DMACC - An Iowa Community College with Locations in Ankeny, Boone, Carroll, Newton, Des Moines and West Des Moines, Iowa." Des Moines Area Community College, Iowa. N.p., n.d. Web.

"Dragoon Trail - Fort Dodge to Stratford." *Iowa Department of Transportation*. State of Iowa, n.d. Web.

Franzwa, Gregory M., and Jesse G. Petersen. *The Lincoln Highway*. Tucson, AZ: Patrice, 1995. Print.

"Home." Boone County, IA. Vision Internet, n.d. Web.

Homes, Sears. "Starlight, Starbright, First Kit House I See 476

Tonight." Little House Kits | Sears Modern Homes. Sears Modern Homes, 28 Apr. 2012. Web.

"Iowa Department of Natural Resources." *Iowa Department of Natural Resources*. State of Iowa, n.d. Web.

John "Hard Rock Kid" Mislen. N.d. The Ogden Reporter, Ogden, IA. Former Hobo King dies in Ogden - A Sesquicentennial Feature. Web. 15 Nov. 2016.

Media, Loren Karr. "Home." Boone & Scenic Valley Railroad / James H. Andrew Railroad Museum / Iowa Railroad Historical Society / Train Rides and Railway Museum in Boone, Iowa. LKMedia, n.d. Web.

"Sharing Our Passion for Trees, Plants and Nature with All of Iowa." *Iowa Arboretum*. N.p., n.d. Web.

"The Kate Shelley Story." Web log post. *Boone County. IA* GenWeb, n.d. Web.

"Welcome to Seven Oaks Recreation Website!" Seven Oaks Recreation. Graham Web Solutions, n.d. Web.

"Welcome to the Boone County Historical Society!" Boone County Historical Society, Iowa. Boone County Historical Society, n.d. Web.

Greene

Dunbar Slough Wildlife Management Area. 15 June 2015. Daily Times Herald, Carroll, IA. National Wildlife Designation would draw wildlife, hunters, recreationalists to west-central Iowa. Web. 15 Nov. 2016.

Eva Leonard. N.d. Des Moines Register Data Central, Des Moines. *Eva Leonard*. Web. 15 Nov. 2016.

George Gallup. N.d. Des Moines Register Data Central, Des Moines. George Gallup. Web. 15 Nov. 2016.

"Home." *Greene County, Iowa - Official Website*. MunicipalCMS, n.d. Web.

Informatics, Inc. "Explore Iowa - Discover Iowa's County Parks." My County Parks. Informatics, Inc., n.d. Web.

"lowa Mines." Mining Artifacts & History. Homestead, n.d. Web.

"Library History." *Jefferson Public Library*. N.p., n.d. Web.

"Natural Resources Conservation Service." *United States Department of Agriculture*. United States of America,

n.d. Web.

Rooftop Art. N.d. Jefferson Matters Organization. Rooftop Art. Web. 15 Nov. 2016.

Scranton Water Tower. N.d. Greene County Tourism, Chamber and Development. Greene County Attractions and Activities. Web. 15 Nov. 2016.

"Submit Event." *Iowa Living Magazines*. Big Green Umbrella Media, Inc., n.d. Web.

"Visit & Attractions." Greene County Chamber & Development | Jefferson, Iowa. N.p., n.d. Web.

"Your Locally Owned News Source." *Greene County News Online*. N.p., n.d. Web.

Carroll

Adam Haluska. 24 Feb. 2012 Cedar Rapids Gazette. Adam Haluska can relate to Matt Gatens. Web. 16 Nov. 2016.

All Strings Attached Orchestra. N.d. All Strings Attached Facebook Page. *Photo Albums*. Web. 16 Nov. 2016.

"Figure 8 Races." *Carroll County Fair*. Carroll County Fair Association, n.d. Web.

"Home." Carroll Country Club. Weebly, n.d. Web.

"Homepage." Carroll County Fair. Carroll County Fair Association, n.d. Web.

"Iowa Amateur Golf Tournaments." *Amateur Golf.* N.p., n.d. Web.

Ken Henderson. N.d. Baseball Almanac. Ken Henderson Stats. Web. 16 Nov. 2016.

Lincoln Highway Wine. N.d. Santa Maria Winery, Carroll, IA. Red Wines. Web. 15 Nov. 2016.

Oktoberfest. N.d. City of Manning, IA. Annual Community Festivals and Traditional Events. Web. 16 Nov. 2016.

Photolibrarian. Lanesboro, Iowa, Esther's Gas Station, Standard Oil. 2 July 2013. Iowa Gas Stations, Lanesboro, Iowa. Flickr. Flickr, a Yahoo Company. Web.

"Registration Forms - Carroll Rec Center." Carroll Rec Center. Websites to Impress, Inc., n.d. Web.

"Templeton Rye - Enjoy the Good Stuff." *Templeton Rye*. N.p., n.d. Web.

"Welcome to Carroll." City of Carroll, Iowa | Official Website. Websites to Impress, Inc., n.d. Web.

"Welcome to Carroll County." *Carroll County Iowa Government Website Home Page*. Carroll County, Iowa, n.d. Web.

"Welcome to Glidden Online." City of Glidden, Iowa Online. N.p., n.d. Web.

"Welcome to Iowa Legendary Rye." *Iowa Legendary Rye in Carroll, Iowa*. Iowa Legendary Rye, n.d. Web.

Crawford

Clarence Chamberlin. N.d. Des Moines Register Data Central, Des Moines. Clarence Chamberlin. Web. 16 Nov. 2016.

Donna Reed. N.d. Des Moines Register Data Central, Des Moines. *Donna Reed.* Web. 14 Nov. 2016.

Gallagher, Tim. "Cronk's Cafe: A Denison Tradition since 1929." *Sioux City Journal*. BLOX Content Management System, 15 Sept. 2004. Web.

"History of IAGenWeb." *IAGenWeb Project*. The IAGen-Web Project, n.d. Web.

"Lincoln Land in Iowa." *Abraham Lincoln Online - Historic Places*. Abraham Lincoln Online, n.d. Web.

"Natural Resources Areas." Crawford County Conservation Board. N.p., n.d. Web.

"We Live For Live Music." *Bandsintown*. Bandsintown, LLC, n.d. Web.

<u>Harrison</u>

"A Is for Awesome, and Apples Too!!" Woodbine Applefest. N.p., n.d. Web.

Art Farmer. N.d. Des Moines Register Data Central, Des Moines. Art Farmer. Web. 14 Nov. 2016.

Carson Community Rodeo. N.d. Carson Community Rodeo Facebook page. *Photo Albums*. Web. 16 Nov. 2016.

"Dunlap Attractions." *Now Entering Dunlap*. Jim Schaben Designs, n.d. Web.

"Dunlap Public Library." Carnegie Libraries in Iowa Project. The University of Iowa, n.d. Web.

"Harrison County Historical Village & Welcome Center." Harrison County Conservation Board. Harrison County, lowa, n.d. Web.

"History of the Woodbine Carnegie Public Library." Woodbine Carnegie Public Library. Weebly, n.d. Web.

"Home." Sawmill Hollow Family Farm. N.p., n.d. Web.

Hunt, Charles Walter. History of Harrison County, Iowa: Its People, Industries and Institutions, with Biographical Sketches of Representative Citizens and Genealogical Records of Many of the Old Families. Salem, Mass: Higginson Book, 1996. Archive.org. Web.

"Life Size Wax Nativity Scene." Daily Nonpareil. N.p., 4 Dec. 2013. Web.

"Murray Hill Scenic Overlook." *Harrison*. Mycountyparks. com, n.d. Web.

"Welcome!" Logan Public Library. Logan, Iowa, n.d. Web.

"Welcome One and All." Wisecup's Farm Museum. N.p., n.d. Web.

"Welcome to Harrison County, IA." *Harrison County, Iowa*. N.p., 24 Mar. 2016. Web.

"Welcome to Harrison County IAGenWeb." *Harrison County Iowa Genealogy*. IAGenWeb Project and Submitters, n.d. Web.

Pottawattamie

"Explore Railroad History!" Union Pacific Railroad Museum. UPR Museum, n.d. Web.

"Home." Breezy Hills Vineyard. Breezy Hills Vineyard & Winery, n.d. Web.

"Home." *Iowa Western*. Iowa Western Community College, 1970. Web.

Design, NSTW. "Homepage." Loess Hills Vineyard & Winery. Loess Hills Vineyard & Winery, n.d. Web.

"Kanesville Tabernacle." *Historic Sites*. The Church of Jesus Christ of Latter-Day Saints, n.d. Web.

"Lewis and Clark Monument Park in Council Bluffs, Iowa on the Lewis and Clark Trail." Lewis and Clark Monument Park in Council Bluffs, Iowa on the Lewis and Clark Trail. LewisandClarkTrail.com, n.d. Web. "Mt. Crescent - Where Your Outdoor Adventure Begins!" Mt Crescent Ski Area. Mt Crescent Ski Area, n.d. Web.

"Pumpkin Patch & Orchard." Welch's Pumpkin Patch. WIX.com, n.d. Web.

"Start a Business in Council Bluffs IA." Council Bluffs Business. City of Council Bluffs, Iowa, n.d. Web.

"The Farm." Honey Creek Creamery - Artisan Goat Cheese. Honey Creek Creamery, n.d. Web.

"Ultimate Passport to the Loess Hills." *Living Loess*. Loess Hills Alliance, n.d. Web.

"Visit Iowa Farms." *Iowa State University Extension and Outreach - Agriculture and Natural Resources*. ISU Extension and Outreach, n.d. Web.

"Watta Way to See Pottawattamie County." Watta Way. Pottawattamie County, n.d. Web.

"Welcome to Prairie Crossing Vineyard & Winery." Prairie Crossing Vineyard & Winery. N.p., n.d. Web.

Chapter 4

"2015 ECONOMIC IMPACT." *Travel Iowa*. U.S. Travel Association, n.d. Web.

"Heritage Tourism • Introduction." MSU Museum - A Smithsonian Institution Affiliate. Michigan State University, n.d. Web.

lowa. Department of Transportation. *Iowa Transportation Improvement Program*. Des Moines: Iowa Dept. of Transportation, n.d. 1-132. Web.

"Iowa Safety Laws - Cell Phone, Seat Belt, & Car Seat." DMV.org. N.p., n.d. Web.

"Query Interactive Mapping." *Natural Areas Inventory*. lowa Department of Natural Resources, n.d. Web.

"Tools for Visitor Management." UNEP. UNEP, n.d. Web.

"Top 200 Safety Improvement Candidate Locations (SICL) - Intersections." *Crash Analysis Resources*. Iowa Department of Transportation, n.d. Web.

"Visitor Management." Parks & Benefits. Parks & Benefits, n.d. Web.

Chapter 5

American Planning Association. (2006). Complete Streets. *Planning Advisory Service*, QuickNotes No. 5.

American Planning Association. (2016). Complete Streets. *Planning.org*. Retrieved from

Anderson, A. (2014). Muscatine Complete Streets Policy Named One of Ten Best in Country for 2013. *Blue Zones Project by Healthways*.

Butz, D. (2016). Moville Street Improvements Encourage Kids to Walk to School. *The Des Moines Register*.

City of Dubuque. (2016). Complete Streets Project. City-ofdubuque.org. Retrieved from

Environmental Protection Agency. (2013). National Award for Smart Growth Achievement 2013: Corridor or Neighborhood Revitalization. *Office of Sustainable Communities*.

Flynn, Nancy (2001). *The ePolicy Handbook*. New York: American Management Association.

Healthiest State Initiative. (2016). Programs: Biking. *Iowahealthieststate.com*.

IBI Group. (2015). Lincoln Highway Streetscape Plan Phase 2. *East Lampeter Township*.

Iowa Bicycle Coalition. (2014). Complete Streets Strategies. *Pipta.org*.

Iowa Department of Public Health. (2014.) Complete Streets. *Idph.state.ia.us*.

lowa Department of Transportation. (2016). Safe Routes to School. *Iowadot.gov*.

lowa Economic Development Authority (2016). Tourism Office. *iowaeconomicdevelopment.com*.

Iowa State University Extension and Outreach. (2016). Complete Streets Policy Study. *Iowa Department of Public Health*.

Karras, John. "12 Strategies That Will Transform Your City's Downtown." Web log post. *UrbanScale - Ideas for Vibrant Cities*. Wordpress, 05 Feb. 2014. Web.

Liegois, J. (2014). Muscatine's Street Smarts Pays Off. *Muscatine Journal*.

Mason, M. (2016). City Discusses Complete Streets + Green Streets. *Voice of Muscatine*.

McCann, B. and LaPlante, J. (2008). Complete Streets: We Can Get There From Here. *ITE Journal* 78(5), p. 24-28.

