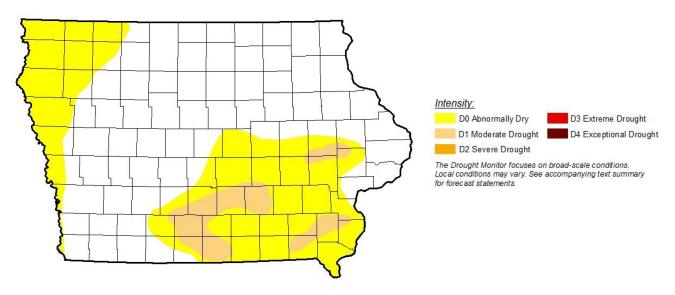
WATER SUMMARY UPDATE

Published Date December 11, 2017 | Issue 81

A snapshot of water resource trends from November 2017

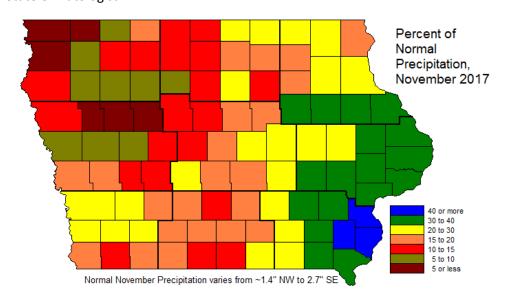
Drought Monitor - Conditions as of December 5, 7 a.m.

National Drought Mitigation Center and partners



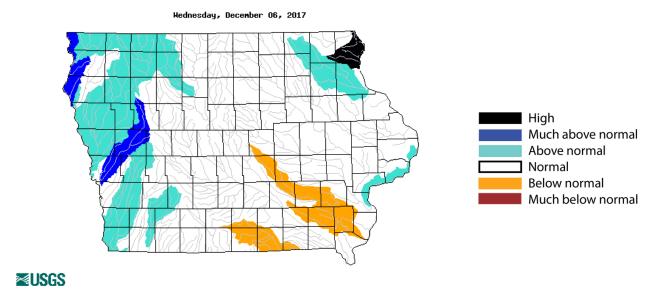
Precipitation - Percent of normal precipitation for November 2017.

State Climatologist



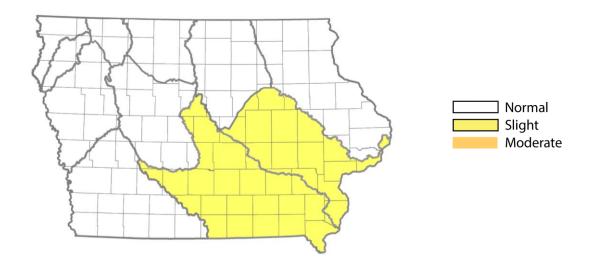
Stream Flow - Seven-day average stream flow ending December 6, 2017.

US Geological Survey



Shallow Groundwater - Conditions for November 2017

Iowa DNR and IIHR-Hydroscience and Engineering



Recent Developments and Changes

SUMMARY

The Month of November was very dry in Iowa, leading to the National Drought Monitor showing abnormally dry conditions in Northwest Iowa for the first time since September. The state received only 0.43 inches of precipitation for the month, much below the normal of 2.05 inches. November precipitation leaves the state about 1.25 inches below normal for the year. Streamflow levels are running at close to normal across much of Iowa, while groundwater conditions remain good in most locations, with the exception of southeastern Iowa, where levels are rated in a slight drought conditions.

DROUGHT MONITOR

Over the last month conditions across the state have been relatively stable across the southeast part of lowa, but the northwest corner of the state has now been classified as D0 (Abnormally Dry). The area in northwest lowa covers large portions of 11 counties. In southeast lowa conditions remain generally unchanged over the last month, with about one third of the southeastern area of lowa rated as abnormally dry, with almost seven percent of the state rated as D1 (Moderate Drought). There remains a large area of significant dryness and drought in Montana and the Dakotas, and a large area of drought intensifying over much of Missouri and all of Arkansas, as well as major portions of Oklahoma, Texas, Louisiana, and Mississippi.

CURRENT STREAM FLOW

Since the last water summary update, streamflow conditions in much of the state have decreased to the normal condition. A portion of the Skunk and Chariton River basins moved to the below normal conditions. Streamflow conditions are above normal for several basins in the across the western portion of the state. The Yellow River basin has moved into the high range.

NOVEMBER PRECIPITATION

The dry weather that prevailed across lowa in mid-October persisted statewide through all of November. During a normal November Iowa receives 2.05 inches of precipitation – but November 2017 saw just 0.43 inches on average across the state. Precipitation totals varied from only a trace (less than 0.01 inch) at Washta in Cherokee County and at Holstein in Ida County to 1.51 inches at Lost Nation in Clinton County. This ranks as the 15th lowest November total among 145 years of records and the lowest calendar month total for any month since November 2007. Meanwhile an unseasonably cold first one-half of November was nearly cancelled out by a very mild second one-half of the month. Temperatures for the month as a whole averaged 36.2° or 0.4° below normal with readings across eastern lowa averaging a degree or two below normal while the west and northwest was a similar amount above normal. The last USDA Crops and Weather report of the season on November 26 indicated that sub soil moisture levels were 72% short to very short across south central lowa with 61% of southeast Iowa in the same condition. These are the lowest soil moisture levels recorded at this time of year since 2013 and reflect the impact of two consecutive unusually dry growing seasons in these areas of the state. Subsoil moisture levels elsewhere across the state are mostly near, or slightly above, seasonal norms. Contrary to typical seasonal trends during the fall months, areas of drought have expanded and intensified over much of the southern one- half of the U.S., particularly across the southern plains and lower Mississippi Valley.

SHALLOW GROUNDWATER

Dry conditions prevailed across most of lowa during the month of November. Shallow groundwater conditions in south central and southeast lowa remain in a slight drought classification.

ADDITIONAL INFORMATION

For additional information on the information in this Water Summary Update please contact any of the following:

General Information	<u>Tim.Hall@dnr.iowa.gov</u>	515-725-8298
Drought Monitor	. <u>Harry.Hillaker@iowaagriculture.gov</u>	515-281-8981
Precipitation	<u>Harry.Hillaker@iowaagriculture.gov</u>	515-281-8981
Stream FlowD	aniel Christiansen, <u>dechrist@usgs.gov</u>	319-358-3639
Stream Flow	Michael.Anderson@dnr.iowa.gov	515-725-0336