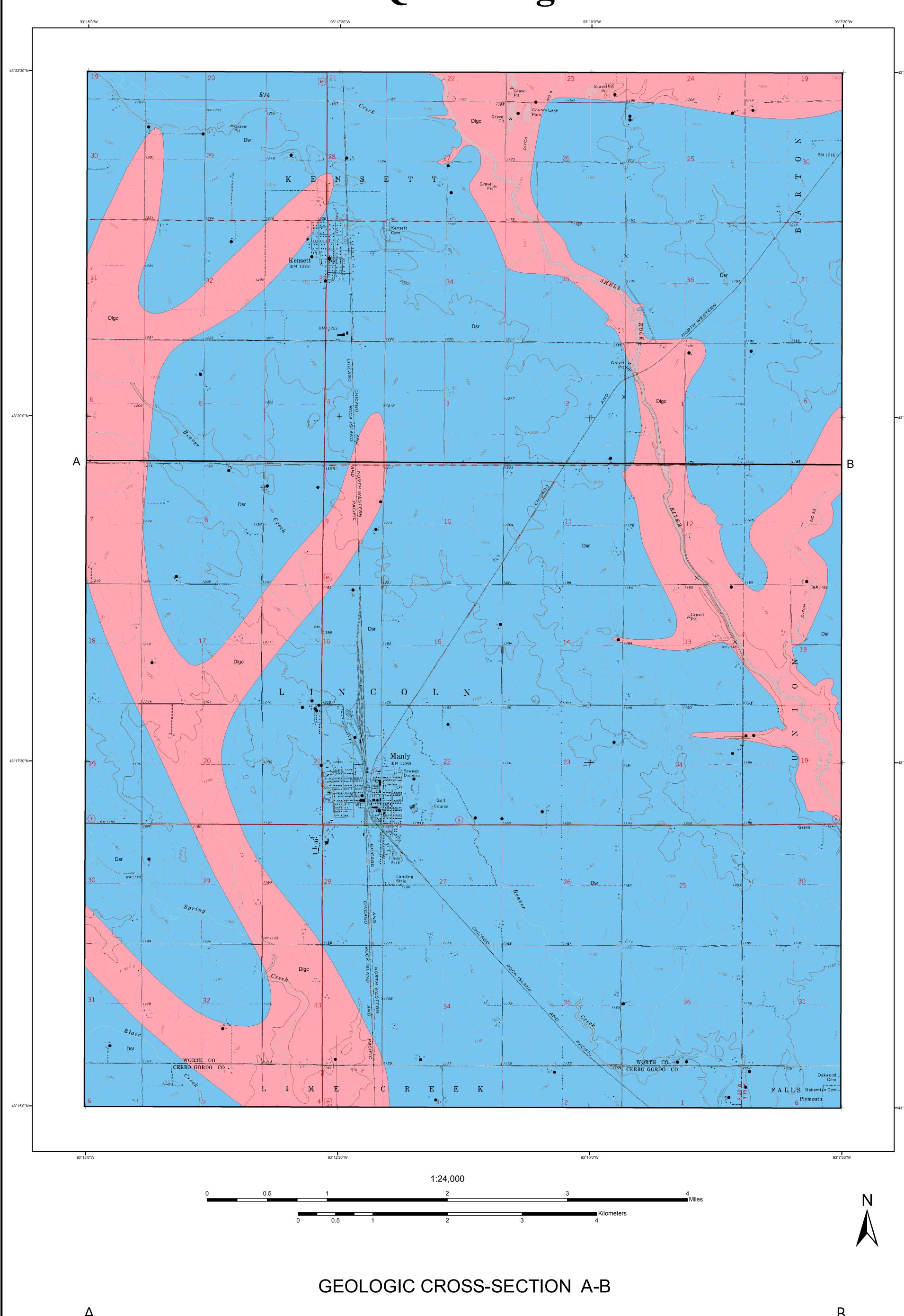
Bedrock Geology of the Manly (Iowa) 7.5' Quadrangle



Dlgc

Dcv

Dlc

Shell Rock

River

INTRODUCTION

The Manly 7.5' Quadrangle of Worth and Cerro Gordo counties, Iowa is located in the border area of the Des Moines Lobe landform, an area of glacial drift deposited by the Late Wisconsinan ice advance into north-central Iowa, and the Iowan Surface landform, a region characterized by various episodes of erosion before the Wisconsinan glacial events (Prior, 1991). Most of the quad is covered by Quaternary glacial and alluvial deposits. Bedrock outcrops mostly occur along the Shell Rock River, and some occur by Beaver Creek in the southeast part of the quad.

Middle and lower Upper Devonian carbonate rocks of shallow-marine origin comprise the bedrock strata in the mapping area. The strata form the upper part of a thick Devonian carbonate succession within the northern portion of the Iowa Basin. Belanski (1927) conducted early investigations of the stratigraphy and paleontology of these limestones and dolomites. This was followed by Koch's (1970) establishment of the Shell Rock Formation, and extensive additional stratigraphic revisions by Witzke and Bunker (1984), Witzke and others (1988), Anderson and Bunker (1998), and Groves and others (2008). Stratigraphic nomenclature and correlation for this map follow the stratigraphy of Witzke and others (1988). In addition to the bedrock outcrops and nearby quarries, subsurface information for bedrock geologic mapping of this quad is derived from the analysis of water well cuttings samples. A total of about 60 wells are present within the quad, the data for which are stored in the GEOSAM database of Iowa Geological and Water Survey.

The bedrock strata in the map area are carbonates of Cedar Valley Group; they vary between limestone and dolomite with minor shale. Bedrock is subdivided into the Shell Rock and Lithograph City formations, and is dominated by the Shell Rock Formation. The Shell Rock Formation is characterized by fossiliferous and stromatoporoid-rich carbonates. The underlying Lithograph City Formation, typically composed of laminated lithographic and sublithographic limestone and dolomite, occurs along the Shell Rock River and in a subsurface valley in the western part of the quad.

Cited References:

Anderson, R.R., and Bunker, B.J. (eds), 1998: Fossil shells, glacial swells, piggy smells, and drainage wells: the geology of the Mason City, Iowa, area. Geological Society of Iowa, Guidebook 65, 71 p.

Belanski, C.H., 1927: The Shellrock Stage of the Devonian. American Midland Naturalist, v. 10, p. 316-370.

Graves, J.P., Welters, J.C., and Day, J. (eds.), 2008: Carbonate pletform facious and formers of the Middle and Unper

Belanski, C.H., 1927: The Shellrock Stage of the Devonian. American Midland Naturalist, v. 10, p. 316-370. Groves, J.R., Walters, J.C., and Day, J. (eds), 2008: Carbonate platform facies and faunas of the Middle and Upper Devonian Cedar Valley Group and Lime Creek Formation, northern Iowa. Iowa Geological Survey, Guidebook 28, 96 p.

Geological Survey, Report of Investigations 10, 123 p.
Prior, J.C., 1991: Landforms of Iowa. Univ. of Iowa Press, Iowa City, 154 p.
Witzke, B.J. and Bunker, B.J., 1984: Devonian stratigraphy of north-central Iowa. Iowa Geological Survey, Open

Koch, D.L., 1970: Stratigraphy of the Upper Devonian Shell Rock Formation of north-central Iowa. Iowa

File Report 84-2, p. 107-149.

Witzke, B.J., Bunker, B.J., and Rogers, F.S., 1988: Eifelian through lower Frasnian stratigraphy and deposition in the Iowa area, central midcontinent, U.S.A. In McMillan, N.J., Embry, A.F, and Glass, D.J. (eds.): Devonian of the World. Canadian Soc. of Petroleum Geologists, Memoir 14, Vol. I, p. 221-250.

BEDROCK GEOLOGY OF

THE MANLY 7.5' QUADRANGLE, WORTH AND CERRO GORDO COUNTIES, IOWA

> Iowa Geological and Water Survey Open File Map OFM-10-3 September 2010

> > nrangrad by

Huaibao Liu, Robert M. McKay, Deborah Quade, Stephanie Tassier-Surine and James D. Giglierano

Iowa Geological and Water Survey, Iowa City, Iowa



Iowa Department of Natural Resources, Patricia Boddy, Interim Director Iowa Geological and Water Survey, Robert D. Libra, State Geologist

Supported in part by the U.S. Geological Survey Cooperative Agreement Number G09AC00190 National Cooperative Geologic Mapping Program (STATEMAP)

ACKNOWLEDGMENTS

New subsurface geologic data was mostly generated by the University of Iowa student Kyle Bracken who produced descriptive logs of water well drill samples. Special thanks to Ms. Lynnanne Bull and Ms. Kathryn Lutz, and to Sherm Lundy of BMC Aggregates, Terry Hunt and Rick Dombert of the Lehigh Cement Company, John Flores of the Holcim Cement Inc, Fred Heinz of the Cerro Gordo County Conservation Board, and Mike Lahann of the Ulland Brothers Inc for allowing us access to their quarries and properties. Michael Bounk, Iowa Geological and Water Survey (IGWS), provided additional descriptive logging of water wells. Jason Vogelgesang (IGWS) prepared well samples for stratigraphic logging. Ray Anderson and Brian Witzke (IGWS) provided valued information concerning the bedrock topography, geology and Devonian stratigraphy of the area; and Chris Kahle and Andy Asell (IGWS) provided GIS mapping technical help.

LEGEND

CENOZOIC

QUATERNARY SYSTEM

Qu – Undifferentiated unconsolidated sediment Consists of loamy soils developed in loess, glacial till, and colluvium of variable thickness, and alluvial clay, silt, sand and gravel. Total thickness can be up to 30 m (100 ft) in the quad. This unit is shown only on cross-section, not on map.

PALEOZOIC

DEVONIAN SYSTEM

Dsr - Limestone, Dolomite, and Shale (Shell Rock Formation) Upper Devonian. This formation is the major top bedrock unit in the quad, usually with a thickness of 12 to 18 m (40-60 ft). It is characterized by fossiliferous carbonates with some shale. Layers with abundant subspherical and tabular stromatoporoids, which may be replaced by calcite crystal masses, commonly occur in the lower part of the formation. Brachiopods, bryozoans, corals, and crinoids are abundant in parts.

Dlgc - Dolomite, Limestone, and Shale (Lithograph City Formation) Middle to Upper Devonian. Maximum thickness of this map unit is up to 33 m (110 ft), consisting of dolomite and dolomitic limestone, partially characterized by interbeds of unfossiliferous to sparsely fossiliferous laminated lithographic and sublithographic limestone and dolomitic limestone, in part argillaceous or with slight shale. "Birdseye" carbonate fabric is common in some layers.

Dcv - Limestone and Dolomite (Coralville Formation) Middle Devonian. Thickness of this formation varies between 10 and 18 m (35-60 ft), and is dominated by limestone, dolomitic limestone, and dolomite,

commonly fossiliferous and brachiopods are especially abundant in lower portion. This unit is shown only

in part laminated and argillaceous. Brachiopods and corals usually occur in the limestone facies. This unit is shown only on cross-section, not on map.

Dic - Dolomite and Limestone (Little Cedar Formation) Middle Devonian. Thickness of this formation ranges from 27 to 36 m (90-120 ft) in this area. It is dominated by slightly argillaceous to argillaceous dolomite and dolomitic limestone, usually vuggy and partially laminated and/or cherty. This unit is

Dwill Holos

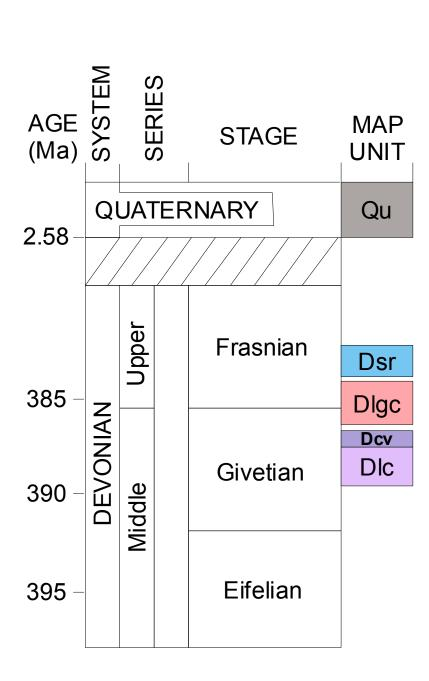
on cross-section, not on map.

× Outcrops

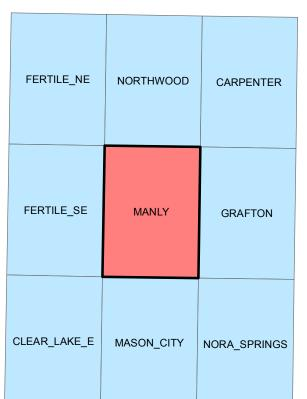
1100 P

1000 🕝

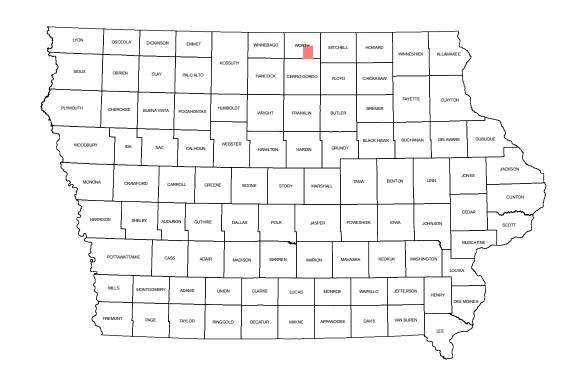
Correlation of Map Units



Adjacent 7.5' Quadrangles



Location Map



Base map from USGS Manly 7.5' Digital Raster Graphic (IGS GIS file DRGC29.TIF) which was scanned from the Manly 7.5' Topographic Quadrangle map, published by US Geological Survey in 1972 Topographic contours and land features based on 1971 aerial photography, field checked in 1972 Land elevation contours (10' interval).

Iowa Geological Survey digital cartographic file Manly_BedrockGeology_2010, version10/4/10 (ArcGIS 9.2)
Map projection and coordinate system based on Universal Transverse Mercator (UTM) Zone 15, datum NAD83.

The map and cross section are based on interpretations of the best available information at the time of mapping. Map interpretations are not a substitute for detailed site specific studies.