Addendum

Iowa Department of Transportation Office of Contracts Date Date of Letting: November 17, 2015 of Addendum: November 6, 2015

B.O.	Proposal ID	Proposal Work Type	County	Project Number	Addendum
452	31-2100-683	MISCELLANEOUS	DUBUQUE	TAP-U-2100(683)8I-31	17NOV452.A01

Make the following change to the PLANS:

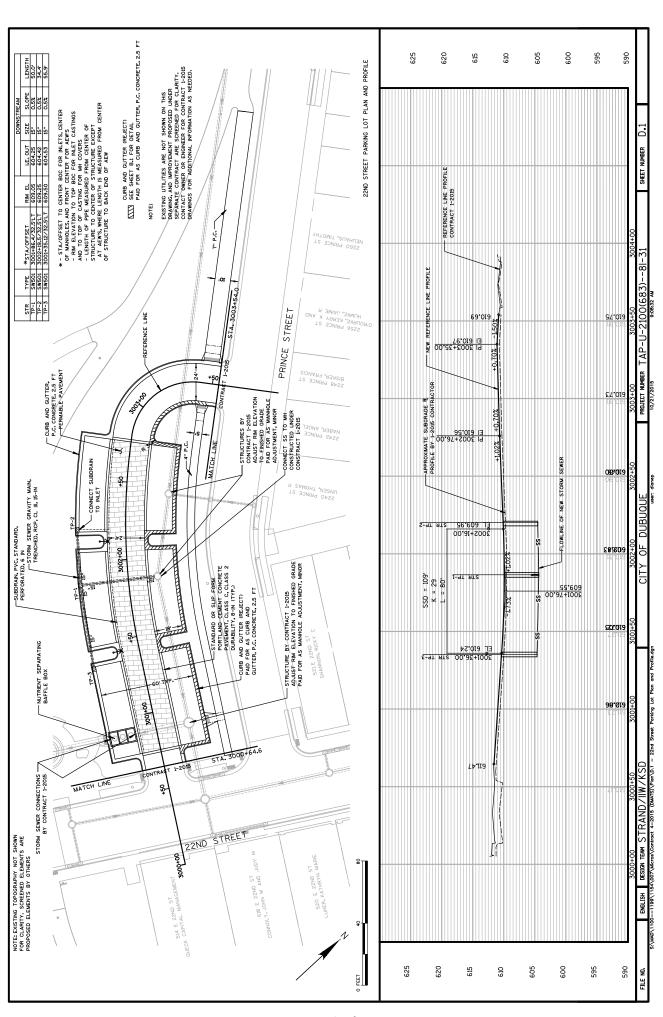
Replace SHEETS: A.2, D.1 L.4 and S.1 with the ATTACHED:

Summary of changes:

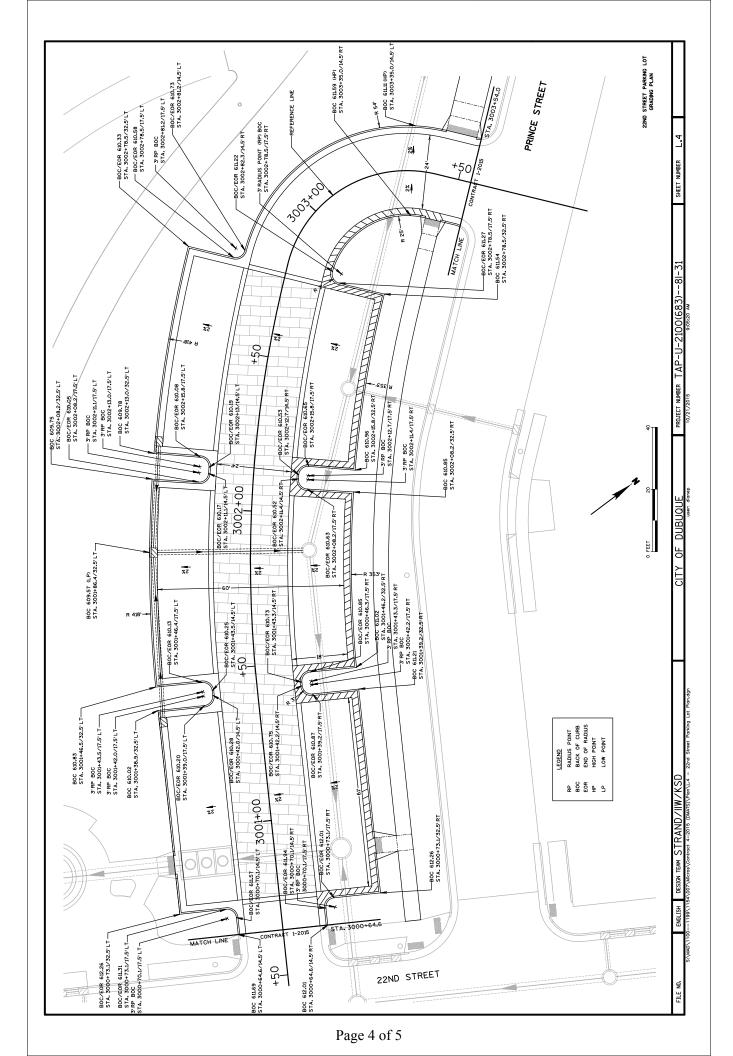
- Sheet A.2 Added Note 5 to the General Notes Section
- Sheet D.1 Revised rim elevation for Structure TP-3, removed 61' dimension from parking lot.
- Sheet L.4 Revised multiple elevations
- Sheet S.1 Revised multiple stations in table

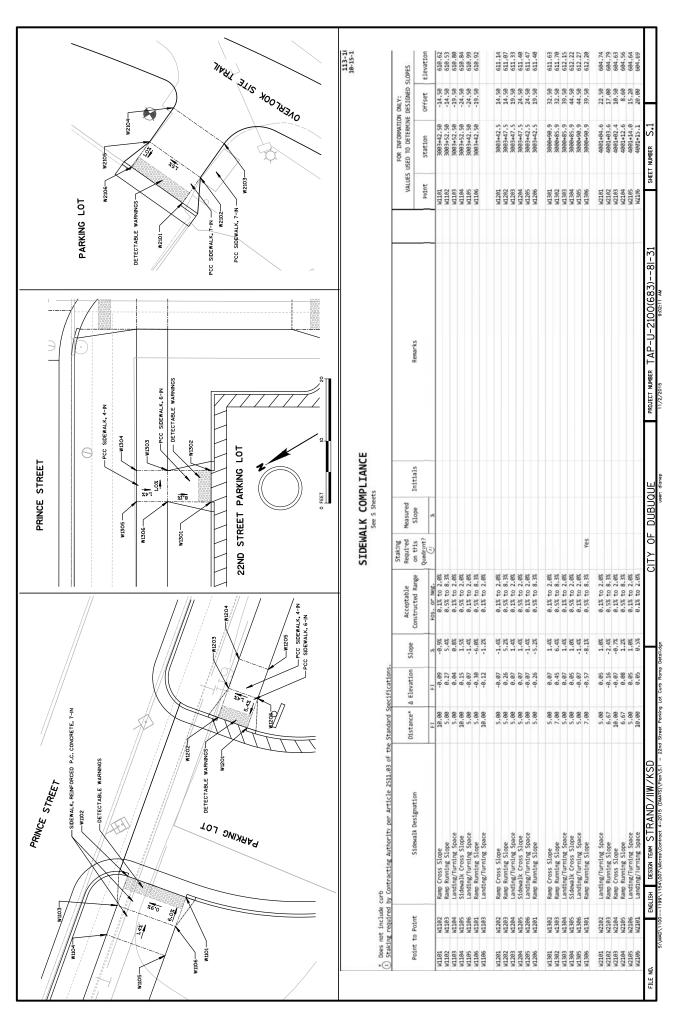
TACTS	ITC BRUGE BIELEMA FIELD SUPERVISOR TITC MDWEST 6750 CHAVENELLE RO. DUBUUGL 1A 22002 (653) 321-147	BBIELEMABITCTRANSCO.COM MEDIACOM PATRICK MGRAW MEDIACOM CONSTRUCTION SUPERVISOR CONSTRUCTION SUPERVISOR CELL: (BIS) 716-0582 PMGGRAWBMEDIACOMCC.COM	MINDSTREAM DMINSTREAM WINSTREAM P.O. BOX 427, 107 E. FAYETTE ST. P.O. BOX 427, 107 E. FAYETTE ST. MONCESTER, A 25037 MONCESTER, A 2503 OFFICE: (553) 920-8347 CELL: (553) 920-8347 DANIEL.HOGAN@WINDSTREAM.COM	MM MORTHING EASTING ELEVATION E 3662360.567 56690231.300 600.504 R 3662200.569 5669023.100 600.304 R 3665002.509 5669023.100 660.306 R 3665002.509 566902.740 600.306 R 3665007.309 566735.800 660.230 R 3665007.309 566735.800 600.230 R 3665007.300 566435.600 600.300 R 3665007.300 566435.600 600.300 R 3665007.300 566435.600 600.300 R 3665007.300 566435.600 600.300 R 3665005.800 566435.640 600.300 R 3665005.800 566435.846 600.300 R 3665005.800 6607.300 6677.320 R 3662005.800 566445.846 600.300 R 3662005.800 6607.900 607.900 R 3662005.800 600.300 607.900
UTILITY CONTACTS	ALLIANT TERRY J. DEWPEWOLF TEAM LEAD OF FIELD ENGINEERING ALLIANT ENERGY OFFICE: (55.5) 387-4537 CELL: (55.5) 387-4537 CELL: (55.5) 383-3585 TERRYDEWBEWOLF ALLIANTENERGY.COM	BLACK HILLS CASE HATT CASE HATT BLACK HILLS ENERGY BLACK HILLS ENERGY DIS CEDAR CROSS RD DIS CEDAR CROSS RD	CENTURY LINK CENTURY LINK BERNT GIESE BENT GIESE ENGINEER II - NORTHEAST IA 3000 UTICA RIOGE RO BETTENOOR: IA 52722 GFICE: (653) 555-2592 CELL: (563) 650-0147 BRENT-GIESE ØCENTURYLINK.COM	BENCHMARKS:
WORK UNDER CONTRACT TAP-U-2DOI683)BI-31 WILL BE REFERED TO IN THE DRAWINGS AND SPECIFICATIONS AS CONTRACT 4-2015. THIS PROJECT WILL BE COMPLETED IN CONCURRENTLY WITH ONGOING LOCAL CONSTRUCTION CONTRACT: 2-2015, 2-2015, AND 3-2015 AND OTHER FUTURE CONTRACTS THE PRIME CONTRACTOR FOR CONTRACT 1-2018, RESPONSIBLE FOR CORORDIATION OF THE OVERALL PROJECT STEL AND FOR COORDINATION OF INTERACTION OF WORK WITH OTHER CONTRACT 4-2015 CONTRACTS STALL SCOUNT FOR THIS COORDINATION OF NORK WITH OTHER CONTRACTS. CONTRACTS STALL FOR COORDINATION OF INTERACTION OF WORK WITH OTHER CONTRACTS. CONTRACT 4-2015 CONTRACTOR SHALL IN THE UNIT PRICES BID FOR THE WORK.	WORK UNDER CONTRACT 4-2015 IN THE UPPER BEE BRANCH WILL COMMENCE AFTER ROUGH GRADE HAS BEEN ESTABLISHED BY CONTRACT 1-2015 CONTRACTOR. CLASS ID EXCAVATION OLIANITIES ARE EXPECTED TO BE ENTED TO MINOR GRADINED TO ESTABLISH FINAL SUBGRADE ELEVITONS IN PREPARATION FOR PLACEMENT OF SUBBRAGE, PAVEWENT AND OTHER SUPPERCE FEATURES. CONTRACT 9-2015 CONTRACTOR SHALL INCLUDE ANY COSTS NECESSARY TO MEET THIS REQURREMENT IN THE UNIT PRICES BID FOR THE WORK. TEMPORARY TRAFFIC CONTROL PROVISIONS HAVE BEEN PROVIDED UNDER CONTRACT 1-2015 IN THE UPPER BEE	BRANCH WORK AREA, WORK UNDER CONTRACT 4-2015 SHALL MEET THOSE PROVISIONS, AND UTLUZE TRAFFIC CONTROL MEAJABES IN FLALE DUBRING THE DURATION OF THE WORK, MMOR TRAFFIC CONTROL MLLL BE MECESSARY AT THE OVERLOOK SITE AND SHOULD BE LIMITE TO TEMPORARY CLOSLINE OF THE TRAIL AND PARKING LOT AS NEEDED TO COMPLETE THE WORK, THIS AND ANY ADDITIONAL TRAFFIC CONTROL MELL BE PACKING TO A SCOMDDATE CONTRACT 4-2015, INCLUDING SITE INGRESS AND EGRESS, SHALL BE INCLUDED IN THE UNIT PRICE BID FOR THE WORK. AND A DIDITIONAL TRAFFIC CONTROL REQUIRED TO ACCOMDATE CONTRACT 4-2015, INCLUDING SITE INGRESS AND EGRESS, SHALL BE INCLUDED IN THE UNIT PRICE BID FOR THE WORK. ANY ADDITIONAL TRAFFIC CONTROL NEEDINED IN THE UNIT TRAFFIC CONTROL THE OWNED. THE DUARTON THE CONTRACT 4-2015, INCLUDING SITE INGRESS AND EGRESS, SHALL BE INCLUDED IN THE UNIT PRICE BID FOR THE WORK. ANY ADDITIONAL TRAFFIC FOR THE DUARTON THE PRICE BID FOR THE WORK. ANY ADDITIONAL TRAFFIC FOR THE DUARTON THE PRICE BID FOR THE WORK. ANY ADDITIONAL TRAFFIC FOR THE DUARTON THE PRICE BID FOR THE WORK. ANY ADDITIONAL TRAFFIC FOR THE DUARTON THE PRICE AND EGRESS STALT BE INCLUDED IN THE UNIT PRICE AND STREDIED TO COMPLETE THE WORK. ANY ADDITIONAL COSTS REQUIRED TO ACCOMODATE CONTRACT 4-2015. GONTRACT T-2015. GONTAACT COSTRED LUADLE DOTIED ACCOMPOLATE CONTRACT 4-2015. GONTAACT 4-2015. GONTAACT 4-2015. GONTAACT CONTRACT AND PRICE FOR THE PORT. AND ADDITIONAL COSTS REQUIRED TO ACCOMODATE CONTRACT 4-2015.	SHALL BE INCLUDED IN THE UNIT PRICE BID FOR THE WORK. UPPER AND LOWER BEE BRANCH CREEK ARE HYDRALLICALLY LINKED TO THE MISSISSIPPIRIVER AT ITS ULARGEE LOCATION AT KEPERE BOLIEVARD. DURING PERIODS OF ELEVATE TO RIVEL LEVELS. THE CITY OF DUBUOUE MANTAINS AND OPERATERS A FLOOD PROTECTION FUMPINE FACILITY AT THE DISCHARGE FONT IN ORDER TO HELP PREVENT BEE BRANCH CREEK AND THE 16TH STREET BASIN FROM FLOODING. THE CITY OF DUBUOUE MAINTAINS AND OPERATERS A HOLODA STREET ADAIN FLOODING. THE CITY OF ANALABLE TO THE CONTRACTOR DURING BIDDING AND CONSTRUCTION, AND THE CONTRACTOR SHOLLD AVALABLE TO THE CONTRACTOR DURING BIDDING THE PROJECT IN OFFER TO UNDERSTAND HOM THE FLUCTUATING RIVER CONDITIONS AND PUMPING OPERATIONS MICHT IMPACT CONSTRUCTION OF THE OVERLUCK STRUCTURE AT LIGHTS FASIN. CONTRACTOR IS SOLLEN RESONSIBLE FOT THE FROTECTION OF THAT WORK, INCLUDING AND CONSTRUCTION, AND THE PROVENDING THE OVERLOOK STRUCTURE AT THE IS AND AUMPING OPERATIONS MICHT IMPACT CONSTRUCTION OF THE OVERLOOK STRUCTURE AT THE IS THE TRANK CONTRACTOR IS SOLLEN RESONSIBLE FOT THE PROTECTION OF THAT WORK, INCLUDING AND ALL NECESSARY DEWATERING EFFORTS AND THER ASSOCIATED COSTS, AND SHALL REMOVE AND REPLACE ANY WORK DAMAGED BY FLOOD WATERS IN THE BASIN.	STANDARD SYMBOLS STANDARD SYMBOLS E AND/OR RIGHT OF WAY E AND/OR RIGHT OF WAY ASEMENT ON SEMEN B MET SOURE MARE THE ASEMENT ON SEMEN B MET SOURE B MET SOURE ASEMENT ON SEMEN B MET SOURE B MET SOURE C CONFOL POINT B MET SOURE C CONFOL POINT B MET SOURE C CONFOL POINT C CONFOL POINT B MET SOURE C CONFOL POINT C C C C C C C C C C C C C C C C C C C
 WORK UNDER CONTRACT 4-20 AS CONTRACT 4-20 CONTRACTOR FOR CO CONTRACTOR FOR C FOR COORDINATION ACCOUNT FOR THIS IN THE UNIT PRICES IN THE UNIT PRICES 	 WORK UNDER CONTR ESTABLISHED BY CC ESTABLISHED BY CC LUMIDE TO MUOR C PLACEMENT OF SUB PLACEMENT OF SUB NCLUDE ANY COSTS TEMPORARY TRAFFIC 		SHALL BE INCLUDED S. UPPER AND LOWER DISCHARE LOGATION DUBUUGE TO HELP PR DUBUUGE WILL MAKE AVALLBLE TO THE AVALLBLE TO THE AVALLBLE TO THE CAREFULLY REVIEW HOW THE FLUCTUAT OVERLOOK STRUCTUAT PROTECTION OF TH PROTECTION OF TH	STANDARD SYMBOLS AERA oF SITE AREA oF SITE AREA oF SITE CONTROL POINT REPORTY LINE AND/OR RIGHT OF WAY CONTROL POINT INVET FERANDARY EASEMENT INVET INVET INVET FERANDARY EASEMENT INVET INVET INVET INVET FERANDAR EASEMENT INVET INVET INVET INVET INVET INVET INVET INVET INVET INVENT INVENT INVENT INVET INVET INVENT INVENT INVET INVET INVET INVENT INVENT INVENT INVENT INVENT INVENT INVENT INVENT INVENT

GENERAL NOTES:



Page 3 of 5





Page 5 of 5